

Route Log and Progress Chart

High Crash Locations (HCL's)

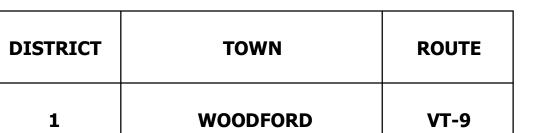
1 - 100 (1 - 10) 301 - 400 (31 - 40)

201 - 300 (21 - 30

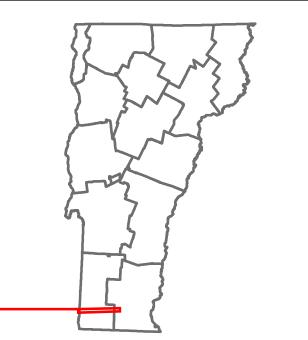
Sections (& Intersections)

△ Short-Term, Unscheduled

DRAFT Please Note: Errors and Omissions May Exist. Contact the VTrans Mapping Section with questions or concerns.



Page Total Mileage: 0.575 mi





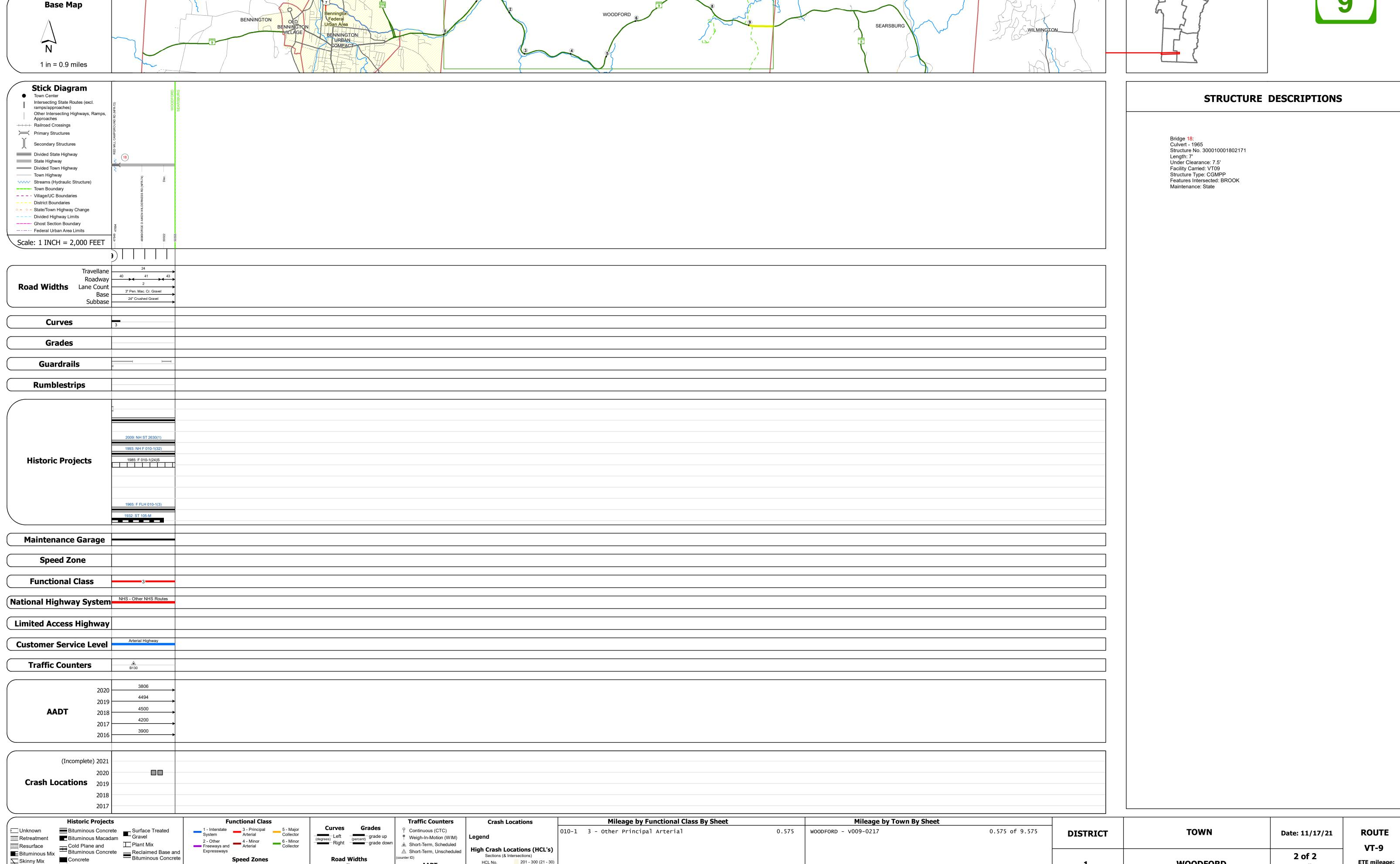
2 of 2

TWN mileage:

9.0 to 9.575

15.869 to 16.444

WOODFORD



Page Total Mileage: 0.575 mi

Skinny Mix Concrete