

## **Route Log and Progress Chart**

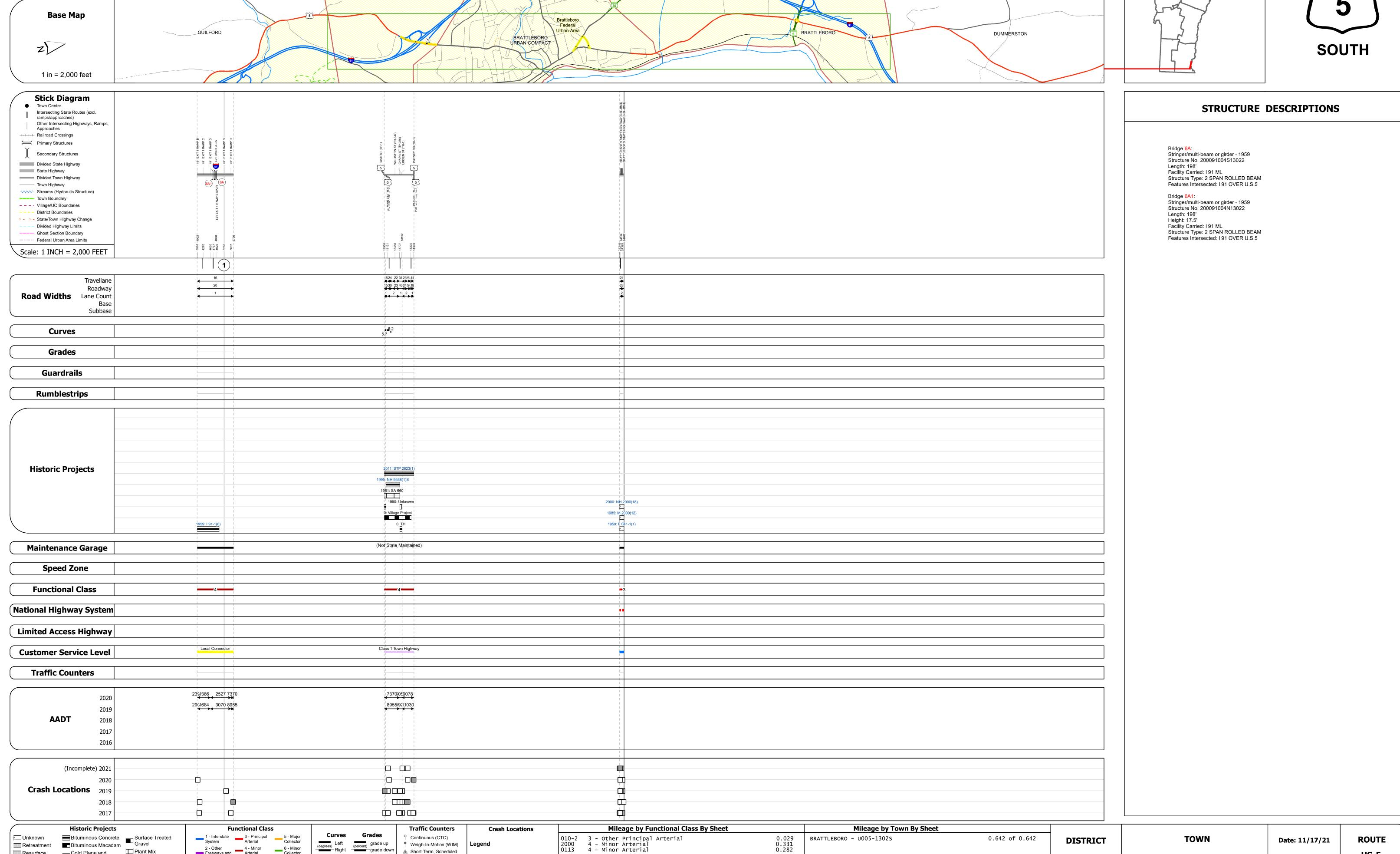
Please Note: Errors and Omissions May Exist. Contact the VTrans Mapping Section with questions or concerns.

**DRAFT** 

**DISTRICT TOWN ROUTE BRATTLEBORO** US-5



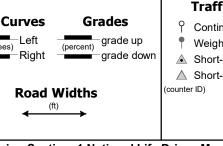





Resurface Bituminous Mix Skinny Mix	Bituminous Concrete Bituminous Macadam Cold Plane and Bituminous Concrete Concrete Gravel	Surface Treated Gravel  Plant Mix  Reclaimed Base and Bituminous Concrete
Bituminous Seal	Gravei	

Fun	ctional Class	
1 - Interstate System	3 - Principal Arterial	5 - I Col
2 - Other Freeways and Expressways	4 - Minor Arterial	6 - I Col
S	peed Zones	
SPEED SPEED SPEED SPEED SPEED SPEED SPEED		EED SPEED S







Mileage by Functional Class By Sheet					
010-2 2000 0113	3 - Other Principal Arterial 4 - Minor Arterial 4 - Minor Arterial		0. 0. 0.		
		Page Total Mileage:	0.642		

	Mileage by Town By Sheet		
I	BRATTLEBORO - U005-1302S	0.642 of 0.642	DIS
l			
l			
l			
l			_
T		Page Total Mileage: 0.642 mi	

TOWN	Date: 11/17/21
BRATTLEBORO	1 of 1 TWN mileage: 0.755 to 1.397

ETE mileage:

7.731 to 8.062 9.432 to 9.702 11.571 to 11.612