Trans Working to Get You There Vermont Agency of Transportation

Base Map

Route Log and Progress Chart

Please Note: Errors and Omissions May Exist.
Contact the VTrans Mapping Section with questions or concerns.


DISTRICT TOWN ROUTE

3 MIDDLEBURY VT-125





STRUCTURE DESCRIPTIONS



Curves: Head-on, FTC6

Curves: Overturn, FTC7

Curves: Run-off Road, FTC8

Curves: Night Run-off Road, FTC10

Interstate: Overturn, FTC11

Tangents: Head-on, FTC12

Curves: Fixed Object, FTC9

Speed Zone

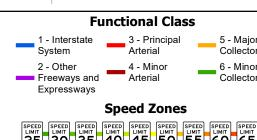
Tangents: Overturn, FTC13

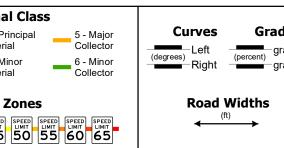
Tangents: Run-off Road, FTC14

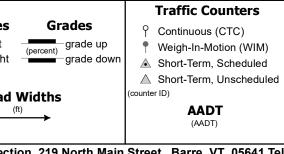
Risk
Primary Risk
High Risk
Medium Risk
Low Risk
Minimal Risk
Not a Focus Facility

2022 2021 **AADT** 2020 2019

Historic Projects		
Bituminous Concrete Bituminous Macadam Cold Plane and Bituminous Concrete Concrete	Surface Treated Gravel Plant Mix Reclaimed Base and Bituminous Concrete	
	Bituminous Macadam Cold Plane and Bituminous Concrete	Bituminous Concrete Bituminous Macadam Cold Plane and Bituminous Concrete Concrete Concrete Bituminous Concrete Bituminous Concrete Bituminous Concrete Concrete



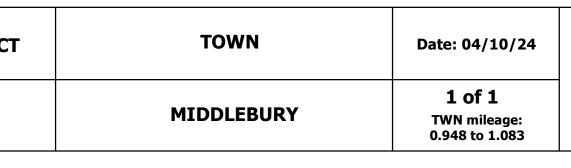




Crash Locations				
Fatal Property Damage Only Injury Unknown Crash Type		590		
High Crash Locations (HCL's) Sections (& Intersections)				
HCL No.	201 - 300 (21 - 30)			
1 - 100 (1 - 10)	301 - 400 (31 - 40)			
101 - 200 (11 - 20)	401 - 800 (41 - 113)			
hone: 802-828-2600.				

Mileage by Functional Class By Sheet			
0.135 M	Ι		
ge Total Mileage: 0.135 mi	_		

	Mileage by Town By Sheet		
35	MIDDLEBURY - V125-0111W	0.135 of 0.135	DISTRI
			3
mi		Page Total Mileage: 0.135 mi	



ROUTE

VT-125

ETE mileage:

15.256 to 15.391