Route Log and Progress Chart

High Crash Locations (HCL's)

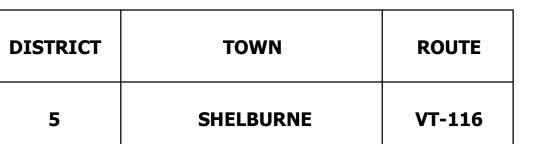
HCL No. 201 - 300 (21 - 30)

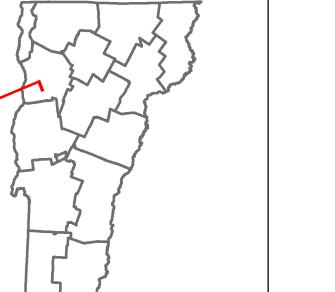
1 - 100 (1 - 10) 301 - 400 (31 - 40)

Sections (& Intersections)

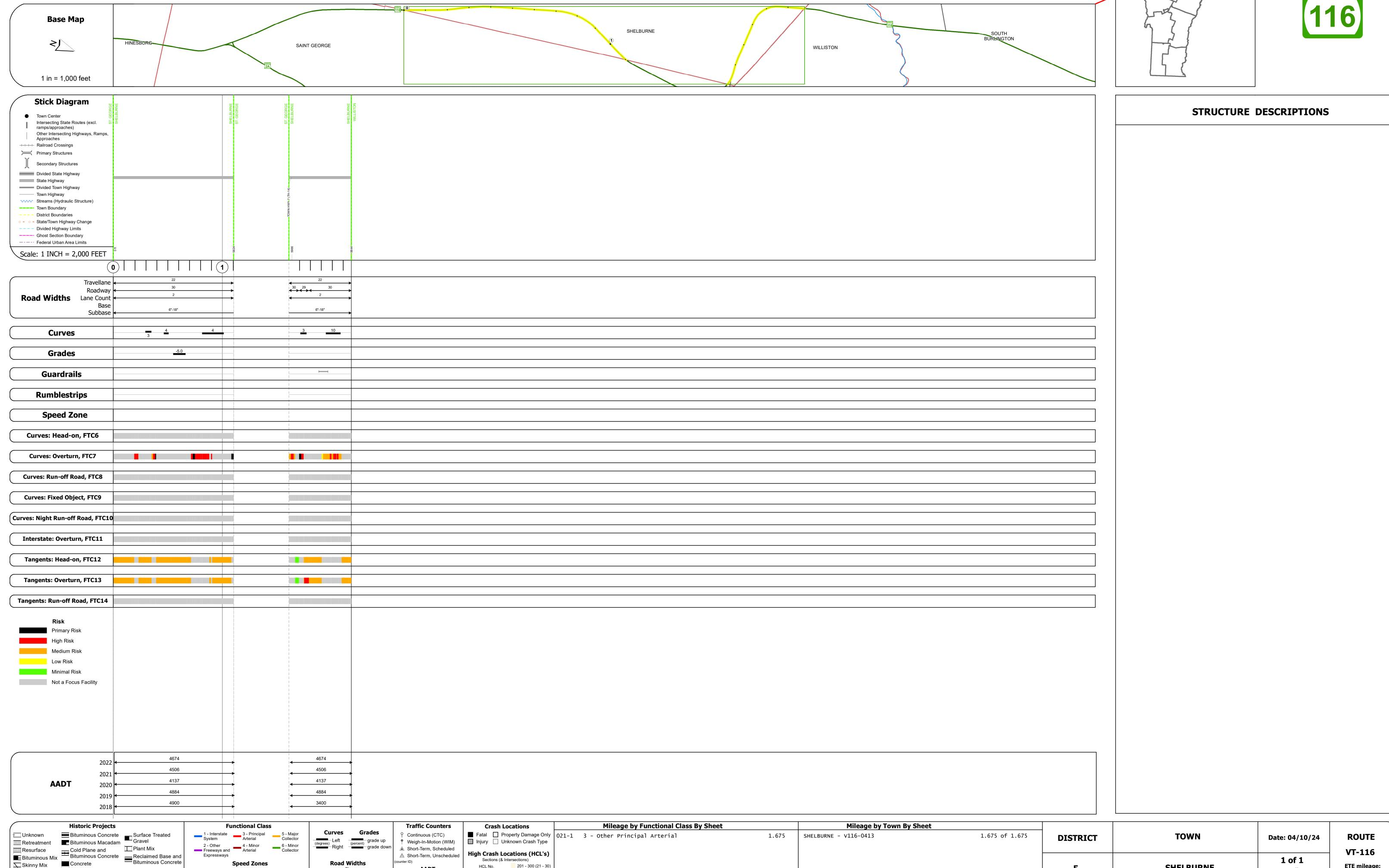
△ Short-Term, Unscheduled

DRAFT Please Note: Errors and Omissions May Exist. Contact the VTrans Mapping Section with questions or concerns.









Page Total Mileage: 1.675 mi

Road Widths

Speed Zones

Skinny Mix Concrete

ःः Bituminous Seal **∑** Gravel

SHELBURNE