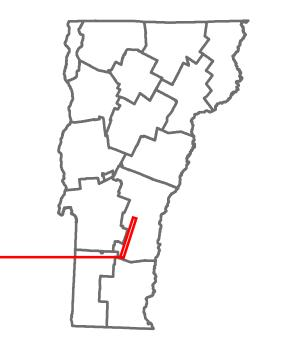
Route Log and Progress Chart

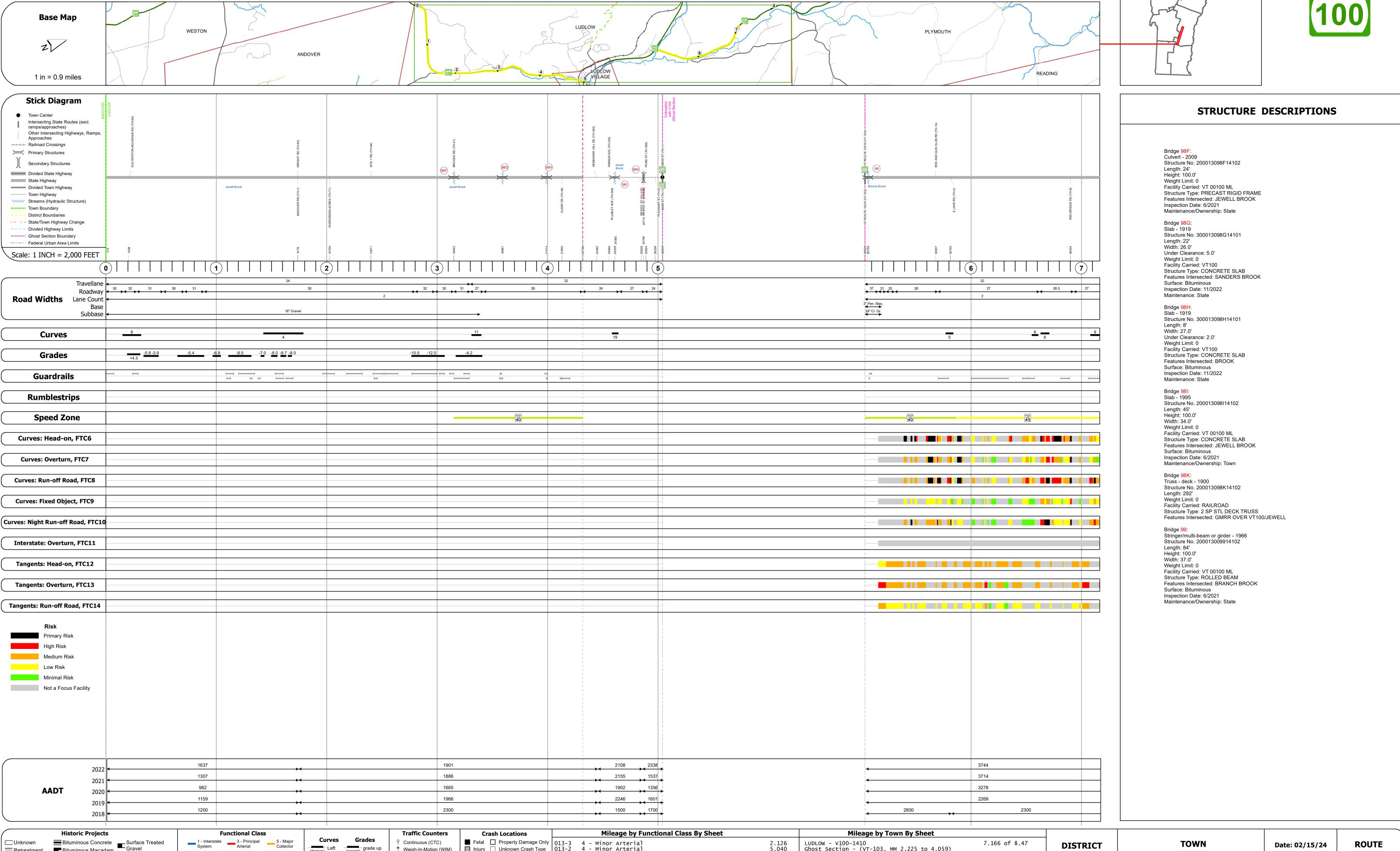
Please Note: Errors and Omissions May Exist. Contact the VTrans Mapping Section with questions or concerns.

DRAFT

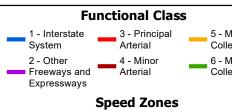
DISTRICT TOWN ROUTE LUDLOW VT-100

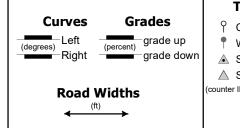







(HISTORIC Projects	
Unknown	Bituminous Concrete	Surface Treated
Retreatment	Bituminous Macadam	Gravel
Resurface	Cold Plane and	☐ Plant Mix
■ Bituminous Mix	Bituminous Concrete	Reclaimed Base and
∑ Skinny Mix	Concrete	Bituminous Concrete
ःः Bituminous Seal	 Gravel	





	Traffic Counters	Crash Locations		
ו	Continuous (CTC) Weigh-In-Motion (WIM) A Short-Term, Scheduled	Fatal Prope	erty Dama own Crasl	
	△ Short-Term, Unscheduled	High Crash Locations (F Sections (& Intersections)		
	AADT	HCL No.	201 - 300	
(AADT)		1 - 100 (1 - 10)	301 - 400	
	. ,	101 - 200 (11 - 20)	401 - 800	

Crash Locations						
Fatal Property Damage Only Injury Unknown Crash Type		013- 013-				
High Crash Locations (HCL's) Sections (& Intersections)						
HCL No.			201 - 300 (21 - 30)			
	1 - 100 (1 -	- 10)		301 - 400 (31 - 40)		
	101 - 200 ((11 - 20)		401 - 800 (41 - 113)		
nhana, 000 000 0000						



ileage by Town By Sheet		
L410 - (VT-103, MM 2.225 to 4.059)	7.166 of 8.47	DIS
Page T	otal Miloago, 7166 mi	
Page 10	otal Mileage: 7.166 mi	

TOWN 1 of 2 **LUDLOW** TWN mileage: 0.0 to 7.166

ROUTE VT-100 ETE mileage: 66.888 to 74.054