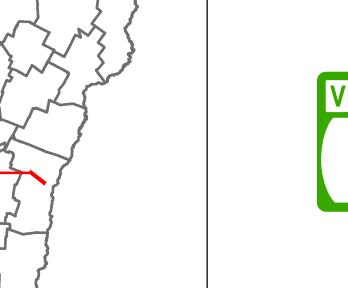
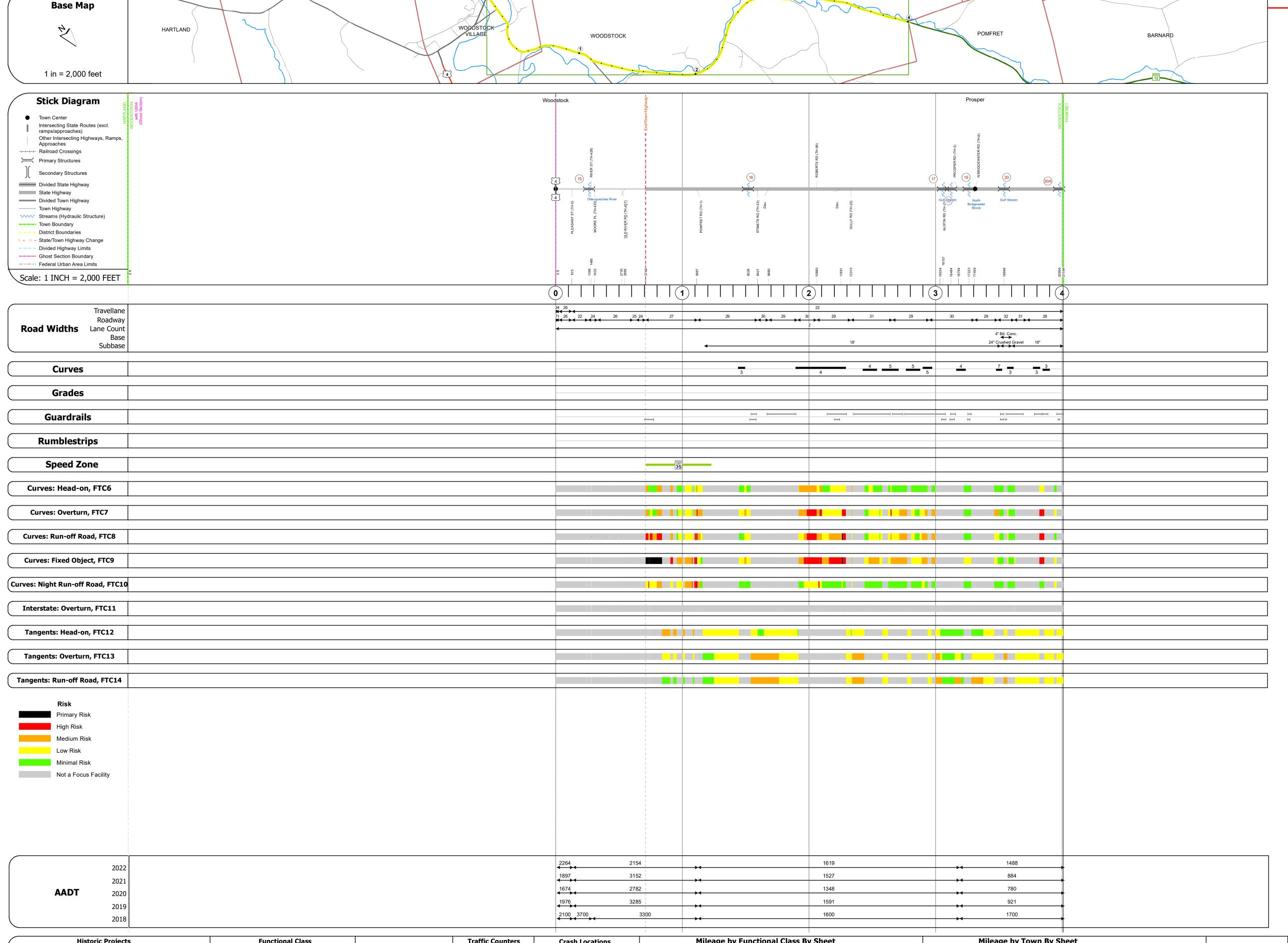
Route Log and Progress Chart

DRAFT Please Note: Errors and Omissions May Exist. Contact the VTrans Mapping Section with questions or concerns.

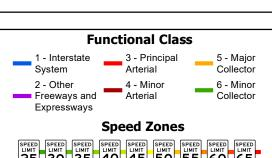
DISTRICT TOWN ROUTE WOODSTOCK VT-12

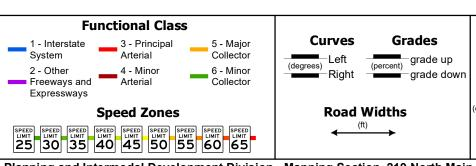


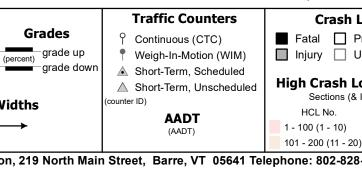




STRUCTURE DESCRIPTIONS
Bridge 15: Stringer/multi-beam or girder - 1980 Structure No. 200241001514242 Length: 112' Height: 100.0' Width: 25.0' Weight Limit: 0 Facility Carried: VT 12 ML Structure Type: WELDED PLATE GIRDER Features Intersected: OTTAUQUECHEE RIVER Surface: Bituminous Inspection Date: 8/2021 Maintenance/Ownership: Town
Bridge 16: Stringer/multi-beam or girder - 1956 Structure No. 200241001614242 Length: 92' Height: 100.0' Width: 30.0' Weight Limit: 0 Facility Carried: VT 12 ML Structure Type: ROLLED BEAM Features Intersected: GULF STREAM Surface: Bituminous Inspection Date: 8/2021 Maintenance/Ownership: State
Bridge 17: Stringer/multi-beam or girder - 1956 Structure No. 200241001714242 Length: 97' Height: 100.0' Width: 30.0' Weight Limit: 0 Facility Carried: VT 12 ML Structure Type: ROLLED BEAM Features Intersected: GULF STREAM Surface: Bituminous Inspection Date: 8/2021 Maintenance/Ownership: State
Bridge 18: Culvert - 1956 Structure No. 300241001814241 Length: 7' Under Clearance: 7.0' Weight Limit: 0 Facility Carried: VT12 Structure Type: CGMPP Features Intersected: BROOK Inspection Date: 11/2021 Maintenance: State
Bridge 19: Tee Beam - 1938 Structure No. 200241001914242 Length: 49' Height: 100.0' Width: 32.0' Weight Limit: 0 Facility Carried: VT 12 ML Structure Type: CONCRETE T-BEAM Features Intersected: NO. BRIDGEWATER BROOK Surface: Bituminous Inspection Date: 8/2021 Maintenance/Ownership: State
Bridge 20: Stringer/multi-beam or girder - 1999 Structure No. 200241002014242 Length: 79' Height: 100.0' Width: 31.0' Weight Limit: 0 Facility Carried: VT 12 ML Structure Type: WELDED GIRDER Features Intersected: GULF STREAM Surface: Bituminous Inspection Date: 8/2021 Maintenance/Ownership: State
Bridge 20A: Culvert - 1956 Structure No. 300241020A14241 Length: 6' Under Clearance: 6.0' Weight Limit: 0







Crash Loc	ations		
Fatal Property Damage Only Injury Unknown Crash Type		0241	5
High Crash Loca Sections (& Intel			
HCL No.	201 - 300 (21 - 30)		
1 - 100 (1 - 10)	301 - 400 (31 - 40)		
101 - 200 (11 - 20)	401 - 800 (41 - 113)		
hone: 802-828-26			

Mileage by Functional Class By Sheet			
<u>L</u>	5 - Major Collector	4.008	WC Gł
		Page Total Mileage: 4.008 mi	

Mileage by Town By Sheet		
OODSTOCK - V012-1424 nost Section - (US-4, MM 9.648 to 6.269)	4.008 of 4.008	
	Page Total Mileage: 4.008 mi	<u> </u>

DISTRICT	TOWN	Date: 02/14/24
4	WOODSTOCK	1 of 1 TWN mileage: 0.0 to 4.008

Weight Limit: 0

Facility Carried: VT12 Structure Type: ACCGMPP

Inspection Date: 11/2021 Maintenance: State

Features Intersected: CATTLE PASS

VT-12 ETE mileage: 8.099 to 12.107

ROUTE