

Base Map

## **Route Log and Progress Chart**

**DRAFT** Please Note: Errors and Omissions May Exist. Contact the VTrans Mapping Section with questions or concerns.

Burlington Federal Urban Area

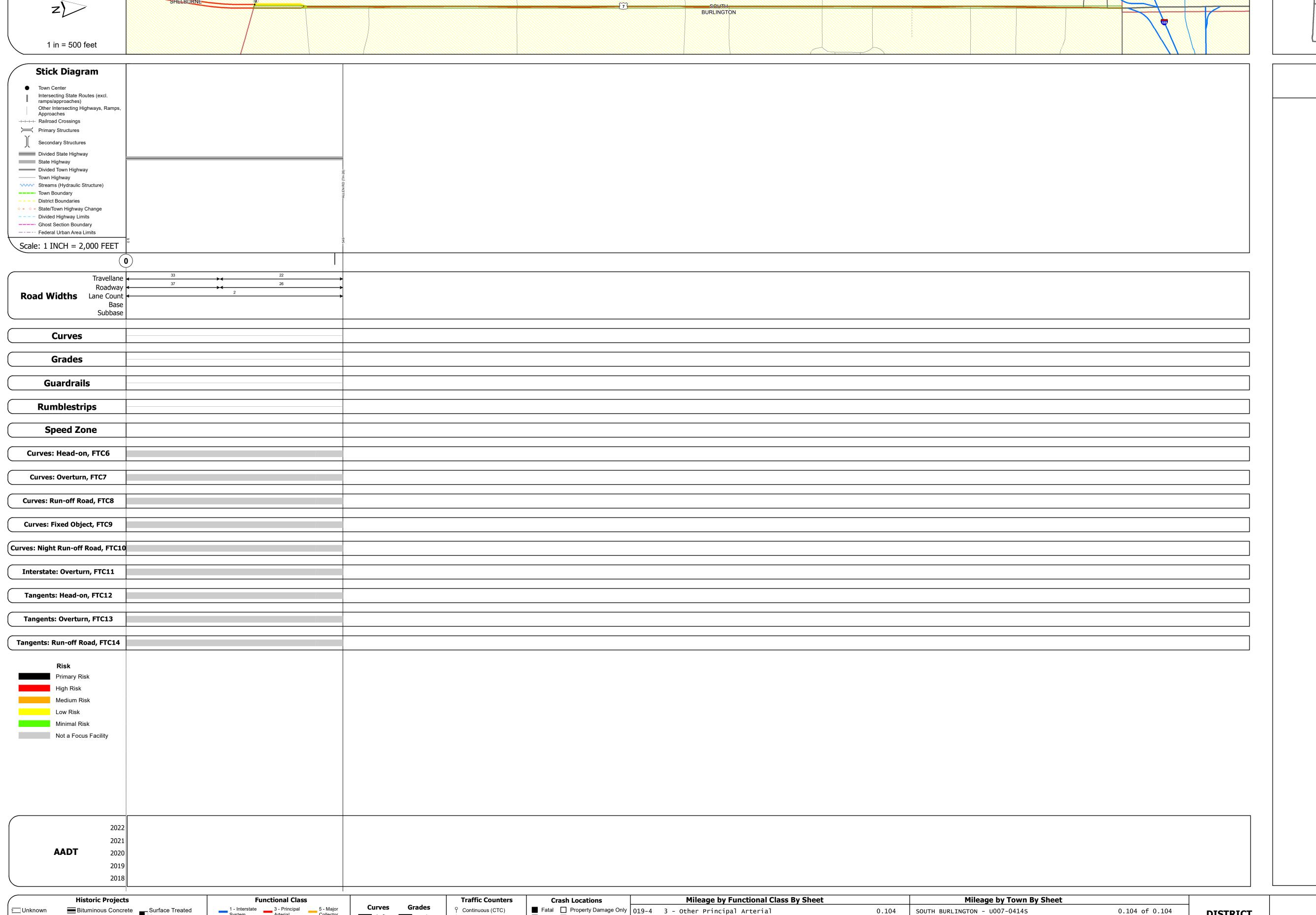
**DISTRICT TOWN ROUTE US-7 SOUTH BURLINGTON** 

BURLINGTON

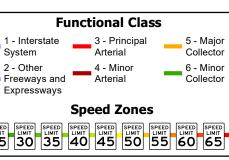


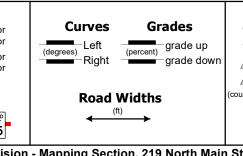


STRUCTURE DESCRIPTIONS



	Fur	nctional Cla
	1 - Interstate System	3 - Principa Arterial
1	2 - Other Freeways and Expressways	4 - Minor Arterial
1	Expressways	
,	S	Speed Zone
		SPEED SPEED SPEED LIMIT






	Traffic Counters	Γ	
rades -grade up -grade down	<ul> <li>Continuous (CTC)</li> <li>Weigh-In-Motion (WIM)</li> <li>Short-Term, Scheduled</li> <li>Short-Term, Unscheduled</li> </ul>		
3	(counter ID)	l	
	<b>AADT</b> (AADT)		
North Main Street, Barre, VT 05641 Tele			

Crash Locations			
perty Damage Only nown Crash Type	C		
High Crash Locations (HCL's) Sections (& Intersections)			
201 - 300 (21 - 30)			
301 - 400 (31 - 40)			
401 - 800 (41 - 113)			
ephone: 802-828-2600.			
	perty Damage Only nown Crash Type ations (HCL's) ersections) 201 - 300 (21 - 30) 301 - 400 (31 - 40) 401 - 800 (41 - 113)		

Crash Loc				
Fatal Property Damage Only Injury Unknown Crash Type		019-		
gh Crash Loca Sections (& Inte				
HCL No.	201 - 300 (21 - 30)			
100 (1 - 10)	301 - 400 (31 - 40)			
1 - 200 (11 - 20)	401 - 800 (41 - 113)			
ne: 802-828-2600.				



	7 511666	· ····cage sy · com sy
DISTRI	0.104 of 0.104	TH BURLINGTON - U007-0414S
5		
	Page Total Mileage: 0.104 mi	
-		_

CT	TOWN	Da
	SOUTH BURLINGTON	