498,000

TOWN HWY. No.	LENGTH CLASS 3	IN MILES CLASS 4	TOWN ROAD NAME
NO.	5	4	
17	0.05		CHURCH ST
20	0.13		UPPER FALLS RD
21	0.27		QUARRY RD
23	0.08		OLD CENTER ST
25	0.25		MAPLE ST
69	0.21		HIGH ST
TOTAL	0.99	0.00	

MILEAGE SUMMARY	
CLASS 3	
	TOTAL CLASS 3
	TOTAL TOWN

STATE HIG	GHWAY		
VT-106	0.590		
	TOTAL STATE HIGHWAY		
	TOTAL STATE	0.59	
TOTAL, TR	AVELED HIGHWAYS, FEB	. 10, 2015:	1.580

(Excludes Class 4, Legal Trail, and Unidentified Corridor Mileage)

0.99

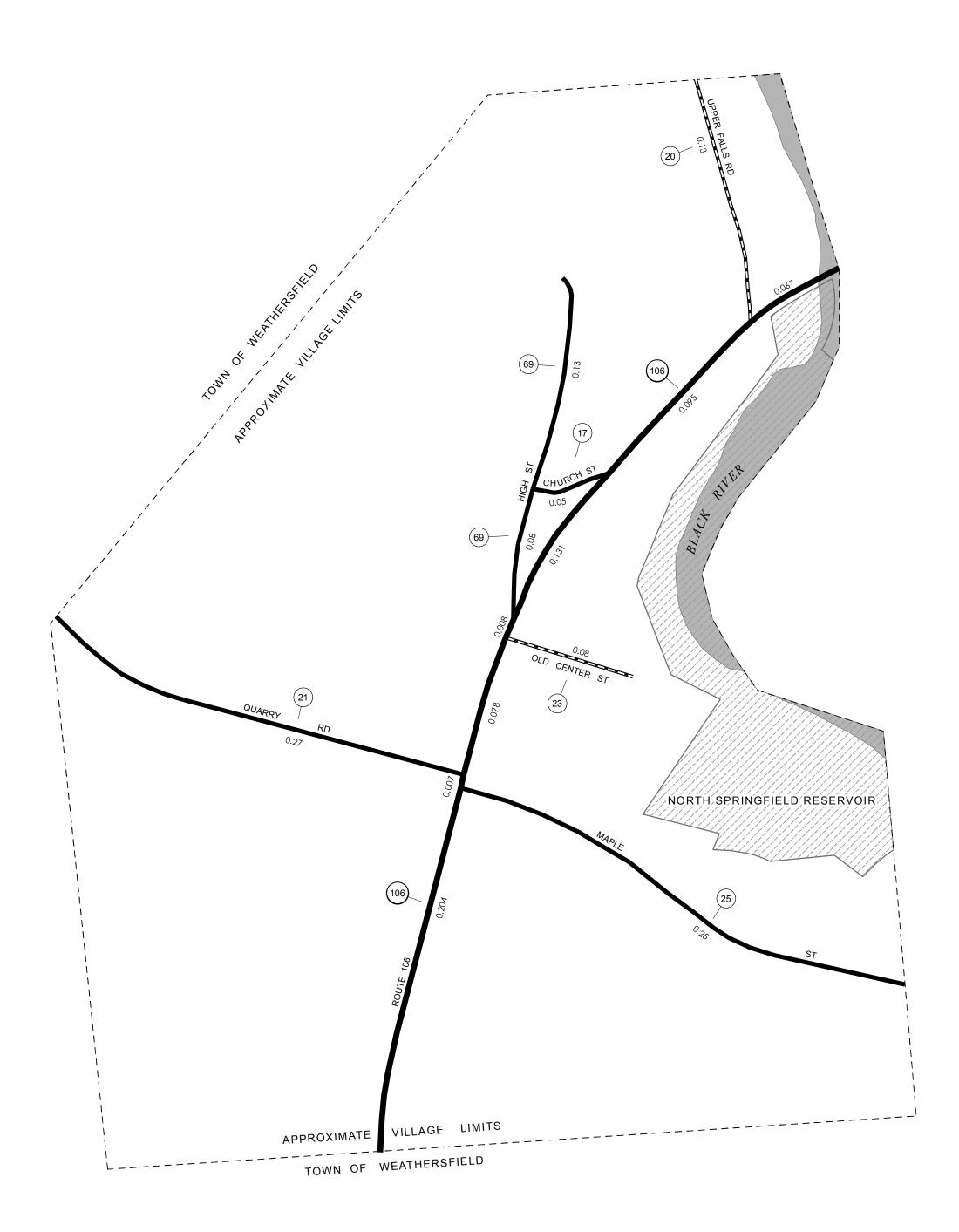
0.990

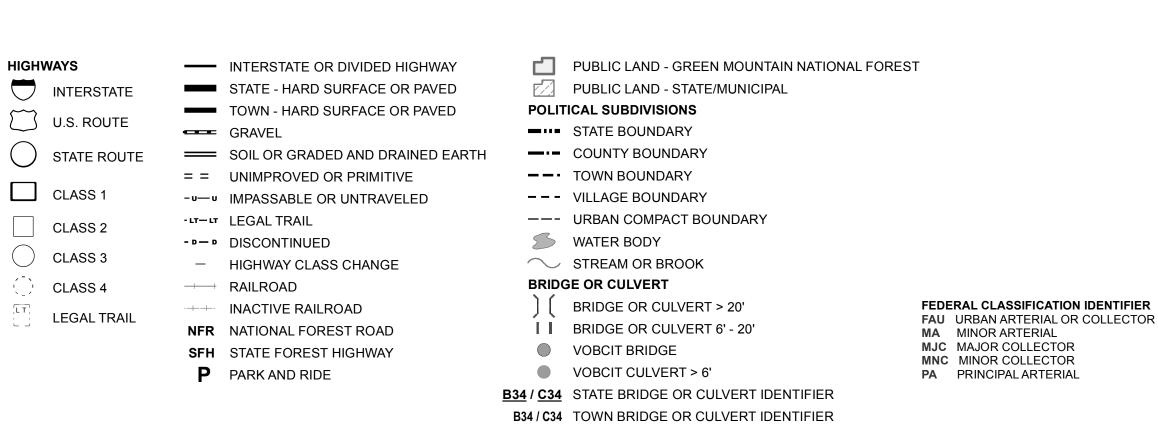
DISCLAIMER:

The untravelled highways (laid-out town highways), discontinued highways, and legal trails hereon are those of which the Agency of Transportation has record; others may exist.

Highway and bridge data by the Agency of Transportation. Town short structures are drawn from the Vermont Online Bridge & Culvert Inventory Tool (VOBCIT) database. All other data from the Vermont Center for Geographic Information. Only named streams are shown.

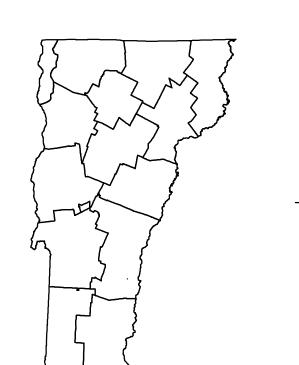
Vermont State Plane Coordinate System North American Datum of 1983 SPCS_Zone_Identifier: 4400 Geodetic Reference System 80 2,000-meter grid, Easting - Northing





PERKINSVILLE VILLAGE, WINDSOR COUNTY - 2015

500,000



VERMONT **GENERAL HIGHWAY MAP**

VERMONT

Village of Perkinsville

WINDSOR COUNTY

Transportation District #2

Prepared by the Vermont Agency of Transportation Division of Policy, Planning and Intermodal Development in cooperation with U.S. Department of Transportation Federal Highway Administration

Mileage as of February 10, 2015 Map prepared June 17, 2015

SCALE 1:3,168

0.045 0.045 0.09 0.135 0.18 0 Miles 0.05 0 0.05 0.1 0.15 0.2

Kilometers

500,000