

TOWN ROAD NAME PEAKED MOUNTAIN RD COMMON RD OAKWOOD CEMETARY RD

HIGHWAYS

U.S. ROUTE

- STATE ROUTE
- CLASS 1
- CLASS 2 CLASS 3
- CLASS 4

ΓT

ĽĽ

- LEGAL TRAIL
- - ------ RAILROAD

GRAVEL

- LEGAL TRAIL

- DISCONTINUED

INACTIVE RAILROAD NFR NATIONAL FOREST ROAD

HIGHWAY CLASS CHANGE

SFH STATE FOREST HIGHWAY

= = UNIMPROVED OR PRIMITIVE

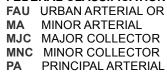
------ IMPASSABLE OR UNTRAVELED

SOIL OR GRADED AND DRAINED EARTH

- P PARK AND RIDE
- PUBLIC LAND GREEN MOUNTAIN NATIONAL FOREST INTERSTATE OR DIVIDED HIGHWAY STATE - HARD SURFACE OR PAVED PUBLIC LAND - STATE/MUNICIPAL TOWN - HARD SURFACE OR PAVED POLITICAL SUBDIVISIONS

STATE BOUNDARY

- --- COUNTY BOUNDARY
- --- TOWN BOUNDARY --- VILLAGE BOUNDARY
- --- URBAN COMPACT BOUNDARY
- S WATER BODY
- ── STREAM OR BROOK
- BRIDGE OR CULVERT
- BRIDGE OR CULVERT > 20' BRIDGE OR CULVERT 6' - 20'
- VOBCIT BRIDGE
- VOBCIT CULVERT > 6' **<u>B34</u> / <u>C34</u>** STATE BRIDGE OR CULVERT IDENTIFIER B34 / C34 TOWN BRIDGE OR CULVERT IDENTIFIER

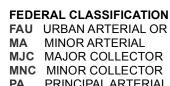


DISCLAIMER:

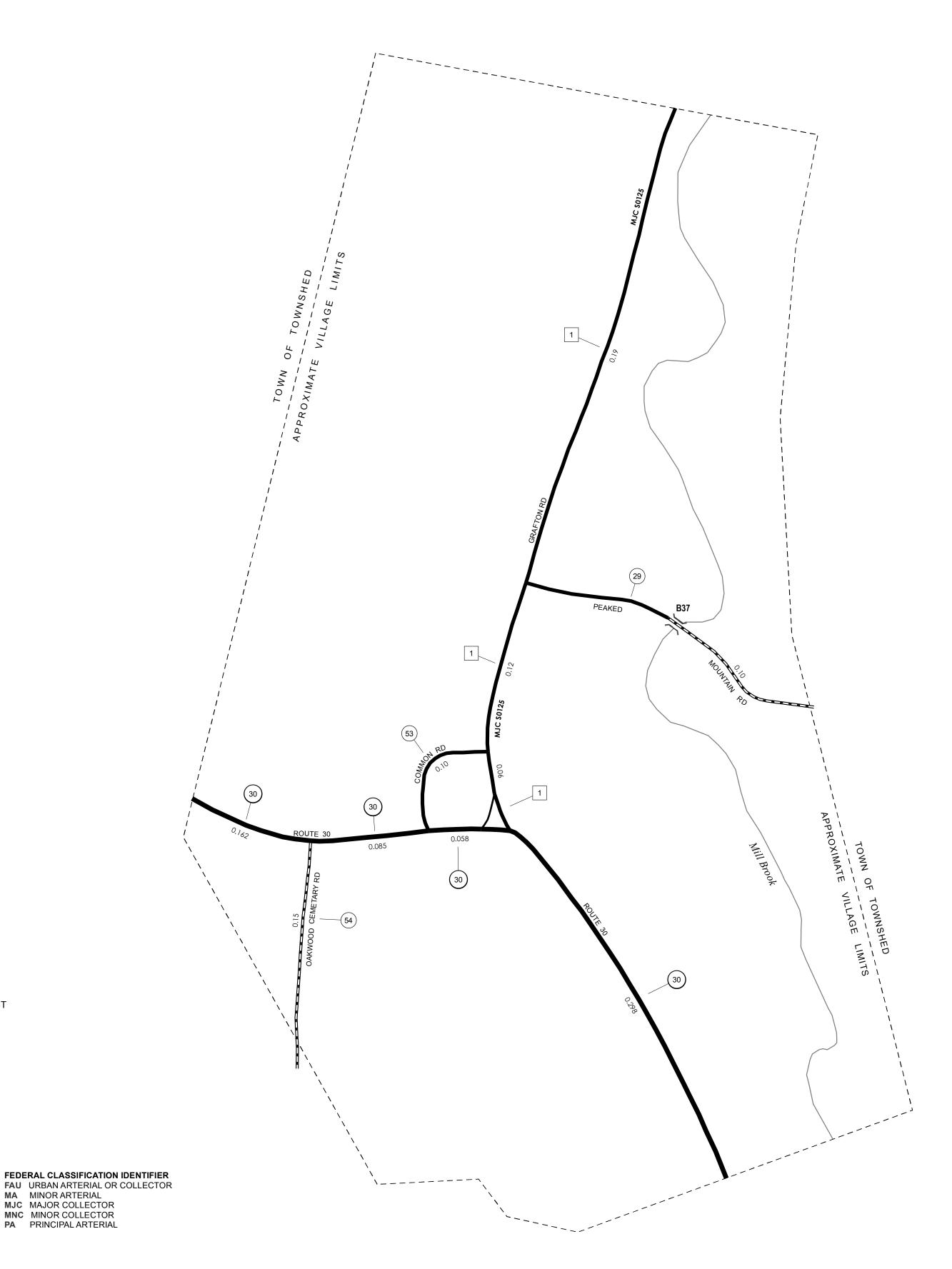
The untravelled highways (laid-out town highways), discontinued highways, and legal trails hereon are those of which the Agency of Transportation has record; others may exist.

Highway and bridge data by the Agency of Transportation. Town short structures are drawn from the Vermont Online Bridge & Culvert Inventory Tool (VOBCIT) database. All other data from the Vermont Center for Geographic Information. Only named streams are shown.

Vermont State Plane Coordinate System North American Datum of 1983 SPCS_Zone_Identifier: 4400 Geodetic Reference System 80 2,000-meter grid, Easting - Northing



6



486,000

TOWNSHEND VILLAGE, WINDHAM COUNTY - 2014

MILEAGE SU	IMMARY		
CLASS 2			
TH-1	0.370		
	TOTAL CLASS 2	0.370	
CLASS 3			
	TOTAL CLASS 3	0.35	
	TOTAL TOWN	0.720	
STATE HIC	GHWAY		
VT-30	0.603		
	TOTAL STATE HIGHWAY	0.603	
	TOTAL STATE	0.603	
TOTAL, TRAVELED HIGHWAYS, FEB. 10, 2014: 1.323			
(Excludes Class 4, Legal Trail, and Unidentified Corridor Mileage)			



VERMONT **GENERAL HIGHWAY MAP**

VERMONT

0.18

Village of Townshend

WINDHAM COUNTY

Transportation District #2

Prepared by the Vermont Agency of Transportation Division of Policy, Planning and Intermodal Development in cooperation with U.S. Department of Transportation Federal Highway Administration

> Mileage as of February 10, 2014 Map prepared October 03, 2014

SCALE 1:3,168

0.045 0.045 0.09 0.135 0 Miles 0.05 0 0.05 0.1 0.15 0.2

Kilometers