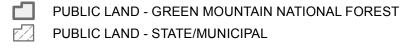
TOWNLENGTH IN MILESHWY.CLASSCLASSCLASS TOWN ROAD NAME 3 4 No. CHAMPLAIN ST 0.13 21 SOWLES ST 0.15 23 LAKE ST 0.42 24 VANTINE AV 0.13 25 0.06 PETERSON PL 48 WINTERS LN 0.08 52 JARVIS LN 53 0.06 WINTERS LN 53 0.29 MILK ST 57 0.11 58 0.06 FIRE HOUSE RD INDUSTRIAL PK RD 0.20 59 WOOD LN 0.08 61 WINTERS LANE EXT 0.14 62 TOTAL 1.91 0.00

HIGHWAYS

- U.S. ROUTE
- STATE ROUTE
- CLASS 1
- CLASS 2
- CLASS 3 CLASS 4
- ΓT, LEGAL TRAIL
- ----- INTERSTATE OR DIVIDED HIGHWAY STATE - HARD SURFACE OR PAVED
- TOWN HARD SURFACE OR PAVED
- GRAVEL
- SOIL OR GRADED AND DRAINED EARTH
- = = UNIMPROVED OR PRIMITIVE ------ IMPASSABLE OR UNTRAVELED
- LT- LEGAL TRAIL
- DISCONTINUED
- HIGHWAY CLASS CHANGE
- ------ RAILROAD
- INACTIVE RAILROAD
- NFR NATIONAL FOREST ROAD
- SFH STATE FOREST HIGHWAY
- P PARK AND RIDE



- POLITICAL SUBDIVISIONS
- STATE BOUNDARY
- --- COUNTY BOUNDARY
- --- TOWN BOUNDARY
- --- VILLAGE BOUNDARY
- --- URBAN COMPACT BOUNDARY S WATER BODY
- ── STREAM OR BROOK
- BRIDGE OR CULVERT
- BRIDGE OR CULVERT > 20'
- BRIDGE OR CULVERT 6' 20'
- VOBCIT BRIDGE VOBCIT CULVERT > 6'

<u>B34</u> / <u>C34</u> STATE BRIDGE OR CULVERT IDENTIFIER B34 / C34 TOWN BRIDGE OR CULVERT IDENTIFIER

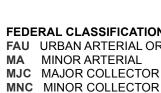
MNC MINOR COLLECTOR PA PRINCIPAL ARTERIAL

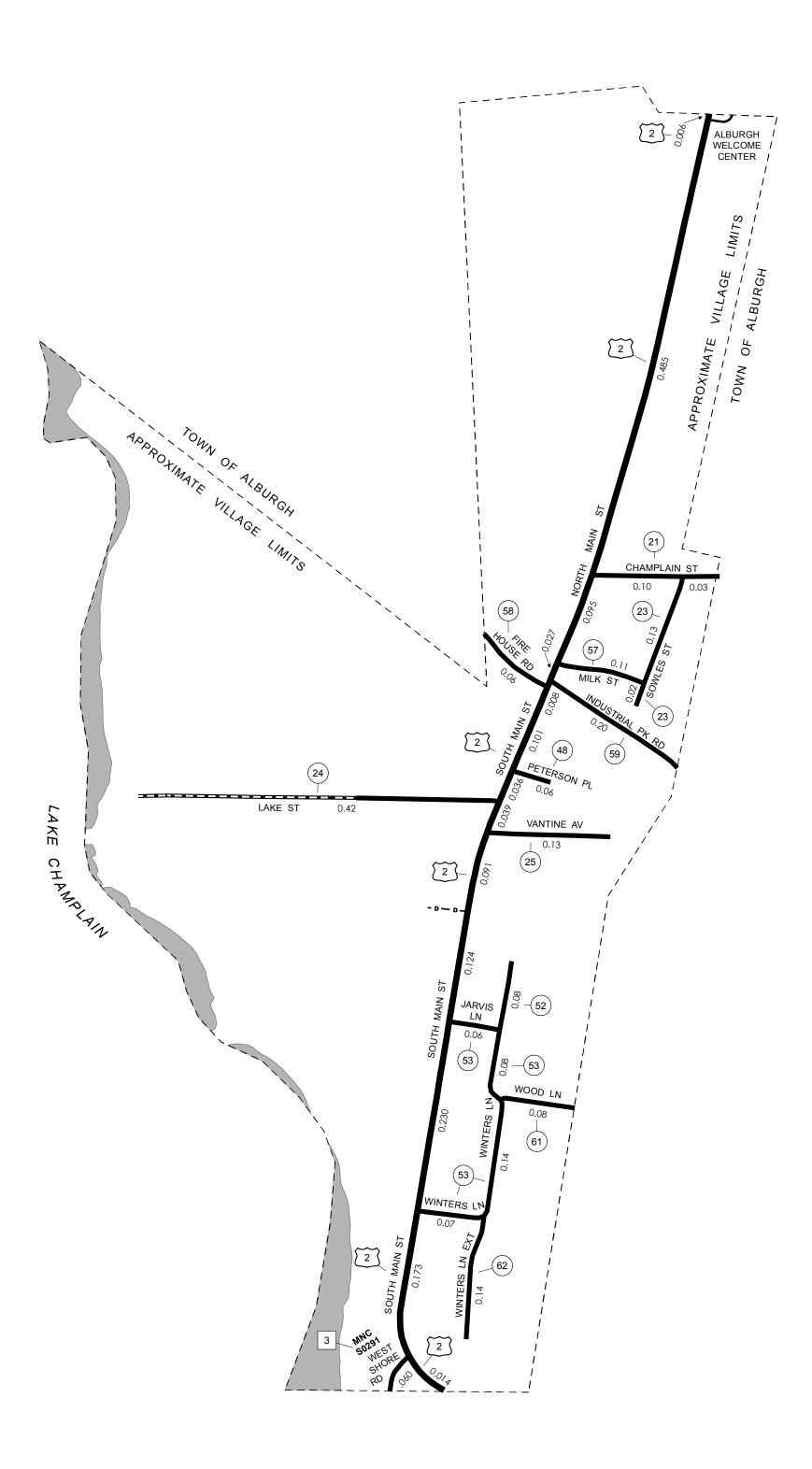
DISCLAIMER:

The untravelled highways (laid-out town highways), discontinued highways, and legal trails hereon are those of which the Agency of Transportation has record; others may exist.

Highway and bridge data by the Agency of Transportation. Town short structures are drawn from the Vermont Online Bridge & Culvert Inventory Tool (VOBCIT) database. All other data from the Vermont Center for Geographic Information. Only named streams are shown.

Vermont State Plane Coordinate System North American Datum of 1983 SPCS_Zone_Identifier: 4400 Geodetic Reference System 80 2,000-meter grid, Easting - Northing





FEDERAL CLASSIFICATION IDENTIFIER FAU URBAN ARTERIAL OR COLLECTOR

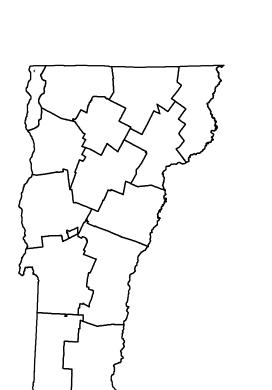
436,000

ALBURGH VILLAGE, GRAND ISLE COUNTY - 2015

438,000

| MILEAGE SUMM | ARY | | |
|--|------------------|-------|-------|
| CLASS 2 | | | |
| TH-3 | 0.060 | | |
| | TOTAL CLASS 2 | 0.060 | |
| CLASS 3 | | | |
| | TOTAL CLASS 3 | 1.91 | |
| | TOTAL TOWN | 1.970 | |
| US HIGHWAY | | | |
| US-2 | 1.429 | | |
| | TOTAL US HIGHWAY | 1.429 | |
| | TOTAL STATE | 1.429 | |
| TOTAL, TRAVELED HIGHWAYS, FEB. 10, 2015: | | | 3.399 |

(Excludes Class 4, Legal Trail, and Unidentified Corridor Mileage)



VERMONT **GENERAL HIGHWAY MAP**

VERMONT

Village of Alburgh

GRAND ISLE COUNTY

Transportation District #8 Prepared by the

Vermont Agency of Transportation Division of Policy, Planning and Intermodal Development in cooperation with U.S. Department of Transportation Federal Highway Administration

> Mileage as of February 10, 2015 Map prepared June 17, 2015

SCALE 1:6,336

0.1 0.2 0.3 0 Miles 0.1 0 0.1 0.2 0.3 0.4 Kilometers

0.4

438,000

0.1