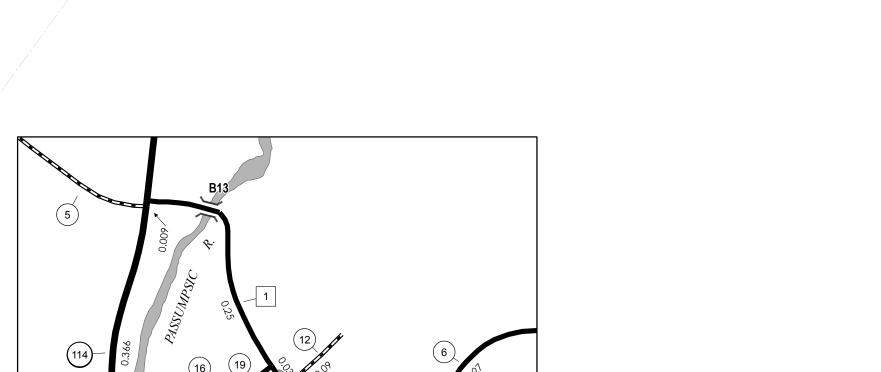
County-Town Code: 0508

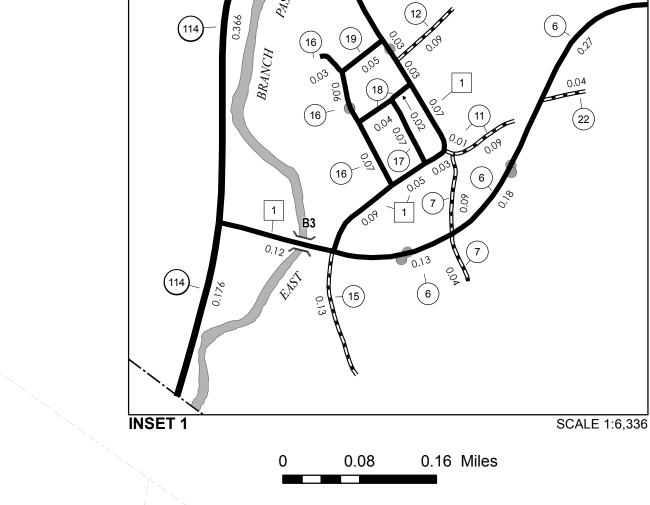
000

232



548,000

544,000



HIGHWAYS POLITICAL SUBDIVISIONS INTERSTATE OR DIVIDED HIGHWAY **STATE BOUNDARY** STATE - HARD SURFACE OR PAVED TOWN - HARD SURFACE OR PAVED ---- COUNTY BOUNDARY U.S. ROUTE GRAVEL --- TOWN BOUNDARY SOIL OR GRADED AND DRAINED EARTH --- VILLAGE BOUNDARY STATE ROUTE --- URBAN COMPACT BOUNDARY = = UNIMPROVED OR PRIMITIVE CLASS 1 S WATER BODY -u-u IMPASSABLE OR UNTRAVELED -LT-LT LEGAL TRAIL STREAM OR BROOK CLASS 2 BRIDGE OR CULVERT --- DISCONTINUED FEDERAL CLASSIFICATION IDENTIFIER CLASS 3 MA MINOR ARTERIAL BRIDGE OR CULVERT > 20' HIGHWAY CLASS CHANGE MJC MAJOR COLLECTOR BRIDGE OR CULVERT 6' - 20' ------ RAILROAD MNC MINOR COLLECTOR CLASS 4 PA PRINCIPAL ARTERIAL BIKE PATH STRUCTURE INACTIVE RAILROAD LT LEGAL TRAIL PUBLIC LAND - NATIONAL FOREST VOBCIT BRIDGE P PARK AND RIDE PUBLIC LAND - STATE/MUNICIPAL VOBCIT CULVERT > 6' NFR NATIONAL FOREST ROAD

**SFH** STATE FOREST HIGHWAY

544,000

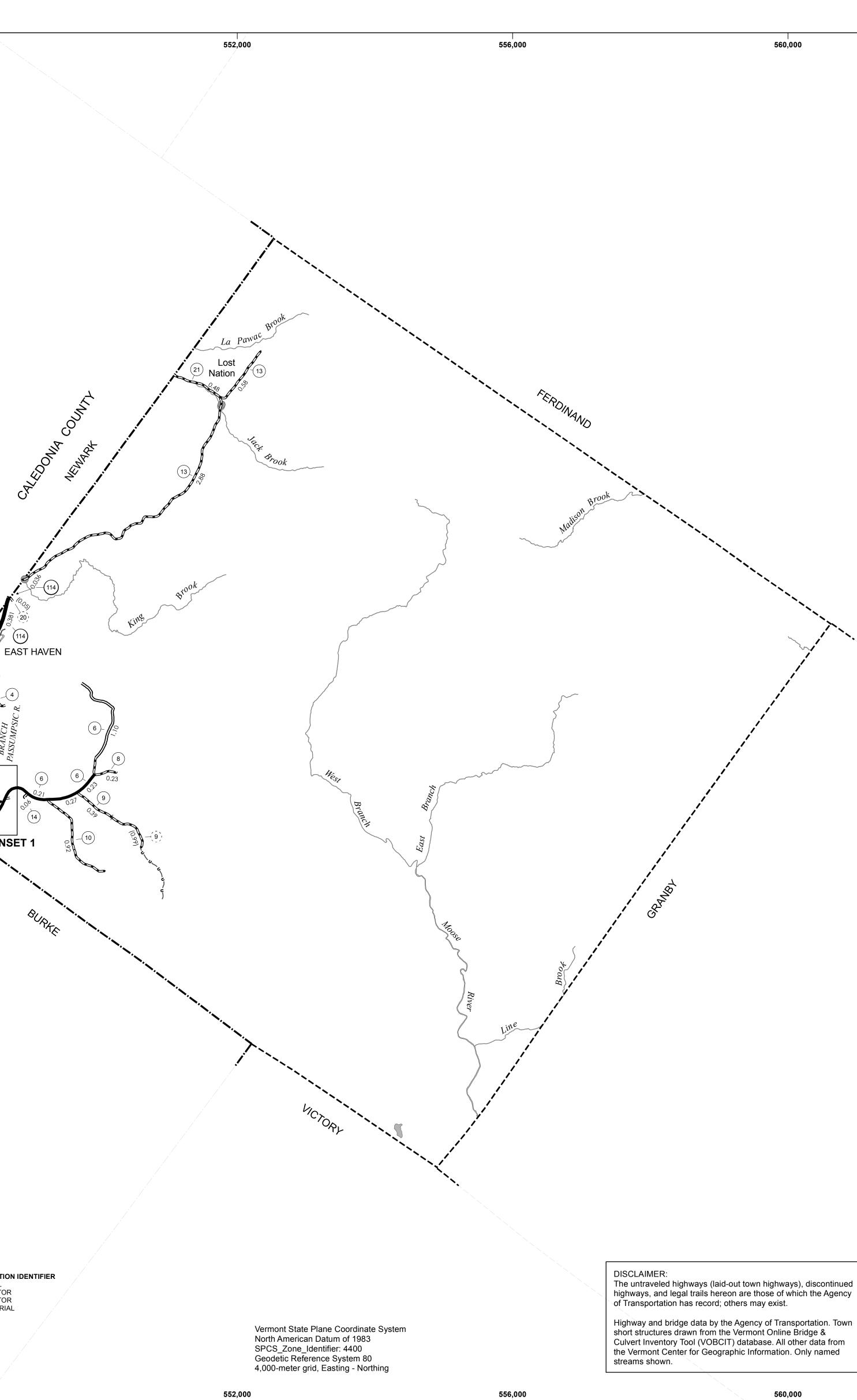
**<u>B34</u>**7**<u>C34</u>** STATE BRIDGE OR CULVERT IDENTIFIER B34 / C34 TOWN BRIDGE OR CULVERT IDENTIFIER

EAST HAVEN

INSET 1

548,000

For more information contact: Vermont Agency of Transportation, Division of Policy, Planning & Intermodal Development - Mapping Section, 1 National Life Drive, Montpelier, VT 05633-5001 Telephone: 802-828-2600.



560,000

## EAST HAVEN, ESSEX COUNTY - 2017

564,000

(0.05)

1.04

2.39 0.13 0.23 0.39 0.92 0.10 0.09 3.46 0.06 0.13 0.16

0.16

0.07

0.06 0.05

0.48 0.04

10.32

13 14 15

16

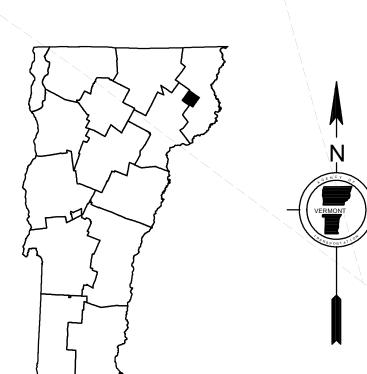
17

18 19 20

21

22 TOTAL

						248,000 
MILEAGE SUMMA CLASS 2	RY					
TH-1 CLASS 3		0.670 TOTAL CL	ASS 2	0.670		
	· · · ·	TOTAL CLA TOTAL 1		10.32 <b>10.990</b>		
STATE HIGHWA VT-114		2.220		0.000		
UI/	TAL S	TATE HIGI TOTAL S		2.220 <b>2.220</b>		
TOTAL, TRAVE (Excludes Class 4 and				10, 2017:	13.210	
т	OWN	LENGTH	IN MILES			8
н	WY. No.	CLASS 3	CLASS 4			244,000
	3 4 5 6 7 8 9 10 11 12 13 14	0.15 0.31 1.10 2.39 0.13 0.23 0.39 0.92 0.10 0.09 3.46 0.06	(0.99)			



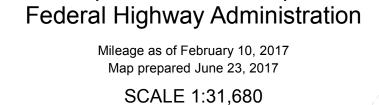
## VERMONT **GENERAL HIGHWAY MAP**

## **Town of East Haven**

ESSEX COUNTY

Transportation District #7

Prepared by the Vermont Agency of Transportation Division of Policy, Planning and Intermodal Development in cooperation with U.S. Department of Transportation



0.5 05 Miles 0.5 0 0.5 1 1.5 2 Kilometers

560,000

564,000