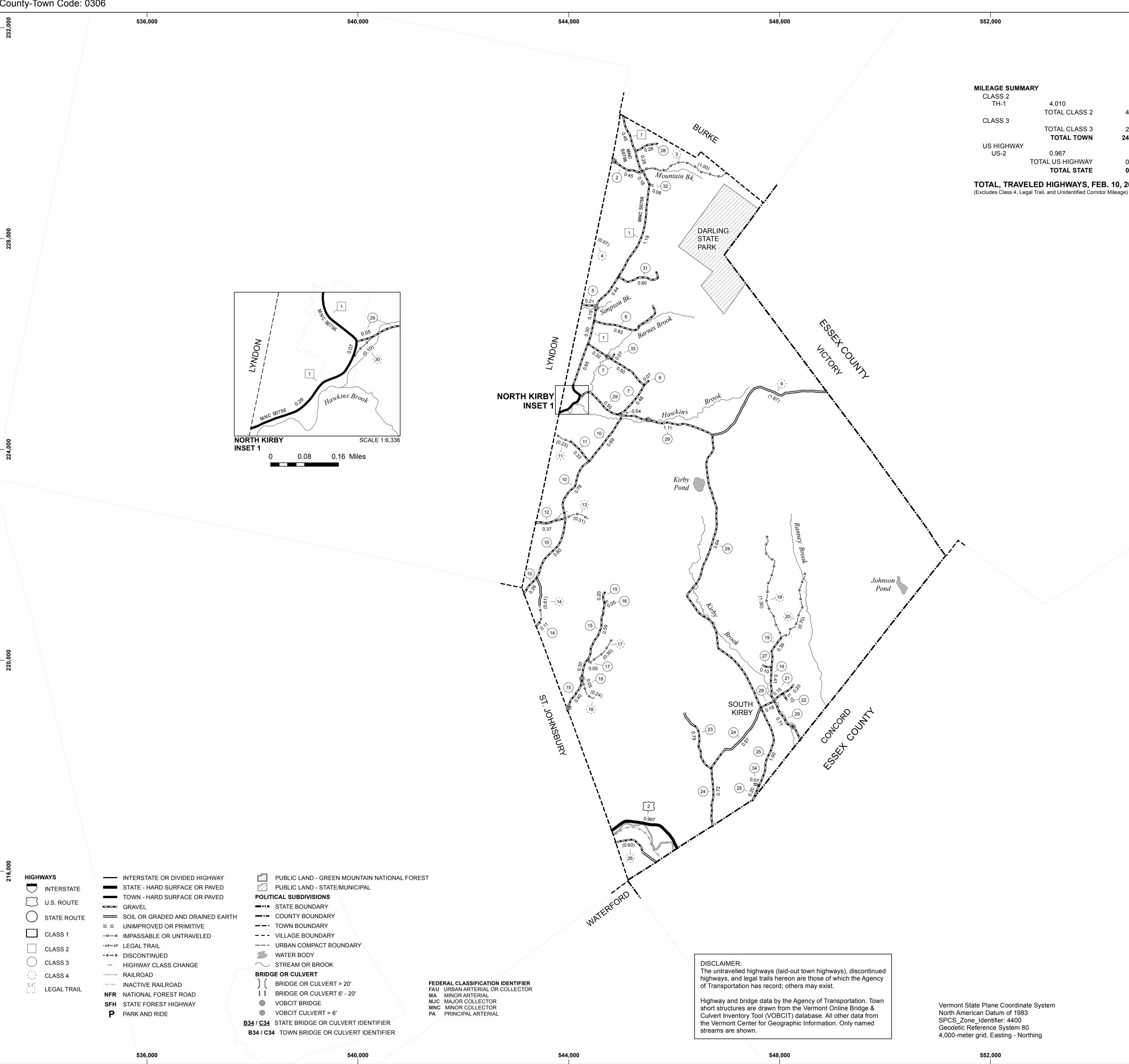
## County-Town Code: 0306



For more information contact: Vermont Agency of Transportation, Division of Policy, Planning & Intermodal Development - Mapping Section, 1 National Life Drive, Montpelier, VT 05633-5001 Telephone: 802-828-2600.

SPCS\_Zone\_Identifier: 4400 Geodetic Reference System 80 4,000-meter grid, Easting - Northing

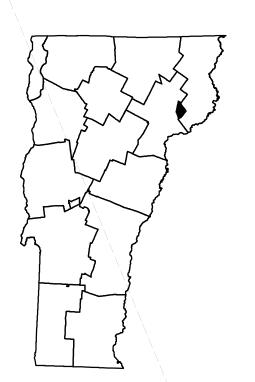
# **KIRBY, CALEDONIA COUNTY - 2014**

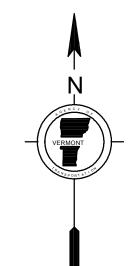
560,000

### 556,000

TOTAL, TRAVELED HIGHWAYS, FEB. 10, 2014:			25.257
	TOTAL STATE	0.967	
	TOTAL US HIGHWAY	0.967	
US-2	0.967		
<b>US HIGHWAY</b>			
	TOTAL TOWN	24.290	
	TOTAL CLASS 3	20.28	
CLASS 3			
	TOTAL CLASS 2	4.010	
TH-1	4.010		
CLASS 2			

TOWN LENGTH IN MILES HWY. CLASS CLASS 3 No. 4 0.45 (1.00) (0.07) 0.21 0.93 6 1.30 0.07 8 (1.67) 9 2.53 10 11 0.33 (0.23) 12 0.37 13 (0.31) 0.11 14 (0.61) 15 1.49 16 0.05 17 0.05 (0.30) 0.05 0.80 (0.24) 18 19 (1.30) (0.70) 20 0.35 21 22 23 24 0.10 0.79 1.69 25 1.20 26 (0.60)27 0.10 28 29 0.28 6.23 31 0.60 0.06 32 33 34 0.07 0.07 TOTAL 20.28 7.03 LENGTH IN MILES TOWN "NOT UP TO HWY. STANDARD" No 30 (0.10) TOTAL 0.10 \* The sections of the town highways listed above are legally Class 3, but have been deemed "Not Up To Standard" and are functionally Class 4 Town Highways





## VERMONT **GENERAL HIGHWAY MAP**

# Town of Kirby

## CALEDONIA COUNTY

Transportation District #7

Prepared by the Vermont Agency of Transportation Division of Policy, Planning and Intermodal Development in cooperation with U.S. Department of Transportation



