

V:\Projects\Shared\Mapping_MappingSection_DataDictionary\RDSMALL_UserGuide\2020_May\VTrans_Road_Centerline_User_Guide_20200501.docx

TABLE OF CONTENTS

INTRODUCTION	4
User Guide Background	4
Background of the Road Centerline Data Set	4
Release Notes – 2020-05-01	5
Terminology	5
DATA DESIGN AND MODEL	6
Model Features	6
Units and Coordinate System	7
Most Often Used Fields	8
Associating External Information to the Data Layer	9
MAINTENANCE REQUIREMENTS	
General Assumptions	
Data Management	
Unique Version of the Current Data	
Topology Standard	
Tracking Updates	
Quality Control Procedures	
Attributes: Some Special Cases	
APPENDIX A	15
ATTRIBUTE CODING SCHEME	
APPENDIX B	44
FIELD ORDER	
ATTRIBUTES WITH DEFAULT VALUES	
ATTRIBUTES WITH UNOFFICIAL DEFAULT VALUES	
ATTRIBUTES WITH DOMAINS	
APPENDIX C	47
AGENCY ASSIGNMENT OF ATTRIBUTES	
APPENDIX D	
CTCODE LIST (by county)	
APPENDIX E	
UA CODES	
APPENDIX F	

VTRANS ROAD CENTERLINE SPATIAL DATA USER GUIDE

VERMONT POLITICAL DIVISIONS	52
APPENDIX G	
TOWN HIGHWAY DEFINITIONS AND CLASSIFICATION	
APPENDIX H	
RTNAME vs HWYSIGN	

INTRODUCTION

The Vermont Agency of Transportation (VTrans) Road Centerline data layer contains all town and state highways, as well as many private roads. This dataset goes by various names depending on the organization and its storage within the organization. Some of the names include: All Roads, TransRoad_RDS, Trans_RDS, rdsmall (roads - master - all), and VT Road Centerline.

User Guide Background

This User Guide is a reincarnation of the "VGIS Handbook Part 2 – Standards Section G Road Centerline Spatial Data Standard" version 2005. Much of the introductory narrative of this version is heavily borrowed from the 2005 Standard which was initiated by the Vermont Center for Geographic Information (VCGI). The original purpose of the VCGI standard was to draft a document which would be used as a frame of reference for the coordinated maintenance of a single "master" road centerline data layer.

Background of the Road Centerline Data Set

The original road centerline data set was digitized by Greenhorne & O'Mara Inc. in 1991-1992. Many subsequent updates were made by Regional Planning Commissions (RPC's), their contractors, and VCGI who was the steward of the data layer between 1992 and 2004. They were responsible for coordinating update efforts and for quality control. In 2004, VTrans became the steward and has taken over the update and maintenance of the road centerline data layer.

Another statewide road centerline data layer was created in February 1996 when the Vermont E911 program enhanced the original road centerline data with road names and address range information.

Over the years, two "master" road centerline data layers have evolved, one especially designed for E911 functional needs and another one configured for Vermont Agency of Transportation (VTrans) needs.

For many years, the two organizations have been working toward returning to the concept of one single "master" road centerline data layer, but for practical, everyday needs, it continues to be more effective for each agency to maintain the separate layers with certain fields coordinated between the two.

The VTrans' data layer has been revised to match "Official" highway mileage. It is the most reliable source for official VTrans road class (AOTCLASS) information. However, this layer may not include every private road, and the road name information may not match perfectly with the E911 roads data layer. The E911 centerline layer maintained by VT's E911 Board includes all private roads and generally more reliable road name and address information.

In 2013, the two organizations synchronized the schema between the two data layers with some fields being primarily E911 fields and others being VTrans fields. The fields that are E911's have not been fully populated in the VTrans data releases since 2013. The agency maintaining each field is identified in the data dictionary section of the user guide and in appendices A and B.

In 2017, VTrans removed many of the E911 specific fields from the road centerline data layer, as many of these fields were not being maintained and were null. This has streamlined the data, but VTrans retains the SEGMENTID field that allows for a linkage with the E911 road data, where conflation has occurred.

Release Notes - 2020-05-01

Primary cut of 2020 road centerlines with updates from the 2020 Mileage Certificates plus other updates completed since 2019-12-31. This dataset will be used to generate the official 2020 Town Highway Maps. The data has been internally QA/QC'd by the VTrans Mapping Section and posted on the Vermont Open Geodata Portal at

http://geodata.vermont.gov/datasets/VTrans::vt-road-centerline. Due to software limitations, field attribute details are not included in the Esri metadata associated with this release. Field attribute details are available in the "VTrans Road Centerline Spatial Data User Guide" available online through the Vermont Open Geodata Portal

(<u>http://geodata.vermont.gov/datasets/VTrans::vt-road-centerline</u>), the VTrans Mapping Section website

(https://vtransmaps.vermont.gov/Maps/Publications/VTrans_Road_Centerline_User_Guide_202 00501.pdf), or by contacting the VTrans Mapping Section. Contact_Person: Johnathan Croft. Editing VTrans personnel: Sara Moulton, Michael Trunzo, and Kerry Alley.

Fields removed or renamed

(none were removed or renamed)

Fields added

(none were added)

Terminology

The following terminology is used in this user guide:

Road	An open public or private way for the passage of persons and vehicles
Road segment	Portion of a road defined by a beginning and ending point (node).
Arc	A representation of a line in the GIS software defined by a beginning
	and ending point (node)
Feature tracking	Tracking of changes to individual features in the data layer, i.e., road
	segments.
Node	The beginning or ending point of a line.
Divided highway	"A multi-lane facility with a curbed or positive barrier median, or a
	median that is at least 4 feet in width." ¹
FHWA	"Federal Highway Administration (FHWA) provides stewardship over
	the construction, maintenance and preservation of the Nation's
	highways, bridges and tunnels. FHWA also conducts research and
	provides technical assistance to state and local agencies in an effort to
	improve safety, mobility, and livability, and encourage innovation." ²

HPM	IS	"The HPMS is a national level highway information system that
		includes data on the extent, condition, performance, use and operating
		characteristics of the nation's highways." ³

Source

- 1. "HPMS Field Manual Appendix B. Glossary." *Federal Highway Administration*, Dec. 2016, https://www.fhwa.dot.gov/policyinformation/hpms/fieldmanual/page11.cfm.
- 2. "What We Do." *Home* | *Federal Highway Administration*, Federal Highway Administration, www.fhwa.dot.gov/.
- 3. Office of Highway Policy Information. "Highway Performance Monitoring System (HPMS)." *Federal Highway Administration*, 22 Feb. 2018, https://www.fhwa.dot.gov/policyinformation/hpms.cfm.

DATA DESIGN AND MODEL

The road centerline data model has been developed and is maintained within an Esri ArcGIS geodatabase data model. This polyline data layer is stored in a relational database with a table that contains a series of fields, as well as the binary geometry objects.

Model Features

Road Feature: A digital representation of a "real world" entity called a "road". A road feature is defined by "road segments" and road segments have uniform attributes. They are represented by a line (arc) composed of a series of vertices. The beginning and ending point of a road segment is defined by a "node". The nodes are virtual features and are not physical points in the data layer. VTrans has built an intersection data layer that leverages the representation of the nodes from the road centerline data layer. VTrans does not include non-linear geometry, true curves, or Bezier curves in the road centerline data, as these features break several linear referencing operations in a resultant data product.

Each road segment has a unique identifier statewide that is composed of the following: (FIPS8 + ARCID = FAID). Other attributes associated with road segments are outlined in the "Attribute Coding Scheme" section of this user guide. Figure 1 illustrates the relationships between road segments.

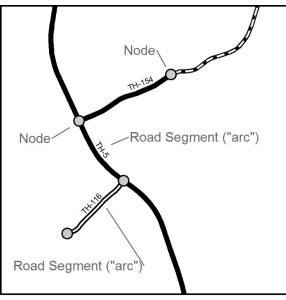


Figure 1

Units and Coordinate System

The data layer is in the Vermont State Plane Coordinate System based on the North American Datum (NAD) of 1983. The coordinates are stored in meters. This is the standard data coordinate system used by VCGI.

Details NAD_1983_StatePlane_Vermont_FIPS_4400 WKID: 32145 Authority: EPSG

Projection: Transverse_Mercator False_Easting: 500000.0 False_Northing: 0.0 Central_Meridian: -72.5 Scale_Factor: 0.9999642857142858 Latitude_Of_Origin: 42.5 Linear Unit: Meter (1.0)

Geographic Coordinate System: GCS_North_American_1983 Angular Unit: Degree (0.0174532925199433) Prime Meridian: Greenwich (0.0) Datum: D_North_American_1983 Spheroid: GRS_1980 Semimajor Axis: 6378137.0 Semiminor Axis: 6356752.314140356 Inverse Flattening: 298.257222101

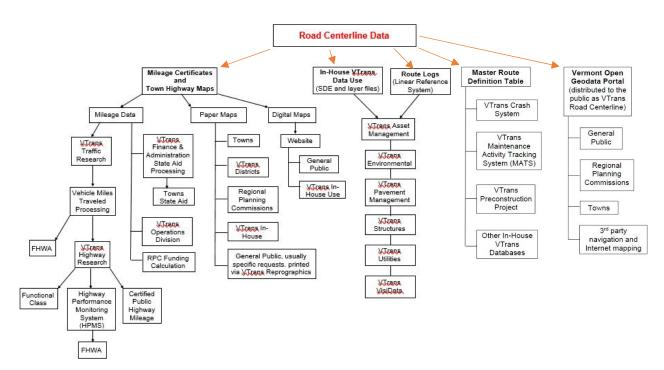
According to Vermont statute, the Vermont Coordinate System 1983 will be the sole system for projects commenced after January 1, 2000.

VTRANS ROAD CENTERLINE SPATIAL DATA USER GUIDE

Vermont Statutes Annotated, Title 1 General Provisions, Chapter 17 Vermont Coordinate System (http://legislature.vermont.gov/statutes/chapter/01/017).

Most Often Used Fields

The road centerline data layer is used in a variety of ways and is the foundation for many derivative products, as diagramed in the illustration below. Because the road centerline dataset is designed for such a variety of purposes, some fields are "more used" than others depending on the application. Probably the two fields that are "the" most used are AOTCLASS and AOTMILES.



Here are some of the other fields and the context in which they are most often used.

Behind the scenes use - data maintenance

FAID (a concatenation of FIPS8 and ARCID) UPDACT LOCMETH SRCORG ARCMILES

For production of the town highway maps

AOTCLASS RTNAME RTNUMBER_N SURFACETYPE CTCODE UA CTUA (a combination of CTCODE and UA) AOTMILES CERTYEAR NUTS PENT

Other map production

TOWNGEOID RDFLNAME RPCCLASS

Federal Reporting

NHS FUNCL TWN_LR ETE_LR Urban_Code FED_AID Facility_Type Ownership

More detail about all the fields can be found in the appendices.

Associating External Information to the Data Layer

More detailed information about the specific fields referenced in this section can be found in the data dictionary section of the user guide.

Unique Feature Identifier:

Each road segment (arc) has a unique identifier, FAID (a concatenation of FIPS8 + ARCID). These ID's are primarily designed for feature tracking linkage to internal VTrans data to support the Town Highway Map production, and quality control. However, users can potentially associate attribute information to specific arcs via this feature.

Pros: User only needs FAID (or FIPS8 + ARCID) in their database Does not require address matching or linear referencing software

Cons:

The user must re-fresh their database as features are modified and retired Does not allow user to locate point events User can only associate information along the entire length of the road segment with the assigned ARCID. Unique Road Name:

Many road segments (arcs) have a road name identifier codes. There are two fields in the data that hold this data, RDNAME and GEONAMEID. RDNAME is maintained by VTrans and generally is equal to E911's GEONAMEID field. VTrans generally defers to E911 in the identification of road names.

Two other fields are associated with road names, RDFLNAME (road full name) and PRIMARYNAME. Here is how the four name fields relate to each other:

number identifier: VTrans RDNAME = E911 GEONAMEID text identifier: VTrans RDFLNAME = E911 PRIMARYNAME

MAINTENANCE REQUIREMENTS

This section defines data maintenance requirements.

In brief, updates include the following:

- All attributes must be assigned valid values as described in the attribute coding scheme section of this user guide.
- Attribute updates do not need to be recorded, but the change may be noticed by the editor tracking system
- When data topology is modified (by adding, deleting, splitting or joining arcs), the action will be recorded in a 1-character "update action" field (UPDACT).

General Assumptions

Maintenance is based on the following general assumptions:

Data Management

VTrans is the current data manager for the road centerline data and has responsibility for assuring the data are updated in a consistent manner. Most references to VTrans in the user guide are for convenience and should read 'data management coordinator' (which could change in the future).

Unique Version of the Current Data

At any given time there will be only <u>one</u> copy of the current data upon which updates are performed. VTrans is in charge of the master data set.

Topology Standard

All updates must preserve proper topology: no overlapping arcs, no unnecessary pseudo nodes, no un-snapped nodes, and no improper dangles. Unlike some topology models, this one includes nodes at not-at-grade intersections.

Tracking Updates

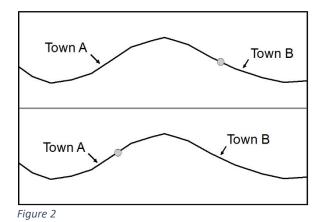
The FAID is a unique feature identifier assigned to each arc in the road centerline dataset. The UPDACT field is coded by VTrans in order to identify changes made to the feature (arc/road segment). This allows VTrans to document specific changes made to the data layer, including additions, splits, merged arcs and moved arcs. The FAID is also used for quality control.

Modifications to the arc topology are tracked via the UPDACT field. To enable this process, data developers must record any changes made to the arc topology in the UPDACT field with the following codes:

UPDACT	Action
Α	Added arc (i.e., a new arc)
М	Moved arc (by reshaping the arc, moving a node, moving or deleting a vertex,
	or other action altering the shape of the arc.
S	Split arc (both new arcs are coded 'S')
U	Unsplit arcs (originally 2 or more arcs)

Due the shear volume of arcs that are moved to improve the geometry to the most recent high resolution orthophotography from originally digitized arcs from the 1990's, "M" is reserved for major moves of a road segment where a true highway realignment has occurred. Cartographic alignments are not being tracked using the "M" code in the UPDACT at this time.

Note that for S (split) and U (unsplit), the locations of the vertices are unchanged. The shapes (and combined lengths) of the arcs remain the same, but nodes have been added, removed or moved along the arcs.



Moving a pseudo node is sometimes required to modify the location where an attribute changes. For example, in Figure 2 a pseudo node needed to be moved to change the location of a town boundary. All of the attributes for the two arcs remain the same; only the location of the pseudo node has changed. This entails splitting and unsplitting the two arcs, and therefore would be coded as 'S' or 'U'.

Sometimes an arc may be modified more than once, in which case either of the appropriate UPDACT codes can be assigned. For example, an arc might be reshaped and then split. In such a case, the arcs could be coded with an 'S' (split). Although it is not critical, it is preferable for the 'S' (split) code to take precedence over the 'M' code. Likewise, 'A' (added arc) takes precedence of other codes, so that if an added arc is later split. the UPDACT code should remain 'A'. Routine cartographic realignments or subtle changes are generally not coded as a 'M' (move).

The coding hierarchy is outlined below:

UPDACT Hierarchy

- 1. A (Addition)
- 2. S (Split)
- 3. U (Unsplit)
- 4. M (Move)

It is not necessary to record changes to attributes.

Quality Control Procedures

VTrans has developed quality control (QC) procedures for checking road attributes and topology errors.

These procedures include:

- Checks for invalid attribute values.
- Incorrect topology: intersecting arcs errors, unnecessary pseudo nodes, un-snapped nodes, improper dangles, and short arcs.
- Checks for illogical combinations of attribute values (i.e., a gravel interstate highway).
- Mileage checks against the town mileage totals by class from the Mileage Certificates.

Attributes: Some Special Cases

Several road attributes are discussed below regarding the update process.

FIPS8 – TOWNGEOID - CTCODE and UA

The FIPS8, TOWNGEOID, and CTCODE codes identify the town to which each arc belongs, according to VTrans highway maps. The UA code is used to identify villages and urban compacts below the FIPS8 – TOWNGEOID – CTCODE level. Agreement with VTrans highway maps is often based on the shape of the road, or on measured distances on the VTrans maps. Therefore, the FIPS8-TOWNGEOID-CTCODE/UA coding may not agree perfectly with the VCGI BNDHASH or other town boundary layers. VTrans Mapping works in conjunction with E911 and VCGI on improving the accuracy of the town boundary data, but there are several areas that remain ambiguous and have not been well defined, creating mismatch with the road centerline arcs and the town boundaries.

ARCID - FAID

The ARCID is unique within each town, hence the concatenation of FIPS8 and ARCID constitute a statewide-unique number for each arc into the field FAID (<u>FIPS8 + ARCID +</u><u>ID</u>entifier). The FAID is used for reporting errors, for quality control, for tracking modifications to the data, and linkage to other data layers used in the production of the Town Highway Maps or VTrans Mapping Section work flows.

- Several actions warrant special consideration for the ARCID / FAID:

- New arcs will be assigned new, unique ARCID / FAID codes by the data developer, such that the codes are unique to their towns. ARCID will never be reused.

- If the FIPS8 code of an arc is changed (putting the arc into a new town), then the ARCID must be modified so that it is unique within the arc's new town. *Care must be taken to assure that unique ARCID / FAID codes are maintained when editing near a town boundary*.

- When an arc is split, both arcs will be assigned new ARCID / FAID's. The FAID is retired, as it represents an arc that no longer exists and the 2 new segments gain new FAID values that are the next in sequence.

VTRANS ROAD CENTERLINE SPATIAL DATA USER GUIDE

- When two (or more) arcs are joined, the resulting arc will be assigned a new ARCID / FAID.

New ARCID codes should be added in sequential order, starting with the next available ARCID (1 more than the current maximum for the given town). ARCID's will <u>never</u> be reused.

AOTCLASS

The AOTCLASS field contains the "official" highway classification as assigned by VTrans. The classification of town highways is defined in Vermont State Statutes in 19 V.S.A. § 302 (https://legislature.vermont.gov/statutes/section/19/003/00302, see also Appendix G). VTrans Mapping annually receives Mileage Certificates that include classification and mileage changes, which prompts updates to the road centerline data layer.

LOCMETH

When roads are added, or if they are reshaped based on new information, the LOCMETH field must record the method used to capture the information. The location method provides insight to the accuracy of how the centerline has been derived and rendered in the data.

UPDATENOTES

While not required, characteristics of some edits are recorded in the UPDATENOTES field to provide additional insight into an edit on a road segment.

RDNAME & RDFLNAME

Road names assigned to arcs via the RDNAME/RDFLNAME fields must be based on "official" E911 information. VTrans will attempt to maintain synchronization with E911 roads data (excluding address range). Occasionally, VTrans receives information from the town regarding a road name before it shows up in the E911 data. In these instances, the road name is recoded in the RDFLNAME field and 9999999 is recorded in the RDNAME field. The PRIMARYNAME and GEONAMEID are conflated from E911 data, as well as the other alias names.

APPENDIX A

ATTRIBUTE CODING SCHEME

NOTE: The numeric indexing for each attribute corresponds to the order in which that field appears in the dataset's attribute table. Reference tables for the attributes appear in the appendices.

1 – OBJECTID

Maintained by: Esri Type: Object ID Required: True Editable: False Description: Sequential unique whole numbers that are automatically generated.

2 – SEGMENTID

Maintained by: E911 Type: Long Integer Required: False Editable: True Nullable: True Default: N/A Domain: N/A Precision: 10 Description: A unique numeric value assigned by the software for each feature. This attribute has been conflated from the E911 road centerline data, allowing for VTrans and E911 to link the two road centerlined

conflated from the E911 road centerline data, allowing for VTrans and E911 to link the two road centerline data layers and validate attributes.

3 - ARCID

Maintained by: VTrans Type: Long Integer Required: False Editable: True Nullable: True Default: N/A Domain: N/A Precision: 10 Description: The ARCID is a unique arc identifier within each municipality (town, city, grant or gore). When combined with the FIPS8 code, this provides a unique arc identifier statewide. A redefined item, FAID contains both FIPS8 and ARCID within the road centerline dataset. The ARCID can be used for

• New arcs must be assigned ARCIDs unique to their towns.

error reporting, and is used to aid in quality control of updated data.

- When an arc is split, both arcs will be assigned new ARCIDs.
- When two (or more) arcs are joined, the resulting arc will be assigned a new ARCID.
- If the FIPS8 code of an arc is changed (putting the arc into a new town), then the ARCID must be modified to make it unique with the arc's new town. *Care must be taken to assure that unique ARCID codes are maintained when editing near a town boundary.*

The ARCID is not changed when an arc is only moved or reshaped.

New ARCID codes should be added in sequential order, starting with the next available ARCID (1 more than the current maximum for the given town). ARCIDs will <u>never</u> be reused. In summary, any data updates must maintain unique ARCIDs within each municipality.

4 – PD

Maintained by: E911 Type: String Required: False Editable: True Nullable: True Default: N/A Domain: N/A Length: 10 Description: Prefix road direction, previously named PRE.DIR; incompletely populated in this release. Field values: E = EastN = NorthNE = NortheastNW = Northwest S = SouthSE = SoutheastSW = Southwest W = West

5 - PT

Maintained by: E911 Type: String Required: False Editable: True Nullable: True Default: N/A Domain: N/A Length: 10 Description: Prefix type; incompletely populated in this release.

6 – SN

Maintained by: E911 Type: String Required: False Editable: True Nullable: True Default: N/A Domain: N/A Length: 80 Description: Street name; incompletely populated in this release.

7 - ST

Maintained by: E911 Type: String Required: False Editable: True Nullable: True Default: N/A Domain: N/A Length: 10 Description: Street type; incompletely populated in this release.

8 – SD

Maintained by: E911 Type: String Required: False Editable: True Nullable: True Default: N/A Domain: N/A Length: 10 Description: Street direction; incompletely populated in this release. Field values: E = East N = North S = SouthW = West

9 – GEONAMEID

Maintained by: E911 Type: Long Integer Required: False Editable: True Nullable: True Default: N/A Domain: N/A Precision: 10 Description: Geo Name ID number; incompletely populated in this release.

10 – PRIMARYNAME

Maintained by: E911 Type: String Required: False Editable: True Nullable: True Default: N/A Domain: N/A Length: 100 Description: Full primary road segment name; incompletely populated in this release.

11 – ALIAS1

Maintained by: E911 Type: String Required: False Editable: True Nullable: True Default: N/A Domain: N/A Length: 60 Description: Alternate road name 1; incompletely populated in this release.

12 - ALIAS2

Maintained by: E911 Type: String Required: False Editable: True Nullable: True Default: N/A Domain: N/A Length: 60 Description: Alternate road name 2; incompletely populated in this release.

13 – ALIAS3

Maintained by: E911 Type: String Required: False Editable: True Nullable: True Default: N/A Domain: N/A Length: 60 Description: Alternate road name 3; incompletely populated in this release.

14 - ALIAS4

Maintained by: E911 Type: String Required: False Editable: True Nullable: True Default: N/A Domain: N/A Length: 60 Description: Alternate road name 4; incompletely populated in this release.

15 – ALIAS5

Maintained by: E911 Type: String Required: False Editable: True Nullable: True Default: N/A Domain: N/A Length: 60 Description: Alternate road name 5; incompletely populated in this release.

16 - SURFACETYPE

Maintained by: VTrans Type: Short Integer Required: False Editable: True Nullable: True Default: N/A Domain: SurfaceType

Type: CodedValue Merge policy: DefaultValue Split policy: Duplicate

Precision: 5

Description: The surface type of the road; previously named SURFACE.

Note: The surface type for some highways has not been reviewed or updated since the development of the road centerline data layer in the 1990's and is based off the last field inventory to be performed on the highway. Surface types may have changed since this point, either being upgraded through maintenance or downgraded. VTrans seeks input regarding the quality and content of the surface type of the highway network.

Field values:

1 = Paved

A road whose surface is bituminous concrete or other treated surface such as cement concrete, bricks, or cobblestone.

2 = Gravel

A graded and drained road, the surface of which consists of gravel, broken stone, slag, slate and shale or other similar fragmental material coarser than sand. A gravel highway as applied to Town highways is defined as a highway having a gravel base and widths sufficient to provide reasonable transportation facilities at all times of the year, according to the classification of the highway.

3 = Soil or graded and drained earth

A road which has been improved to provide more adequate traffic service by the addition of sand, coarse loam or light course of gravel, but not in sufficient amount to prevent a break-through in the spring, or a road of natural earth, aligned and graded to permit reasonably convenient use by motor vehicles.

5 = Unimproved/primitive

An earth road consisting of the natural ground and which is maintained in a condition of bare passability, or an unimproved road on which there appears to be no public maintenance and which may or may not be traveled or passable.

6 = Impassable or untraveled

A public highway in a primitive condition on which there appears to be no public travel and which is not maintained.

9 = Unknown

17 – ONEWAY

Maintained by: VTrans Type: String Required: False Editable: True Nullable: True Default: 'N' Domain: Oneway Length: 1 Description: One-way street; completely populated in this release. Field values: N = Not a one-way street. X = One-way street in opposite direction of arc. Y = One-way street in direction of arc.

18 – RTNAME

Maintained by: VTrans Type: String Required: False Editable: True Nullable: True Default: N/A Domain: N/A Length: 12 Decomintion: The DTMA

Description: The RTNAME town highway number/name corresponds to the official number on the VTrans highway maps with an added prefix (ex: "I-89", "VT-12A", "TH-3", "US-4", etc.). State and federal numbers will be unique for that highway for the entire state, while town-numbered highways will only be unique for that town. RTNAME = '-' is used for a blank (no data) value. The RTNAME field must not be empty. Where a route has two route numbers (as shown on road signs), the more local number (and prefix) is used - for example, a route having both a State route number and a town route number is assigned the town route number (as shown on the VTrans highway maps). The RTNAME field is not the same as RDNAME or ETE_LR. The RDNAME field refers to the road's common name (defined by the E911 GEONAMEID field) - for example, Main Street may be considered Town Highway 5 (TH-5) by VTrans. In this situation the RTNAME would be "TH-5" and the RDNAME value would be 12519 (which is "Main Street" in the E911 data set). However, the same road could also be classified as "Vermont Route 12" (VT-12). In this case, the ETE_LR field would be populated with "V012".

Field values:

Alt US- = US Alternate Route BR I- = Interstate Business Route BR US- = US Business Route BSp I- = Interstate Business Spur BSp US- = US Business Spur Hist US- = Historic US Route Hist VT- = Vermont Numbered Route – Historic Route I- = Interstate NF- = National Forest Highway NSH- = Named State Highway Old U.S.- = Old US Route Old VT- = Vermont Numbered Route - Old Route S- = Other State Highway special case SF- = Department of Forests, Parks, and Recreation Highway TH- = Town Highway US - = US Route

US - US Koule

VT- = Vermont Numbered Route

- = No Route Name has been assigned

19 – RTNUMBER

Maintained by: VTrans Type: String Required: False Editable: True Nullable: True Default: N/A Domain: N/A Length: 4 **Description:** This field is related to the RTNAME field. Everything after the dash "-" in the RTNAME field is transferred to this field. It should always match RTNAME. Previously known as RTNO. A hyphen ("-") is used for unassigned route numbers.

20 - HWYSIGN

Maintained by: VTrans Type: String Required: False Editable: True Nullable: True Default: N/A Domain: N/A Length: 12 Description: The HWYS

Description: The HWYSIGN corresponds to how the road is signed in the field by VTrans, with an added prefix (ex: "I-89", "VT-12A", "TH-3", "US-4", etc.). State and federal numbers will be unique for that highway for the entire state, while town-numbered highways will only be unique for that town. HWYSIGN = '-' is used for a blank (no data) value. The HWYSIGN field must not be empty. The HWYSIGN field is not the same as RTNAME. HWYSIGN should be consistent with how the road is signed by VTrans in the field. RTNAME should be consistent with how the road is marked on the official VTrans Town Highway Maps. These don't always match.

Field values:

Alt US- = US Alternate Route BR I- = Interstate Business Route BR US- = US Business Route BSp I- = Interstate Business Spur BSp US- = US Business Spur Hist US- = Historic US Route Hist VT- = Vermont Numbered Route – Historic Route I- = Interstate NF- = National Forest Highway NSH- = Named State Highway Old US- = Old US Route Old VT- = Vermont Numbered Route – Old Route S- = Other State Highway special case SF- = Dept. of Forests, Parks and Recreation Highway TH- = Town Highway US - = US RouteVT- = Vermont Numbered Route - = No Route Name has been assigned

21 – RPCCLASS

Maintained by: VTrans Type: Short Integer Required: False Editable: True Nullable: True Default: N/A Domain: N/A Precision: 5 Description: The RPCC

Description: The RPCCLASS item indicates the road class, generally as shown on official VTrans highway maps. However, updates to the roads data have changed some road RPCCLASS codes based on local and/or regional review; therefore, in some cases the RPCCLASS values may not agree with current VTrans highway maps.

NOTE: This field is for the convenience of end-users only. Changes made to this field by end-users are unofficial and may not be maintained in the roads data layer. RPCCLASS may be reset to equal

AOTCLASS whenever AOTCLASS is updated. Two attributes for road class are therefore used: the RPCCLASS code, which can be modified as needed for regional/local mapping, and the AOTCLASS code, which maintains agreement with the VTrans town highway maps. Comparison of the RPCCLASS and AOTCLASS attributes will help to identify roads needing class updates by VTrans. All arcs must be assigned RPCCLASS and AOTCLASS codes. In addition to the road class, the RPCCLASS field is used to indicate the road 'type' (as for codes 11 to 19). Although this road type is not technically the road class, it is convenient to embed the 'type' information in the RPCCLASS code for generating maps with lookup tables. These 'type' codes are needed for state routes and class 1 and 2 town highways, as well as for interstates and US routes. (See also AOTCLASS for specific code descriptions.)

22 – AOTCLASS

Maintained by: VTrans Type: Short Integer Required: False Editable: True Nullable: True Default: 9 **Domain:** AOTClass Type: CodedValue Merge policy: DefaultValue

Split policy: Duplicate

Precision: 5

Description: This item will hold the official VTrans road class from the VTrans highway maps (see also the description for RPCCLASS). All arcs must be assigned an AOTCLASS code. AOTCLASS generally uses the same codes as the RPCCLASS field, except for codes 8 and 9 - some RPCs use 8 to identify private roads not generally used by the public and 9 to identify private roads in general use by the public, while VTrans uses 8 to identify private roads not shown on the Town Highway Maps (most private roads) and 9 to identify private roads shown on the Town Highway Maps. These are usually short connectors between public highways or roads such as the Mount Mansfield Toll Road. VTrans follows a statutory process to define and reclassify town highways based on information provided from each town on their annual Mileage Certificate. This certificate is a record of total mileage in each classification of highway. Any changes require proper documentation and following of the statutory process. VTrans will make corrections based on the formal documentation, but cannot alter classification without justification. Act 178 of 2006 formally added class 4 and legal trail mileage to the Mileage Certificates, prompting the need to distinguish between formally approved legal trails. VTrans has added the class of 70 for legal trails that have yet to be approved, and leaving class 7 for those legal trails that have been approved by Selectboards. See Appendix G for more information about the definitions and classifications of town highway classifications 1-4, provisional class 3 town highway, legal trail, pent road, and discontinued highway. Field values:

- 1 = Town Highway Class 1 undivided
- 2 = Town Highway Class 2 undivided
- 3 = Town Highway Class 3 undivided
- 4 = Town Highway Class 4 undivided
- 5 = State Forest Highway
- 6 = National Forest Highway
- 7 = Legal trail
- 8 = Private road no-show
- 9 = Private road
- 10 = Driveway
- 11 = Town Highway Class 1 northbound
- 12 = Town Highway Class 1 southbound
- 13 = Town Highwav Class 1 eastbound
- 14 = Town Highway Class 1 westbound
- 15 = Town Highway Class 1 on/off-ramp
- 16 = Town Highway Class 1 emergency U-turn

17 = Town Highway Class 1 - rest area19 = Town Highwav Class 1 - other20 = County Highway - undivided 21 = Town Highway Class 2 - northbound 22 = Town Highway Class 2 - southbound 23 = Town Highway Class 2 - eastbound 24 = Town Highway Class 2 – westbound 25 = Town Highway Class 2 - on/off-ramp 26 = Town Highway Class 2 – emergency U-turn 27 = Town Highway Class 2 - rest area 29 = Town Highway Class 2 - other 30 = State Highway – undivided 31 = State Highway – northbound 32 =State Highway – southbound 33 = State Highway – eastbound 34 = State Highway – westbound 35 =State Highway – on/off-ramp 36 = State Highway – emergency U-turn 37 = State Highway – rest area 39 = State Highway – other 40 = US Highway – undivided 41 = US Highway – northbound 42 = US Highway – southbound 43 = US Highway – eastbound 44 = US Highway – westbound 45 = US Highway - on/off-ramp46 = US Highway - emergency U-turn47 = US Highway – rest area 49 = US Highway - other50 = Interstate Highway – undivided (not currently used) 51 = Interstate Highway – northbound 52 = Interstate Highway – southbound 53 = Interstate Highway – eastbound 54 = Interstate Highway – westbound 55 = Interstate Highway – on/off-ramp 56 = Interstate Highway – emergency U-turn 57 = Interstate Highway – rest area 59 = Interstate Highway – other 60 = US Government Highway 65 = Ferry70 = Unconfirmed legal trail 71 = Unidentified corridor 80 = Proposed Highway – unknown class 81 = Proposed Town Highway Class 1 82 = Proposed Town Highway Class 2 83 = Proposed Town Highway Class 3 84 = Proposed State Highway 85 = Proposed US Highway 86 = Proposed Interstate Highway 87 = Proposed Interstate Highway – ramp 88 = Proposed non-Interstate Highway – ramp 89 = Proposed private road 91 = New - class unknown92 = Military - no public access93 = Public - class unknown95 = Class under review

- 96 = Discontinued road 97 = Discontinued – now private
- 97 = Discontinued = now p98 = Not a road
- 99 = Unknown

23 – NUTS

Maintained by: VTrans Type: String Required: False Editable: True Nullable: True Default: 'N' Domain: N/A Length: 1 Description: Sections of

Description: Sections of highway deemed "Not Up To Standard"; in short, sections of highway that do not meet Class 3 standards at the time of inventory and are functionally classified as Class 4, but legally still Class 3. The standard used for class 3 town highways is defined in Vermont State Statutes in 19 V.S.A. § 302(a)(3)(B), (https://legislature.vermont.gov/statutes/section/19/003/00302). See Appendix G for more information.

Contact VTrans for more information.

Field values:

N = The highway is not "Not Up To Standard" (The highway meets Class 3 or better standards).

Y = The highway is "Not Up To Standard" (The highway does NOT meet Class 3 standards).

24 – NHS

Maintained by: VTrans Type: Short Integer Required: False Editable: True Nullable: True Default: 0 Domain: N/A Precision: 5 Description: National Highway System designation, as defined by FHWA. NOTE: The Intermodal Connector is a new addition. Several of this type

NOTE: The Intermodal Connector is a new addition. Several of this type of highway exist within Vermont, primarily connections of the NHS to bus stations, airports and railroad stations.

Field values:

- 0 = Not on NHS
- 1 = NHS Interstate
- 2 = ISTEA High-Priority Corridor
- 3 = Non-Interstate STRAHNET
- 4 = STRAHNET Connector
- 5 = ISTEA High-Priority Corridor/Non-Interstate STRAHNET
- 6 = ISTEA High-Priority/STRAHNET Connector
- 7 = NHS Principal Arterial
- 8 = NHS Intermodal Connector
- 10 = NHS MAP-21 Principal Connector

25 – FUNCL

Maintained by: VTrans Type: Short Integer **Required:** False **Editable:** True **Nullable:** True **Default:** N/A **Domain:** N/A **Precision:** 5

Description: Functional Class Code. Functional classification codes are based on a federal classification system in use by VTrans. In earlier releases of TransRoad_RDS, functional classes were distinguished between rural and transportation-defined urban areas (8 in Vermont). This required road arcs to be split at the rural/urban boundaries. The current functional classification codes eliminated separate urban and rural classifications (please note the rural, small urban, and urbanized area designation is kept as a separate item, see the attribute Urban_Code). The Urban Collectors default to Major Collectors. In Vermont, there has previously not been a road functionally classified as both "urban" and "minor collector." In the upcoming functional classification review prompted by the coding changes, VTrans will evaluate roadways based on the 2013 edition of the Federal Highway Administration's "Highway Functional Classification Concepts, Criteria, and Procedures," likely resulting in roadways functionally classified as minor collectors within the identified urban areas.

The boundaries of the Urbanized Area and the Small Urban Areas (Census Urban Clusters with population >5,000 as specified by the Federal Highway Administration) were adjusted for transportation planning purposes in a collaborative process between VTrans and the appropriate regional planning partners. The adjusted urban area encompasses the entire urban area (of population >5,000) defined by the Census Bureau, in a single, contiguous entity, and is designed to include areas outside municipal boundaries that have urban characteristics with residential, commercial, industrial or national defense land uses consistent with or related to the development patterns of the Census-defined boundary. The adjusted urban area is also inclusive of large traffic generators near the urban area, and is designed so that its physical location can be easily discerned in the field based on physical characteristics such as roads, railroads, utility lines and water features. Lastly, the adjusted urban area was then evaluated for feature irregularities to minimize confusion. Information from the VTrans Highway Safety Data Unit has been incorporated into this dataset.

NOTE: There have been several new additions and alterations which have been made to the functionally classed highways that were not reflected in the previous series of Federal Urban Area Maps or the Functional Class Map of the State of Vermont. These maps were updated in 2016 using the updated Functional Class road centerline data.

Field values:

- 0 = Not part of Functional Classification System
- 1 = Interstate
- 2 = Principal Arterial other freeways and expressways
- 3 = Principal Arterial other
- 4 = Minor Arterial
- 5 = Major Collector
- 6 =Minor Collector
- 7 = Local

26 – TWN LR

Maintained by: VTrans Type: String Required: False Editable: True Nullable: True Default: N/A Domain: N/A Length: 15 **Description:** Town-based linear reference code used to generate the town-based Linear Reference System data layer. The TWN_LR is related to the ETE_LR field but also includes the CTCODE. For example, the TWN_LR value for VT Route 12 in Montpelier is V012-1211 (ETE_LR = V012, CTCODE = 1211).

As of the May 2018 release, Local Road TWN_LR codes are now included for arcs with FUNCL = 7 and AOTMILES > 0 (Generally CL3 or CL2 Town Highways). In 2012, the Federal Highway Administration (FHWA) announced the requirement for State Departments of Transportation to submit a Linear Reference System (LRS) that included all public roads as part of their Highway Performance Monitoring System (HPMS) submittal. Prior to this, the requirement for an LRS applied only to highways that were Federal Aid routes. The new requirement is referred to as the All Road Network of Linear Referenced Data (ARNOLD).

(https://www.fhwa.dot.gov/policyinformation/hpms/documents/arnold reference manual 2014.pdf)

27 – ETE LR

Maintained by: VTrans Type: String Required: False Editable: True Nullable: True Default: N/A Domain: N/A

Length: 11

Description: Previously known as LR_ETE. It is used to identify "routed" roads, and is assigned by VTrans. This item contains an "end-to-end" LRS identifier used to identify routed roads. The ETE_LR can be broken down into the following components (or redefined items):

- <u>Route Type</u>

Field values:

- A = Alternate Route
- B = Business Route

I = Interstate

N = Named State Highway

S = Special Route: a town highway that is a major or minor collector, or is an urban route

U = US Route

- V = VT Signed Route
- Route Number

The numeric portion of the highway number (three digits), right-justified in characters 2-4. For Named State Highways, Major Collectors, and Urban Collectors, four-digit codes are used (in characters 2 -5).

- <u>Route # Modifier</u>

Used for a letter or special modifier, if needed. Named State Highways, Major Collectors, and Urban Collectors retain their full four-digit codes in common usage. For these, the Highway Number and Modifier are combined to form a four-digit highway number. For the three separate sections of Alternate US 5, the modifiers (1 to 3) are:

A0051 = Alternate US 5, St. Johnsbury

A0052 = Alternate US 5, Newport

A0053 = Alternate US 5, Derby

Valid Highway # Modifier characters include:

[letter] = highway letter (e.g., the 'A' in Highway 2A)

[digit] = special cases (e.g., Alternate US 5); digit for a Named State Highway, Major, or Urban Collector

[blank] = cases where no modifier is needed and no subsequent components are needed for the ETE LR

[dash] = cases where no modifier is needed but other ETE_LR components follow

- Direction

The direction character is included only if the highway is divided. However, it is NOT used for northbound or eastbound mainline routes. The direction character is used only with northbound or eastbound approaches, connectors, jughandles, ramps, and spurs.

Field values:

'' = [blank] = undivided route with no subsequent ETE LR components

E = eastbound (for divided routes)

N = northbound (for divided routes)

S = southbound (for divided routes)

W = westbound (for divided routes)

Examples:

I089 = I-89, northbound lane

I089-S = I-89, southbound lane

U002 = US-2, undivided portions

U002-W = US-2, westbound portions (where divided)

V003-NA020 = VT 3, approach 20 (approaches generally use the same direction as the parent road)

- <u>Subtype</u>

This field describes sections of road that are not on the main line, yet have defined lengths recognized by the Agency.

Field values:

'' = [blank] = no subtype

A = approach

C = connector

F = facilities/rest areas, turnouts, access roads

- J = jughandle
- R = ramp
- S = spur

- <u>Numeric ID</u>

The ID number represents different things according to the subtype. Approaches and jughandles are numbered (initially) in ascending order from the start of the parent route in the primary direction. Numbers will increment by multiples of ten (ex: 10, 20, 30, 40, etc.). Gaps are left between numbers for future construction. For ramps and spurs, the number refers to the exit number for the parent route. A few ramps exit at locations that have no exit number; these have zeros in this field. Where no ID is required in this field, blanks are used.

- <u>Alpha ID</u>

This letter identifies ramps and spurs, as taken from the route logs (except for two ramps at I-91's Exit 2, which were named A/B and C/D on the route logs. These have been renamed 'E' and 'F', respectively.) Where no ID is required in this field, a blank space is used.

Examples:

U004 = US-4 eastbound, divided highway

U004-W = US-4 westbound, divided highway

V100-NA002 = VT-100, Approach #2

B004-WJ001 = Business Route US-4 westbound, Jughandle #1

I089-SR009A = I-89 southbound, Exit 9 ramp

28 – CTCODE

Maintained by: VTrans Type: String Required: False Editable: True Nullable: True Default: N/A Domain: N/A Length: 4 **Description:** County-Town code based on values defined by the Vermont Agency of Transportation, VTrans. The CTCODE is comprised of the first two digits representing the County and the last two digits representing the Town in alphabetical order within the County. The counties are numbered sequentially starting with Addison County (01) and ending with Windsor County (14). Each town is then numbered sequentially within each county, producing a unique CTCODE. The county-town code identifies the municipality in which each road falls. The CTCODE is evident on reference markers in the field, which include the CTCODE, route identifier and mile marker.

NOTE: The order of towns like Saint Albans (aka St. Albans) and Saint Johnsbury (aka St. Johnsbury) is based on the unabbreviated names - for example, in Caledonia County the CTCODE order for Saint Johnsbury places it between Ryegate and Sheffield (0310 Ryegate, 0311 Saint Johnsbury, 0312 Sheffield).

NOTE: The CTCODE system was implemented before the Town of Sherburne changed its name to Killington - the name was changed, but the CTCODE was not (its CTCODE remained 1121, between 1120 Rutland Town and 1122 Shrewsbury).

See Appendix D for CTCODE list.

29 – UA

Maintained by: VTrans Type: Short Integer Required: False Editable: True Nullable: True Default: 0 Domain: N/A Precision: 5

Description: VTrans Urban Area Code. The Urban Area code identifies villages and other urbanized areas within the Minor Civil Divisions specified by the FIPS8 codes. The codes include 'urban compacts' having separate VTrans Town Highway Maps. The one-digit code is used in conjunction with the FIPS8 code to uniquely identify each urban area.

NOTE: Several villages have been merged with towns and the villages no longer exist. For mapping purposes, these villages may have become 'urban compacts' or are no longer mapped separately.

See Appendix E for the codes and Appendix F for the list of political divisions.

30 – CTUA

Maintained by: VTrans Type: String Required: False Editable: True Nullable: True Default: N/A Domain: N/A Length: 6 Description: CTCODE with UA Code, unique to all towns and Urban Areas in Vermont. See also Appendices D, E, and F.

31 – CERTCODE

Maintained by: VTrans Type: String Required: False Editable: True Nullable: True Default: N/A Domain: N/A

Length: 6

Description: Similar to CTUA, but unique only to the Mileage Certificates and towns that are autonomous for Highways. Urban Compacts and Villages not incorporated for highways carry the Town code. See also Appendices D, E, and F.

32 – ARCMILES

Maintained by: VTrans Type: Double Required: False Editable: True Nullable: True Default: N/A Precision: 38 Scale: 8 Length: 8 Description: Calculated

Description: Calculated mileage based on Arc attribute [Shape.STLength()] * 0. 0006213712). The ARCMILES item indicates the mileage on each segment of road. ARCMILES is the primary basis for the RDNAME route system measurements. The ARCMILES item is necessary for rebuilding or remeasuring the RDNAME route system. The ARCMILES field is simply the product of the LENGTH * 0.0006213712. It is not intended to reflect or duplicate actual or official VTrans mileage.

33 – AOTMILES

Maintained by: VTrans Type: Double Required: False Editable: True Nullable: True Default: N/A Precision: 38 Scale: 8 Length: 8 Description: The AOTM

Description: The AOTMILES field indicates the "official" VTrans mileage on each segment of public highway. This includes all sections that are noted with mileage annotation on the Town Highway Map series. The AOTMILES are only for State Routes and Town Highways that are Class 1, 2, 3 or 4, and Legal Trails. If there is a mileage on the Town Highway Map, AOTMILES should be coded. The VTrans Mapping Unit uses AOTMILES to generate the mileage summaries and listings that are shown on the Town Highway Maps, prompting the need for accurate and complete mileage information. AOTMILES are rounded to the nearest 100th of a mile on Town Highways and 1000th of a mile on State Highways.

34 – AOTMILES_CALC

Maintained by: VTrans Type: Double Required: False Editable: True Nullable: True Default: N/A Precision: 38 Scale: 8 Length: 8 Description: Used internally by VTrans to prorate AOTMILES across specific road segments while editing. Not for use outside of the Highway Mapping System.

35 – UPDACT

Maintained by: VTrans Type: String Required: False Editable: True Nullable: True Default: N/A Domain: N/A Length: 1 Description: Used for flagging the type of update made to an arc. Field values: A = Added arc (i.e., a new arc) M = Moved arc (by reshaping the arc, moving a node, moving or deleting a vertex, or other action altering the shape of the arc) S = Split arc (both new arcs are coded 'S')

U = Unsplit arc (originally 2 or more arcs)

NOTE: For S (split) and U (unsplit), the locations of the vertices may be unchanged. The shapes (and combined lengths) of the arcs may remain the same, but nodes may have been added, removed or moved along the arcs.

Moving a pseudo node is sometimes required to modify the location where an attribute changes. For example, a pseudo node will need to be changed in response to a change in the location of a town boundary. All the attributes for the two arcs remain the same; only the location of the pseudo node has changed. This would entail splitting and unsplitting the two arcs, and therefore would be coded as 'S' and 'U'.

Sometimes an arc may be modified more than once, in which case either of the appropriate UPDACT codes can be assigned. For example, an arc might be reshaped and then split. In such a case, the arcs could be coded with either an 'M' (moved) or an 'S' (split). Although it is not critical, it is preferable for the 'M' (moved) code to take precedence over the 'S' and 'U' codes (which don't alter the locations of vertices). Likewise, 'A' (added arc) takes precedence over the other codes, so that if an added arc is later split, the UPDACT code should remain 'A'.

1. A 2 M

2. M

3. S

4. U

It is not necessary to record changes to attributes.

36 – LOCMETH

Maintained by: VTrans Type: Short Integer Required: False Editable: True Nullable: True Default: N/A Domain: N/A Precision: 5

Description: Method used to locate/digitize a road segment (arc). Many Class 4 roads, legal trails, and other roads are difficult to locate with confidence on the orthophotos. For such roads, a road clearly visible on the orthophoto may have been digitized and assigned a value equal to 2 due to the uncertainty of it was the correct road. Code 4 was not in use at the beginning of the original digitizing contract. For northern

parts of the state [approximately north of northing STP meters 216000], roads not appearing on the orthophotos may have been given a value equal to 2. Use of the digital orthophotos is improving the accuracy of the road centerlines and any roads not clearly visible on the paper orthophotos may be moved to match the digital orthophotos. If this process is performed, the LOCMETH will be altered to reflect the new location method. (Please refer to SRCORG for the organization making the location alteration or addition.)

Field values:

- 1 = Visible on and digitized from a 1:5000 orthophoto (or better, as documented in the update record) with good degree of certainty as to location and correct RTNO (now known as RTNUMBER) attribute.
- 2 = Road not clearly visible on the orthophoto, but it appears that it probably was there at the time the photo was taken. Location estimated from the AOT maps, adjoining roads, and land features.
- 3 = Not clearly visible on the orthophoto; location estimated from State Forest maps.
- 4 = No indication of the road on the orthophoto; apparently a new road built since the orthophoto was taken. Location estimated from VTrans maps.
- 5 =Road centerlines drafted onto orthophotos from engineering drawings and the like.
- 6 = Invisible on the orthophoto, but located based on town or other local knowledge of the area.
- 7 = Digitized centerline of the parcel (tax map) road right-of-way.
- 8 = Screen digitized from drafting by town officials onto maps of approximately 1:15000 to 1:20000 scale.
- 9 = Coordinates captured via a GPS device utilizing "dead reckoning" with typical horizontal accuracy within five meters.

37 – SRCORG

Maintained by: VTrans

Type: Short Integer Required: False Editable: True Nullable: True Default: N/A Domain: N/A Precision: 5

Description: Organization/project which created/updated a road segment (arc). This attribute identifies the organization or project which digitized an arc. When a road arc is digitized, moved, or reshaped, the SRCORG code should be updated. The SRCORG codes will serve as a record of "who did it". VTrans currently updates the SRCORG field with a code of 26 for each altered arc. This includes arcs moved to match the orthophotos, splits due to new roads, or unsplits due to same attribution. LOCMETH and UPDACT can also be viewed to give pedigree or tracking of the latest changes to an arc.

Field values:

1 = VCGI, original data (assigned Sept 1993)

2 = VCGI, updated location

10 = Addison County Regional Planning Commission

- 11 = Bennington County Regional Commission
- 12 = Central Vermont Regional Planning Commission
- 13 = Chittenden County Regional Planning Commission
- 14 = Northwest Regional Planning Commission
- 15 = Lamoille County Planning Commission
- 16 = Northeast Vermont Development Association
- 17 = Rutland Regional Planning Commission
- 18 = Southern Windsor Regional Planning Commission (or its contractor)
- 19 = Two Rivers-Ottauquechee Regional Planning Commission
- 20 = Upper Valley-Lake Sunapee Regional Planning Commission
- 21 = Windham Regional Commission
- 22 = microData

- 23 = Incorporated from municipal updates
- 24 = E911 GIS database development project (1996)
- 25 = IVS Highway Mapping System Project
- 26 = VTrans Highway Mapping System updates

38 – SCENICHWY

Maintained by: VTrans Type: Short Integer Required: False Editable: True Nullable: True Default: 0 Domain: N/A Precision: 5

Description: Highways officially designated as "Scenic Highways" by VTrans or municipalities. Previously known as SCENIC. The ability to designate a Scenic Highway is defined in Vermont Statute and documented on the Mileage Certificates. The VTrans Mapping Section maintains the official listing of Scenic Highways within the State of Vermont.

NOTE: There have been some sections of Town Highway in Norwich that have been designated as Scenic Highway, but are not coded due to the Selectboard's request not to map or distribute information regarding the highway's locations. Due to this request, the coding for SCENIC is incomplete in the Town of Norwich.

Field values:

- 0 = Not designated as Scenic Highway
- 1 = Designated as Scenic Highway by local municipality
- 2 = Designated as Scenic Highway by VTrans

39 – SCENICBYWAY

Maintained by: VTrans Type: Short Integer Required: False Editable: True Nullable: True Default: 0 Domain: N/A Precision: 5 Description: Designated Scenic Byways. Field values: 0 = Not a scenic byway 100 = Connecticut Biver Scenic By

- 100 = Connecticut River Scenic Byway
- 200 = Lake Champlain Byway
- 300 = Molly Stark Trail: A Byway Through the Green Mountains
- 400 = Mad River Byway
- 500 = Stone Valley Byway
- 600 = Green Mountain Byway
- 700 = The Crossroad of Vermont
- 800 = Scenic Route 100 Byway
- 900 = The Shires of Vermont Byway
- 1000 = Northeast Kingdom Byway

40 – FORMER RTNAME

Maintained by: VTrans

Type: String Required: False Editable: True Nullable: True Default: N/A Domain: N/A Length: 12 Description: Former Town Highway Number or Route Number for an arc. This is used primarily on Class 2 transfers, reclassifications of town highways to or from legal trails, or discontinuance of highways.

41 – PROVISIONALYEAR

Maintained by: VTrans Type: Short Integer Required: False Editable: True Nullable: True Default: 0 Domain: N/A Precision: 5 Description: Year a prov

Description: Year a provisional highway is added to the VTrans Town Highway Map, based on information supplied by the town as part of the Certificate of Highway Mileage process. According to Vermont Statute, 19 V.S.A. § 302. Classification of town highways (a)(3)(C), a highway not meeting the minimum standards for a class 3 town highway may be reclassified as a provisional class 3 highway if within five years of the determination, it will meet all class 3 highway standards. Null values are allowed in this field.

42 – ANCIENTROADYEAR

Maintained by: VTrans Type: Short Integer Required: False Editable: True Nullable: True Default: 0 Domain: N/A Precision: 5 Description: Year a road on a change prompted by

Description: Year a road that was considered an ancient road was added or most recently modified based on a change prompted by the Certificate of Highway Mileage process. This relates to Act 178 of 2006 and Act 158 of 2008 which sunset on July 1, 2015.

43 – TRUCKROUTE

Maintained by: VTrans Type: Short Integer Required: False Editable: True Nullable: True Default: N/A Domain: N/A Precision: 5 Description: Designated

Description: Designated Truck Routes. These designations identified which routes allowed up to 72-foot long trucks with no permits required. These designations are now obsolete, but remain in the data for historical purposes. Please consult the Vermont Department of Motor Vehicles for current rules, routes, and permitting for commercial trucking.

Field values:

0 = Not a truck route

100 = National Network – Limited Access (no overall length limit)

200 = Brattleboro VT-9 between I-91 and New Hampshire

300 = Truck Network, 72-foot limit (no permit)

400 = US-4, Permit Required

500 = Urban Avoidance Route, Part of Truck Network, 72-foot limit (no permit)

600 = Network – Limited Access (no overall length limit)

44 – SPEEDLIMIT

Maintained by: VTrans Type: Double Required: False Editable: True Nullable: True Default: N/A Precision: 38 Scale: 8 Length: 8 Description: Speed limit. Currently a place holder for future use.

45 – ROADCLOSED

Maintained by: E911 Type: String Required: False Editable: True Nullable: True Default: N/A Domain: Road_Closed Length: 15 Description: Road Closed status. Currently a placeholder for future use; incompletely populated in this release. Field values:

Closed = Road closed Closed_AVO = Road closed – passage restricted to authorized vehicles only Closed_LTO = Road closed – passage restricted to local traffic only Closed_W = Road closed for winter Normal_SR = Normal service requested Open = Road open Open_CD = Road open with construction delays Open R = Road open with restrictions

46 – ISVISIBLE

Maintained by: VTrans Type: Long Integer Required: False Editable: True Nullable: True Default: 1 Domain: N/A Precision: 10 Description: Flag used by the Highway Mapping System for cartographic purposes. Field values: 0 = Not visible 1 = Visible

47 – CERTYEAR

Maintained by: VTrans Type: Short Integer Required: False Editable: True Nullable: True Default: 0 Domain: N/A Precision: 5 Description: Year an arc was altered due to a change reflected on the Certificate of Highway Mileage.

48 - GlobalID

Maintained by: Esri Type: Global ID Required: True Editable: False Nullable: False Description: Globally Unique Identifier or GUID; not defined in this release.

49 – FIPS8

Maintained by: VTrans
Type: Long Integer
Required: False
Editable: True
Nullable: True
Default: N/A
Domain: N/A
Precision: 10
Description: Municipality (town, city, gore, grant) FIPS code. The FIPS8 code identifies the municipality in which each road falls, as shown on the VTrans Town Highway Maps. The FIPS8 code is a modified version of FIPS6 (as listed in the Geographic Area Codes Standard of the VGIS Handbook). FIPS8 includes the FIPS state code (for example: 50 for Vermont) + FIPS6. VTrans makes adjustments to the FIPS8 coding based on the best available information at its disposal. VTrans maintains its own version of the town boundaries, called townindex and townindex_arc. These data layers are sent to VCGI for review and inclusion of any pertinent changes into BNDHASH.

50 – RTNUMBER N

Maintained by: VTrans Type: Double Required: False Editable: True Nullable: True Default: 0 Precision: 38 Scale: 8 Description: Similar to RT

Description: Similar to RTNUMBER, but in numeric format. Previously known as RTNO_N. It is used to have public highway listings display in numeric order instead of text order - for example, a listing based on

RTNUMBER would be ordered as 1, 10, 11, 2, 20, 21, while a listing based on RTNUMBER_N would be ordered as 1, 2, 10, 11, 20, 21. The letter suffix in routes is assigned a decimal value.

Examples:

100A = 100.10 100B = 100.20 100C = 100.30 US-ALT5 = 5.9 ALT VT-100 = 100.9

51 – RDNAME

Maintained by: VTrans Type: Long Integer Required: False Editable: True Nullable: True Default: N/A Domain: N/A Precision: 10

Description: Road name code. Road names are stored as an integer code, referencing look-up table RDS.RDNAMES. An integer code is used to minimize the space required in the road centerline attribute table. Each named road will have a unique RDNAME value and should reflect the "official" road name from E911, but there may have been some roads that either did not match in automated evaluation, or were missed. Users should generally turn to the E911\RDS data layer when they need "official" road name information and use the Trans_Road_RDS as a secondary name source. The current equivalent of RDNAME in E911RDS is GEONAMEID. Because GEONAMEID is incompletely populated in this release, VTrans continues its use of RDNAME until the VTrans and E911 road centerline data sets are merged. A value of 99999999 indicates that the RDFLNAME entered by VTrans is more correct than the E911 PRIMARYNAME for the arc at the time the arc was added or modified.

52 – RDFLNAME

Maintained by: VTrans Type: String Required: False Editable: True Nullable: True Default: N/A Domain: N/A Length: 30

Description: Full road name. VTrans has put an effort forward to correct the TransRoad_RDS data layer to reflect the "official" road names from E911, but there may have been some roads that either did not match in automated evaluation, or were missed. The E911 data should still be used as the "official" source and the Trans_Road_RDS as a secondary name source.

NOTE: There currently isn't a reliable mechanism for maintenance of this item. Users should generally turn to the EmergencyE911_RDS data layer when they need "official" road name information. The current equivalent of RDFLNAME in E911RDS is PRIMARYNAME, but because PRIMARYNAME is incompletely populated in this release, VTrans will continue its use of RDFLNAME until the VTrans and E911 road centerline data sets are merged.

52 – ISVISIBLE_UC Maintained by: VTrans Type: Long Integer Required: False Editable: True Nullable: True Default: 0 Domain: N/A Precision: 10 Description: Flag used by the VTrans Highway Mapping System for cartographic purposes. Field values: 0 = Not visible 1 = Visible

54 – FUNCL_OLD

Maintained by: VTrans

Type: Short Integer

Required: False

Editable: True

Nullable: True

Default: N/A

Domain: N/A

Precision: 5

Description: Old Functional Class Code. These functional classification codes were used in the FUNCL field in data releases prior to 2015 and are based on a federal classification system in use by VTrans. Functional classes distinguish between rural and transportation-defined urban areas (8 in Vermont).

Therefore, proper assignment of this attribute requires that road arcs be split at the rural/urban boundaries. NOTE: See FUNCL for the current Functional Classification codes.

Field values:

0 = Not part of Functional Classification System

- 1 = Principal arterial Interstate
- 2 = Rural principal arterial
- 4 = Rural principal arterial other (not other freeway); not a standard federal code
- 6 =Rural minor arterial
- 7 =Rural major collector
- 8 = Rural minor collector
- 9 = Rural local
- 11 = Urban principal arterial Interstate
- 12 = Urban principal arterial other freeway
- 14 = Urban principal arterial other
- 16 = Urban minor arterial
- 17 = Urban collector
- 19 = Urban local

55 – Urban_Code

Maintained by: VTrans Type: Long Integer Required: False Editable: True Nullable: True Default: N/A Domain: N/A Precision: 10 Description: Census urban code. Field values:

- 11755 = Five-digit code to uniquely identify the Census 2010 Urbanized Area (population greater than or equal to 50,000) of Burlington, VT, adjusted for transportation planning purposes by VTrans in conjunction with regional planning partners.
- 99998 = Small Urban area to identify the Census Urban Clusters with a population greater than or equal to 5,000 and less than 50,000, adjusted for transportation planning purposes by VTrans in conjunction with regional planning partners.
- 99999 = Rural areas; all areas outside the adjusted Urbanized Area and Small Urban Area boundaries, for transportation planning purposes.

56 – FAID

Maintained by: VTrans Type: Double Required: False Editable: True Nullable: True Default: N/A Precision: 38 Scale: 0

Description: Calculated field based on FIPS8 and ARCID. The first eight digits represent the FIPS8 value and the last four digits represent the ARCID value.

$57 - FED_AID$

Maintained by: VTrans Type: String Required: False Editable: True Nullable: True Default: N/A Domain: N/A Length: 15 Description: The Federal Aid Number for specific highway sections that are part of the Federal Aid Highway System or functionally classed as minor collectors. This number is used by VTrans in reporting

on federal aid routes.

Field values: 010-099 Arterial (rural and urban) 100-499 Rural Major Collector 500-999 Rural Minor Collector 1000-9002 Urban Collectors and Urban Minor Arterials 9420 Montpelier Junction State Highway (Major Collector) 9992 Morristown -- Alt VT-100 (Rural Minor Arterial) 9996 Newport City -- Alt-5 (Rural Minor Arterial)

The "1000-9002 Urban Collectors and Urban Minor Arterials" are organized as follows: 1000-1063 Bennington 1200-1208 North Bennington Village 1402-1408 Old Bennington Village 1608-1625 Shaftsbury 2000-2048 Brattleboro 3000-3064 Rutland City 3113 Hartford - White River Junction 3200-3222 Rutland Town 3400-3409 West Rutland

3602-3604 Mendon 3200 Proctor 3810-3825 Proctor 5000-5072 Burlington City 5100-5113 Winooski Citv 5202-5228 South Burlington City 5300-5312 Essex Junction Village 5300 Essex Town 5402-5414 Essex Town 5504-5514 Williston 5600-5621 Colchester 5702-5722 Shelburne 5000 Milton 5802-5816 Milton 5900-5940 Middlebury 6000-6032 Barre City 6101-6119 Barre Town 6200-6208 Berlin 6300-6303 East Montpelier 6400-6434 Montpelier City 7000-7034 St. Johnsbury 8000-8034 St. Albans City 8200-8216 St. Albans Town 9000-9002 Newport City

58 – Facility Type

Maintained by: VTrans Type: Short Required: False Editable: True Nullable: True Default: N/A Domain: N/A Precision: 5

Description: Facility_Type has been added to allow for better summary of mileage for the Federal Highway Administration's Highway Performance Monitoring System (HPMS). This field represents the operational characteristics of a highway segment, based on the definitions in the HPMS Field Manual. A copy of this manual can be found on-line at the following link:

http://www.fhwa.dot.gov/policyinformation/hpms/fieldmanual/HPMS_2014.pdf; see also

http://www.fhwa.dot.gov/policyinformation/hpms/fieldmanual/chapter4b.cfm.

Field values:

- 1 = One-Way Roadway Roadway that operates with traffic moving in a single direction during non-peak period hours.
- 2 = Two-Way Roadway Roadway that operates with traffic moving in both directions during non-peak period hours.
- 4 = Ramp Non-mainline junction or connector facility contained within a grade-separated interchange.
- 5 = Non-Mainline All non-mainline facilities excluding ramps.
- 6 = Non-Inventory Direction Individual road/roads of a multi-road facility that is/are not used for determining the primary length for the facility.
- 7 = Planned/Unbuilt Planned roadway that has yet to be constructed.

59 – Shape

Maintained by: Esri Type: Geometry Required: True Editable: False Nullable: True Type: Line Description: Feature geometry

60 – PENT

Maintained by: VTrans Type: String Required: False Editable: True Nullable: True Default: N/A Domain: N/A Length: 1 Description: A highway

Description: A highway or trail that is enclosed by the owner of the land during any part of the year, by erecting stiles, unlocked gates, and bars in the places designated, through permission from the governing body of the municipality and recorded in the town clerk's office. Field added January 2018. Field values:

Null – Not coded N – Not designated as Pent Y – Designated as Pent

61 – TOWNGEOID

Maintained by: VTrans Type: String Required: False Editable: True Nullable: True Default: N/A Domain: N/A Length: 10 Description: Town identifying code as defined and enumerated in the Vermont Center for Geographic Information (VCGI) "VT Geographic Area Codes Standard – State, County, Town, Village, and RPC Codes." Field added January 2018.

http://vcgi.vermont.gov/sites/vcgi/files/VT GIS Geographic Area Codes Standard.pdf

62 – StartNodeID

Maintained by: VTrans Type: Long Integer Required: False Editable: True Nullable: True Default: N/A Domain: N/A Precision: 10 Description: Integer referencing the point feature from the VTrans "Nodes" feature class that uniquely represents the location of the first vertex of the arc's geometry. Wherever the ends of two or more arcs intersect, those arcs will each have a StartNodeID value and/or EndNodeID value in common, depending on the direction of digitization. Loop features have StartNodeID value = EndNodeID value.

63 - EndNodeID

Maintained by: VTrans Type: Long Integer Required: False Editable: True Nullable: True Default: N/A Domain: N/A Precision: 10 Description: Integer referencing the point feature from the VTrans "Nodes" feature class that uniquely represents the location of the last vertex of the arc's geometry. Wherever the ends of two or more arcs intersect, those arcs will each have a StartNodeID value and/or EndNodeID value in common, depending on the direction of digitization. Loop features have StartNodeID value = EndNodeID value.

64 – Ownership

Maintained by: VTrans Type: Short Integer Required: False Editable: True Nullable: True Default: N/A Domain: N/A Precision: 5 Description: Type of Governmental Ownership as defined in FHWA Highway Performance Monitoring System Field Manual field 6 https://www.fhwa.dot.gov/policyinformation/hpms/fieldmanual/page05.cfm#toc249159691 Field added April 2018.

Field values:

- 1 State Highway Agency
- 2 County Highway Agency
- 3 Town or Township Highway Agency
- 4 City or Municipal Highway Agency
- 11 State Park, Forest, or Reservation Agency
- 12 Local Park, Forest, or Reservation Agency
- 21 Other State Agency
- 25 Other Local Agency
- 26 Private (other than Railroad)
- 27 Railroad
- 31 State Toll Authority
- 32 Local Toll Authority
- 40 Other Public Instrumentality (e.g. Airport, School, University)
- 50 Indian Tribe Nation
- 60 Other Federal Agency
- 62 Bureau of Indian Affairs
- 63 Bureau of Fish and Wildlife
- 64 U.S. Forest Service
- 66 National Park Service
- 67 Tennessee Valley Authority
- 68 Bureau of Land Management
- 69 Bureau of Reclamation
- 70 Corps of Engineers

- 72 Air Force
- 73 Navy/Marines
- 74 Army
- 80 Other
- 99 Unknown

65 – created_user

Maintained by: VTrans Type: String Required: False Editable: False Nullable: True Default: N/A Domain: N/A Length: 255 Description: This field reference

Description: This field records the ArcSDE geodatabase user name of the user who created the arc. The field was originally named CREATIONUSER and was one of four fields added for editor tracking on 2016-11-18. On 2018-09-25, The field name was changed to created_user because Esri changed the default names it uses in editor tracking.

66 - created_date

Maintained by: VTrans Type: Date Required: False Editable: False

Nullable: True

Default: N/A

Description: This field records the date and time the arc was created. The time is recorded in Coordinated Universal Time (UTC).

The field was originally named DATECREATED and was one of four fields added for editor tracking on 2016-11-18. On 2018-09-25, the field name was changed to created_date because Esri changed the default names it uses in editor tracking.

67 - last_edited_user

 Maintained by: VTrans

 Type: String

 Required: False

 Editable: False

 Nullable: True

 Default: N/A

 Domain: N/A

 Length: 255

 Description: This field records the ArcSDE geodatabase user name of the user who last modified the record in any way.

 The field was originally named LASTUSER and was one of four fields added for editor tracking on 2016-11-18. On 2018-09-25, The field name was changed to last_edited_user because Esri changed the default names it uses in editor tracking.

68 – last_edited_date

Maintained by: VTrans Type: Date Required: False Editable: False Nullable: True Default: N/A Description: This field records the date and time the record was modified in any way. The time is recorded in Coordinated Universal Time (UTC). The field was originally named DATEMODIFIED and was one of four fields added for editor tracking on 2016-11-18. On 2018-09-25, the field name was changed to last_edited_date because Esri changed the default names it uses in editor tracking.

69 – UPDATENOTES

Maintained by: VTrans Type: String Required: False Editable: True Nullable: True Default: '-' Domain: N/A Length: 75 Description: Notes about an update to the road segment.

70 – Shape.STLength()

Maintained by: Esri Type: Geometry Required: True Editable: False Nullable: True Geometry Type: Line Description: Feature geometry. Automatically calculated length measurement of the arc in meters.

APPENDIX B

FIELD ORDER – DEFAULT VALUES - DOMAINS

FIELD ORDER – numeric indexing for each attribute corresponds to the order in which that field appears in the dataset's attribute table.

Quick reference for all attributes

Quick 1	reference for all attributes	N						
Indon	Field name	Maintaining	Torres	Descriture d	Ed:4abla	Nullable	Default	Domain
Index	OBJECTID	agency	Type	Required	Editable	Nullable N/A	N/A	
1 2	SEGMENTID	Esri E911	Object ID Long	Y N	N Y	IN/A Y	N/A N	N/A N
2	ARCID	VTrans	-	N N	I Y	I Y	N N	N N
5 4	PD	E911	Long String	N N	Y Y	Y Y	N N	N N
4	PT	E911 E911	String	N N	I Y	I Y	N N	N N
5	SN	E911 E911	String	N N	Y Y	Y Y	N N	N N
0 7	ST	E911 E911	e		I Y	I Y	N N	
8	SD	E911 E911	String String	N N	Y Y	Y Y	N N	N N
o 9			String					
	GEONAMEID	E911	Long	N	Y	Y	N	N
10	PRIMARYNAME	E911	String	N	Y	Y	N	N
11	ALIAS1	E911	String	N	Y	Y	N	N
12	ALIAS2	E911	String	N	Y	Y	N	N
13	ALIAS3	E911	String	N	Y	Y	N	N
14	ALIAS4	E911	String	N	Y	Y	N	N
15	ALIAS5	E911	String	N	Y	Y	N	N
16	SURFACETYPE	VTrans	Short	N	Y	Y	N	Y
17	ONEWAY	VTrans	String	N	Y	Y	Y	Y
18	RTNAME	VTrans	String	Ν	Y	Y	Ν	Ν
19	RTNUMBER	VTrans	String	N	Y	Y	N	N
20	HWYSIGN	VTrans	String	Ν	Y	Y	Ν	Ν
21	RPCCLASS	VTrans	Short	Ν	Y	Y	Ν	Ν
22	AOTCLASS	VTrans	Short	Ν	Y	Y	Y	Y
23	NUTS	VTrans	String	Ν	Y	Y	Y	Ν
24	NHS	VTrans	Short	Ν	Y	Y	Y	Ν
25	FUNCL	VTrans	Short	Ν	Y	Y	Ν	Ν
26	TWN_LR	VTrans	String	Ν	Y	Y	Ν	Ν
27	ETE_LR	VTrans	String	Ν	Y	Y	Ν	Ν
28	CTCODE	VTrans	String	Ν	Y	Y	Ν	Ν
29	UA	VTrans	Short	Ν	Y	Y	Y	Ν
30	CTUA	VTrans	String	Ν	Y	Y	Ν	Ν
31	CERTCODE	VTrans	String	Ν	Y	Y	Ν	Ν
32	ARCMILES	VTrans	Double	Ν	Y	Y	Ν	N/A
33	AOTMILES	VTrans	Double	Ν	Y	Y	Ν	N/A
34	AOTMILES_CALC	VTrans	Double	Ν	Y	Y	Ν	N/A
35	UPDACT	VTrans	String	Ν	Y	Y	Ν	Ν
36	LOCMETH	VTrans	Short	Ν	Y	Y	Ν	Ν
37	SRCORG	VTrans	Short	Ν	Y	Y	Ν	Ν
38	SCENICHWY	VTrans	Short	Ν	Y	Y	Y	Ν
39	SCENICBYWAY	VTrans	Short	Ν	Y	Y	Y	Ν
40	FORMER_RTNAME	VTrans	String	Ν	Y	Y	Ν	Ν
41	PROVISIONALYEAR	VTrans	Short	Ν	Y	Y	Y	Ν

VTRANS ROAD CENTERLINE SPATIAL DATA USER GUIDE

42	ANCIENTROADYEAR	VTrans	Short	Ν	Y	Y	Y	Ν
43	TRUCKROUTE	VTrans	Short	Ν	Y	Y	Ν	Ν
44	SPEEDLIMIT	VTrans	Double	Ν	Y	Y	Ν	Ν
45	ROADCLOSED	VTrans	String	Ν	Y	Y	Ν	Y
46	ISVISIBLE	VTrans	Long	Ν	Y	Y	Y	Ν
47	CERTYEAR	VTrans	Short	Ν	Y	Y	Y	Ν
48	GlobalID	Esri	Global ID	Y	Ν	Ν	N/A	N/A
49	FIPS8	VTrans	Long	Ν	Y	Y	Ν	Ν
50	RTNUMBER_N	VTrans	Double	Ν	Y	Y	Y	Ν
51	RDNAME	VTrans	Long	Ν	Y	Y	Ν	Ν
52	RDFLNAME	VTrans	String	Ν	Y	Y	Ν	Ν
53	ISVISIBLE_UC	VTrans	Long	Ν	Y	Y	Y	Ν
54	FUNCL_OLD	VTrans	Short	Ν	Y	Y	Ν	Ν
55	Urban_Code	VTrans	Long	Ν	Y	Y	Ν	Ν
56	FAID	VTrans	Double	Ν	Y	Y	Ν	Ν
57	FED_AID	VTrans	String	Ν	Y	Y	Ν	Ν
58	Facility_Type	VTrans	Short	Ν	Y	Y	Ν	Ν
59	Shape	VTrans	Geometry	Y	Ν	Ν	Ν	Ν
60	PENT	VTrans	String	Ν	Y	Y	Ν	Ν
61	TOWNGEOID	VTrans	String	Ν	Y	Y	Ν	Ν
62	StartNodeID	VTrans	Long	Ν	Y	Y	Ν	Ν
63	EndNodeID	VTrans	Long	Ν	Y	Y	Ν	Ν
64	Ownership	VTrans	Short	Ν	Y	Y	Ν	Ν
65	created_user	VTrans	String	Ν	Ν	Y	Ν	Ν
66	created_date	VTrans	Date	Ν	Ν	Y	Ν	Ν
67	last_edited_user	VTrans	String	Ν	Ν	Y	Ν	Ν
68	last_edited_date	VTrans	Date	Ν	Ν	Y	Ν	Ν
69	UPDATENOTES	VTrans	String	Ν	Y	Y	Y	Ν
70	Shape.STLength()	Esri	Geometry	Y	Ν	Y	N/A	Ν

Index	Field name	Default value
17	ONEWAY	N (No)
22	AOTCLASS	9 (Private)
23	NUTS	N (is not NUTS)
24	NHS	0 (not on NHS)
29	UA	0
38	SCENICHWY	0
39	SCENICBYWAY	0
41	PROVISIONALYEAR	0
42	ANCIENTROADYEAR	0
46	ISVISIBLE	1
47	CERTYEAR	0
50	RTNUMBER_N	0
53	ISVISIBLE_UC	0
69	UPDATENOTES	- (hyphen)

ATTRIBUTES WITH DEFAULT VALUES

ATTRIBUTES WITH UNOFFICIAL DEFAULT VALUES

According to the hardcoded field definitions, the following fields are allowed to have null values, but in actual practice, the VTrans Mapping Section does not allow null values for these fields. The selection of records using SQL is made more complicated and unreliable when null values are present. In most cases below, a hyphen or 0 is used to represent an approximation of <null> or no value.

Field name	Default value
SURFACETYPE	9 (Unknown)
RTNAME	- (hyphen)
RTNUMBER	- (hyphen)
HWYSIGN	- (hyphen)
RPCCLASS	0 (zero)
AOTCLASS	0 (zero)
TWN_LR	- (hyphen)
ETE_LR	- (hyphen)
RTNUMBER_N	0 (zero)
RDNAME	0 (zero)
RDFLNAME	- (hyphen)
ISVISIBLE_UC	N or 0 (zero)
UPDATENOTES	- (hyphen)
	SURFACETYPE RTNAME RTNUMBER HWYSIGN RPCCLASS AOTCLASS TWN_LR ETE_LR RTNUMBER_N RDNAME RDFLNAME ISVISIBLE_UC

ATTRIBUTES WITH DOMAINS

Index	Field Name	Domain Name
16	SURFACETYPE	SurfaceType
17	ONEWAY	Oneway
22	AOTCLASS	AOTClass
45	ROADCLOSED	Road_Closed

APPENDIX C AGENCY ASSIGNMENT OF ATTRIBUTES

ATTRIBUTES MAINTAINED BY E911

		Maintaining
Index	Field name	agency
2	SEGMENTID	E911
4	PD	E911
5	PT	E911
6	SN	E911
7	ST	E911
8	SD	E911
9	GEONAMEID	E911
10	PRIMARYNAME	E911
11	ALIAS1	E911
12	ALIAS2	E911
13	ALIAS3	E911
14	ALIAS4	E911
15	ALIAS5	E911
48	GlobalID	E911

ATTRI	BUTES MAINTAINED BY	
		Maintaining
	Field name	agency
	ARCID	VTrans
	SURFACETYPE	VTrans
	ONEWAY	VTrans
	RTNAME	VTrans
	RTNUMBER	VTrans
	HWYSIGN	VTrans
	RPCCLASS	VTrans
	AOTCLASS NUTS	VTrans VTrans
	NHS	VTrans
	FUNCL	VTrans
	TWN LR	VTrans
	ETE LR	VTrans
	CTCODE	VTrans
	UA	VTrans
	CTUA	VTrans
	CERTCODE	VTrans
	ARCMILES	VTrans
	AOTMILES	VTrans
34	AOTMILES CALC	VTrans
35	UPDACT	VTrans
36	LOCMETH	VTrans
37	SRCORG	VTrans
38	SCENICHWY	VTrans
	SCENICBYWAY	VTrans
	FORMER_RTNAME	VTrans
	PROVISIONALYEAR	VTrans
	ANCIENTROADYEAR	VTrans
	TRUCKROUTE	VTrans
	SPEEDLIMIT	VTrans
	ROADCLOSED	VTrans
	ISVISIBLE	VTrans
	CERTYEAR	VTrans
	FIPS8	VTrans
	RTNUMBER_N	VTrans
	RDNAME	VTrans
	RDFLNAME	VTrans
	ISVISIBLE_UC FUNCL_OLD	VTrans VTrans
	Urban Code	V I rans VTrans
	FAID	VTrans
	FED AID	VTrans
	Facility Type	VTrans
	Shape	VTrans
	-	

VTRANS ROAD CENTERLINE SPATIAL DATA USER GUIDE

60 PENT	VTrans
61 TOWNGEOID	VTrans
62 StartNodeID	VTrans
62 EndNodeID	VTrans
64 Ownership	VTrans
65 created_user	VTrans
66 created_date	VTrans
67 last_edited_user	VTrans
68 last_edited_date	VTrans
69 UPDATENOTES	VTrans
70 Shape.STLegth()	VTrans

APPENDIX D **CTCODE LIST** (by county)

CTCODE TOWN

ADDIS	<u>ON</u>
0101	Addison
0102	Bridport
0103	Bristol
0104	Cornwall
0105	Ferrisburgh
0106	Goshen
0107	Granville
0108	Hancock
0109	Leicester
0110	Lincoln
0111	Middlebury
0112	Monkton
0113	New Haven
0114	Orwell
0115	Panton
0116	Ripton
0117	Salisbury
0118	Shoreham
0119	Starksboro
0120	Vergennes City
0121	Waltham
0122	Weybridge
0123	Whiting

BENNI	INGTON
0201	Arlington
0202	Bennington
0203	Dorset
0204	Glastenbury
0205	Landgrove
0206	Manchester
0207	Peru
0208	Pownal
0209	Readsboro
0210	Rupert
0211	Sandgate
0212	Searsburg
0213	Shaftsbury
0214	Stamford
0215	Sunderland
0216	Winhall
0217	Woodford

<u>CALED</u>	<u>ONIA</u>
0301	Barnet
0302	Burke
0303	Danville
0304	Groton
0305	Hardwick
0306	Kirby
0307	Lyndon
0308	Newark
0309	Peacham
0310	Ryegate
0311	St. Johnsbury
0312	Sheffield
0313	Stannard
0314	Sutton
0315	Walden
0316	Waterford
0317	Wheelock

CHITTENDEN

y
y
on

Averill
Averys Gore
Bloomfield
Brighton
Brunswick
Canaan
Concord
East Haven
Ferdinand
Granby
Guildhall
Lemington
Lewis
Lunenburg
Maidstone
Norton
Victory
Warners Grant
Warren Gore

FSSFX

0601

0602

0603

0604

0605

0606

0607

0608

0609

0610

0611

0612

0613

0614

0615

GRAND ISLE

0701	Alburgh
0702	Grand Isle
0703	Isle La Motte
0704	North Hero
0705	South Hero

LAMIOLLE

0801	Belvidere
0802	Cambridge
0803	Eden
0804	Elmore
0805	Hyde Park
0806	Johnson
0807	Morristown
0808	Stowe
0809	Waterville
0810	Wolcott

FRANKLIN ORANGE Bakersfield 0901 Bradford 0902 Braintree Berkshire Enosburgh 0903 Brookfield Fairfax 0904 Chelsea Fairfield 0905 Corinth Fletcher 0906 Fairlee Franklin 0907 Newbury Georgia 0908 Orange Highgate 0909 Randolph Montgomery 0910 Strafford Richford Thetford 0911 St. Albans City 0912 Topsham St. Albans Tunbridge 0913 Vershire Sheldon 0914 Washington Swanton 0915 0916 West Fairlee 0917 Williamstown

NOTE: The order of towns such as Saint Albans (aka St. Albans) and Saint Johnsbury (aka St. Johnsbury) is based on the unabbreviated names - for example, in Caledonia County, the CTCODE order for Saint Johnsbury places it between Ryegate and Sheffield (0310 Ryegate, 0311 Saint Johnsbury, 0312 Sheffield).

VTRANS ROAD CENTERLINE SPATIAL DATA USER GUIDE

1001	Albany
1002	Barton
1003	Brownington
1004	Charleston
1005	Coventry
1006	Craftsbury
1007	Derby
1008	Glover
1009	Greensboro
1010	Holland
1011	Irasburg
1012	Jay
1013	Lowell
1014	Morgan
1015	Newport City
1016	Newport
1017	Troy
1018	Westfield
1019	Westmore

RUTLAND

1101	Benson	WINDH
1102	Brandon	1301
1103	Castleton	1302
1104	Chittenden	1303
1105	Clarendon	1304
1106	Danby	1305
1107	Fair Haven	1306
1108	Hubbardton	1307
1109	Ira	1308
1110	Mendon	1309
1111	Middletown Springs	1310
1112	Mount Holly	1311
1113	Mount Tabor	1312
1114	Pawlet	1313
1115	Pittsfield	1314
1116	Pittsford	1315
1117	Poultney	1316
1118	Proctor	1317
1119	Rutland City	1318
1120	Rutland	1319
1121	Killington	1320
	(formerly Sherburne)	1321
1122	Shrewsbury	1322
1123	Sudbury	1323
1124	Tinmouth	
1125	Wallingford	
1126	Wells	
1127	West Haven	
1128	West Rutland	

WASHINGTON

WASIII	ngron
1201	Barre City
1202	Barre
1203	Berlin
1204	Cabot
1205	Calais
1206	Duxbury
1207	East Montpelier
1208	Fayston
1209	Marshfield
1210	Middlesex
1211	Montpelier City
1212	Moretown
1213	Northfield
1214	Plainfield
1215	Roxbury
1216	Waitsfield
1217	Warren
1218	Waterbury
1219	Woodbury
1220	Worcester

WINDHAM

11 == 1= ==	
1301	Athens
1302	Brattleboro
1303	Brookline
1304	Dover
1305	Dummerston
1306	Grafton
1307	Guilford
1308	Halifax
1309	Jamaica
1310	Londonderry
1311	Marlboro
1312	Newfane
1313	Putney
1314	Rockingham
1315	Somerset
1316	Stratton
1317	Townshend
1318	Vernon
1319	Wardsboro
1320	Westminster
1321	Whitingham
1322	Wilmington
1323	Windham

WINDSOR

WINDSOK				
Andover				
Baltimore				
Barnard				
Bethel				
Bridgewater				
Cavendish				
Chester				
Hartford				
Hartland				
Ludlow				
Norwich				
Plymouth				
Pomfret				
Reading				
Rochester				
Royalton				
Sharon				
Springfield				
Stockbridge				
Weathersfield				
Weston				
West Windsor				
Windsor				
Woodstock				

NOTE: The CTCODE system was implemented before the town of Sherburne changed its name to Killington - the name was changed, but the CTCODE was not (its CTCODE remained 1121, between 1120 Rutland Town and 1122 Shrewsbury).

APPENDIX E

UA CODES

The 1-digit code is used in conjunction with the CTCODE code to uniquely identify each urban area.

Listed in order of CTCODE, the UA codes include:

CTCODE UA TOWN

0103	1	Bristol Urban Compact	1001	1	Albany Village
0111	1	Middlebury Urban Compact	1002	1*	Barton Village
0201	1	Arlington Urban Compact	1002	2*	Orleans Village
0202	1*	North Bennington Village	1007	1	Derby Center Village
0202	2*	Old Bennington Village	1007	2*	Derby Line Village
0202	3	Bennington Urban Compact	1017	1*	North Troy Village
0206	1*	Manchester Village	1102	1	Brandon Urban Compact
0206	2	Manchester Center Depot Urban	1107	1	Fair Haven Urban Compact
		Compact	1117	1*	Poultney Village
0302	1	West Burke Village	1118	1	Proctor Urban Compact
0304	1	Groton Village	1125	1	Wallingford Urban Compact
0305	1	Hardwick Urban Compact	1128	1	West Rutland Urban Compact
0307	1*	Lyndonville Village	1209	1	Marshfield Village
0310	1	South Ryegate Village	1218	1	Waterbury Village
0311	1	St. Johnsbury Urban Compact	1302	1	Brattleboro Urban Compact
0406	1*	Essex Junction Village	1302	2	West Brattleboro Urban Compact
0406	2	Essex Center Urban Compact	1312	1	Newfane Village
0409	1	Jericho Village	1314	1	Bellows Falls Village
0410	1	Milton Urban Compact	1314	2	Saxtons River Village
0504	1	Island Pond Urban Compact	1317	1	Townshend Village
0603	1*	Enosburg Falls Village	1320	2	Westminster Village
0611	1	Richford Urban Compact	1321	1	Jacksonville Village
0615	1*	Swanton Village	1407	1	Chester-Chester Depot Urban
0701	1	Alburgh Village			Compact
0802	1	Cambridge Village	1408	1	White River Jct. Urban Compact
0802	2	Jeffersonville Village	1408	2	Wilder Urban Compact
0805	1	Hyde Park Village	1410	1*	Ludlow Village
0806	1	Johnson Village	1418	1	Springfield Urban Compact
0807	1	Morrisville Village	1418	2	North Springfield Urban Compact
0907	1	Newbury Village	1420	1	Perkinsville Village
0907	2*	Wells River Village	1423	1	Windsor Urban Compact
0909	1	Randolph Urban Compact	1424	1*	Woodstock Village

* These villages keep the listed UA code as part of their CERTCODE. The UA code for the other entities become 0 for their CERTCODE.

Example						
ENTITY	CTCODE	UA	CTUA	CERTCODE		
Bennington (town)	0202	0	0202-0	0202-0		
Bennington Urban Compact	0202	3	0202-3	0202-0		
North Bennington Village	0202	1	0202-1	0202-1		
Old Bennington	0202	2	0202-2	0202-3		

APPENDIX F VERMONT POLITICAL DIVISIONS

CATEGORIES COUNT

Cities	9
Towns	242
Organized	237
Unorganized	5
Incorporated Villages	40
For Highways	15
Not for Highways	22
Gores	4

DELIMITED AREAS

Urban Compacts	24
Federal-Aid Urban Areas	9

URBAN COMPACTS

(mileage is included in main town highway map) Arlington-East Arlington Bennington Brandon Brattleboro-West Brattleboro Bristol Chester-Chester Depot Essex Center Fair Haven Hardwick Island Pond Manchester Center Depot Middlebury Milton North Springfield Proctor Randolph Richford Springfield St. Johnsbury Wallingford West Rutland White River Junction Wilder Windsor

UNORGANIZED TOWNS

Averill Ferdinand Glastenbury Lewis Somerset

CITIES

Barre Burlington Montpelier Newport Rutland South Burlington St. Albans Vergennes Winooski

FEDERAL AID URBAN AREA

(population 5,000 or more) Barre-Montpelier Bennington Brattleboro Burlington Middlebury Rutland St. Albans St. Johnsbury White River Junction

<u>VILLAGES</u> <u>INCORPORATED FOR</u> HIGHWAYS

(mileage separate from town) Barton Derby Line **Enosburg Falls** Essex Junction Ludlow Lyndonville Manchester North Bennington North Troy Old Bennington Orleans Poultney Swanton Wells River Woodstock

<u>VILLAGES NOT</u> <u>INCORPORATED FOR</u> <u>HIGHWAYS</u>

(mileage included with town) Albany Alburgh Bellow Falls Cambridge Derby Center Groton Hvde Park Jacksonville Jeffersonville Jericho Johnson Marshfield Morrisville Newbury Newfane Perkinsville Saxtons River South Ryegate Townshend Waterbury West Burke Westminster

GORES

Averys Gore Buels Gore Warners Grant Warren Gore

APPENDIX G TOWN HIGHWAY DEFINITIONS AND CLASSIFICATION

Excerpts from The Vermont Statutes Online Title 19 : Highways Chapter 003 : Town Highways (Cite as: 19 V.S.A. § 301 and 19 V.S.A. § 302) Online links: https://legislature.vermont.gov/statutes/section/19/003/00301 https://legislature.vermont.gov/statutes/section/19/003/00302

§ 301. **Definitions**

As used in this chapter:

(1) "Discontinued highway" means a previously designated class 1, 2, 3, or 4 town highway as to which, through the process of discontinuance, all rights have been reconveyed to the adjoining landowners.

(2) "Legislative body" includes board of selectmen, aldermen, and village trustees.

(3) "Selectmen" includes village trustees and aldermen.

(4) "Pent road" is any town highway which, by written allowance of the selectmen, is enclosed and occupied by the adjoining landowner with unlocked stiles, gates, and bars in such places as the selectmen designate.

(5) "Throughway" means a highway specially designated giving traffic traveling on the throughway the right-of-way at all intersections.

(6) "Town" includes incorporated villages and cities.

(7) "Town highways" are class 1, 2, 3, and 4 highways:

(A) that the towns have authority to exclusively or cooperatively maintain; or

(B) that are maintained by the towns except for scheduled surface maintenance performed by the Agency pursuant to section 306a of this title.

(8) "Trail" means a public right-of-way which is not a highway and which:

(A) previously was a designated town highway having the same width as the designated town highway, or a lesser width if so designated; or

(B) a new public right-of-way laid out as a trail by the selectmen for the purpose of providing access to abutting properties or for recreational use. Nothing in this section shall be deemed to independently authorize the condemnation of land for recreational purposes or to affect the

authority of selectmen to reasonably regulate the uses of recreational trails. (Added 1985, No. 269 (Adj. Sess.), § 1; amended 1991, No. 47, § 1; 2009, No. 50, § 89.)

§ 302. Classification of town highways

(a) For the purposes of this section and receiving state aid, all town highways shall be categorized into one or another of the following classes:

(1) Class 1 town highways are those town highways which form the extension of a state highway route and which carry a state highway route number. The Agency shall determine which highways are to be class 1 highways.

(2) Class 2 town highways are those town highways selected as the most important highways in each town. As far as practicable they shall be selected with the purposes of securing trunk lines of improved highways from town to town and to places which by their nature have more than normal amount of traffic. The selectmen, with the approval of the agency, shall determine which highways are to be class 2 highways.

(3) Class 3 town highways:

(A) Class 3 town highways are all traveled town highways other than class 1 or 2 highways. The selectmen, after conference with a representative of the agency shall determine which highways are class 3 town highways.

(B) The minimum standards for class 3 highways are a highway negotiable under normal conditions all seasons of the year by a standard manufactured pleasure car. This would include but not be limited to sufficient surface and base, adequate drainage, and sufficient width capable to provide winter maintenance, except that based on safety considerations for the traveling public and municipal employees, the selectboard shall, by rule adopted under 24 V.S.A. chapter 59, and after following the process for providing notice and hearing in section 709 of this title, have authority to determine whether a class 3 highway, or section of highway, should be plowed and made negotiable during the winter. However, a property owner aggrieved by a decision of the selectboard may appeal to the transportation board pursuant to subdivision 5(d)(9) of this title.

(C) A highway not meeting these standards may be reclassified as a provisional class 3 highway if within five years of the determination, it will meet all class 3 highway standards.

(4) Class 4 town highways are all town highways that are not class 1, 2, or 3 town highways or unidentified corridors. The selectboard shall determine which highways are class 4 town highways.

(5) Trails shall not be considered highways and the town shall not be responsible for any maintenance including culverts and bridges. *[Identified as AOTCLASS 7 Legal Trail in the VTrans Road Centerline dataset.]*

(6) Unidentified corridors.

(7) Reclassification of unidentified corridors.

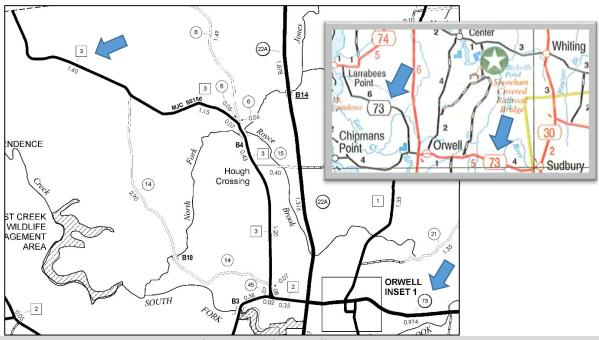
[No unidentified corridors were recorded with VTrans during the period July 1, 2010 - July 1, 2015 when they could have existed as defined in statue.]

APPENDIX H

RTNAME vs HWYSIGN

The highway signs for state maintained routes are green and white (RTNAME = HWYSIGN).

The highway signs for town maintained state routes are black and white (RTNAME > HWYSIGN).



VERMONT

HWYSIGN vs. RTNAME example – VT073 in Orwell The portion east of VT-22A is a true state route and has green/white signing in the field. The portion west of VT-22A is a Class 2 town highway and has black-white signing in the field.

[end of document]