VTrans Mapping Section

District Certcode 1312-0

CERTIFICATE OF HIGHWAY MILEAGE YEAR ENDING FEBRUARY 10, 2024

Fill out form, make and file a copy with the Town Clerk, and submit the Mileage Certificate on or before February 20. 2024 to: Vermont Agency of Transportation, Division of Policy, Planning and Intermedal Development, Mapping Section via email to: aot.mileagecertificates@vermont.gov or if necessary via mail to: VTrans PPAID-Mapping Section, 219 North Main Street, Barre VT 05641.

We, the members of the legislative body of NEWFANE

in WINDHAM

County

on an oath state that the mileage of highways, according to Vermont Statutes Annotated, Title 19, Section 305, added 1985, is as follows:

	TALS - Please fil				72
Town Highways	Previous Mileage	Added, Mileage	Subtracted Mileage	Total	Scenic Highways
Class 1	0.000			0	0.000
Class 2	16.900			16.900	0.000
Class 3	47.05		-0.02	47.03	0.000
State Highway	5.662			5.662	D- 000
Total	69.612			69.610	0.000
* Class I Lane	0.000			0	
* Class +	0.66			0.66	0.000
* Legal Trail	12.49		-0.03	12.46	
* Mileage for Class 1 La	ate Class I and I va	at Trail classificati	one are NOT included i	n totat	
SCONTINUED: Ple	use attuch SIGNEL	O copy of proceed	lings (minutes of me	P. DeAno	entered by drea, VTrans, 4 per email to 20/2024
				P. DeAnd 3/21/202 eting). Town 3/2	drea, VTrans, 4 per email to 20/2024
SCONTINUED: Please CCLASSIFIED/REMinued and remeasured: exped with no mileage of the please of the p	EASURED: Plense -0.03 ml LT-2 at inter	e uttach SIGNED section with LT-3,	copy of proceedings	P. DeAnd 3/21/202: eting). Town 3/2 (minutes of means with the set and the set	drea, VTrans, 4 per email to 20/2024 eting).
CCLASSIFIED/REMi oped and remeasured: oped with no mileage of	EASURED: Plense -0.03 ml LT-2 at Inter hange: CL3 TH-29 (T	e uttach SIGNED section with LT-3, loby Hill Rd); CL4	O copy of proceedings -0.02 mi CL3 TH-30 (N: TH-58 (Sikes Rd); CL3	P. DeAnd 3/21/202: eting). Town 3/2 Town 3/2 (minutes of means and the sew Rd). TH-43 (Lost Mile F	drea, VTrans, 4 per email to 20/2024 eting).
CLASSIFIED/REM in ped and remeasured: sped with no mileage of the comb Rd	EASURED: Plense -0.03 ml LT-2 at Inter hange: CL3 TH-29 (T	e uttach SIGNED section with LT-3, loby Hill Rd); CL4	O copy of proceedings -0.02 mi CL3 TH-30 (N: TH-58 (Sikes Rd); CL3	P. DeAnd 3/21/202: eting). Town 3/2 (minutes of mean Rd). TH-43 (Lost Mile Formula Scenic Highwa)	drea, VTrans, 4 per email to 20/2024 eting). Rd); vs. (" removed by P
CLASSIFIED/REM in ped and remeasured: sped with no mileage of the comb Rd	EASURED: Plense -0.63 ml LT-2 at Inter hange: CL3 TH-29 (T Please attach a coj	e uttach SIGNED section with LT-3, loby Hill Rd); CL4 1 py of order design	ocopy of proceedings -0.02 mi CL3 TH-30 (N: TH-58 (Sikes Rd); CL3 	P. DeAnd 3/21/202: eting). Town 3/2 (minutes of meew Rd). TH-43 (Lost Mile F	drea, VTrans, 4 per email to 20/2024 eting). Rd);
CLASSIFIED/REMA oped and remeasured: oped with no mileage of H-50 (Holcomb Rd) ENIC HIGHWAYS: REARE NO CHANGA TI - SIGNATURES	EASURED: Please -0.03 ml LT-2 at inter hange: CL3 TH-29 [T Please attach a cop ES IN MILEAGE: - PLEASE SIGN.	e uttach SIGNED section with LT-3, loby Hill Rd); CL4 7 by of order design Place an X in the	ocopy of proceedings -0.02 mi CL3 TH-30 (N: TH-58 (Sikes Rd); CL3 	P. DeAnd 3/21/202: eting). Town 3/2 (minutes of meew Rd). TH-43 (Lost Mile F	drea, VTrans, 4 per email to 20/2024 eting). Rd); (" removed by PTrans, 3/21/2023 above. See en
CLASSIFIED/REMI oped and remeasured: oped with no mileage of H-50 (Holcomb Rd) ENIC HIGHWAYS:	EASURED: Please -0.63 ml LT-2 at Interhange: CL3 TH-29 [T Please attach a cop ES IN MILEAGE: - PLEASE SIGN. rmen/ Trustees:	e uttach SIGNED section with LT-3, loby Hill Rd); CL4 7 by of order design Place an X in the	ocopy of proceedings -0.02 mi CL3 TH-30 (N: TH-58 (Sikes Rd); CL3 	P. DeAnd 3/21/202: eting). Town 3/2 (minutes of meew Rd). TH-43 (Lost Mile F	drea, VTrans, 4 per email to 20/2024 eting). Rd); (" removed by PTrans, 3/21/2023 above. See en
CCLASSIFIED/REMI pped and remeasured: pped with no mileage of 1-50 (Holcomb Rd) ENIC HIGHWAYS: REARE NO CHANGE T - SIGNATURES es of Selectmen/ Alder	EASURED: Please -0.03 ml LT-2 at interhange: CL3 TH-29 [T Please attach a cop ES IN MILEAGE: - PLEASE SIGN. Trustees: Jun	e uttach SIGNED section with LT-3, oby Hill Rd); GL47 by of order design Place an X in Ly Local Company Lo	copy of proceedings -0.02 mi CL3 TH-30 (Ni TH-58 (Sikes Rd); CL3 nating/discontinuing the box and sign below	P. DeAnd 3/21/202 2 2 3/21/202 2 2 2 2 2 2 2 2 2 2 2 2 2 2 2 2 2 2	drea, VTrans, 4 per email to 20/2024 eting). Rd); (" removed by PTrans, 3/21/2023 above. See en

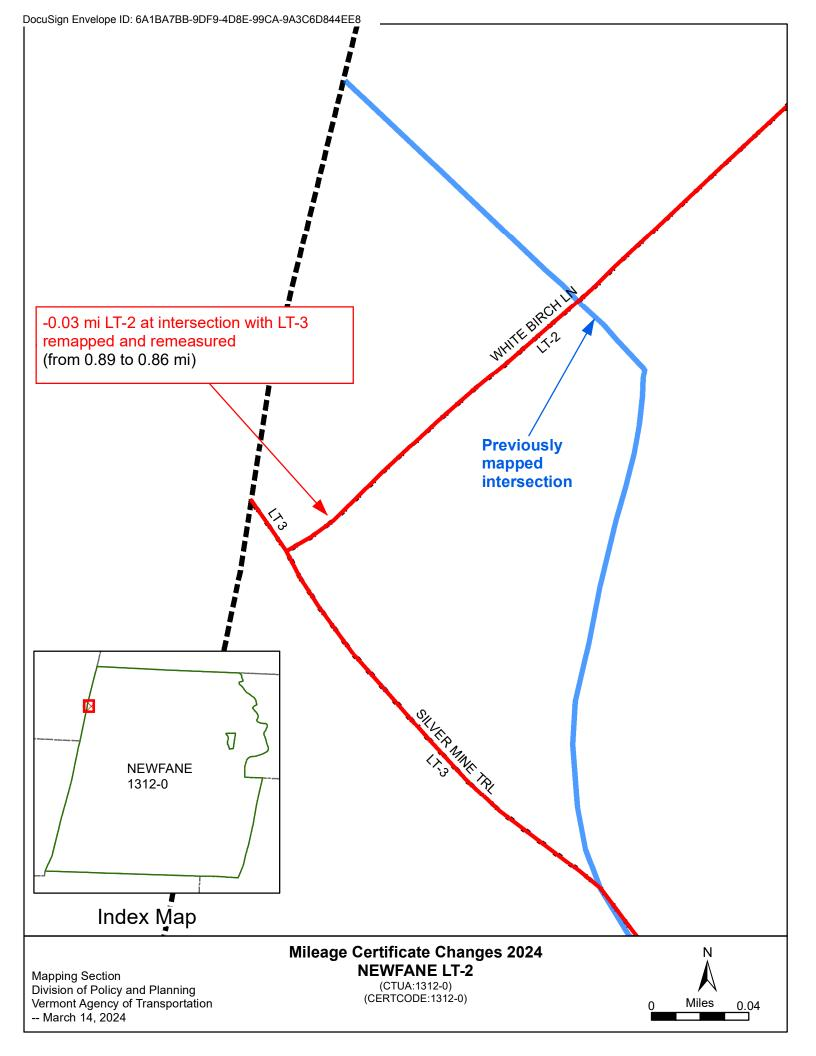
AGENCY OF TRANSPORT APPROVAL:

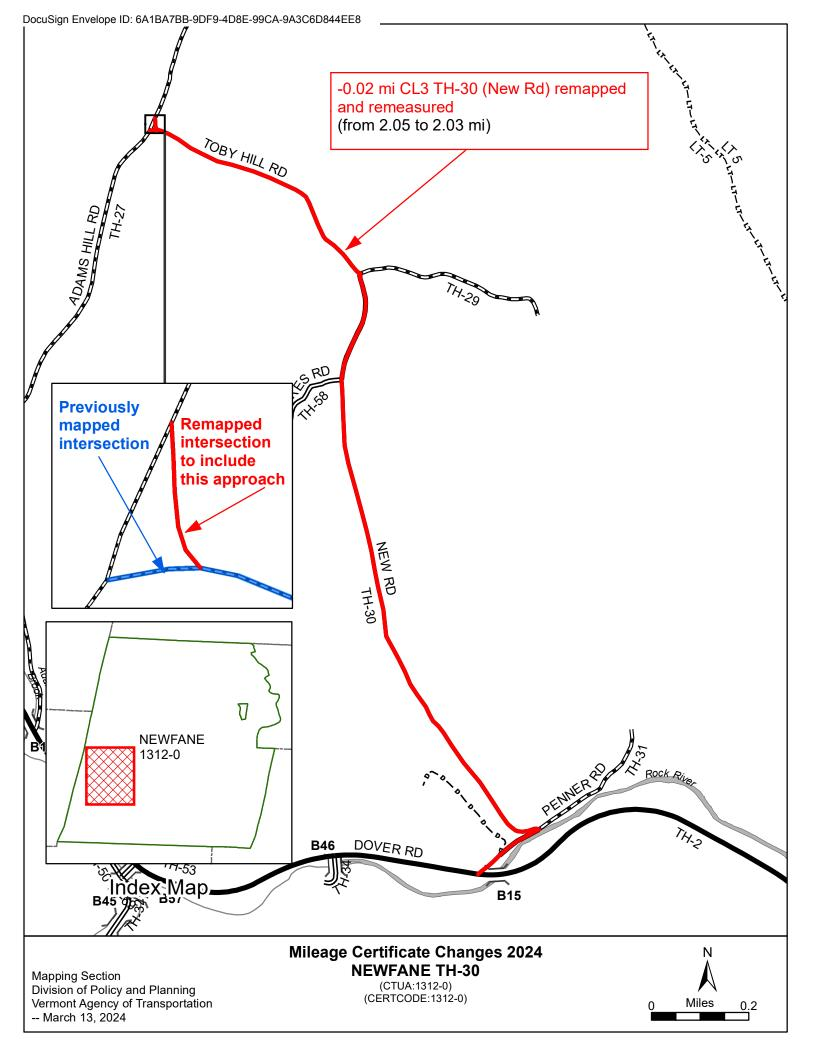
Signed copy will be returned to T/C/V Clerk.

APPROVED:

Johnathan Croft Representative, Agency of Transportation 3/26/2024

DATE:





ANNUAL FINANCIAL PLAN - TOWN HIGHWAYS 19 V.S.A. § 306(j)

TA-60

Town	of	Newfane	Fiscal Year 2025	Begin 07/01	End 06/30

INCOME

DESCRIPTION	ESTIMATED
State Funds - 19 V.S.A. Section 306(a):	<u></u>
Class 1 0.000	\$0.00
Class 2 16.900	\$83,081.00
Class 3 47.050	\$85,887.00
Town Tax Funds – 19 V.S.A. Section 307	\$ 929,383.00
Special Funds (e.g., bonds or earmarks):	
a	\$
b.	\$
с.	\$
TOTAL	\$1,098,351.00

EXPENSES

DESCRIPTION	ESTIMATED \$ 459,718.00	
Winter Maintenance		
Non-Winter Maintenance	\$ 376,133.00	
Major Construction Projects		
a Bridges	\$52,500.00	
b. Retreatment	\$210,000.00	
с.	\$	
TOTAL	\$1,098,351.00	

Comments:

Handbook for Local Official

ANNUAL FINANCIAL PLAN - TOWN HIGHWAYS TA-60 19 V.S.A. § 306(j) (page 2)
We, the Legislative Body of the Municipality of Newfane certify
that funds raised by municipal taxes are equivalent to or greater than a sum of at least \$300.00
per mile for each mile of Class 1, 2, and 3 Town Highway in the municipality. (19 V.S.A. 307)
angels & Litchfield, Chair Date: 3/11/2024
Maty of character April
Gun Dolat
(Duly Authorized Representatives)
The submitted Town Plan meets the requirements of Title 19, Section 306(j).
Date:
District Transportation Administrator

From: AOT - Mileage Certificates

To: tnewfane@newfanevt.com; AOT - Mileage Certificates; tclerknewfane@newfanevt.com; AOT - Mileage Certificates; tclerknewfane@newfanevt.com;

Subject: RE: NEWFANE: 2024 Mileage Certificate Not Yet Received

Date: Wednesday, March 20, 2024 12:42:18 PM

Attachments: image001.png

Hi Wannetta,

Thank you so much. I just noticed that you did not fill out Part I and that is ok, I can do that before we sign it. The "no changes" box should not be checked because there were some remeasures pre-loaded onto the certificate. I can uncheck that for you before we sign also. The changes are as follows due to a remeasure and more remapping:

- -0.03 mi LT-2 at intersection with LT-3
- -0.02 mi CL3 TH-30 (New Rd)

Can you confirm that the Town agrees with the changes that were preloaded?

Thank you,

Pam

Pamela DeAndrea (she/her) | AOT GIS Professional III Policy, Planning & Research Bureau – Mapping Section Policy, Planning & Intermodal Development Division Vermont Agency of Transportation 219 N. Main Street | Barre, VT 05641 802-793-7555 phone | pam.deandrea@vermont.gov http://ytrans.vermont.gov



Help raise money for Vermonters impacted by flood damage and show your Vermont pride with *Vermont Strong* and *Tough Too* license plates and socks. <u>Click here to purchase your Vermont Strong gear</u> or visit <u>DMV.Vermont.gov/VermontStrong23</u>.

Impacted Vermonters can find resources and referrals by visiting Vermont.Gov/Flood.

From: tnewfane@newfanevt.com <tnewfane@newfanevt.com>

Sent: Wednesday, March 20, 2024 8:13 AM

To: AOT - Mileage Certificates <AOT.MileageCertificates@vermont.gov>;

tclerknewfane@newfanevt.com

Subject: RE: NEWFANE: 2024 Mileage Certificate Not Yet Received

EXTERNAL SENDER: Do not open attachments or click on links unless you recognize and trust the sender.

Enjoy the Day! Wannetta Powling

Town of Newfane
Administrative Assistant
PO Box 36
Newfane VT 05345
802-365-7772 ext 4
tnewfane@newfanevt.com.

Please remember that this email regarding Newfane Selectboard business and any response or reply are considered public records, subject to disclosure.

From: AOT - Mileage Certificates < <u>AOT.MileageCertificates@vermont.gov</u>>

Sent: Tuesday, March 19, 2024 6:32 PM
To: tclerknewfane@newfanevt.com
Cc: tnewfane@newfanevt.com

Subject: NEWFANE: 2024 Mileage Certificate Not Yet Received

Attached: Mileage Certificate NEWFANE 2024.pdf

Greetings from the VTrans Mapping Section,

The VTrans Mapping Section sent you an email on 01/04/2024 with Newfane's 2024 Mileage Certificate

attached. To date, we have not yet received this certificate, and therefore want to remind Newfane

to sign and return the Certificate to the Mapping Section as soon as possible. For your convenience we have

also attached a copy of the certificate to this email. Certificates can be scanned and returned to us at

aot.mileagecertificates@vermont.gov.

Please note that the Mileage Certificates need to be signed and returned to the Mapping Section, even if there are

no changes. VTrans uses this certificate to confirm highway mileage for the purpose of allocating state aid for town

roads. If we do not receive a completed mileage certificate from you by March 18, 2024, we will assume there are

no changes from last year's certificate and state aid will be based on those mileages.

Sincerely,

Kerry Alley

Kerry Alley | GIS Professional III
Policy, Planning & Research Bureau - Mapping Section
Policy, Planning & Intermodal Development Division
Vermont Agency of Transportation
219 North Main Street | Barre, VT 05641
802-917-2621 (cell) | Kerry Alley@vermont.gov
https://vtrans.vermont.gov/planning/maps

DeAndrea, Pam

"Inewfane@newfanevt.com"
newfanegarage@newfanevt.com; jnugent@windhamregional.org; Newfane Listers
RE: More road questions for Newfane

Wednesday, November 22, 2023 1:09:00 PM Date:

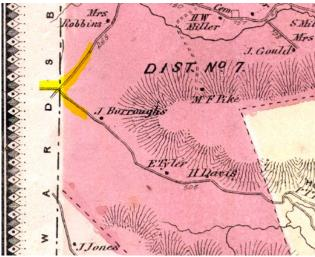
Wednesday, No image005.png image005.png image007.png image008.png image009.png image010.png image001.png image002.png image003.png

Good morning folks,

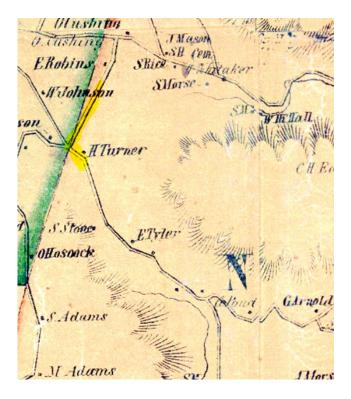
Thank you for the map. And yes it shows where LT-3 (Silver Mine Trail) is located. It however does not contain the survey information on it, which is really what we need for the change at the intersection with TH-19. If there is anything in the Town records of the original laying out survey information for LT-3/TH-57, that would be great. The Beers Atlas (1869) and the Walling Map (1856) shows this road to the Wardsboro border (see images below) so it would be a very old survey prior to 1856.

In looking at the western end of this trail, I also noticed that we may have that mapped incorrectly (see yellow highlight on old maps and current Town Highway map below) as Jeff pointed out it does not follow the elevation data well and suggested we update it to the blue line in the 4th image below. That leads to also having LT-2 mapped incorrectly as well. Historically, LT-2 and LT-3 make a right angle and if I remap LT-3 as suggested below, then that would change the intersection of LT-2 and LT-3 as noted in red. I can make this correction on the western end without a survey, but would be great to have it for the eastern end of $LT-3.\ \ I\ don't\ anticipate\ that\ this\ change\ will\ affect\ the\ mileage\ of\ LT-2\ and\ LT-3,\ but\ will\ let\ you\ know\ if\ it\ does.$

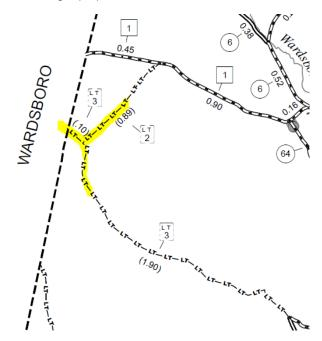
Beers Atlas 1869:



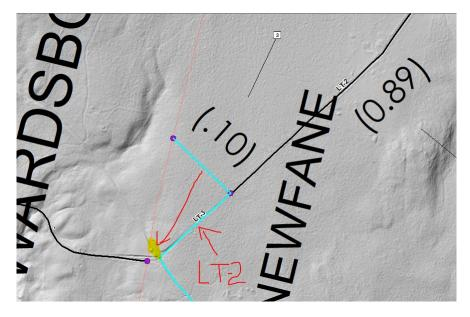
Walling Map: 1856



Current Town Highway map:



LT-3 western end update suggestion:



Happy Thanksgiving!

Pam

Pamela DeAndrea (she/her) | AOT GIS Professional III Policy, Planning & Research Bureau – Mapping Section Policy, Planning & Intermodal Development Division Vermont Agency of Transportation 219 N. Main Street | Barre, VT 05641 802-793-7555 phone | pam.deandrea@vermont.gov



Help raise money for Vermonters impacted by flood damage and show your Vermont pride with *Vermont Strong* and *Tough Too* license plates and socks. Click here to purchase your Vermont Strong gear or visit DMV.Vermont.gov/VermontStrong23.

Impacted Vermonters can find resources and referrals by visiting $\underline{\text{Vermont.Gov/Flood}}.$

From: tnewfane@newfanevt.com <tnewfane@newfanevt.com>

Sent: Tuesday, November 21, 2023 4:18 PM **To:** DeAndrea, Pam <Pam.DeAndrea@vermont.gov>

Cc: newfane garage@newfane vt.com; jnugent@windhamregional.org; Newfane Listers < newfane listers@newfane vt.com>

Subject: RE: More road questions for Newfane

EXTERNAL SENDER: Do not open attachments or click on links unless you recognize and trust the sender.

This comes from the updated Newfane Town View. If you need additional information, you can contact the Newfane Listers. I have cc'd them on this email.

Be Well. Stay Safe, and Enjoy the Day!

Wannetta Powling

Town of Newfane Administrative Assistant PO Box 36 Newfane VT 05345 802-365-7772 ext 4

tnewfane@newfanevt.com.

Please remember that this email regarding Newfane Selectboard business and any response or reply are considered public records, subject to disclosure.

From: Carol Hesselbach < tclerknewfane@newfanevt.com >

Sent: Tuesday, November 21, 2023 3:29 PM **To:** tnewfane@newfanevt.com

 $\textbf{Subject:} \ \mathsf{FW:} \ \mathsf{More} \ \mathsf{road} \ \mathsf{questions} \ \mathsf{for} \ \mathsf{Newfane}$

Hi Wannetta: It appears that she thought she was sending this to you but used my email address.

Carol

Carol Hesselbach NewfaneTown Clerk

Please note that this email message, along with any response or reply, is considered a public record, and thus, subject to disclosure under the Vermont Public Records Law (1 V.S.A. §§ 315-320).

Disclaimer: This office does not do legal searches and does not guarantee that the information in this correspondence is up to date or accurate for personal or legal use by others.

From: DeAndrea, Pam

Sent: Tuesday, November 21, 2023 2:39 PM

To: tclerknewfane@newfanevt.com; newfanegarage@newfanevt.com

Cc: jnugent@windhamregional.org
Subject: More road questions for Newfane

Good morning again Wannetta,

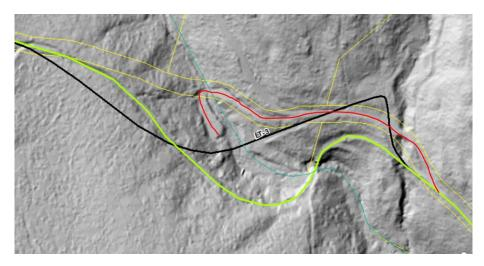
We have another question regarding Newfane Roads and wondering if you may have any information on the original laying out of LT-3 (formerly TH-57). Jeff Nugent of WRC has noticed that what we currently have mapped does not match elevation data very well and perhaps it is aligned like the green line in the image below and not how we have it mapped in black. Neither of these alignments follow the parcel data for the right of way (in yellow). We are not sure that the parcel ROW is accurate in terms of the original alignment since when you compare that with the elevation data (see red line in the second image), the higher elevation does not continue with the ROW. We think that what Jeff has mapped in green is probably most accurate but will need to confirm that somehow with historic records to make this change.

Looking though historic records the most eastern part of the road was originally Class 3 of 0.35 miles (remapped as 0.27 miles in 1970) and became Legal Trail in 1981. The rest of it was Class 4 until 1987 when the Class 4 became Legal Trail.

Here is a blurb from the 1971 Mileage Certificate, which is all we have for description on this road's location. If you have the original laying out that will help us identify the true alignment of the road. Let us know and thank you!

5. The so called Silver Mine Road commencing at the junction of the so called Hobby Hill Road and the so called Baker Brook Road and extending westerly to the Wardsboro town line, a distance of approximately two miles.





Pamela DeAndrea (she/her) | AOT GIS Professional III Policy, Planning & Research Bureau – Mapping Section Policy, Planning & Intermodal Development Division Vermont Agency of Transportation 219 N. Main Street | Barre, VT 05641 802-793-7555 phone | pam.deandrea@vermont.gov http://ytrans.vermont.gov



Help raise money for Vermonters impacted by flood damage and show your Vermont pride with *Vermont Strong* and *Tough Too* license plates and socks. Click here to purchase your Vermont Strong gear or visit DMV.Vermont.gov/VermontStrong23.

Impacted Vermonters can find resources and referrals by visiting <u>Vermont.Gov/Flood</u>.