## CERTIFICATE OF HIGHWAY MILEAGE YEAR ENDING FEBRUARY 10, 2016

Fill out form, make and file copy with the Town Clerk, and mail ORIGINAL, before February 20, 2016 to: Vermont Agency of Transportation, Division of Policy, Planning and Intermodal Development, Mapping Section One National Life Drive, Montpelier, VT 05633.

We, the members of the legislative body of DUMMERSTON in WINDHAM County on an oath state that the mileage of highways, according to Vermont Statutes Annotated, Title 19, Section 305, added 1985, is as follows:

PART I - CHANGES\_TOTALS - Please fill in and calculate totals.

Town Highways	Previous Mileage	Added Mileage	Subtracted Mileage	Total	Scenic Highways
Class 1	0.000				0.000
Class 2	12.370	8,			0.000
Class 3	50.31	0.16		50.47	0.000
State Highway	16.315				0.000
Total	78.995			79.155	0.000
Class 1 Lane	0.000		8 1	* *	,
Class 4	3.19	1 1	0.16	3.03	0.000
Legal Trail	1.60	*1	,11		

<sup>\*</sup> Mileage for Class 1 Lane, Class 4, and Legal Trail classifications are NOT included in total.

#### PART II - INFORMATION AND DESCRIPTION OF CHANGES SHOWN ABOVE.

Total by

1. NEW HIGHWAYS: Please attach Selectmen's "Certificate of Completion and Opening".

2/9/2016

- 2. DISCONTINUED: Please attach SIGNED copy of proceedings (minutes of meeting).
- 3. RECLASSIFIED/REMEASURED: Please attach SIGNED copy of proceedings (minutes of meeting). Reclassified . IL mile of Fisch Rd, to Class 3 from Class 4
- 4. SCENIC HIGHWAYS: Please attach a copy of order designating/discontinuing Scenic Highways.

IF THERE ARE NO CHANGES IN MILEAGE: Check box and sign below. [ ]
PART III - SIGNATURES - PLEASE SIGN. Selectmen/ Aldermen/ Trustees Signatures:
tele Cooch 2
Please sign ORIGINAL and return it for Transportation signature.  Date Filed:
AGENCY OF TRANSPORTATION APPROVAL: Signed copy will be returned to T/C/V Clerk.  APPROVED:  Representative, Agency of Transportation  DATE:

# Received

FEB 08 2016

Policy, Planning & Intermodal

**Development Division** 

#### **Vermont Statutes Annotated**

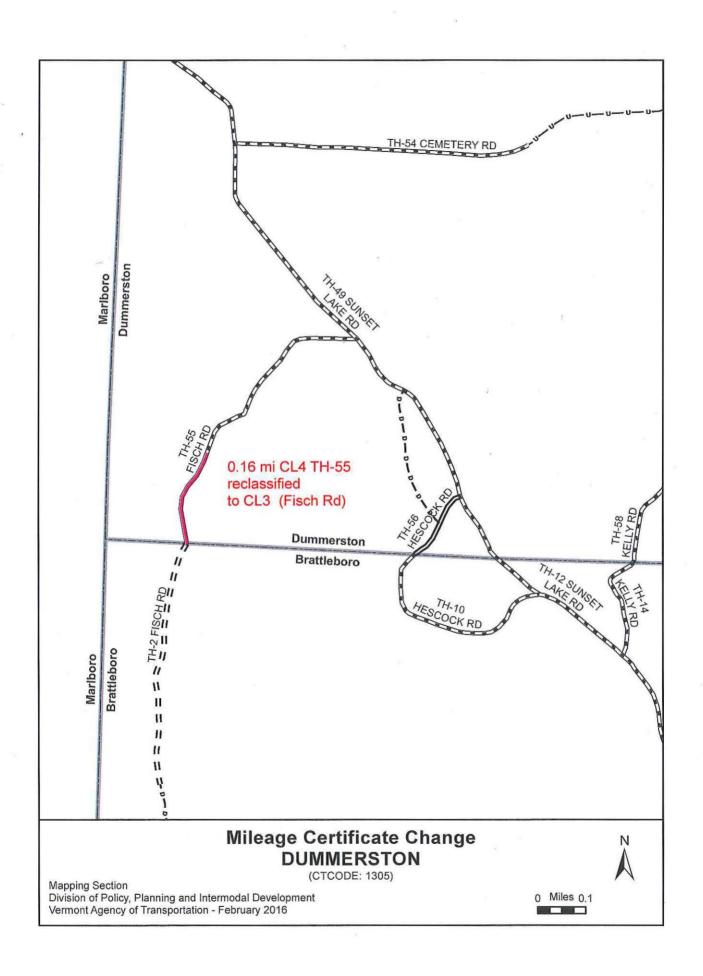
# 19 V.S.A. § 305. Measurement and inspection

#### § 305. Measurement and inspection

- (a) After reasonable notice to the selectboard, a representative of the agency may measure and inspect the class 1, 2, and 3 town highways in each town to verify the accuracy of the records on file with the agency. Upon request, the selectboard or their designee shall be permitted to accompany the representative of the agency during the measurement and inspection. The agency shall notify the town when any highway, or portion of a highway, does not meet the standards for its assigned class. If the town fails, within one year, to restore the highway or portion of the highway to the accepted standard, or to reclassify, or to discontinue, or develop an acceptable schedule for restoring to the accepted standards, the agency for purposes of apportionment under section 306 of this title shall deduct the affected mileage from that assigned to the town for the particular class of the road in question.
- (b) Annually, on or before February 10, the selectboard shall file with the town clerk a sworn statement of the description and measurements of all class 1, 2, 3, and 4 town highways and trails then in existence, including any special designation such as a throughway or scenic highway. When class 1, 2, 3, or 4 town highways, trails, or unidentified corridors are accepted, discontinued, or reclassified, a copy of the proceedings shall be filed in the town clerk's office and a copy shall be forwarded to the agency.
- (c) All class 1, 2, 3, and 4 town highways and trails shall appear on the town highway maps by July 1, 2015.
- (d) At least 45 days prior to first including a town highway or trail that is not clearly observable by physical evidence of its use as a highway or trail and that is legally established prior to February 10, 2006 in the sworn statement required under subsection (b) of this section, the legislative body of the municipality shall provide written notice and an opportunity to be heard at a duly warned meeting of the legislative body to persons owning lands through which a highway or trail passes or abuts.
- (e) The agency shall not accept any change in mileage until the records required to be filed in the town clerk's office by this section are received by the agency. A request by a municipality to the agency for a change in mileage shall include a description of the affected highway or trail, a copy of any surveys of the affected highway or trail, minutes of meetings at which the legislative body took action with respect to the changes, and a current town highway map with the requested deletions and additions sketched on it. A survey shall not be required for class 4 town highways that are legally established prior to February 10, 2006. All records filed with the agency are subject to verification in accordance with subsection (a) of this section.
- (f) The selectboard of any town who are aggrieved by a finding of the agency concerning the measurement, description, or classification of a town highway may appeal to the transportation board by filing a notice of appeal with the executive secretary of the transportation board.
- (g) The agency shall provide each town with a map of all of the highways in that town together with the mileage of each class 1, 2, 3, and 4 highway, as well as each trail, and such other information as the agency deems appropriate

Excerpt of 19 V.S.A. § 305 - Measurement and inspection from Vermont Statutes Online located at – http://legislature.vermont.gov/statutes/section/19/003/00305

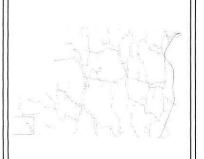
December 2015



This map was funded in part through grants from the Federal Highway Administration, U.S. Department of Tra

on of Policy, Planning & Imermodal Development - Mapping Section, 1 National Life Drive, Montpeller, VT 05633-5001 Telephone: 802-828-2600

### Town of Dummerston



000471.100

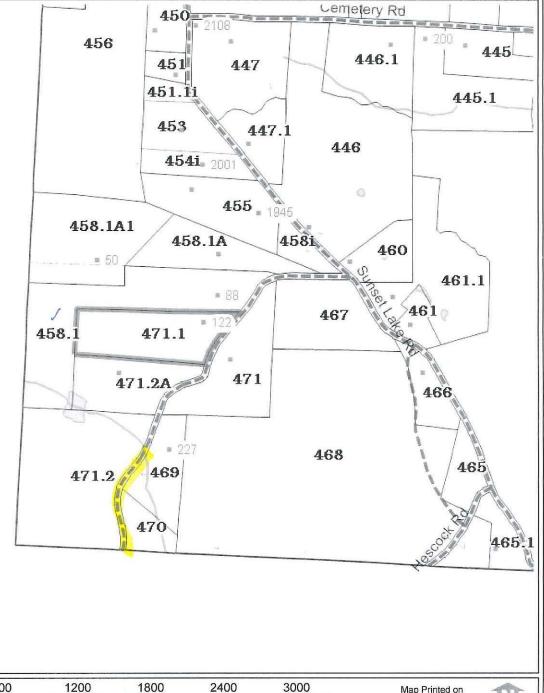
122 Fisch Rd

Miner Kyle B & 122 Fisch Rd Dummerston, VT 05301 11.1 acres Grand List 10.99 acres GIS

Map Features: Parcel Lines **Building Locations** Road Centerlines Streams & Ponds

The Town of Dummerston and CTI assume no liability as to the sufficiency, accuracy, or the user's interpretation of the data delineated heron. Current to April 1, 2014

This map is for assessment purposes only. It is not to be used for description, conveyance, or determination of legal title.



Map Scale 1:9,500 1 inch = 790 feet

0 600

1800

3000 Feet

Map Printed on October 1, 2015



# SELECTBOARD PUBLIC HEARING ON RECLASSIFICATION OF FISCH ROAD

# November 4, 2015

This hearing was called to order by Chair, Zeke Goodband at 5:00pm at the Community Center in Dummerston, Vermont.

Members present: Joe Cook, Steve Glabach, Zeke Goodband, Gurudharm Khalsa, Jerelyn Wilson

Also present: Lee Chamberlin, Karen Davis, Laurie Frechette, Pam McFadden, Tim Scott

The purpose of this hearing was to reclassify 0.16 mile of Fisch Road from Class 4 to Class 3. Tim Scott spoke in favor of the reclassification and praised the road crew's work and initiative. Karen Davis also spoke in favor of the reclassification. The Board read a letter from Sam Farwell, speaking against the reclassification.

Steve moved to reclassify 0.16 mile of Fisch Road from a Class 4 to a Class 3 road. Joe seconded the motion. Gurudharm spoke against the motion. The motion passed 4-1.

Jerelyn offered to respond to Sam's letter.

The hearing was adjourned at 5:30pm.

November 10, 2015

Approved

Zeke Goodband, Chair

Gurudharm Khalsa, Clerk

Submitted by: Laurie Frechette, Selectboard Assistant

# PUBLIC HEARING NOTICE

The Dummerston Selectboard will hold a public hearing on Wednesday, November 4, 2015 at 5:00pm at the Dummerston Community Center at 150 West Street, to receive comments on the proposed reclassification of Fisch Road from a Class 4 to a Class 3 road.

A site visit will take place at Fisch Road on Saturday, October 31, 2015 at 1:00pm.

Written comments may be sent to the Dummerston Selectboard at 1523 Middle Road, East Dummerston, VT 05346, or by email to <a href="mailto:selectboard@dummerston.org">selectboard@dummerston.org</a>, on or before November 4, 2015.

Submitted by Zeke Goodband, Chair Dummerston Selectboard Robert Freeberg + Judith Fink 50 Fisch Rd. Dummerston, VT 05301 Brendan Light 2048 W. Ohio St. Chicago, L 60612 Crystal Moore 88 Fisch Rd. Dummerston, VT 05301

Kyle Miner + Jennifer Lisai/ 122 Fisch Rd. Dummerston, VT 05301

Alan + Martha Armstrong 126 Elm St. Hatfield, MA 01038

R. Robert Harris 6075 Spring Canyon Rd./ Ugden, UT 84403

Muriel WOIF
160 Chestnut St. V
Brattleboro, VT 05301

Steven Ferris
23 Rething Place

Brattlebord, VT 05301

Roger Davis, Sr. 41 Orchard St. Brattleboro, VT 05301

Hescock Cabin Trust / 2217 RT74 Cornwall, VT 05753