District 6

Certcode 1207-0

CERTIFICATE OF HIGHWAY MILEAGE YEAR ENDING FEBRUARY 10, 2024

1/30/2024 VTrans Mapping Section

Received

Fill out form, make and file a copy with the Town Clerk, and submit the Mileage Certificate on or before February 20, 2024 to: Vermont Agency of Transportation, Division of Policy, Planning and Intermodal Development, Mapping Section via email to: aot.mileagecertificates@vermont.gov or if necessary via mail to: VTrans PPAID -Mapping Section, 219 North Main Street, Barre VT 05641.

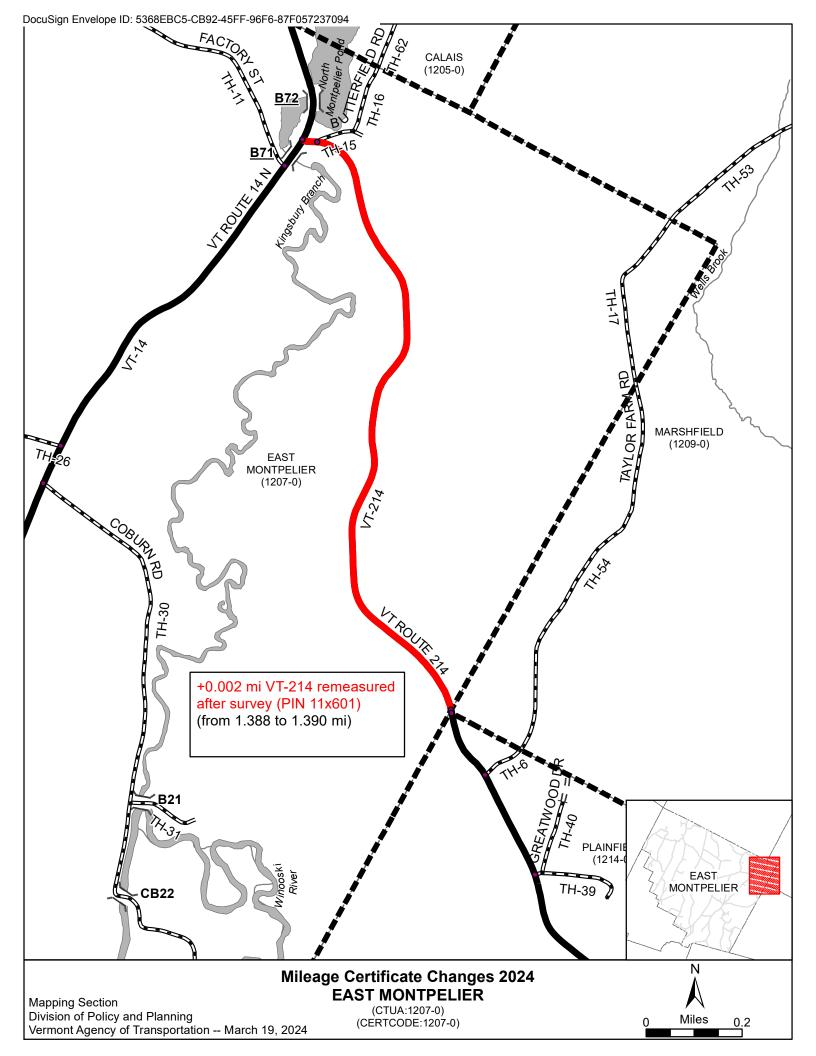
We, the members of the legislative body of EAST MONTPELIER in WASHINGTON County on an oath state that the mileage of highways, according to Vermont Statutes Annotated, Title 19, Section 305, added 1985, is as follows:

Town Highways	Previous Mileage	Added Mileage	Subtracted Mileage	Total	Scenic Highways
Class 1	0.000			0.00	0.000
Class 2	19.140			19.14	0.000
Class 3	43.10			43.10	0.000
State Highway	12.090	0.002		12.09 1	2.092 0.000
Total	74.330	0.002		74.33 ⁷	4.332 0.000
Class I Lane	0.000				
Class 4	1.57			1.57	0.000
Legal Trail	3.20			3.20	
- INFORMATIO W HIGHWAYS: P	N AND DESCRI lease attach Selecti	PTION OF CH	ANGES SHOWN e of Completion an	ABOVE.	Mileage totals adjust preloaded change to and "No Changes" b unchecked by K.Alle as per email with Tot 02/09/2024
I - INFORMATIO W HIGHWAYS: P.	N AND DESCRI lease attach Selecti ease attach SIGNE	PTION OF CH men's "Certificat D copy of procee	ANGES SHOWN e of Completion an dings (minutes of n	ABOVE. d Opening". neeting).	preloaded change to and "No Changes" b unchecked by K.Alle as per email with 02/09/2024
Mileage for Class L I - INFORMATIO W HIGHWAYS: PA SCONTINUED: PA CLASSIFIED/REM mi VT-214 remeasure ENIC HIGHWAYS:	N AND DESCRI lease attach Selecti ease attach SIGNE EASURED: Pleas d after survey (PIN 1	PTION OF CH men's "Certificat D copy of procee se attach SIGNE	ANGES SHOWN e of Completion an dings (minutes of n D copy of proceedin	ABOVE. d Opening". neeting).	preloaded change to and "No Changes" bunchecked by K.Alle as per email with 02/09/2024 Ds The meeting of meeting of the change in the change
I - INFORMATION HIGHWAYS: PARTICLE PROPERTY OF THE PROPERTY OF	N AND DESCRI lease attach Selecti ease attach SIGNE EASURED: Pleas d after survey (PIN 1	PTION OF CH men's "Certificat D copy of procee te attach SIGNE, 1x601)	ANGES SHOWN e of Completion an dings (minutes of n D copy of proceedin	ABOVE. d Opening". neeting). ngs (minutes o	preloaded change to and "No Changes" bunchecked by K.Alle as per email with 02/09/2024 Ds The meeting of meeting of the change in the change
I - INFORMATIO SW HIGHWAYS: PA SCONTINUED: PA CLASSIFIED/REM mi VT-214 remeasure	N AND DESCRI lease attach Selecti ease attach SIGNE EASURED: Pleas d after survey (PIN 1	PTION OF CHmen's "Certificated by Copy of proceed the attach SIGNE 1x601) The proceed the proceed the attach signed the	ANGES SHOWN e of Completion an dings (minutes of n D copy of proceedin	ABOVE. d Opening". neeting). ngs (minutes o	preloaded change to and "No Changes" bunchecked by K.Alle as per email with 02/09/2024 Ds The meeting of meeting of the change in the change

AGENCY OF TRANSPORTATION APPROVAL: Signed copy will be returned to T/C/V Clerk.

APPROVED:

DocuSigned by: Representative, Agency of Transportation
Johnathan Croft
-8B1F350F309C4C9... DATE: 5/3/2024



Alley, Kerry

From: Gina Jenkins <manager@eastmontpeliervt.org>

Sent: Friday, February 9, 2024 11:40 AM

To: Alley, Kerry
Cc: Town Clerk

Subject: Re: "[EXTERNAL]"2024 Certificate of Highway Mileage

You don't often get email from manager@eastmontpeliervt.org. Learn why this is important

EXTERNAL SENDER: Do not open attachments or click on links unless you recognize and trust the sender.

Hi Kerry,

You can certainly make the required changes. I will alert the SB.

Thank you!

Gina

Get Outlook for iOS

From: Alley, Kerry < Kerry. Alley@vermont.gov> Sent: Friday, February 9, 2024 11:30:49 AM

To: Gina Jenkins <manager@eastmontpeliervt.org> **Cc:** Town Clerk <clerk@eastmontpeliervt.org>

Subject: "[EXTERNAL]"2024 Certificate of Highway Mileage

Good afternoon Gina,

I recently realized that I hadn't spoken with anyone from East Montpelier about a change I preloaded onto East Montpelier's Certificate. We updated the mileages of VT-214 in our records due to resurvey of this route in 2012, and this change was written on this year's certificate as:

-0.013 mi VT-214 remeasured after survey (PIN 11x601)

The change to VT-214 only affects the State Highway mileage total, not the mileage for Town owned highways.

The purpose of this email is to make sure that you and the Selectboard are aware that this change was on the 2024 Certificate, to get your permission to fill in the current Mileage Totals (with the State Highway change) in Part I of the Certificate, and to remove the "check" from the "No Changes in Mileage" box on the Certificate (just above the Clerk and Selectboard signatures).

In addition to making those adjustments to the East Montpelier Mileage Certificate, I will also make an initialed note referencing our email correspondence to explain those adjustments, which will be attached to the Certificate.

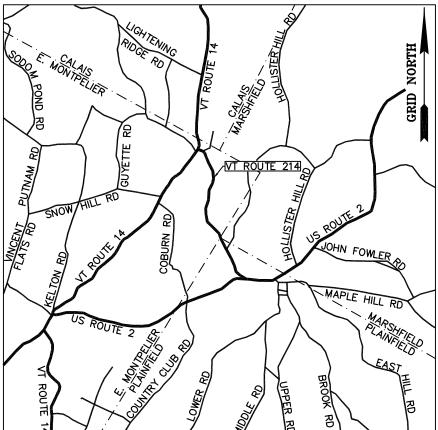
I apologize for not giving you the heads up regarding the State Highway change!

Please feel free to contact me if you have any questions regarding these adjustments, or about the Mileage Certificates and Town Highway Maps in general.

Thank you,

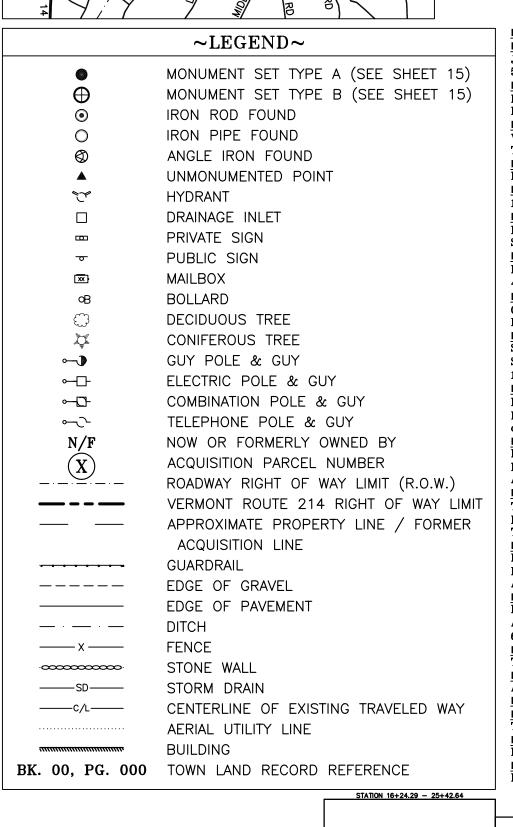
Kerry

Kerry Alley | GIS Professional III
Policy, Planning & Research Bureau – Mapping Section
Policy, Planning & Intermodal Development Division
Vermont Agency of Transportation
219 North Main Street | Barre, VT 05641
802-917-2621 (cell) | Kerry.Alley@vermont.gov
http://vtrans.vermont.gov/planning/maps



VERMONT ROUTE 214 STATUTORY RESURVEY

EAST MONTPELIER - MARSHFIELD - PLAINFIELD



STATION 7+28.22 - 16+24.29

SHEET 4

APPROVED

SHEET 5

R1 - A plat entitled "LANDS OF MARJORIE TOWNSEND PLAINFIELD, VERMONT", prepared by The Johnson Company, Inc., Montpelier, VT, last revised 10/10/1989, filed in the Loose Map Book, Map 50 of the Town of Plainfield Land Records. R2 - A plat entitled "MAP OF LOTS SOLD BY HAROLD & MARJORIE TOWNSEND", prepared by C. U. Buxton, dated 7/5/1962, filed in the Loose Map Book, Map 62 of the Town of Plainfield Land R3 - A plat entitled "A PORTION OF THE LAND OF GODDARD COLLEGE VT. ROUTE 214 PLAINFIELD, $\overline{\text{VERMONT}}$ ", prepared by Wayne D. Lawrence, LS Barre, VT, dated 5/1983, filed in Slide 50 of the

Town of Plainfield Land Records. R4 - A plat entitled "MAP OF LOTS SOLD BY HAROLD & MARJORIE TOWNSEND", filed in the Loose Map Book, Map 61 of the Town of Plainfield Land Records.

R5 - A plat entitled "PROPERTY OF MARJORIE M. JOHNSON", prepared by Geo H. Cook, dated 10/29/1936, filed in Book 18, Page 25 of the Town of Plainfield Land Records.

R6 - A plat entitled "SUBDIVISION OF LANDS OF RICHARD H. WISWALL III VT. ROUTE #214 EAST

MONTPELIER, VERMONT", prepared by Richard W. Bell, LS Marshfield, VT, dated 12/03/2001, filed in Slide 61 of the Town of East Montpelier Land Records.

R7 - A plat entitled "A PORTION OF THE LAND OF GODDARD COLLEGE VT ROUTE 214 EAST

MONTPELIER, VERMONT PROPERTY SUBDIVISION", prepared by Wayne D. Lawrence, LS Barre, VT, dated 4/30/1983, filed in Slide 26 of the Town of East Montpelier Land Records.

R8 - A plat entitled "DETAIL OF COMPOSITE MAP CONTAINING PORTION OF PROPERTY CONVEYED BY GODDARD COLLEGE CORP. TO ALAN B. GOLDMAN ON MAY 13, 1998", filed in Slide 35 of the Town of East Montpelier Land Records.

R9 - A plan entitled "STATE OF VERMONT DEPARTMENT OF HIGHWAYS PROPOSED IMPROVEMENT SECONDARY PROJECT TOWNS OF E. MONTPELIER-MARSHFIELD-PLAINFIELD COUNTY OF WASHINGTON STATE AID ROUTE 1 NORTH MONTPELIER-PLAINFIELD ROAD", Project S No. 88(1), last revised 10/24/1954, on file at the Vermont Agency of Transportation.

R10 - A plan entitled "PROPOSED IMPROVEMENT CITY OF MONTPELIER, TOWNS OF BERLIN, BARRE EAST

MONTPELIER, PLAINFIELD & MARSHFIELD COUNTY OF WASHINGTON US ROUTE 2", project MONTPELIER-MARSHFIELD AC NH 9808 (1) S, last revised 6/5/2002, on file at the Vermont Agency of Transportation.

R11 - A plan entitled "STATE OF VERMONT STATE HIGHWAY DEPARTMENT PLAN AND PROFILE OF PROPOSED STATE HIGHWAY FEDERAL AID PROJECT TOWNS OF EAST MONTPELIER - PLAINFIELD MONTPELIER - ST. JOHNSBURY ROAD", Series F No. 97-E, dated 4/22/1932, on file at the Vermont Agency of Transportation.

R12 - A plan entitled "STATE OF VERMONT AGENCY OF TRANSPORTATION PROPOSED IMPROVEMENT TOWNS OF PLAINFIELD & E. MONTPELIER COUNTY OF WASHINGTON VT ROUTE 214 (FAS)", project PLAINFIELD - E. MONTPELIER STP 9451(1)S, dated 9/1992, on file at the Vermont Agency of R13 - A plan entitled "STATE OF VERMONT STATE HIGHWAY DEPARTMENT PLAN AND PROFILE OF

PROPOSED STATE HIGHWAY NATIONAL RECOVERY SECONDARY PROJECT TOWN OF EAST MONTPELIER MONTPELIER-HARDWICK ROAD", Series N.R.S. No. 144, dated 12/15/1933, on file at the Vermont Agency of Transportation. R14 - A plan entitled "STATE OF VERMONT AGENCY OF TRANSPORTATION PROPOSED IMPROVEMENT

BRIDGE PROJECT TOWN OF EAST MONTPELIER COUNTY OF WASHINGTON ROUTE NO: VT RT 14, MINOR ARTERIAL BRIDGE NO: 71", Project Name: East Montpelier, Project Number: BRF 037-2(8), dated 6/22/2010, on file at the Vermont Agency of Transportation.

R15 - A plan labeled "P.W.A.-VT No. 1020-c", dated 1936, on file at the Vermont Agency of

Transportation. R16 - A plan labeled "East Montpelier - Calais state 144-M", dated 1939, on file at the Vermont Agency of Transportation.

R17 - Vermont Statutes Title 19: Highways \$32-34. R18 - East Montpelier Town Records Book 1862-1884, Page 145, dated 10/20/1871, filed in the

R19 - Marshfield Town Records Book 3, Page 328, dated 10/20/1871, filed in the Town of

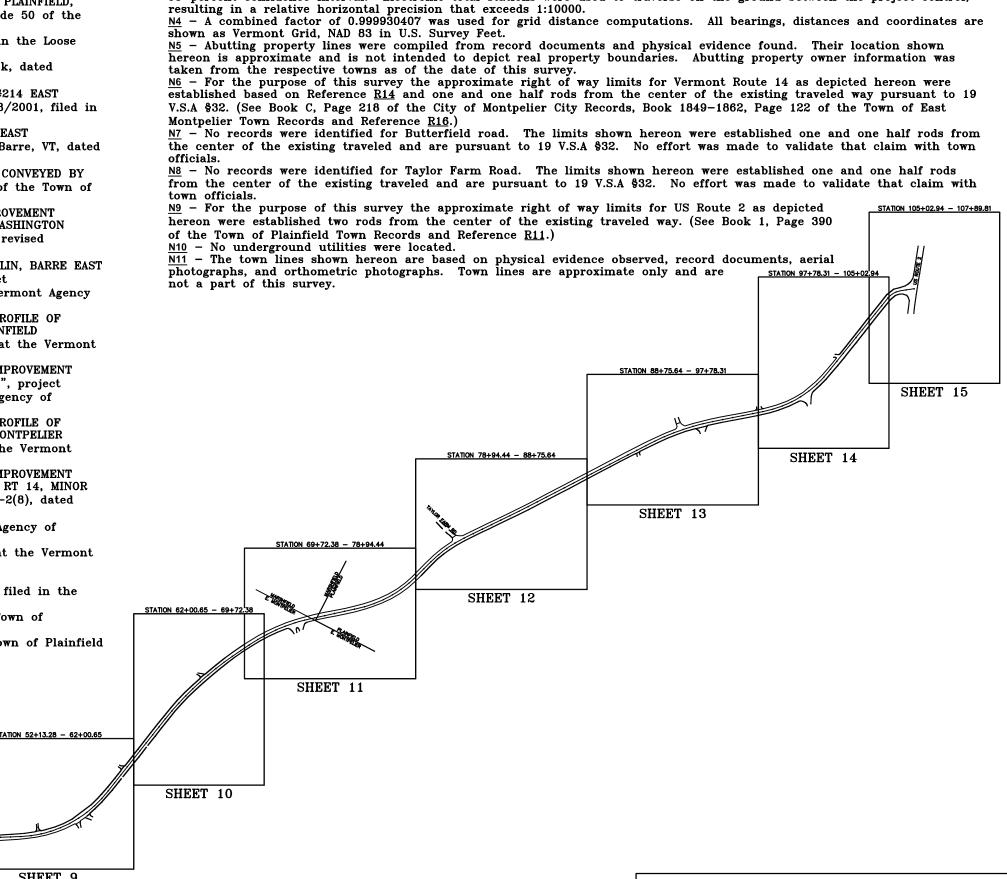
STATION 34+79.86 - 43+29.26

STATION 25+42.64 - 34+79.86

SHEET 6

R20 - Plainfield Town Records Book 8, Page 123, dated 10/20/1871, filed in the Town of Plainfield

STATION 43+29.26 - 52+13.28



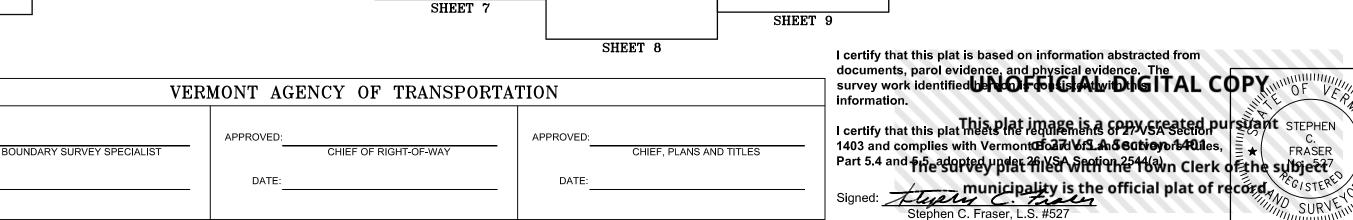
N1 - The Vermont Agency of Transportation authorized the survey of the right of ways, easements, and fee titles associated with Vermont Route 214. This survey was performed in accordance with 19 V.S.A. §33 - Survey of existing highways;

N2 - This plat depicts a continuous route survey of Route 214 from Vermont Route 14 to US Route 2.

N3 - This plat is the result of a field survey conducted from 5/2011 to 3/2012. Project control points were established using dual frequency receivers and Vermont CORS stations achieving a minimum horizontal network accuracy of 2 cm at the 95-percent confidence interval. Electronic total stations were used to traverse on the ground between the project control,

damages. A survey report has been prepared and is on file with the Agency.

Stephen C. Fraser, L.S. #527



STATUTORY RESURVEY STATE OF VERMONT **VERMONT ROUTE 214**

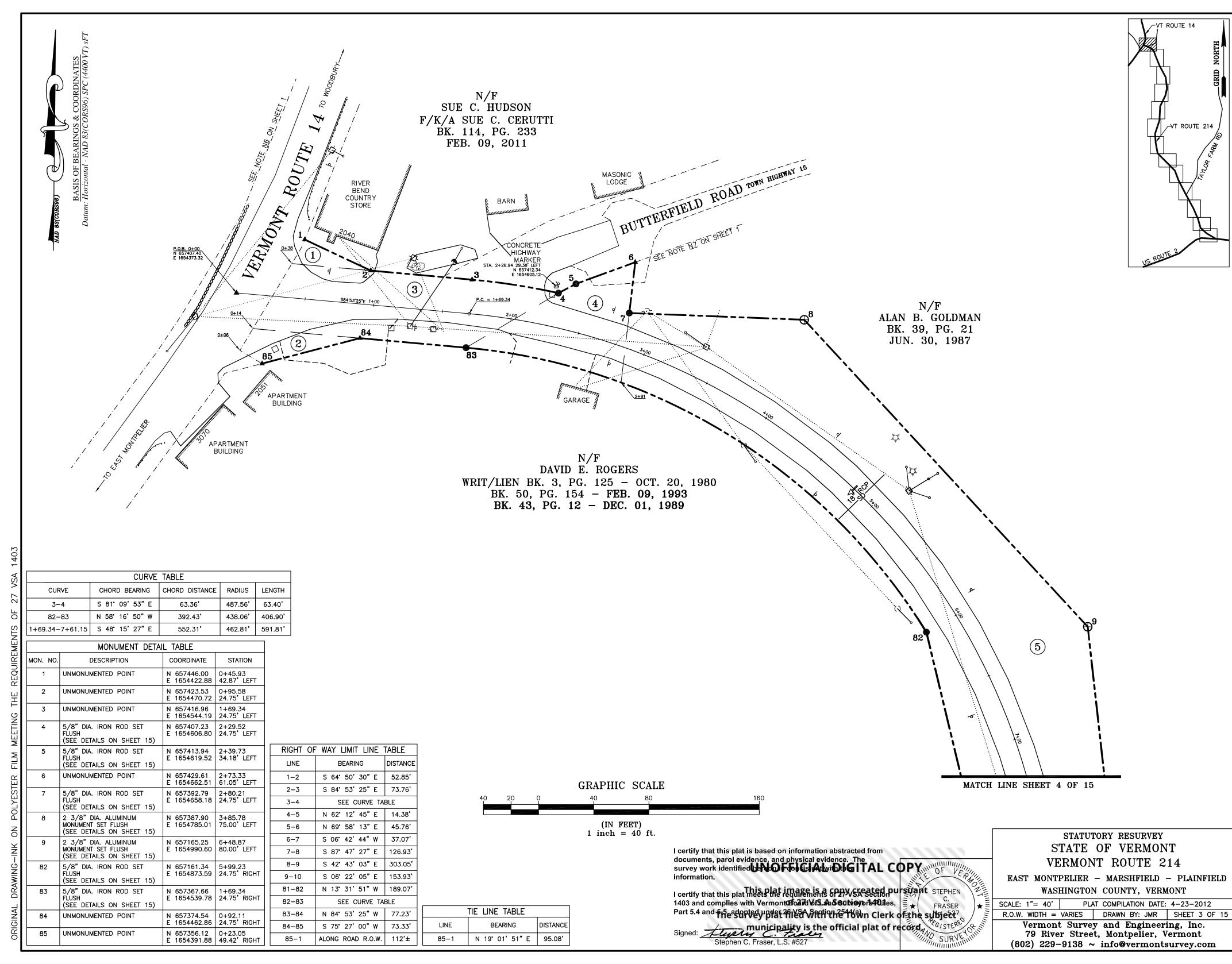
EAST MONTPELIER - MARSHFIELD - PLAINFIELD

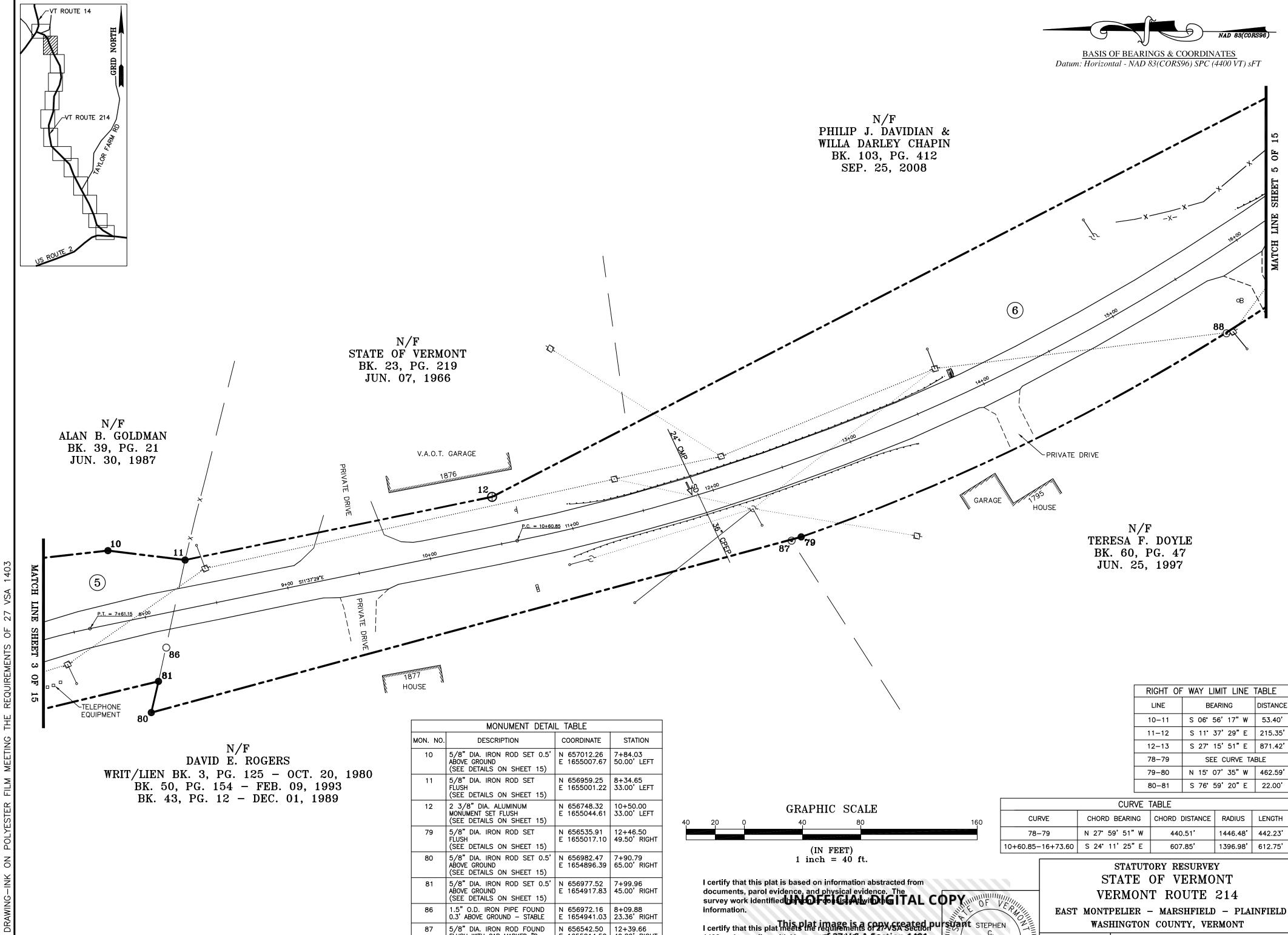
WASHINGTON COUNTY, VERMONT PLAT COMPILATION DATE: 4-23-2012 SCALE: 1"= 500'

R.O.W. WIDTH = VARIES DRAWN BY: JMR SHEET 1 OF 15 Vermont Survey and Engineering, Inc. 79 River Street, Montpelier, Vermont (802) $229-9138 \sim info@vermontsurvey.com$

STATION 0+00.00 - 7+2

SHEET 3





0.3' ABOVE GROUND - STABLE

5/8" DIA. IRON ROD FOUND

5/8" DIA. IRON ROD FOUND

FLUSH WITH BRASS CAP MARKED "VAOT TDCR2 LS 648 GEODETIC SURVEY" — STABLE

FLUSH WITH CAP MARKED "R. TABER VT 648" — STABLE

E 1654941.03 | 23.36' RIGHT

1655014.50 | 49.80' RIGHT

N 656243.70 15+59.99 E 1655157.00 49.98' RIGHT

1403 and complies with Vermont Of 027d Vol 2.4nd Scution of 4Rules,

Part 5.4 and fine adopted up fat 26188 With the 54 bon Clerk of the subject?

Signed: Municipality is the official plat of record STERE SURVEY Stephen C. Fraser, L.S. #527

N 656542.50 | 12+39.66

EAST MONTPELIER - MARSHFIELD - PLAINFIELD WASHINGTON COUNTY, VERMONT

PLAT COMPILATION DATE: 4-23-2012 SCALE: 1"= 40' R.O.W. WIDTH = VARIES | DRAWN BY: JMR | SHEET 4 OF 15

Vermont Survey and Engineering, Inc. 79 River Street, Montpelier, Vermont (802) 229-9138 ~ info@vermontsurvey.com

FILM

-VT ROUTE 14

VT ROUTE 214



N/F DAVID A. PICKEL & FRANCES M. PICKEL BK. 29, PG. 458 AUG. 21, 1981

N/F DAVID A. PICKEL, JR.

6

& JENETTE I. PICKEL BK. 62, PG. 549 SEP. 03, 1998

N/F PHILIP J. DAVIDIAN & WILLA DARLEY CHAPIN BK. 103, PG. 412 SEP. 25, 2008

N/F TERESA F. DOYLE BK. 60, PG. 47

JUN. 25, 1997

N/F DAVID E. ROGERS BK. 29, PG. 970 - MAY 19, 1978

BK. 39, PG. 260 - MAY 06, 1988

	N/F
	MARGARÉT LOFTUS
Sc.	JEFFREY L. RAYMOND
	BK. 111, PG. 279
	JUL. 01, 2010

	MONUMENT DETAI	L TABLE		
MON. NO.	DESCRIPTION	COORDINATE	STATION	
13	5/8" DIA. IRON ROD SET FLUSH (SEE DETAILS ON SHEET 15)	N 655973.71 E 1655443.80	19+42.12 24.75' LEFT	
14	5/8" DIA. IRON ROD SET FLUSH (SEE DETAILS ON SHEET 15)	N 655691.06 E 1655532.84	22+28.99 24.75' LEFT	
15	5/8" DIA. IRON ROD SET 0.5' ABOVE GROUND (SEE DETAILS ON SHEET 15)		24+39.18 24.75' LEFT	
16	5/8" DIA. IRON ROD SET 0.5' ABOVE GROUND (SEE DETAILS ON SHEET 15)	N 655481.56 E 1655552.77	24+39.18 35.00' LEFT	
75	5/8" DIA. IRON ROD SET FLUSH (SEE DETAILS ON SHEET 15)	N 655576.97 E 1655463.78	23+39.77 49.50' RIGHT	
76	5/8" DIA. IRON ROD SET FLUSH (SEE DETAILS ON SHEET 15)	N 655687.63 E 1655458.67	22+28.99 49.50' RIGHT	
77	2 3/8" DIA. ALUMINUM MONUMENT SET FLUSH (SEE DETAILS ON SHEET 15)	N 655966.11 E 1655358.97	18+99.31 49.50' RIGHT	
78	5/8" DIA. IRON ROD SET 0.5' ABOVE GROUND (SEE DETAILS ON SHEET 15)	N 656146.95 E 1655223.90	16+73.60 49.50' RIGHT	
89	5/8" DIA. IRON ROD FOUND 0.5' ABOVE GROUND WITH CAP MARKED "W LAWRENCE BARRE VT" — STABLE	N 655745.94 E 1655528.51	21+76.31 25.58' LEFT	

GRAPHIC SCALE (IN FEET) 1 inch = 40 ft.

P.T. = 22 + 28.99

-PRIVATE DRIVE

I certify that this plat is based on information abstracted from documents, parol evidence, and physical evidence. The survey work identified better for fish Atwith the ITAL COPY

I certify that this plat meets the requirements of 27 VSA Section

1403 and complies with Vermont of 27 VSA Section

C.

FRASER Part 5.4 and The adopted up fat 26186 With the 54 by Clerk of the subject?

Signed: Municipality is the official plat of record Stephen C. Fraser, L.S. #527

CURVE TABLE									
CURVE	CHORD BEARING	CHORD DISTANCE	RADIUS	LENGTH					
13–14	S 17° 29' 04" E	296.35'	578.46	299.69'					
76–77	N 19° 41' 58" W	295.79'	504.21	300.20'					
18+99.31-22+28.99	S 19° 41' 58" E	324.83'	553.71	329.67					

15-16

16-17

74-75

75-76 76-77

RIGHT OF WAY LIMIT LINE TABLE **BEARING**

14-15 S 02° 38′ 33″ E 210.19′

N 87° 21' 27" E

S 02° 38′ 33″ E

SEE CURVE TABLE

N 04° 42' 06" W 395.19'

N 02° 38' 33" W | 110.78'

SEE CURVE TABLE N 36° 45' 22" W 225.71'

DISTANCE

200.48

STATUTORY RESURVEY STATE OF VERMONT VERMONT ROUTE 214

EAST MONTPELIER - MARSHFIELD - PLAINFIELD

WASHINGTON COUNTY, VERMONT SCALE: 1"= 40' PLAT COMPILATION DATE: 4-23-2012

R.O.W. WIDTH = VARIES DRAWN BY: JMR SHEET 5 OF 15 Vermont Survey and Engineering, Inc. 79 River Street, Montpelier, Vermont (802) 229-9138 ~ info@vermontsurvey.com

