1/23/2024

District 6

CERTIFICATE OF HIGHWAY MILEAGE YEAR ENDING FEBRUARY 10, 2024

VTrans Mapping Section

Certcode 1205-0

Fill out form, make and file a copy with the Town Clerk, and submit the Mileage Certificate on or before February 20, 2024 to: Vermont Agency of Transportation, Division of Policy, Planning and Intermodal Development, Mapping Section via email to: aot.mileagecertificates@vermont.gov or if necessary via mail to: VTrans PPAID -Mapping Section, 219 North Main Street, Barre VT 05641.

We, the members of the legislative body of CALAIS

in WASHINGTON

County

on an oath state that the mileage of highways, according to Vermont Statutes Annotated, Title 19, Section 305, added 1985, is as follows:

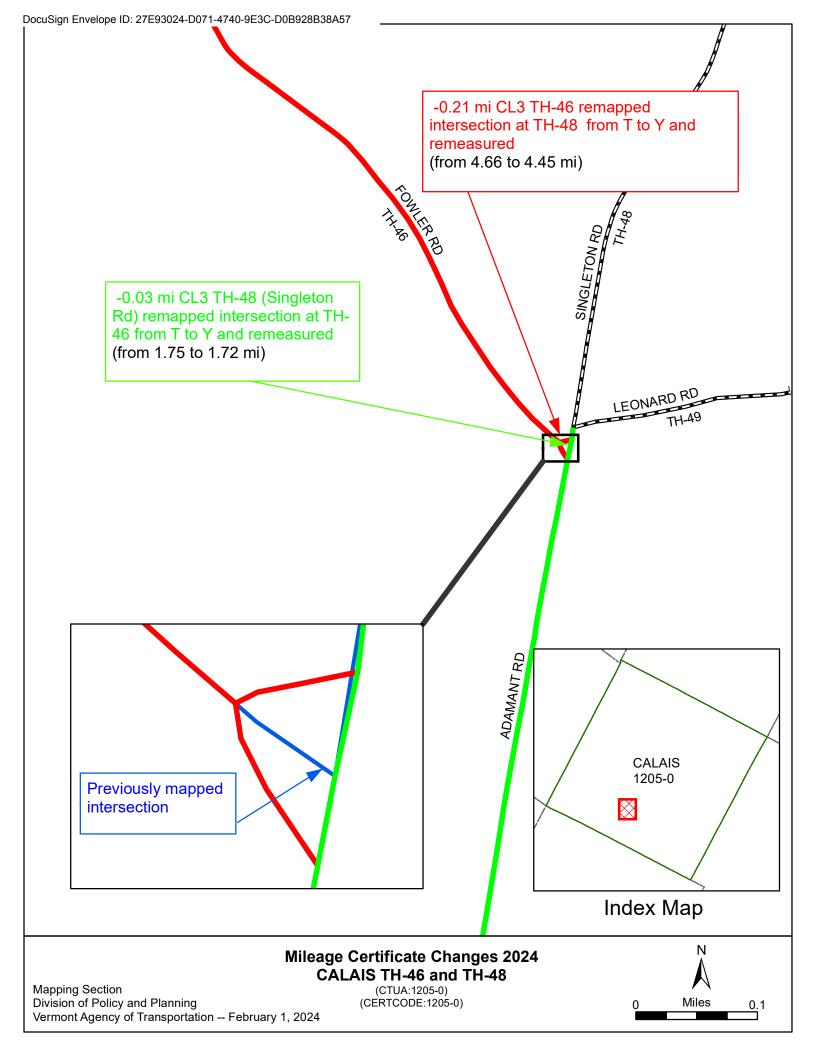
Town Highways	Previous Mileage	Added Mileage	Subtracted Mileage	Total	Scenic Highways
***************************************	0.000	amment in the	#17444411139111141141F) #1419	*****************	manina a
Class 1	18.450			0 18.45	
Class 2				54.33	
Class 3	54.62		-0.29	6,902	
State Highway	6.902	···			
Total	79.972			79.682	
* Class I Lane	0.000			0	T ₁
* Class 4	11.46	+0.08		11,54	
* Legal Trait	0.66			0.66	
		1 T 11 1 10			
T II - INFORMATIO NEW HIGHWAYS: F	Please attach Select	IPTION OF CH	ANGES SHOWN e of Completion and	ABOVE.	
T II - INFORMATIO NEW HIGHWAYS: F	ON AND DESCRI Please attach Select lease attach SIGNE	IPTION OF CH men's "Certificat ED copy of procee	ANGES SHOWN e of Completion and dings (minutes of m	ABOVE. I Opening".	
T II - INFORMATIO NEW HIGHWAYS: F DISCONTINUED: PI RECLASSIFIED/REM	ON AND DESCRIPTION AND DESCRIPTION OF THE SECOND OF THE SE	IPTION OF CH men's "Certificat ED copy of procee se attach SIGNE	ANGES SHOWN e of Completion and dings (minutes of m	ABOVE. I Opening".	eeting).
T II - INFORMATIONEW HIGHWAYS: F DISCONTINUED: PI RECLASSIFIED/REM mapped and remeasured .08 ml CL4 TH-49 (Leonar	ON AND DESCRIPTION AND DESCRIPTION AND DESCRIPTION OF THE ASURED: Please attach SIGNED at TH-50; -0.00 at TH-5	IPTION OF CH men's "Certificat ED copy of procee se attach SIGNE to Y:	ANGES SHOWN e of Completion and dings (minutes of m copy of proceeding corge Rd) at TH-50; -0	ABOVE. I Opening". neeting). gs (minutes of m	1000
T II - INFORMATIONEW HIGHWAYS: F DISCONTINUED: PI RECLASSIFIED/REM mapped and remeasured .08 ml CL4 TH-49 (Leonaril-49; -0.21 mi CL3 TH-46;	DN AND DESCRAPIERSE attach Select lease attach SIGNE MEASURED: Please intersections from 1 d Rd) at TH-50; -0.03 at TH-48; -0.03 mi CL	IPTION OF CH men's "Certificat ED copy of procee se attach SIGNE. T to Y: 4 ml CL3 TH-49 (Ge 3 TH-48 (Singleton	ANGES SHOWN e of Completion and dings (minutes of many Copy of proceeding orge Rd) at TH-50; -0 Rd) at TH-46	ABOVE. I Opening". seeting). gs (minutes of m	orge Rd) at
T II - INFORMATIONEW HIGHWAYS: F DISCONTINUED: PI RECLASSIFIED/REM mapped and remeasured .08 ml CL4 TH-49 (Leonar .49; -0.21 ml CL3 TH-46; SCENIC HIGHWAYS	DN AND DESCRA Please attach Select lease attach SIGNE MEASURED: Please intersections from 1 d Rd) at TH-50; -0.00 at TH-48; -0.03 mi CL	IPTION OF CH men's "Certificat ED copy of procee se attach SIGNE to Y: 4 ml CL3 TH-49 (Ge 3 TH-48 (Singleton copy of order design	ANGES SHOWN e of Completion and dings (minutes of many copy of proceeding corge Rd) at TH-50; -0 Rd) at TH-46 grating/discontinuit	ABOVE. I Opening". seeting). gs (minutes of m. on CL3 TH-50 (Georg Scenic Highw	orge Rd) at
T II - INFORMATION NEW HIGHWAYS: FOR THE PROPERTY OF THE PROPE	DN AND DESCRAPIERSE attach Select dease attach SIGNE dease attach SIGNE dease attach SIGNE dease attach from 1 dease attach at TH-50; -0.0 at TH-48; -0.03 mi CL dease attach a co	IPTION OF CH men's "Certificat ED copy of procee se attach SIGNE. T to Y: 4 ml CL3 TH-49 (Ge 3 TH-48 (Singleton copy of order designation	ANGES SHOWN e of Completion and dings (minutes of many copy of proceeding corge Rd) at TH-50; -0 Rd) at TH-46 grating/discontinuit	ABOVE. I Opening". seeting). gs (minutes of m. on CL3 TH-50 (Georg Scenic Highw	orge Rd) at

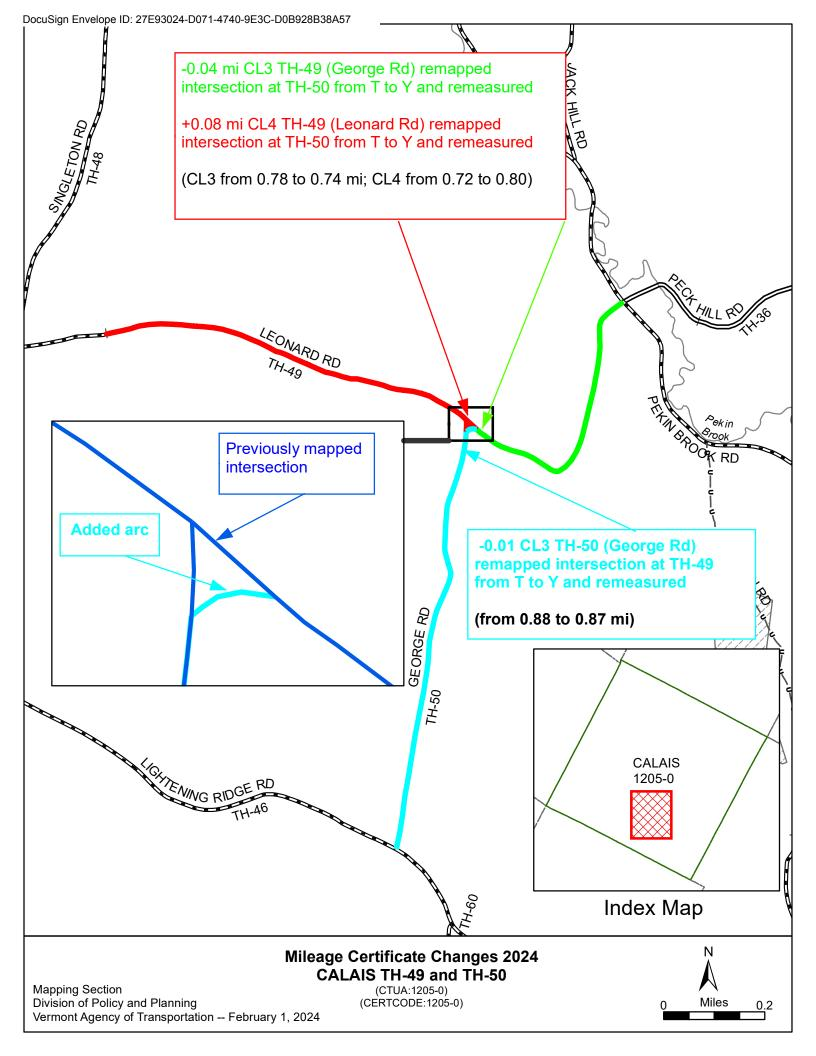
AGENCY OF TRANSPORTATION APPROVAL: Signed copy will be returned to T/C/V Clerk.

APPROVED:

Johnathan Croft Representation

2/1/2024 DATE:





Town Administrator
Teegan Dykeman-Brown; DeAndrea, Pam
Assistant Town Clerk
Re: TH-46, TH-48, TH-49 and TH-50 map to

Thursday, December 21, 2023 3:22:12 PM image002.png image005.png

You don't often get email from townadmin@calaisvermont.gov. Learn why this is impr

EXTERNAL SENDER: Do not open attachments or click on links unless you recognize and trust the sender.

Thank you.

I will alert the Selectboard so they have this background for next year.

Kari Bradley (he/him) Town Administrator Town of Calais 3120 Pekin Brook Road East Calais, Vermont 05650 (802) 456-8720

www.calaisvermont.gov

From: Teegan Dykeman-Brown <TownClerk@calaisvermont.gov>

Sent: Thursday, December 21, 2023 2:23 PM

To: DeAndrea, Pam <Pam.DeAndrea@vermont.gov>

 $\textbf{Cc:} \ Assistant \ Town \ Clerk < assistant townclerk @ calaisvermont.gov >; \ Town \ Administrator < TownAdmin @ calaisvermont.gov >; \ Town \ Administrator < TownAdmin @ calaisvermont.gov >; \ Town \ Administrator < TownAdmin @ calaisvermont.gov >; \ Town \ Administrator < TownAdmin @ calaisvermont.gov >; \ Town \ Administrator < TownAdmin @ calaisvermont.gov >; \ Town \ Administrator < TownAdmin @ calaisvermont.gov >; \ Town \ Administrator < TownAdmin @ calaisvermont.gov >; \ Town \ Administrator < TownAdmin @ calaisvermont.gov >; \ Town \ Administrator < TownAdmin @ calaisvermont.gov >; \ Town \ Administrator < TownAdmin @ calaisvermont.gov >; \ Town \ Administrator < TownAdmin @ calaisvermont.gov >; \ Town \ Administrator < TownAdmin @ calaisvermont.gov >; \ Town \ Administrator < TownAdmin @ calaisvermont.gov >; \ Town \ Administrator < TownAdmin @ calaisvermont.gov >; \ Town \ Administrator < TownAdmin @ calaisvermont.gov >; \ Town \ Administrator < TownAdmin @ calaisvermont.gov >; \ Town \ Administrator < TownAdmin @ calaisvermont.gov >; \ Town \ Administrator < TownAdmin @ calaisvermont.gov >; \ Town \ Administrator < TownAdmin @ calaisvermont.gov >; \ Town \ Administrator < TownAdmin @ calaisvermont.gov >; \ Town \ Administrator < TownAdmin @ calaisvermont.gov >; \ Town \ Administrator < TownAdmin @ calaisvermont.gov >; \ Town \ Administrator < TownAdmin @ calaisvermont.gov >; \ Town \ Administrator < TownAdmin @ calaisvermont.gov >; \ Town \ Administrator < TownAdmin @ calaisvermont.gov >; \ Town \ Administrator < TownAdmin @ calaisvermont.gov >; \ Town \ Administrator < TownAdmin @ calaisvermont.gov >; \ Town \ Administrator < TownAdmin @ calaisvermont.gov >; \ Town \ Administrator < TownAdmin @ calaisvermont.gov >; \ Town \ Administrator < TownAdmin @ calaisvermont.gov >; \ Town \ Administrator < TownAdmin @ calaisvermont.gov >; \ Town \ Administrator < TownAdmin @ calaisvermont.gov >; \ Town \ Administrator < TownAdmin @ calaisvermont.gov >; \ Town \ Administrator < TownAdmin @ calaisvermont.$

Subject: RE: TH-46, TH-48, TH-49 and TH-50 map updates

Thank you, Pam. I'm adding Kari to this thread so that he's in the loop on the changes.

Teegan Dykeman-Brown

(she/her)

Calais Town Clerk 3120 Pekin Brook Road Fast Calais, VT 05650

(802) 456-8720

Hours of Operation:

Monday-Thursday, 9:00am to 4:00pm; closed Fridays All vault time and research by appointment only.

From: DeAndrea, Pam <Pam.DeAndrea@vermont.gov> Sent: Thursday, December 21, 2023 2:16 PM

To: Teegan Dykeman-Brown <TownClerk@calaisvermont.gov>

Cc: Assistant Town Clerk <assistanttownclerk@calaisvermont.gov>

Subject: RE: TH-46, TH-48, TH-49 and TH-50 map updates

Hi again Teegan.

I wanted to follow up again with you on mapping and mileage updates for Leanard Rd (TH-49) and George Rd (TH-50 and TH-49) as well as let you know about some other needed changes I noticed while looking at our road data in that area of Town. I updated the line work of TH-49 and TH-50 and realized that both roads needed to be remeasured in addition to the change in the intersection since the recorded mileages did not match what the measured data or the attached road inventories from 1987 showed. The changes for these roads should be as follows:

Class 3 TH-49: -0.04 miles - from 0.78 miles to 0.74 miles Class 4 TH-49: +0.08 miles - from 0.72 miles to 0.80 miles Class 3 TH-50: -0.01 miles - from 0.88 miles to 0.87 miles

I also noticed that there was another intersection that needed updating and the roads remeasured: TH-46 (Bliss Rd, Fowler Rd, Adamant Rd, and Lightening Ridge Rd until CES) and TH-48 (Singleton Rd). The

image below shows the update needed for the intersection. We had it mapped as a T (see red line), but it should be a Y as shown in the black lines below. This change and the remeasures of TH-46 and TH-48 will result in the following mileage changes:

Class 3 TH-46: -0.21 miles - from 4.66 miles to 4.45 miles Class 3 TH-48: -0.03 miles – from 1.75 miles to 1.72 miles

These mileages are much more aligned with those in the attached inventories.



We can pre-load all these changes on the 2024 Mileage Certificate and update the mileage map next summer. If you, Barbara or Kari could give the Selectboard the heads up on this so they are prepared to approve the changes on the certificate next year.

Thank you and feel free to contact me with any questions.

Happy Holidays!

Pam

Pamela DeAndrea (she/her) | AOT GIS Professional III Policy, Planning & Research Bureau - Mapping Section Policy, Planning & Intermodal Development Division Vermont Agency of Transportation 219 N. Main Street | Barre, VT 05641 802-793-7555 phone | pam.deandrea@vermont.gov



Help raise money for Vermonters impacted by flood damage and show your Vermont pride with Vermont Strong and Tough Too license plates and socks. Click here to nase your Vermont Strong gear or visit DMV. Vermont.gov/Vermon

Impacted Vermonters can find resources and referrals by visiting Vermont.Gov/Flood.

From: DeAndrea, Pam

Sent: Friday, September 1, 2023 4:04 PM

To: Teegan Dykeman-Brown < TownClerk@calaisvermont.gov


Subject: TH-49 and TH-50 map updates

Hi Teegan,

I wanted to follow up with you on Leonard and George Rd. in Calais. Since we discovered a while ago that we did not have the intersection of George and Leonard Rds mapped correctly, we want to correct that in the 2024 Mileage Certificate and mapping cycle. This remeasure and remapping will result in a slight mileage change for both Class 3 and Class 4 of TH-49. There will be no mileage change for TH-50 as the sections subtracted and added to it results in a no net change. See the image below for how we will update the map. The associated mileage changes for TH-49 will be as follows:

Class 3 TH-49: -0.04 miles - from 0.78 miles to 0.74 miles Class 4 TH-49: +0.06 miles - from 0.72 miles to 0.78 miles

If the Selectboard agrees with these changes, I can preload the 2024 Mileage Certificate so that when you receive it around the New Year, it will be on there for the Selectboard's signature.



Thank you and let me know if you have any questions.

Happy Labor Day!

Pam

Pamela DeAndrea (she/her) | AOT GIS Professional III Policy, Planning & Research Bureau – Mapping Section Policy, Planning & Intermodal Development Division Vermont Agency of Transportation 219 North Main Street | Barre, VT 05641 802-793-7555 phone | pam.deandrea@vermont.gov

.VERMONT

From: Teegan Dykeman-Brown < TownClerk@calaisvermont.gov>

Sent: Wednesday, June 21, 2023 9:18 AM

AGENCY OF TRANSPORTATION

To: DeAndrea, Pam < Pam. DeAndrea@vermont.gov> Subject: RE: E-911 address for Larry Orr property

EXTERNAL SENDER: Do not open attachments or click on links unless you recognize and trust the sender.

Sorry for the delay on this. The road is still a Town road, and the centerline has not changed. We're hoping to be smoothing things out over there in the next few weeks.

Teegan Dykeman-Brown (she/her) Calais Town Clerk 3120 Pekin Brook Road Fast Calais VT 05650 (802) 456-8720

Monday-Thursday, 9:00am to 4:00pm; closed Fridays All vault time and research by appointment only.

From: DeAndrea, Pam < Pam. DeAndrea@vermont.gov> Sent: Wednesday, June 14, 2023 9:44 AM To: Teegan Dykeman-Brown < TownClerk@calaisvermont.gov> Cc: Selectboard Admin <sbadmin@calaisvermont.gov> Subject: FW: E-911 address for Larry Orr property

Good morning Teegan,

I work for the Vermont Agency of Transportation Mapping Section and one of the town roads has come across my desk for update from E911 who has been working with the town on a new address on Leonard Road (see email chain below of Tyler Hermanson of E911 and Mark Whitman).

We had the intersection of Leonard Rd and George Rd mapped incorrectly so I am working on correcting that. Since I live nearby, I did a site visit there yesterday and noticed that there has been work done on the road to access the new house site. I took the attached photos of Leonard Rd up to the intersection of the driveway. We just want to confirm that the centerline has not changed due to the maintenance and if it has if we could obtain the survey plans of the road up to the driveway if the landowner provided that to the Town or the DRB. Also, we need to confirm that the Selectboard did not give up ownership through dedication and acceptance the portion of Leonard Rd between George Rd and the driveway to the landowner, as we would need the deed for our documentation for changing the Town Class 4 mileage and the map in 2024. If it is still owned by the Town then we don't need anything, just to confirm that the road centerline has not changed.

Thank you and feel free to contact me at the phone number below if you have any questions.

Best,

Pamela DeAndrea (she/her) | AOT GIS Professional III Policy, Planning & Research Bureau - Mapping Section Policy, Planning & Intermodal Development Division Vermont Agency of Transportation 219 North Main Street | Barre, VT 05641 802-793-7555 phone | pam.deandrea@vermont.gov



From: Hermanson, Tyler <Tyler.Hermanson@vermont.gov>

Sent: Wednesday, June 7, 2023 10:11 PM

To: Croft, Johnathan <<u>Johnathan.Croft@vermont.gov</u>>; Alley, Kerry <<u>Kerry.Alley@vermont.gov</u>>; DeAndrea, Pam <<u>Pam.DeAndrea@vermont.gov</u>>

Subject: FW: E-911 address for Larry Orr property

Working with Calais in trying to generate a new house number, now 877 Leonard Rd Calais. Anyhow, he depicted and I can see on the Lidar, that his depiction matches. Likely will need to document on your end, but appears George Rd is a curved road and Leonard Rd 'Y's into George Rd.

I drew as such.



Tydor Hormanson GIS Specialist III State of Vermont Enhanced 911 Board 6 Baldwin St, Fl 2, Montpelier VT E: <u>tyder, hermanson@vermont.gov</u> 802-279-4668 Availability: Email ONLY; Mondays & Wednesdays Phone and Email; Mondays - Friday i; Zam-530pm

https://e911.vermont.gov/

From: Mark Whitman markwhitman749@gmail.com
Sent: Wednesday, June 7, 2023 6:34 PM
To: Hermanson, Tyler Tyler.Hermanson@vermont.gov
Subject: Re: E-911 address for Larry Orr property

EXTERNAL SENDER: Do not open attachments or click on links unless you recognize and trust the sender.

Another issue (at least on the map I'm looking at) is that George Road is depicted as meeting Leonard Road at a very acute angle. In reality, George Road follows a curve (just visible through the trees) and Leonard Road extends Eastward to meet it at a tangent. So Leonard is longer, by around 100′, than shown on the map. Mark

On Tue, Jun 6, 2023 at 9:12 PM Mark Whitman < markwhitman749@gmail.com> wrote:

Tyler, I'm wondering if you detect the same error in my overall length of Leonard Road. I may have to get our measuring wheel recalibrated. Mark

On Fri, Jun 2, 2023 at 9:25 AM Hermanson, Tyler <Tyler.Hermanson@vermont.gov> wrote:

Hi Mark

There seems to be a slight overlapping from the measurements. From what I see, the far right one appears to be the proper entrance? If so it should come out to 877. So 50 ft error over basically a mile isn't that bad from your math of 887. I would likely assign 877 here if the town decided to keep it all as Leonard Rd.

Tyder Hermanson: GIS Specialist III
State of Vermont Enhanced 911 Board
6 Baldwin St, Fl 2, Montpeller VT
E: tyder.hermanson@vermont.gov. 802-279-4668
Availability i:
Email ONLY: Mondays & Wednesdays
Phone and Email: Mondays - Friday: '7am-530pm

https://e911.vermont.gov/

From: Mark Whitman < markwhitman 749@gmail.com>
Sent: Friday, June 2, 2023 7:53 AM
To: Hermanson, Tyler < Tyler. Hermanson@vermont.gov>
Subject: Re: E-911 address for Larry Orr property

EXTERNAL SENDER: Do not open attachments or click on links unless you recognize and trust the sender.

Tyler, did this message get to you? Thanks, Mark

On Mon, May 29, 2023 at 9:08 PM Mark Whitman <markwhitman749@gmail.com> wrote:

Hello Tyler, I've got a new address for you here in Calais. The driveway is on the North side of Leonard Road, 4,688' down from the center of Singleton Road. If I understand things right, that would be an address of 887 Leonard Road. I also measured from this driveway out to the center of George Road; 435'. Let me know what you think. Thanks, Mark

ROAD INVENTORY FORM

VERMONT AGENCY OF TRANSPORTATION PLANNING DIVISION

	WIDTH TAPE	SIDEWALK TYPE	AIS HIDIW	DITCHES	NO I		REMARKS
SURFACE TYPE & WIDTH	SHOULDER TYPE & WIDTH	SIDEWALK TYPE	МІВТН		Z 00 1		REMARKS
SURFACE TYPE & WIDTH	\top		\neg	DITCHES	NOI-	LASS	REMARKS Lightning Bulg Bd.
	\top		\neg	DITCHES	NOILION	LASS	A second
L	T. RT.	LT. R	RT.	ā	~ I	ROAD	Pond Rd. Fowler Rd, Biss
		\dashv		+	5	28	
		-	+	+	+		0 69 H
			\perp		+		0 58 H
		1	1		+		049 T-5/
		+		1	+		T-61 045
)		+			+		H 040 FH # 1
		-			1		SD 038
					$\frac{1}{2}$		037 Ata
F-24			+	+	+		033
				-	1		CALAIS Elementary 030
			\perp		1		5 Cho//
	+	_	+	\perp	-		015 4
			+	1			009 40°
			\perp		_		30° 003
			1				001 H
T-24			+	+	+		
							V+14 V+14

ROAD INVENTORY FORM

PARTY CHIEF	143	140	J		TOWN CALDIS
RECORDER DAD	1	PAREL	HY	0	COUNTY WASh HWY. DIST. NO.
TOWN OFFICIAL AVE	hors:		SH	201	ROAD SYSTEM & NO. T-46
TITLE OFFICE	AMBL	2			SHEET NO. 2 OF 5 DATE 7/5/89
SURFACE TYPE & WIDTH	SHOULDER TYPE R R WIDTH SIDEWALK TYPE	WIDTH DITCHES	CONDITION	D CLASS	REMARKS Adamant Rd.
	.T. RT. LT.		CON	ROAD	
					19140°
					4 183
					40° 179 H
					17.5 H
			-		4 / 7/
)					
					H 160
			-		4 / 57
					<i>I I I I I I I I I I</i>
					151 - 50
			-		
			+		4 / 49
					T-60 / 32 40° .83
			1		124 / 1000'
			-		123 VH
			-	-	
			-		FH#1 /0/
					088 40°
					076 4

ROAD INVENTORY FORM

PARTY CHIEF	Avethor	PARRES.	3-NCO	TOWN
SURFACE TYPE & WIDTH	SHOULDER TYPE & WIDTH	SIDEWALK TYPE & WIDTH CHES	CONDITION ROAD CLASS	REMARKS
		LT. RT.	000	
			-	
				3 12
				SD 300
				289 H
				273 /
				27/ //
				H 255
				7-57 253 90°
				H 237 H
				H 226 2H'S
			1	225 14
	-			222 H
				H 216 H
				208 14
			+	201 30°

ROAD INVENTORY FORM

VERMONT AGENCY OF TRANSPORTATION
PLANNING DIVISION

PARTY CHIEF	65	Byer	20		COUNTY LASH HWY. DIST. NO.
TOWN OFFICIAL		John		7/12	ROAD SYSTEM & NO. 7-46 SHEET NO. 4 OF 5 DATE 7/5/89
SURFACE TYPE & WIDTH	SHOULDER TYPE & WIDTH	SIDEWALK TYPE & WIDTH	DITCHES	CONDITION	REMARKS FOWLEY RO,
	LT. RT.	LT. RT.	Ω	ŭ la	40° 408
					T-47 403
					397 H
					3 93 APP
					T-45
					90° 390
		,			377 H
					4 375
					366 H HAR 360 30°
				1	333 4
					H 324
					T 110
					7-48 90° 5 17

ROAD INVENTORY FORM

VERMONT AGENCY OF TRANSPORTATION PLANNING DIVISION

		r	1	MAF	PINC	AN	D ROAD IN	VENTORY SECTION	N .				
PARTY CHIEF	Ay &	K	14	6	7			TOWN Chil	415				_
RECORDER	AU IDS	B	A12	RA	91	ĊO		COUNTY W	95h		_ HWY. DIS	т. no. <u>6</u>	_
TOWN OFFICIAL	Arzito	OV	4	121	nc	SHE	2019	ROAD SYSTEM	& NO				_
- rigarisativa	7/20	Im.	91					SHEET NO. 5	_ OF _	5 _D	ATE 7	15/89	
											ì		7
	SHOULDER TYPE &	F K	& WIDTH		z	SS	REMARK	Bliss Pc	ond	K	<u> </u>		
SURFACE TYPE &	OUL	WIDT	% NIDT	ES	CONDITION	CLASS	l						
WIDTH	Ţ.	SIS	>	DITCHES	OND	ROAD			,				
	LT. F	T. LT.	RT.	ā	ŭ	, a							
									- 4	70			.21
								C/2#/			C/2	#/	
								A	4	67			
								60°	4	65			
									4	58	SH		
									4	49 .		P-4	.46
	$\dashv \dashv$												
		+						4	4	47			
		\vdash											1
	-++		_					< h	4	117			1
		+	-					3 6					1
		+	+-	-					4	47			1
		+	\vdash		-			0 6					1
		+	\vdash	-	-	-		H	4	20			1
	-+-+	+	-	-	-	-			7	27			+
	-+-+	+	\vdash	-	-			24/5	4	38			-
		+-	-	-	-			2H)	7	00			1
	-+-+		-	-	-	-		11	4	34			+
		-	-	-	-	-		4	7	07			-
	-++		-	-	-	-				33			-
	++		-	-	-			7	7	05			-
		-	-	-	-	-		//1) /	00	111.8		-
			-	-	-	-		H	4	22	400		-
			-	-	-	-				1 -0		155	-
	-		-	-	-	-		7	4	15		100	-
			-	_	-	_			3/	/ 1	Fel.		-
						1		H	4	//			

ROAD INVENTORY FORM

PARTY CHIEF	JAY	Hilton	<u> </u>		TOWN
RECORDER DA	VE 154	ARRANC	0		COUNTY ()ASH HWY. DIST. NO.
TOWN OFFICIAL	12Thur				ROAD SYSTEM & NO. 7.48 SHEET NO. OF DATE 7/5/89
TITLE		Sekala	MAN		SHEET NO OF DATE
SURFACE TYPE & WIDTH	SHOULDER TYPE & WIDTH	SIDEWALK TYPE X & R Y WIDTH	DITCHES	AD CLASS	REMARKS SINGLETON BU
	LT. RT.	LT. RT.	200	RO	
					099 FH#2
				_	
			-	-	30 082
					30° 0 73
					072 H
					064 300
	+-+-		-	-	H 058 H
					30° 034 14
			+		H 030
					028 H 650'
					0/3 #
			-		903 4
				-	13 multiplet 1002 Pekul Box
					The state of the s
6-26			-	-	000
E-20	+			-	
					C/2#3

ROAD INVENTORY FORM

PARTY CHIEF	JAV	KiHo				TOWN	CALAI	HWY. DIST. NO. 6	_
RECORDER	DAUK	BARRE	ANLD			COUNTY	NASH	HWY. DIST. NO. 6	
TOWN OFFICIAL	And	hur ,	Arm	5702	ONG	ROAD SYSTE	M & NO	T-48	
TITLE	Selector	1AN				SHEET NO.	2 of _	7-48 2 DATE 7/5/89	_
SURFACE TYPE & WIDTH	SHOULDER TYPE R WIDTH	SIDEWALK TYPE R R R R R R R R R R R R R R R R R R R	DITCHES	ROAD CLASS	REMARK	s			
				\perp					
			_	\perp			-		-
			_	+			,		-
	+		+	+					-
									1
/									1
				+					-
	-		_	+					\dashv
			_	+					-
				\perp					-
	-		-	+-					-
									-
						W.			
						FU			
	-					76		70	
				+-				72	,03
			+					T= 46	-
				\top	T-49		-/	69	1.69
						30°	/	53	

ROAD INVENTORY FORM

PARTY CHIEF		<i>y</i>	Ki	16	N			TOWNCA/A/S
RECORDER 74	V6 3	<u>Bai</u>	99 H	an a	2			COUNTY WASH, HWY. DIST. NO.
TOWN OFFICIAL	ARI	HUR		<u> 182</u>	M51	par	16	ROAD SYSTEM & NO. 7-49
TITLE	_			3~				SHEET NO. OF DATE 7/5/89
SURFACE TYPE &	HOULDER	WIDTH	IDEWALK	& WIDTH	HES	CONDITION	ROAD CLASS	REMARKS
WIDTH					1 🗧	CON	ROAI	
	LT.	RT.	LT.	RT.	-	-	+	
	_			-	-	-	-	
			-	-	-	-	-	
		-		-	-	-	-	
				_	-	-	-	<u> </u>
		-			_	-	-	
				_	-	_	-	<u> </u>
						-	-	
					_	-	_	
					_	_	_	
					ļ.	_	<u> </u>	
					_	_		
								BEGIN A BEGIN
								CL4 1 CL4
	-			-		-	\vdash	UNT 014 UNT
		-		-	-	-	-	1001
	-	-		-	-	-	-	0/2 4
		-	-	-	-	-	-	0127
8 11		-		-	-	-	-	
E-16	-	-		-	-	-	-	007
					-	-	-	
		_			-	-	<u> </u>	
E-/8	7				_	_	_	000
	2						1	T-48 T-48

ROAD INVENTORY FORM

VERMONT AGENCY OF TRANSPORTATION
PLANNING DIVISION

PARTY	Constitution of the same	4	H.	K	1. 1. 1.	10 A)				PALAIS				
	1	201		1	7		1	<u>UC2</u>		COUNTY 1			and the same	Y. DIST. NO	6
	Section 4	120	1		1		101	40	N9	ROAD SYST	/)		7/5/89	7
	SURFACE TYPE &	SHOULDER	R WIDTH	IDEWALK	& WIDTH	DITCHES	CONDITION	D CLASS	REMARK	s	Ass	m I	3 <i>h</i>		
	WIDTH		RT.			DITC	CON	ROAD							
		-	_				-	-				-			
		-	-									-			
		1													
		_					-	-				-	,		
		-	-			-						+			
		+										BU	(/N		
											4	CL	-year	4 BEGIN)
, ,			-	_			_	-				UNI	,	CL4	
		-	-	-			-	-		7-50		50	0	UNT	
		+								4		150)		
			-	-			_	-			0	39	7	600	
		+	-				-			SD	0	36			
		+													
										P-3 K					
		-					_	<u> </u>			_				
		-	-	-			-	-			`	2 /2	-		•
		+	-					-		41)		06	·		
		+								- I seeming	pour L	05	****	(61,	4.6.6
	E-20									*	C	000)		4.6.6
										Cli	2#3		0/3		

ROAD INVENTORY FORM

PARTY CHIEF	14	Ł	为	He	2			TOWN GAJAIS	,
RECORDER	17	1	74	^	817	1		COUNTY MASS HWY. DIST. NO.	0
OWN OFFICIAL	Lih	10/2	2.	HIE	MZ	517.	301	ROAD SYSTEM & NO. 7-50	
TITLEOE IZ	<u> </u>	110	BL	<u>) </u>				SHEET NO OF DATE	
SURFACE TYPE & WIDTH	SHOULDER	& WIDTH	SIDEWALK	& WIDTH	DITCHES	CONDITION	OAD CLASS	REMARKS	- -
		T	LT.		1	CO	RO,		_
			1						
		_	_	_	_	_	_		-
	_	_	_		_	-	-		
		-	-		_	-		7-76	L 4 1
	_	-	-	-	-	-	-	0 % - 7	96
		-	-		-	-		H12 0 84	-
	-	-	-	-	-	-	-	7112 0 09	-
		-	-		-	-	-	Cenetary 076	
	-	-	-	-	-		-	2000 14 BT 0 76	$\overline{}$
		-	-		-	-	-	060 8442	\neg
· · · · · · · · · · · · · · · · · · ·		-	-	-	-	-	-	060 177 47	\dashv
			<u> </u>					031 40°	7
									\neg
								H 026	
,			1						
								0/8 50	
						-			
	-							SH 015	
								·	
								60° 002	
								A	
	_		_					7-49 CL04 UNT	
			_	_	_	_		/ CLOY UNT	
E-20			-	_	_	_	_	0/00	_
							•	T-49 CL-3	