District 9
Certcode 1002-1

CERTIFICATE OF HIGHWAY MILEAGE YEAR ENDING FEBRUARY 10, 2020

Fill out form, make and file copy with the Town Clerk, and mail ORIGINAL, before February 20, 2020 to: Vermont Agency of Transportation, Division of Policy, Planning and Intermodal Development, Mapping Section 219 N. Main Street, Barre, VT 05641.

We, the members of the legislative body of BARTON VILLAGE

in ORLEANS

County

on an oath state that the mileage of highways, according to Vermont Statutes Annotated, Title 19, Section 305, added 1985, is as follows:

PART I - CHANGES TOTALS - Please fill in and calculate totals.

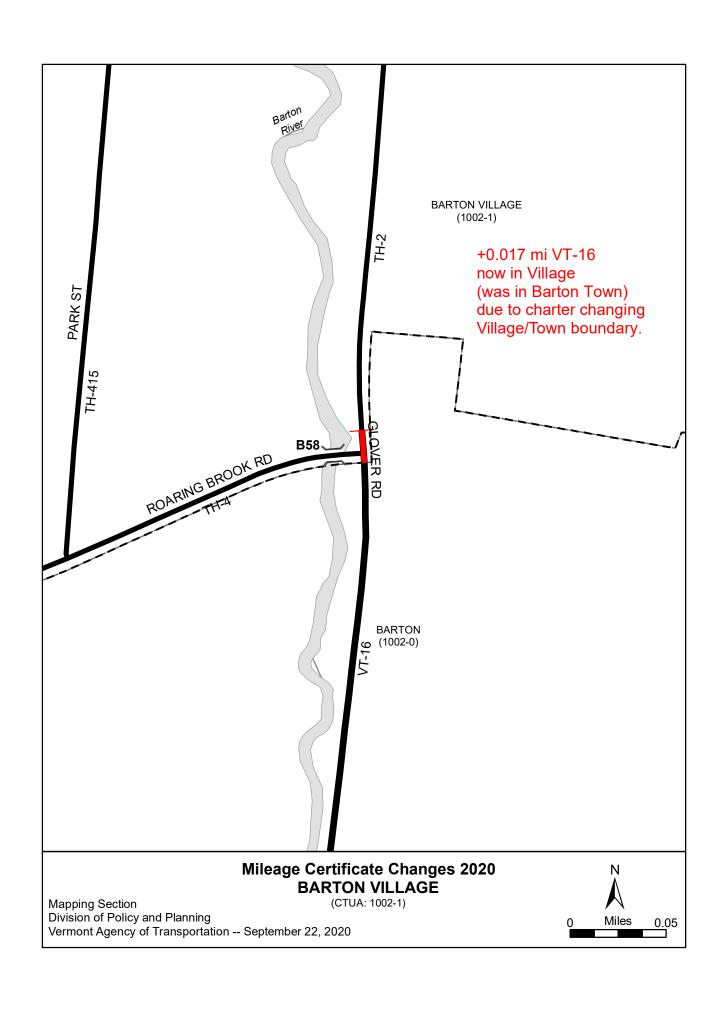
Town Highways	Previous Mileage	Added Mileage	Subtracted Mileage	Total	Scenic Highways
Class 1	1.777				0.000
Class 2	1.940				0.000
Class 3	4.49		9		0.000
State Highway	1.133	0.017		1.15	0.000
Total	9.340	0.017		9.357	0.000
Class 1 Lane	0.000				
Class 4	0.10		40		0.000
Legal Trail	0.00				

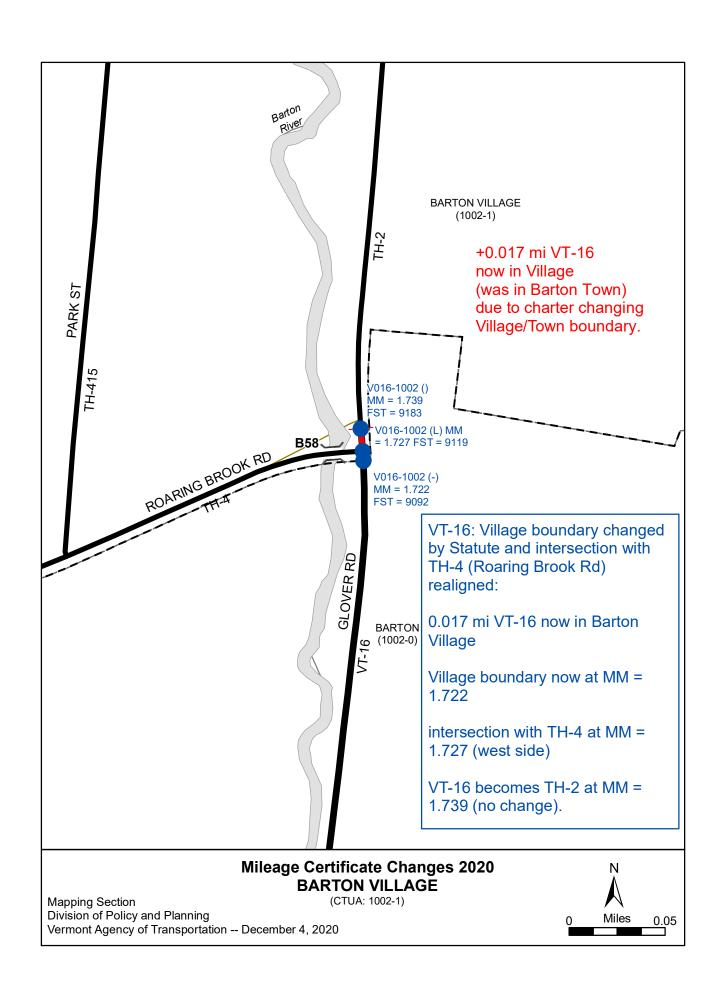
PART II - INFORMATION AND DESCRIPTION OF CHANGES SHOWN ABOVE.

1. NEW HIGHWAYS: Please attach Selectmen's "Certificate of Completion and Opening".

* Mileage for Class 1 Lane, Class 4, and Legal Trail classifications are NOT included in total.

- 2. DISCONTINUED: Please attach SIGNED copy of proceedings (minutes of meeting).
- 3. RECLASSIFIED/REMEASURED: Please attach SIGNED copy of proceedings (minutes of meeting). +0.017 mi VT-16 (Glover Rd) now in Village (was VT-16 in Barton Town) due to charter changing Village/Town boundary in 2016. No addition to Class 1, 2 or 3 only State Highway.
- 4. SCENIC HIGHWAYS: Please attach a copy of order designating/discontinuing Scenic Highways.





Alley, Kerry

Alley, Kerry

From:

Sent:	Wednesday, October 14, 2020 4:10 PM			
To:	Nathan Sicard			
Cc:	Andrew Sicard; Pope, Eric; Moulton, Sara			
Subject: RE: FW: 2020 Certificate of Highway Mileage				
Thank you so much Nate				
Kerry				
Sent: Wednesday, Octo To: Alley, Kerry < Kerry. A Cc: Andrew Sicard < dpw Subject: Re: FW: 2020 C Attached: Mil EXTERNAL SENDER: Do Hi Kerry,				
On Thu, Oct 8, 2020 at 6	D1 PM Alley, Kerry < Kerry. Alley@vermont.gov > wrote:			
Can you let me know w	nen/if you might be able to send us the signed Certificate?			
which isn't a trivial task	respondence from this spring, it occurred to me the Certificate might still need to be signed, these days! If there are logistical challenges to getting it signed, I can look into the possibility of delectronically, and I would need the email addresses of each individual signing the Certificate			
I apologize for the con	sion, I was on leave June-August caring for my elderly parents, and it slipped off my radar!			
Thanks again for your l	:lp,			
Kerry	1			

Kerry Alley | GIS Professional III

Vermont Agency of Transportation

219 North Main Street | Barre, VT 05641

802-917-2621 | Kerry.Alley@vermont.gov

http://vtrans.vermont.gov/planning/maps

(NOTE: new phone number and address)

From: Alley, Kerry

Sent: Tuesday, October 6, 2020 10:37 AM

To: Nathan Sicard < nathan.sicard@gmail.com >
Cc: Moulton, Sara < Sara.Moulton@vermont.gov >
Subject: RE: FW: 2020 Certificate of Highway Mileage

Hi Nathan,

Now that I'm occasionally working in my office (as opposed to at home), I realized that we never received the signed 2020 Barton Village Certificate. The blank updated copy that you emailed me in March (I've attached it to this email) correctly reflects the changes that should be made to our records, but we still need the Certificate signed by the Village trustees and Village clerk.

till out and the second

If you mail the signed certificate to us at the address in my signature below, my supervisor will sign it and a copy will be returned to the Village. If you can send me a scan of the certificate as well, that will be helpful and let me know to look for the original in the mail.

Thanks again, and let me know if you have any questions!

Kerry

Kerry Alley | GIS Professional III

Vermont Agency of Transportation

219 North Main Street | Barre, VT 05641

802-917-2621 | Kerry.Alley@vermont.gov

http://vtrans.vermont.gov/planning/maps

(NOTE: new phone number and address)

From: Nathan Sicard <nathan.sicard@gmail.com>
Sent: Wednesday, March 11, 2020 12:11 PM
To: Alley, Kerry <Kerry.Alley@vermont.gov>
Cc: Andrew Sicard <dpwforeman@bartonvt.com>
Subject: Re: FW: 2020 Certificate of Highway Mileage

EXTERNAL SENDER: Do not open attachments or click on links unless you recognize and trust the sender.

okay, sounds good.

On Wed, Mar 11, 2020 at 11:59 AM Alley, Kerry < Kerry.Alley@vermont.gov> wrote:

Hi Nathan,

We already have copies of the charter amendment approval, and your updated copy of the Certificate looks good!

Thanks for your insightful comments and seeing this through,

From: Nathan Sicard < nathan.sicard@gmail.com > Sent: Wednesday, March 11, 2020 11:49 AM

To: Alley, Kerry < Kerry. Alley@vermont.gov >

Cc: Katelyn Kran < kkran@bartonvt.com >; Pope, Eric < Eric.Pope@vermont.gov >; Moulton, Sara

<<u>Sara.Moulton@vermont.gov</u>>; Andrew Sicard <<u>dpwforeman@bartonvt.com</u>>

Subject: Re: FW: 2020 Certificate of Highway Mileage

Att: Mileage Certificate - Barton Village - 2020 - blank.pdf

EXTERNAL SENDER: Do not open attachments or click on links unless you recognize and trust the sender.

Kerry,

I've updated the form (adobe pro), also updating the table. See attached. I'll be away until the 22nd but we meet again on the 23rd and we can sign this if you need.

Did you need the village meeting and legislature approval for the charter change info from 2016?

Eric, does this form usually come from your office, just checking to see if it was sent this year because neither Andy or I have found VTrans packages for 2020.

-Nate

On Wed, Mar 11, 2020 at 11:30 AM Alley, Kerry < Kerry. Alley@vermont.gov > wrote:

Good morning Nate,

Our ROW section just got back to me and confirmed that the State ROW did not change in the vicinity of the Village/Town boundary along VT-16, which means the 0.017 mi section of Glover Road that is newly within the Village limits is State highway, not Town Highway as I had assumed. Therefore the change on the Mileage Certificate should be:

+0.017 mi VT-16 (Glover Rd) now in Village (was VT-16 in Barton Town) due to charter changing Village/Town boundary

Although this change doesn't affect Village owned highway mileage, we still use the Certificates to track State highway changes. I can have a coworker email you an updated copy of the Certificate, or you can white-out the change described on the attached certificate and write in the change as I've written it above.

Let me know if you'd like a fresh copy of the Certificate, or if you have any questions!

Kerry

From: Alley, Kerry

Sent: Thursday, March 5, 2020 4:43 PM

To: Nathan Sicard <<u>nathan.sicard@gmail.com</u>>; Katelyn Kran <<u>kkran@bartonvt.com</u>>; Pope, Eric

< <u>Eric.Pope@vermont.gov</u>>; Moulton, Sara < <u>Sara.Moulton@vermont.gov</u>>; Andrew Sicard

<dpwforeman@bartonvt.com>

Subject: RE: FW: 2020 Certificate of Highway Mileage

Good afternoon Nate,

Thanks for your comments regarding the mileage changes along VT-16. I'm looking into the current end location of the VTrans ROW. What you said makes sense, and I should have looked into that from the start!

The short segment of Glover Rd that was formerly in the Town (and now lies within the updated Village limits) will still need to be included on the Mileage Certificate. I just need confirmation whether that segment is State or Town owned, and to update the preloaded change if necessary before sending you a copy. I have someone here looking into that, so don't worry about finding any documentation for us. I will send you an updated copy of the Village Mileage Certificate as soon as I hear back from our ROW folks...hopefully tomorrow.

You also mentioned a mileage change along TH-4, but it has been 0.56 mi in our records since 1958 at least. The field measurement conducted after TH-4 was realigned matches that value (rounded to the nearest 0.01 mi), so we weren't anticipating updating our records. As far as I know, Barton Village hasn't submitted any mileage changes since 1994 when Forty Rd was added.

Thanks again	for helping us	keen our records as	accurate as possible

Kerry

Kerry Alley | GIS Professional III

Vermont Agency of Transportation 219 North Main Street | Barre, VT 05641 802-622-1289 | Kerry Alley@vermont.gov http://vtrans.vermont.gov/planning/maps (NOTE: new phone number and address)

From: Nathan Sicard < nathan.sicard@gmail.com >

Sent: Thursday, March 5, 2020 11:49 AM

To: Katelyn Kran < <u>kkran@bartonvt.com</u>>; Alley, Kerry < <u>Kerry.Alley@vermont.gov</u>>; Pope, Eric < <u>Eric.Pope@vermont.gov</u>>; Moulton, Sara < <u>Sara.Moulton@vermont.gov</u>>; Andrew Sicard

<dpwforeman@bartonvt.com>

Subject: Re: FW: 2020 Certificate of Highway Mileage

EXTERNAL SENDER: Do not open attachments or click on links unless you recognize and trust the sender.

Hi Kerry,

I didn't see the paperwork packet in our Trustee mail. Is this electronic and our board can fill out Monday night at our meeting.

I'm not sure what would change for the Town of Barton as our bridge project a couple of years ago should not have adjusted their mileage, it looks like our length was reduced by 0.005 miles on TH4 and we did not change the location where the VTrans ROW ended on VT16 sp that mileage wouldn't change either.

Thank you,

Nate

Chair, Board of Trustees

From: Alley, Kerry [mailto: Kerry.Alley@vermont.gov]

Sent: Wednesday, February 26, 2020 3:18 PM

To: Katelyn Kran **Cc:** Moulton, Sara

Subject: 2020 Certificate of Highway Mileage

Good afternoon Kate,

Do you know if Barton Village has signed and returned its 2020 Certificate of Highway Mileage? We will be sending out reminders in a few weeks, but I wanted to reach out to you in advance. The recently redefined Village boundary affects both Village and Town mileages along Glover Rd (Class 1 TH-2 and VT-16, respectively) so we need the Village's Certificate in order to fully process the changes submitted on the Town's Certificate.

Let me know if you have any questions about the pre-loaded changes, or about Mileage Certificates in general.

Thanks! Kerry

Kerry Alley | GIS Professional III Vermont Agency of Transportation 219 North Main Street | Barre, VT 05641 802-622-1289 | Kerry Alley@vermont.gov http://vtrans.vermont.gov/planning/maps (NOTE: new phone number and address)

Mileage Certificate 2020.

District 9
Certcode 1002-1

CERTIFICATE OF HIGHWAY MILEAGE YEAR ENDING FEBRUARY 10, 2020

Fill out form, make and file copy with the Town Clerk, and mail ORIGINAL, before February 20, 2020 to: Vermont Agency of Transportation, Division of Policy, Planning and Intermodal Development, Mapping Section 219 N. Main Street, Barre, VT 05641.

We, the members of the legislative body of BARTON VILLAGE

in ORLEANS

County

on an oath state that the mileage of highways, according to Vermont Statutes Annotated, Title 19, Section 305, added 1985, is as follows:

PART I - CHANGES TOTALS - Please fill in and calculate totals.

Town Highways	Previous Mileage	Added Mileage	Subtracted Mileage	Total	Scenic Highways
Class 1	1.777				0.000
Class 2	1.940				0.000
Class 3	4.49	•			0.000
State Highway	1.133	0.017		1.15	Ó.000
Total	9.340	0.017		9.357	0.000
Class 1 Lane	0.000				
Class 4	0.10		a a		0.000
Legal Trail	0.00				

^{*} Mileage for Class 1 Lane, Class 4, and Legal Trail classifications are NOT included in total.

PART II - INFORMATION AND DESCRIPTION OF CHANGES SHOWN ABOVE.

- 1. NEW HIGHWAYS: Please attach Selectmen's "Certificate of Completion and Opening".
- 2. DISCONTINUED: Please attach SIGNED copy of proceedings (minutes of meeting).
- 3. RECLASSIFIED/REMEASURED: Please attach SIGNED copy of proceedings (minutes of meeting). +0.017 mi VT-16 (Glover Rd) now in Village (was VT-16 in Barton Town) due to charter changing Village/Town boundary in 2016. No addition to Class 1, 2 or 3 only State Highway.
- 4. SCENIC HIGHWAYS: Please attach a copy of order designating/discontinuing Scenic Highways.

IF THERE ARE NO CHANGES IN MILEAGE: Check box and sign below. []
PART III - SIGNATURES - PLEASE SIGN.
Selectmen/ Aldermen/ Trustees Signatures:
T/C/V Clerk Signature: Date Filed: 10/13/2020
Please sign ORIGINAL and return it for Transportation signature.
AGENCY OF TRANSPORTATION APPROVAL: Signed copy will be returned to T/C/V Clerk.
APPROVED: DATE: DATE:

District 9 Certcode 1002-1

CERTIFICATE OF HIGHWAY MILEAGE YEAR ENDING FEBRUARY 10, 2020

Fill out form, make and file copy with the Town Clerk, and mail ORIGINAL, before February 20, 2020 to: Vermont Agency of Transportation, Division of Policy, Planning and Intermodal Development, Mapping Section 219 N. Main Street, Barre, VT 05641.

We, the members of the legislative body of BARTON VILLAGE
on an oath state that the mileage of highways, according to Vermont Statute

in ORLEANS

County

on an oath state that the mileage of highways, according to Vermont Statutes Annotated, Title 19, Section 305, added 1985, is as follows:

PART I - CHANGES TOTALS - Please fill in and calculate totals.

Town Highways	Previous Mileage	Added Mileage	Subtracted Mileage	Total	Scenic Highways
Class 1	1.777			***************************************	0.000
Class 2	1.940				0.000
Class 3	4.49		*		0.000
State Highway	1.133	0.017		1.15	0.000
Total	9.340	0.017		9.357	0.000
* Class 1 Lane	0.000				
* Class 4	0.10				0.000
* Legal Trail	0.00				

^{*} Mileage for Class 1 Lane, Class 4, and Legal Trail classifications are NOT included in total.

PART II - INFORMATION AND DESCRIPTION OF CHANGES SHOWN ABOVE.

- 1. NEW HIGHWAYS: Please attach Selectmen's "Certificate of Completion and Opening".
- 2. DISCONTINUED: Please attach SIGNED copy of proceedings (minutes of meeting).
- 3. RECLASSIFIED/REMEASURED: Please attach SIGNED copy of proceedings (minutes of meeting). +0.017 mi VT-16 (Glover Rd) now in Village (was VT-16 in Barton Town) due to charter changing Village/Town boundary in 2016. No addition to Class 1, 2 or 3 only State Highway.
- 4. SCENIC HIGHWAYS: Please attach a copy of order designating/discontinuing Scenic Highways.

IF THERE ARE NO CHANGES IN MILEAGE: Check box and sign below. []

PART III - SIGNATURES - PLEASE SIGN.

Selectmen/ Aldermen/ Trustees Signatures:

T/C/V Clerk Signature:	Date Filed:
Please sign ORIGINAL and return it for Transportation s	signature.
AGENCY OF TRANSPORTATION APPROVAL:	Signed copy will be returned to T/C/V Clerk.
APPROVED:	DATE:

M:leageCertificate_Bartonlillage_2020_blank.pd+

Alley, Kerry

From:

Alley, Kerry

Sent:

Wednesday, March 11, 2020 10:40 AM

To:

Blanchard, Jeff Croft, Johnathan

Cc: Subject:

Re: VT-16 now in Barton Village

Thanks Jeff, That's exactly what I wanted to verify.

Kerry

From: Blanchard, Jeff < Jeff.Blanchard@vermont.gov>

Sent: Wednesday, March 11, 2020 7:44 AM **To:** Alley, Kerry < Kerry. Alley@vermont.gov>

Cc: Croft, Johnathan < Johnathan. Croft@vermont.gov>

Subject: RE: VT-16 now in Barton Village

The State right-of way did not change in this area.

I'm not sure if the relocation and new alignment of TH2 joining into VT16 caused TH2 to become shorter or longer as the project plan sheet doesn't have an alignment on the original location of TH2 for me to measure.

Thanks, Jeff

From: Alley, Kerry < Kerry. Alley@vermont.gov>

Sent: Thursday, March 5, 2020 3:59 PM

To: Blanchard, Jeff <Jeff.Blanchard@vermont.gov> **Cc:** Croft, Johnathan <Johnathan.Croft@vermont.gov>

Subject: VT-16 now in Barton Village

Attached: Page_54_BartonVillageBO144933BartonVillageBHF02865Plans.pdf Cover_from_BartonVillageBO144933BartonVillageBHF02865Plans.pdf BartonVillage_CharterChange_M-23_2016.pdf

Hi Jeff,

Thanks for helping me out with this! I've attached two sheets from the project plans, one showing the original and new boundary locations.

Nate Sicard, Chair of Barton Village's Board of Trustees mentioned that they didn't do anything to change the end location of the VTrans ROW along VT-16, and that the length of class 1 TH-2 in the Village would therefore not have changed with the boundary adjustment. The Village has definitely gained mileage, but I'm seeking clarification about whether it is State or Town highway.

Thanks!

Kerry

Kerry Alley | GIS Professional III Vermont Agency of Transportation 219 North Main Street | Barre, VT 05641 802-622-1289 | Kerry.Alley@vermont.gov http://vtrans.vermont.gov/planning/maps (NOTE: new phone number and address)

SUMMARY OF SHEETS PROJECT COMPOSITE SHEETS: 1 - 6 BO 1449 (33) SHEETS: 7 - 54 BHF 0286 (5) SHEETS: 55 - 110

STATE OF VERMONT AGENCY OF TRANSPORTATION



PROPOSED IMPROVEMENT BRIDGE PROJECT

VILLAGE OF BARTON COUNTY OF ORLEANS

BARTON VILLAGE BO 1449 (33)

ROUTE NO : TH 4 (ROARING BROOK RD), RURAL MINOR COLLECTOR, CLASS 2 TOWN HIGHWAY

BRIDGE NO : 58

PROJECT LOCATION:

AT THE INTERSECTION OF TH-4 AND VT ROUTE 16

PROJECT DESCRIPTION: REMOVAL OF EXISTING STRUCTURE AND REPLACEMENT WITH A NEW STRUCTURE.

LENGTH OF STRUCTURE:

68. 13 FEET 221.87 FEET 290.00 FEET

BEGIN BRIDGE

STA 31+27.92

LENGTH OF ROADWAY: LENGTH OF PROJECT:

TH 4

TO BARTON

28+00

BEGIN PROJECT STA 29+40.00 END BRIDGE 30+00 STA 3I+96.05

> END PROJECT TH 4 STA 32+30.00

= VT 16 MM = 1.73

CONSTRUCTION IS TO BE CARRIED ON IN ACCORDANCE WITH THESE PLANS AND THE STANDARD SPECIFICATIONS FOR CONSTRUCTION DATED 2011, AS APPROVED BY THE FEDERAL HIGHWAY ADMINISTRATION ON JULY 20, 2011 FOR USE ON THIS PROJECT, INCLUDING ALL SUBSEQUENT REVISIONS AND SUCH REVISED SPECIFICATIONS AND SPECIAL PROVISIONS AS ARE INCORPORATED IN THESE

QUALITY ASSURANCE PROGRAM : LEVEL 2

SURVEYED BY : R. GILMAN

SURVEYED DATE : 06/12; 04/13; 04/14

DATUM

VERTICAL

NAVDRR

HORIZONTAL NAD 83 (2011)

BARTON VILLAGE BHF 0286 (5)

ROUTE NO : TH 2 (GLOVER ROAD) , RURAL MAJOR COLLECTOR, CLASS I TOWN HIGHWAY

BRIDGE NO: 20

PROJECT LOCATION:

0.2 MILES SOUTH OF JUNCTION WITH US ROUTE 5

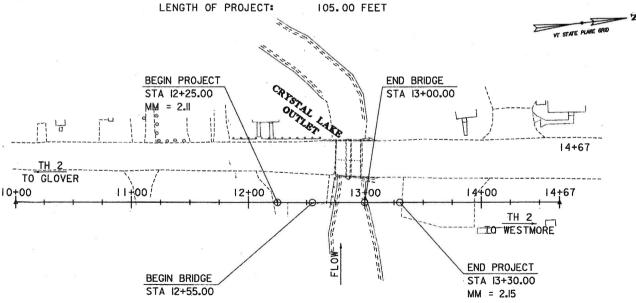
PROJECT DESCRIPTION: REMOVAL OF EXISTING STRUCTURE AND REPLACEMENT

WITH A NEW STRUCTURE ON EXISTING ALIGNMENT.

LENGTH OF STRUCTURE: LENGTH OF ROADWAY:

45.00 FEET 60.00 FEET

105.00 FEET





DIRECTOR OF PROJECT DELIVERY 16. NO DATE B/1/2016

PROJECT MANAGER :

DOUG BONNEAU, P.E.

CANADA

Commonwealth of

MASSACHUSETTS

VILLAGE

State of NEW HAMPSHIRE

State of

NEW YORK

BARTON VILLAGE BHF 0286 (5) BARTON VILLAGE

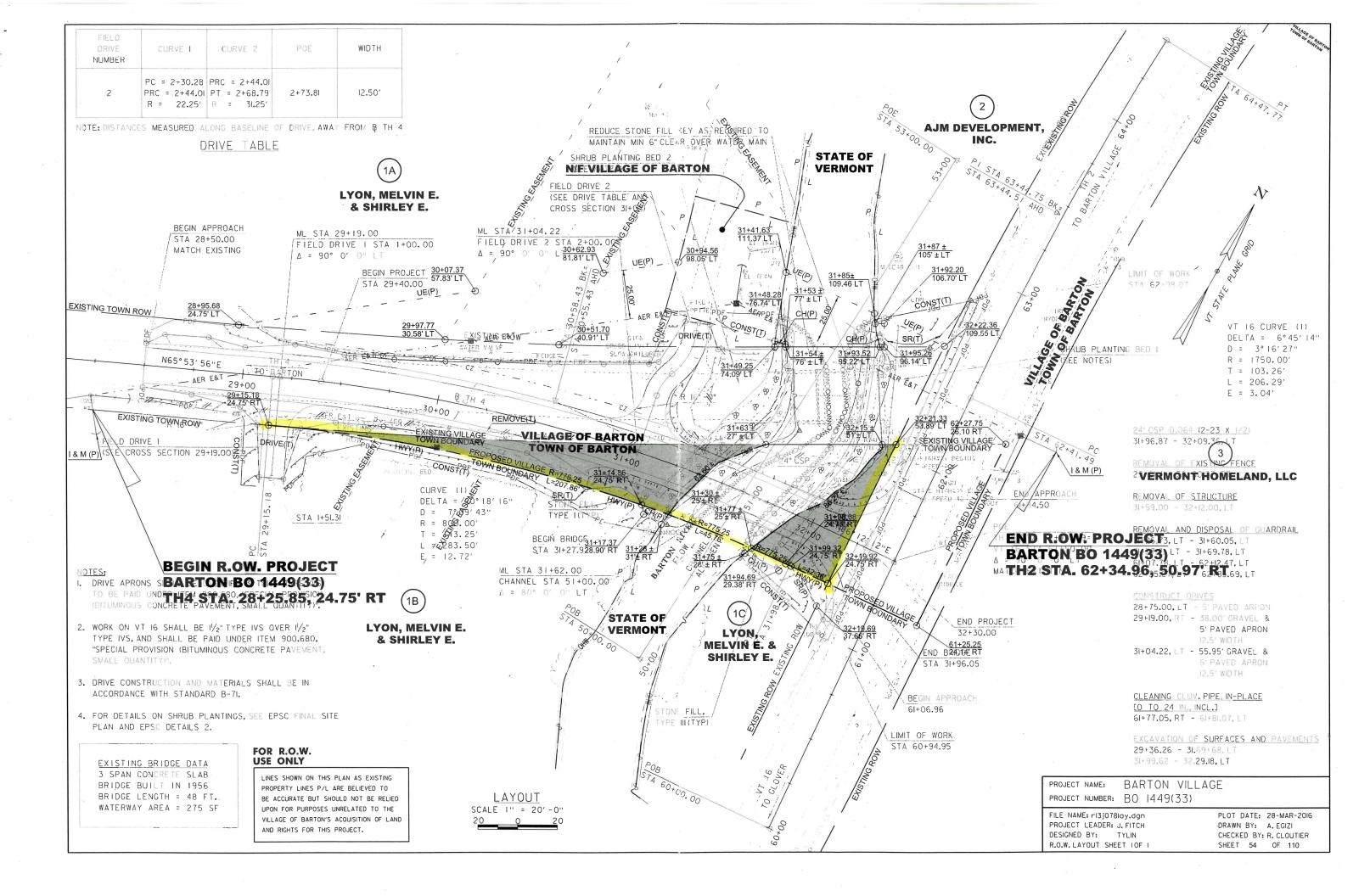
BO 1449 (33)

PROJECT NAME : PROJECT NUMBER :

BARTON VILLAGE BO 1449 (33) & BHF 0286 (5)

SHEET I OF 110 SHEETS

TYLININTERNATIONAL



Moulton, Sara

From:

Moulton, Sara

Sent:

Thursday, January 2, 2020 9:54 AM

To:

bartontown@comcast.net; skbmartin@hotmail.com

Subject:

Barton B58 Follow Up Question

Attachments:

Page_54_BartonVillageBO144933BartonVillageBHF02865Plans.pdf;

Barton_BoundaryQuestion.pdf

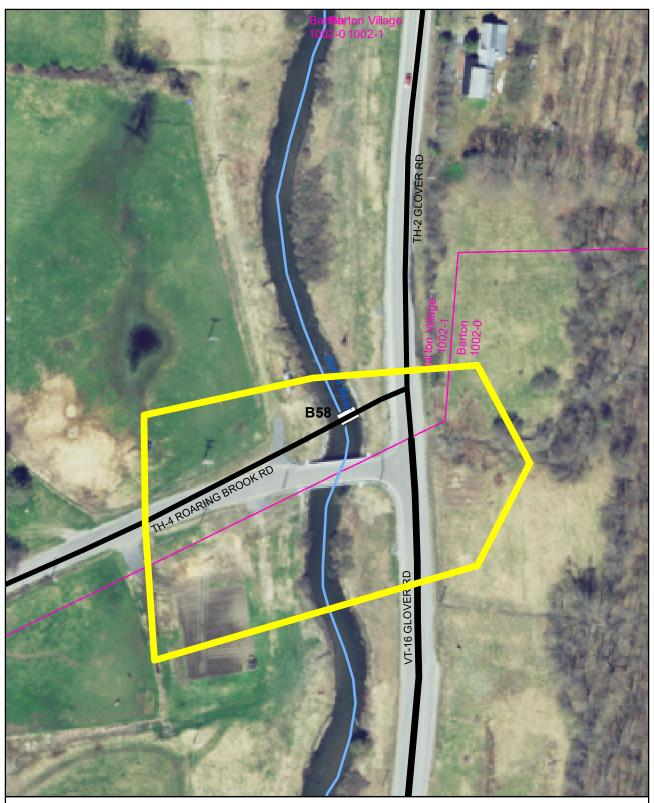
ATTN: Kristin Atwood, Barton Town Clerk and Sheila Martin, Barton Village Clerk,

We are preparing to mail the 2020 Mileage Certificates and are following up on the replacement and relocation of Bridge 58 on Class 2 TH-4 (Roaring Brook Rd). Did the Village and Town Boundary get moved as proposed on Page 54 of the project plans (attached)?

If the boundary did not get moved, should a portion of Class 2 TH-4 be allocated to the Town instead of the Village? I don't have to have the answer before I mail out the Certificates, but wanted to put the question to you in case it needs to be addressed and recorded on the Mileage Certificates for the Town and Village before they are returned to the VTrans Mapping Office.

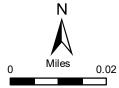
Please let me know if you have any questions.

Sara Moulton, GISP | AOT GIS Professional III Vermont Agency of Transportation 219 N. Main St | Barre, VT 05641 sara.moulton@vermont.gov http://vtrans.vermont.gov/planning/maps



CL2 TH-4 B58 Replacement - Project BO 1449(33)
Barton - Barton Village Boundary Question
(CERTCODE: 1002-0 and 1002-1)

Mapping Section
Division of Policy, Planning and Intermodal Development
Vermont Agency of Transportation -- January 2, 2020



No. M-23 2016 Page 1 of 4

No. M-23. An act relating to approval of amendments to the charter of the Village of Barton.

(H.887)

It is hereby enacted by the General Assembly of the State of Vermont:

Sec. 1. CHARTER AMENDMENT APPROVAL

The General Assembly approves the amendments to the charter of the Village of Barton as set forth in this act. Proposals of amendments were approved by the voters on March 8, 2016.

Sec. 2. 1874 Acts and Resolves No. 168, Sec. 1, as amended by 1925 Acts and Resolves No. 163, Sec. 1, is further amended to read:

Sec. 1. All that part of Barton, in the County of Orleans, enclosed within the following boundaries, to wit: Beginning at the northeast corner of land owned by the estate of Mrs. Jennie Hibbard Baldwin, on the west side of the highway leading from Barton to the village Village of Orleans; thence westerly along the north line of land owned by said Jennie Hibbard Baldwin estate to Barton River; thence southerly along the east bank of Barton River to land owner by George I. Lincoln and Abby Lincoln; thence westerly across Barton River to the northeast corner of land owned by Fred E. Fuller; thence along the north line of said Fuller's land to the northeast corner of land owned by Wesley Mitchell; thence westerly along the north line of said Mitchell's land and across land owned by W. E. Nye to land owned by George Urie; thence along the north line of said Urie's land to the northeast corner of land owned by Patrick Kilgallan; thence along the north line of said Kilgallan's land to the

easterly line of land owned by H. A. Cleveland; thence northerly one and one-half rods to the northeast corner of said Cleveland's land; thence along said Cleveland's north line to the highway leading from the road connecting Orleans and Barton villages past the farm buildings of Metcalf and Fred C. Kinsey, with Elm Street; thence along the easterly side of said highway to the northerly side of Elm Street at the junction of said highway and said Elm Street; thence in a straight line southerly across said Elm Street to the easterly boundary of the so-called Breezy Hill road; thence following the easterly boundary of said Breezy Hill road to the point where the same connects with the road leading from Barton village Village to West Glover; thence in a straight line southerly across said Barton and West Glover road to the southerly side of said road; thence easterly along the south side of said highway, as relocated by transportation project Barton Village BO 1449(33), to the W. C. Brown highway bridge so-called, as relocated by transportation project Barton Village BO 1449(33); thence east across said highway to land owned by Charles Sisco; thence north on said Sisco's line to land owned by A. A. and F. A. Larabee; thence east on the south line of said Larabee's land to land owned by S. A. Hunt; thence around the west and south sides of said Hunt's land to the Doctor Brown farm so-called; thence along the northwest line of said farm to land belonging to the Welcome O. Brown Cemetery Association; thence along the south line of said Cemetery to Duck Pond road; thence in a straight line to the center of the second stone culvert in the highway

southerly from the house occupied by Calix Grondin and located on the east side of South Main Street; thence from the center of said culvert at right angles with the highway to the shore of Crystal Lake and across the north end of said Crystal Lake to the southwest corner of land deeded Barton Village by H. R. Cutler on the thirty-first 31st day of March, 1924, known as Pageant Park; thence easterly along the southerly boundary of said Park to the southeast corner of said Park; thence northerly along the easterly boundary of said Park to the northeast corner thereof; thence in a straight line to the northwest corner of land owned by Fred J. Smith; thence across the highway to land owned by Thomas and Anna B. Garey; thence continuing in a straight line to the southwest corner of land owned by Arthur Nault; thence along the southwesterly line of said Arthur Nault's land to the southeast corner of land owned by R. G. Stiles; thence along said Stiles northeasterly line to High Street; thence across High Street to land now owned by Elzear Boudreau and formerly owned by E. J. Hafford; thence westerly along said Boudreau's north line to land owned by F. S. Witcher; thence westerly along said Witcher's south line to the Boston and Maine railroad track; thence across said railroad track to the southeast corner of land owned by the Barton Improvement Club; thence westerly along the southerly line of said Boston and Maine Railroad to the lane leading from the Barton and Orleans highway easterly to said tract; thence along the southerly boundary of said lane across said highway to the point of beginning, shall hereafter be known by the name of Barton Village,

Barton-VI-ACTMØ23. As. Enacted.pdf

No. M-23 2016

Page 4 of 4

and by that name may have perpetual succession, and be capable of suing and being sued, may prosecute and defend in any court, may have a common seal and the same alter at pleasure, and shall be capable of purchasing and holding real and personal estate for the use of said village Village, and may at any annual or special meeting warned for that purpose, as herein provided, lay a tax upon the polls of the inhabitants and the rateable estate within the same, whether residents or non-residents, for any of the purposes herein mentioned; and the trustees shall make out a rate bill accordingly and deliver the same to the collector, who shall have the same power to collect such tax as the collector of town taxes and may in like manner levy on and sell property to satisfy the same, and for want thereof may commit any person to jail against whom he has such a tax.

The bounds or limits of said village Village may be changed by a vote of said village Village made at a village Village meeting legally warned and held for that purpose, subject to the provisions of the general law.

A record of such change of bounds shall be made in the town clerk's Town <u>Clerk's</u> office of the town <u>Town</u> of Barton.

Sec. 3. EFFECTIVE DATE

This act shall take effect on passage.

Date Governor signed bill: May 17, 2016

Moulton, Sara

From:

Croft, Johnathan

Sent:

Wednesday, December 11, 2019 2:36 PM

To:

Moulton, Sara; Trunzo, Michael

Subject:

RE: BARTON VILLAGE BO 1449(33) 13J078 ROARING BROOK RD.

Good afternoon Sara and Michael.

This is very interesting, as the boundary might have changed for the Village and would this also alter the point of the class 1 town highway and state highway. We need to reach out to the project manager and Right of Way to see what changes have truly been made here. The boundary could have changed and the class 1 – state highway break stays the same, or boundary updated and the break is moved, or possibly not changes were made. More investigation with the project manager and ROW is needed.

Johnathan

Johnathan Croft | Mapping Section Chief Vermont Agency of Transportation 219 North Main Street | Barre, VT 05641 802-828-2600 | johnathan.croft@vermont.gov



From: Moulton, Sara <Sara.Moulton@vermont.gov> Sent: Wednesday, December 11, 2019 2:21 PM

To: Croft, Johnathan < Johnathan.Croft@vermont.gov> **Cc:** Trunzo, Michael < Michael.Trunzo@vermont.gov>

Subject: FW: BARTON VILLAGE BO 1449(33) 13J078 ROARING BROOK RD.

I'm following up on Michael's note about the realignment of TH-4. Attached page 54 of the project plans is interesting. It notes a proposed realignment of the village/town boundary adjacent to the bridge.

Sara Moulton, GISP | AOT GIS Professional III Vermont Agency of Transportation 219 N. Main St | Barre, VT 05641 sara.moulton@vermont.gov http://vtrans.vermont.gov/planning/maps

From: Trunzo, Michael < Michael. Trunzo@vermont.gov>

Sent: Monday, December 9, 2019 10:19 AM
To: Moulton, Sara <Sara.Moulton@vermont.gov>

Subject: BARTON VILLAGE BO 1449(33) 13J078 ROARING BROOK RD.

Hi Sara,

B58 on TH-4 has been replaced on a new alignment.

Michael Trunzo - Mapping Section Vermont Agency of Transportaion 219 N Main St, Barre, VT 05641

