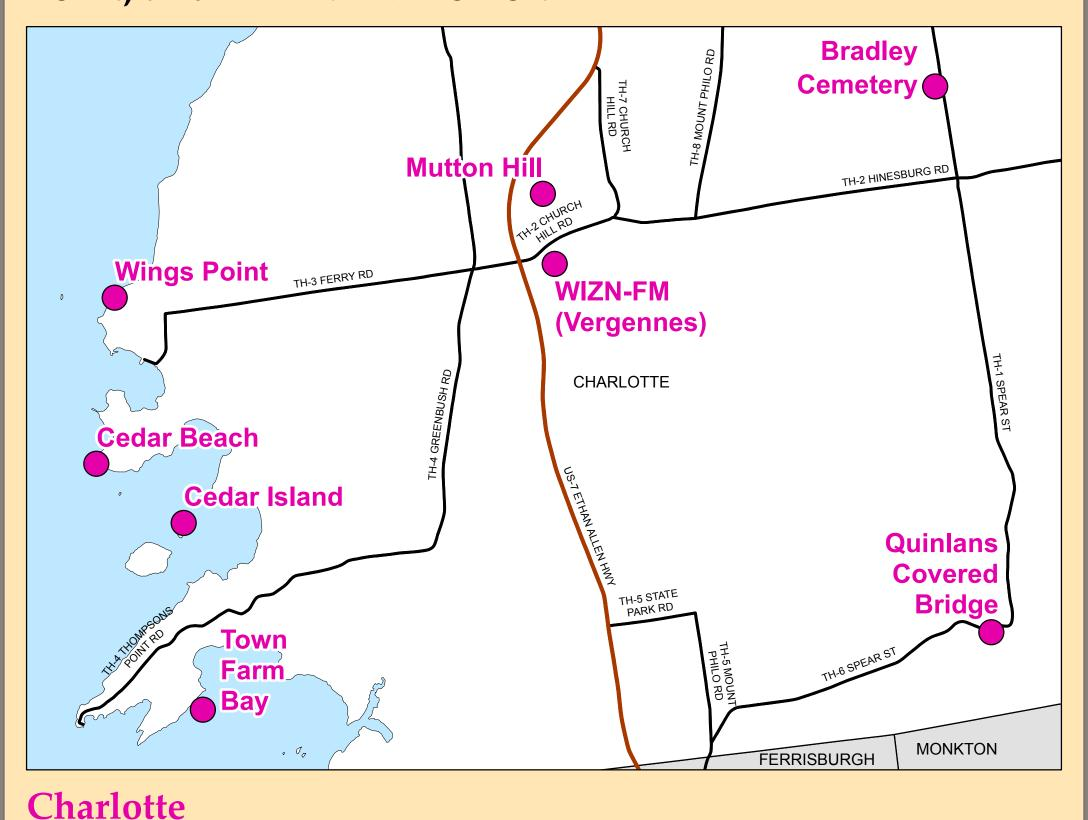
## Vermont Geography Quiz

## Answer Key - incluing primary resource

1. What Town contains the following features: Bradley Cemetery, Cedar Beach, Cedar Island, Mutton Hill, Quinlans Covered Bridge, Town Farm Bay, Wings Point, and WIZN-FM Tower?



6. What Town is

Proctorsville in?

Chester

http://geodata.vermont.gov/datasets/

Rupert

Sandgate

**5.225** miles

Cavendish

VT Geographic Names

t-geographic-names

Ludlow

Cavendish

Baltimore

7. How many miles of the Stone Valley

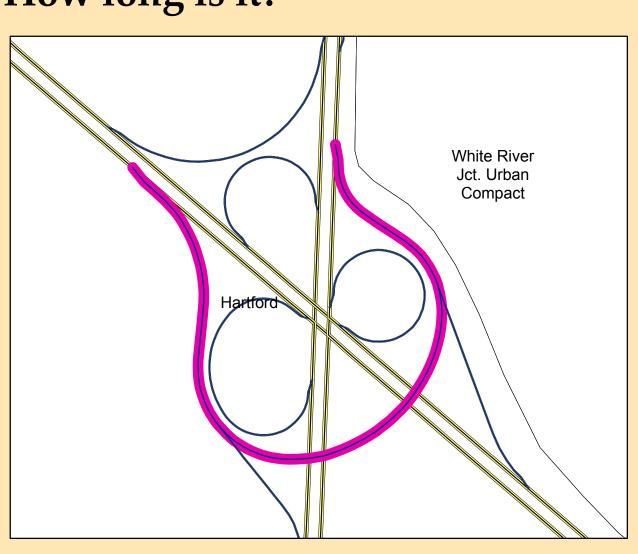
Byway are in the Town of Dorset?

Manchester

VT Road Centerline -- http://geodata.vermont.gov/datasets/VTrans::vt-road-centerline

2. What Interstate Interchange has the longest exit or entrance ramp? How long is it?

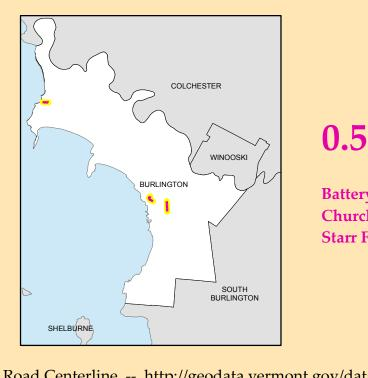
VT Geographic Names -- http://geodata.vermont.gov/datasets/vt-geographic-names



I-91 Exit 10 Ramp C in Hartford **0.795** miles

http://geodata.vermont.gov/datasets/VTrans::vt-linear-referencing-system-end-to-end-2016

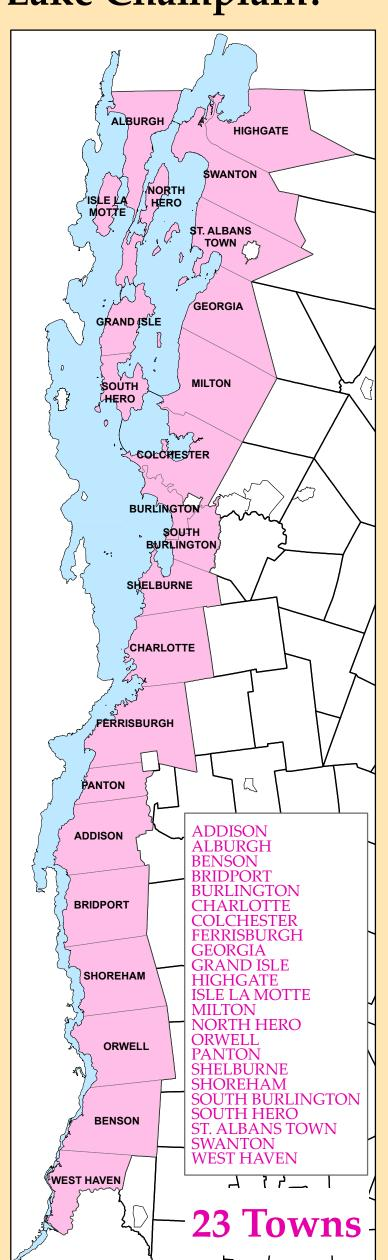
3. How many miles of Class 4 Town Highway are within the City of Burlington?



0.53 miles **Battery Park Rd Starr Farm Bch** 

VT Road Centerline -- http://geodata.vermont.gov/datasets/VTrans::vt-road-centerline

5. Within Vermont, how many Towns and Cities border Lake Champlain?



VT Lake Champlain (extracted from VHDCARTO)

http://geodata.vermont.gov/datasets/vt-lake-

champlain-extracted-from-vhdcarto-polygon

VT Boundaries - town polygons

vt-boundaries-town-polygons

Dorset

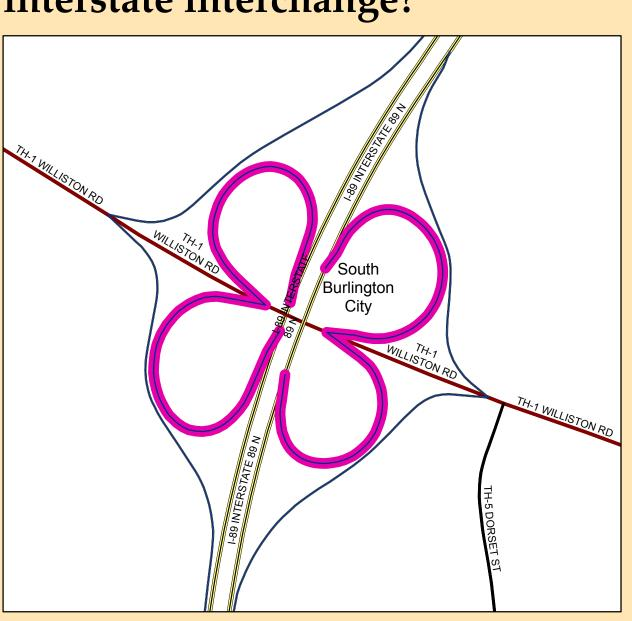
http://geodata.vermont.gov/datasets/

VT Road Centerline -- http://geodata.vermont.gov/datasets/VTrans::vt-road-centerline

largest County in Vermont, based on area? CHITTENDEN / CALEDONIA RUTLAND BENNINGTON

Windsor /T Boundaries - county polygons http://geodata.vermont.gov/datasets/ t-boundaries-county-polygons

9. In what city is Vermont's only true cloverleaf interstate interchange?

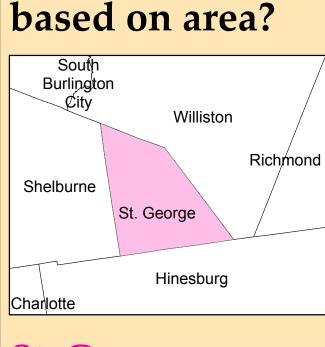


**South Burlington - I-89 Exit 14** VT Linear Referencing System - End-to-End 2016 http://geodata.vermont.gov/datasets/VTrans::vt-linear-referencing-system-end-to-end-2016

10. What is the

South Burlington Shelburne Charlotte

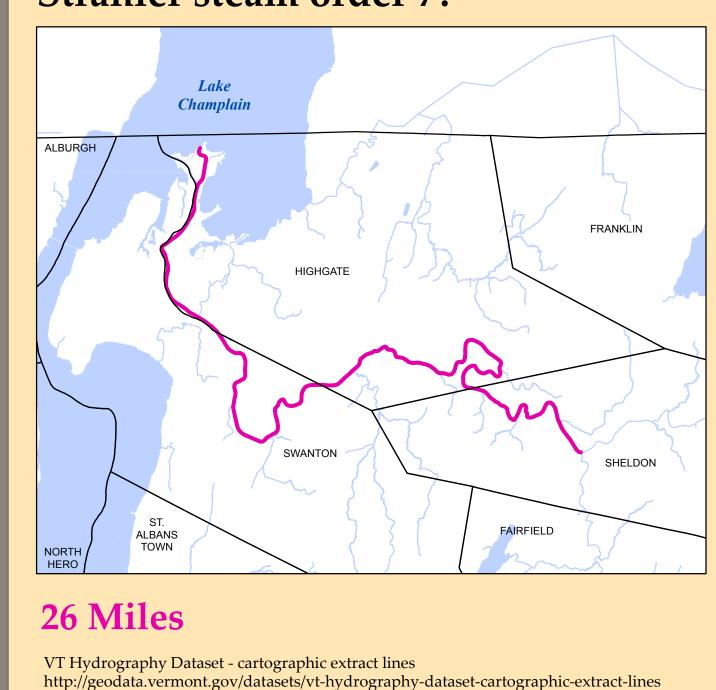
11. What is Vermont's smallest Town,



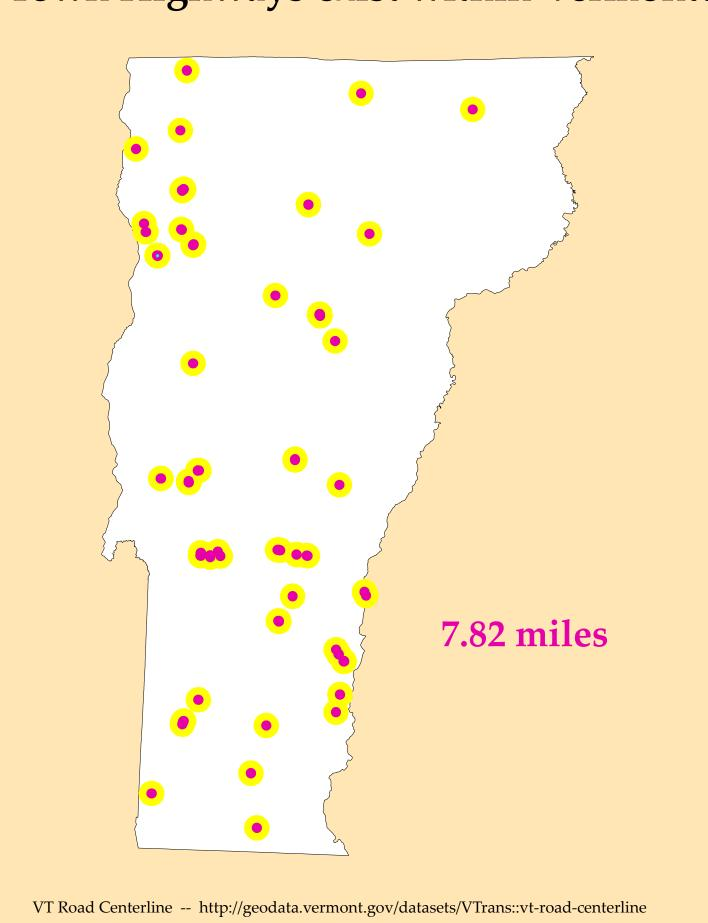
St. George VT Boundaries - town polygons http://geodata.vermont.gov/datasets/

vt-boundaries-town-polygons

12. Approximately how many miles of the Missisquoi River are Strahler steam order 7?



13. How many miles of paved Class 4 Town Highways exist within Vermont?



14. Lake Bomoseen is the largest lake that is completely within Vermont. What is the second largest natural lake within Vermont?



**Seymour Lake** 

VT Hydrography Dataset - cartographic extract polygons

15. The Seth Warner Memorial highway was officially named in 1933, **Vermont State Highway does it follow?** 

http://libraries.vermont.gov/sites/libraries/files/AboutUs/Board/namedhighwaysbridges.pdf

http://geodata.vermont.gov/datasets/vt-hydrography-dataset-cartographic-extract-polygons


**Vermont Route 30 from Manchester to Middlebury** 

State of Vermont Board of Libraries Subcommittee: Geographic Naming Committee The Board acts in an advisory capacity to the State Librarian and is responsible for geographic naming duties for the state of Vermont.

The Vermont Named State Highways and Bridges list is available at

4. In what year was the current Town **Highway Classification System enacted?** 

NO. 63. AN ACT TO AMEND 19 V.S.A. §§ 1, 9, 15, 16, 17, 22, 101-104, 131-133, 931, 971, 973 AND 1451 AND 24 V.S.A. §§ 713 AND 716 AND TO REPEAL 19 V.S.A. §§ 8(3), 13, 14, 18, 20, 21, 23, 951 AND 952 AND 24 V.S.A. §§ 711(5), 715 AND 719 RELATING TO TOWN HIGHWAYS.



Sec. 5. 19 V.S.A. § 17 is amended to read town highways shall be categorized into one or another of the fol-(1) Class 1 town highways are those town highways which

form the extension of a state highway route and which carry a state highway route number. The board shall determine which highways are to be class 1 highways. (2) Class 2 town highways are those town highways selected as the most important highways in each town. As far as practicable they shall be selected with the purpose of securing trunk lines of improved highways from town to town and to places which by their nature have more than normal amount of traffic. The selectmen with the approval of the board shall determine which highways are to be class 2 highways. (3) (A) Class 3 town highways are all traveled town highways other than class 1 or 2 highways as certified in section 15 of this title. The selectmen, after conference with a representative of

the board, shall determine which highways are class 3 town high-(B) In their determination the selectmen shall consider that the minimum standards for class 3 highways are a highway negotiable, under normal conditions, all seasons of the year by a standard manufactured pleasure car. This would include but not be limited to sufficient surface and base, adequate drainage and sufficient width capable to provide winter maintenance. (C) Highways not meeting these standards (may) be considered class 3 highways, if after public hearing, the selectmen determined that the public good and the convenience of the inhabitants made them a necessary part of the travelable highway system and that with five years of such determination, they would meet all class 3 highway standards. (4) Class 4 town highways are all other town highways including trails and pent roads. The selectmen shall determine which

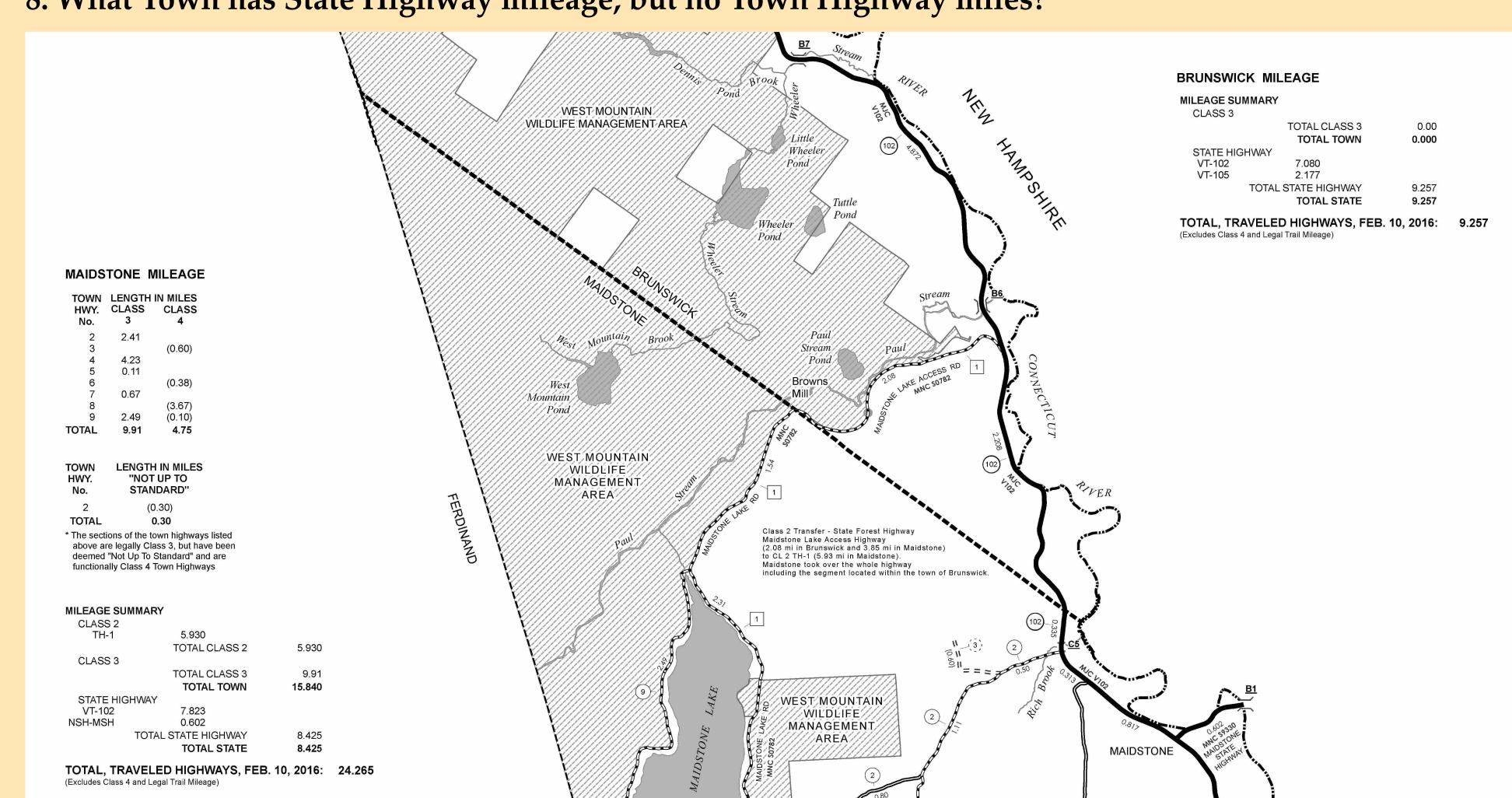
1974

Act 63 of 1974 established the base of the town highway classification system in use today, specifically, the differentiation between Class 3 and Class 4 town highways. It went into effect on July 1, 1974.

highways are class 4 town highways.

Act 63 of 1974 - An Act to Amend 19 V.S.A. Relating to Town Highways

8. What Town has State Highway mileage, but no Town Highway miles?



Brunswick -- It also has the distinction of having a Class 2 town highway physically located within its borders, but the mileage is assigned to the neighboring town of Maidstone.

VT Road Centerline -- http://geodata.vermont.gov/datasets/VTrans::vt-road-centerline