CERTIFICATE OF HIGHWAY MILEAGE YEAR ENDING FEBRUARY 10, 2007

Fill out form, make and file copy with the Town Clerk, and mail ORIGINAL, before February 20, 2007 to: Vermont Agency of Transportation, Policy and Planning Division, Drawer 33, Montpelier, VT 05633.

We, the Selectmen or Aldermen or Trustees of WESTON

in WINDSOR

c/AMn3 0 2007

on an oath state that the mileage of highways, according to Title 19, V.S.A, Sec #305, added 1985, is as follows:

PART I - CHANGES TOTALS - Please fill in and calculate totals	PART	' <i>I</i> -	CHA	VGES	_TO	TALS	'	Please	fill	in	and	calcu	late	totals
---	-------------	--------------	------------	-------------	-----	------	----------	--------	------	----	-----	-------	------	--------

Town Highways	Previous Mileage	Added Mileage	Subtracted Mileage	Total	Scenic Highways
Class 1	0.000				0.000
Class 1 Lane	0.000		1		
Class 2	2.850			2.850	0.000
Class 3	35.410			35.410	0.000
State Highway	10.674			10.674	0.000
Class 4	7.770			7.77	0.000
Legal Trail	0.000	2.78		2,78	
Total	48.934			48.934	0.000

^{*} Mileage for Class 1 Lane, Class 4, and Legal Trail classifications is NOT included in total.

PART II - INFORM	ATION AND DESCRIPTION OF CHANGES SHOWN ABOVE.
1. NEW HIGHWA	YS: Please attach Selectmen's "Certificate of Completion and Opening"
2. DISCONTINUE	D: Please attach SIGNED copy of proceedings (minutes of meeting
3. RECLASSIFIED	D/REMEASURED: Please attach SIGNED copy of proceedings (minutes of meeting
4. SCENIC HIGH	WAYS: Please attach a copy of order designating/discontinuing Scenic Highways
F THERE ARE NO C	HANGES IN MILEAGE: Check box and sign below. [[]
	URES - PLEASE SIGN. 1/ Trustees Signatures: Dradfad F. Griden
T/C/V Clerk Signature	Date Filed: 1-26-07
lease sign ORIGINAL	and return it for 1 runsportation signature.
GENCY OF TRANS	SPORTATION APPROVAL: Signed copy will be returned to T/C/V Clerk.
APPROVED:	Representative, Agency of Transportation DATE: 5/3/2007
	Representative, Agency of Transportation



State of Vermont Policy & Planning Division-Mapping Unit

1 National Life Drive, Drawer 33 Montpelier, VT 05633-5001 http://www.aot.state.vt.us

Agency of Transportation

Telephone: 802-828-2109 Fax: 802-828-2334

Email: sara.moulton@state.vt.us

January 31, 2007

Chairperson, Board of Selectmen
Weston, c/o Town Clerk
PO Box 98
Weston, VT 05161

Dear Town Clerk and Selectboard:

Thank you for sending your 2007 Certificate of Highway Mileage. Unfortunately, I need to return it because I need to have the Town Clerk's signature on it.

Also, I have a question about the Legal Trail mileage. In the summary report I sent earlier this year (a copy is enclosed), the sum of the Arcmiles listed was 2.77, but the number entered on the certificate was 2.78 miles. I need to confirm if the total Legal Trail mileage should be 2.78 or 2.77. If it is 2.78, I need to know what the distribution of the mileage is for the four Legal Trails.

If you have any questions, please call me at 802-828-2109 or send e-mail to sara.moulton@state.vt.us Thank you.

Sincerely,

Sara Moulton

Mapping & GIS Specialist

Sara Moulton



State of Vermont Agency of Transportation Policy and Planning Division - Mapping Unit

1 National Life Drive, Drawer 33 Montpelier, VT 05633-5001 http://www.aot.state.vt.us

Chairperson, Board of Selectmen Weston, c/o Town Clerk PO Box 98 Weston, VT 05161 Telephone: 802-828-2109

Fax: 802-828-2334

Email: sara.moulton@state.vt.us

January 10, 2007

Below is a table summarizing the information on Legal Trails that is on file in the Mapping Unit. Act 178 of 2006 requires the measurement of trails be included on the sworn statement, the Mileage Certificate. To assist in this, we are providing a summary of the information we have on the trails that are shown on the Town Highway Maps, including mileage and former town highway number. The majority of trails were created by the reclassification of a town highway into a trail, thus the legal trail inherited an official measurement. The former town highway number is included in the FORMER_RTNAME column, and the former town highway mileage is in the AOTMILES column for each trail. VTrans has assigned a trail number, such as LT-1, to make the trails distinct. If the AOTMILES column is zero, the municipality will need to provide a mileage. The column ARCMILES contains the mileage as generated by the geometry of the trail, as digitized in the Geographic Information System (GIS). The mileages included in this table should be used as approximate mileages and the municipality should measure or verify the mileage of these trails.

A map showing the Legal Trail numbers and mileage has been included with this packet to further assist in this project. Any additional trails that exist should be added to the Mileage Certificate, as defined in the provided guidelines. Please feel free to contact us with any questions or comments regarding the above information, or the Mileage Certificates in general.

HIGHWAY / LEGAL TRAIL IDENTIFIER (RTNAME)	AOTMILES	ARCMILES	FORMER TOWN HIGHWAY NUMBER (FORMER_RTNAME)
LT-1	0.00	1.30	-
LT-2	0.00	0.85	
LT-3	0.00	0.26	-
LT-4	0.00	0.36	, · · -
		Total = 2, 77	

If you have any questions, please call me at 802-828-2109 or send email to sara.moulton@state.vt.us

Thank you.

Sara Moulton
Sara Moulton
Mapping and GIS Specialist



State of Vermont Policy & Planning Division-Mapping Unit

1 National Life Drive, Drawer 33 Montpelier, VT 05633-5001 http://www.aot.state.vt.us Agency of Transportation

Telephone: 802-828-2109

Fax: 802-828-2334 Email: sara.moulton@state.vt.us

January 10, 2007

Chairperson, Board of Selectmen Weston, c/o Town Clerk PO Box 98 Weston, VT 05161

Dear Town Clerk and Selectboard:

Enclosed is a summary and sketch map of the legal trails that are on file in the VTrans' Mapping Unit. These are part of a standardized mailing I am sending out to the towns.

In response to your telephone call this morning, I am also including copies of documentation from our files because the legal trails in Weston seem to have a different history than what I have been coming across in other towns. (In the enclosed documentation, I've highlighted the items that were highlighted on our file copies.) Most of the trails in other towns were created in 1987 when many Class 4 roads were reclassified as Legal Trails. The Agency of Transportation has records of the official mileage of these reclassifications.

What is different in Weston is that the Legal Trails we have mapped on our Town Highway Maps have been Legal Trails since 1973, when our current classification system was implemented. These trails weren't converted Class 4 roads, so we do not have official mileages for them. Based on our telephone conversation this morning, it sounded as though Weston was interested in confirming and recording these Legal Trails, and I directed you to fill in the "Added Mileage" column on the mileage certificate.

Since we are unable to find record of the mileage of these Trails from 1973, we request that the Town provide this detail. An approximate mileage has been generated through the Geographic Information System (GIS) software, but this does not take into account terrain and may not fully reflect the exact location of the trails. Although the computed mileage may not be perfect, it provides a starting point and an approximate mileage value for each trail. I've enclosed a summary table that includes a field – "Arcmiles" that reflects the GIS computed mileage for each trail.

If the Town has any information regarding the formal laying out of the trails beyond what I've copied from our files, please include it with the Town's mileage certificate.

If you have any questions, please call me at 802-828-2109 or send e-mail to sara.moulton@state.vt.us Thank you.

Sincerely,

Sara Moulton

Mapping & GIS Specialist

Bara Moulton



State of Vermont Vermont Agency of Transportation Transportation Policy and Planning Division - Mapping Unit

1 National Life Drive, Drawer 33 Montpelier, VT 05633-5001 http://www.aot.state.vt.us

Chairperson, Board of Selectmen Weston, c/o Town Clerk PO Box 98 Weston, VT 05161 Telephone: 802-828-2109 Fax: 802-828-2334

Email: sara.moulton@state.vt.us

January 10, 2007

Below is a table summarizing the information on Legal Trails that is on file in the Mapping Unit. Act 178 of 2006 requires the measurement of trails be included on the sworn statement, the Mileage Certificate. To assist in this, we are providing a summary of the information we have on the trails that are shown on the Town Highway Maps, including mileage and former town highway number. The majority of trails were created by the reclassification of a town highway into a trail, thus the legal trail inherited an official measurement. The former town highway number is included in the FORMER_RTNAME column, and the former town highway mileage is in the AOTMILES column for each trail. VTrans has assigned a trail number, such as LT-1, to make the trails distinct. If the AOTMILES column is zero, the municipality will need to provide a mileage. The column ARCMILES contains the mileage as generated by the geometry of the trail, as digitized in the Geographic Information System (GIS). The mileages included in this table should be used as approximate mileages and the municipality should measure or verify the mileage of these trails.

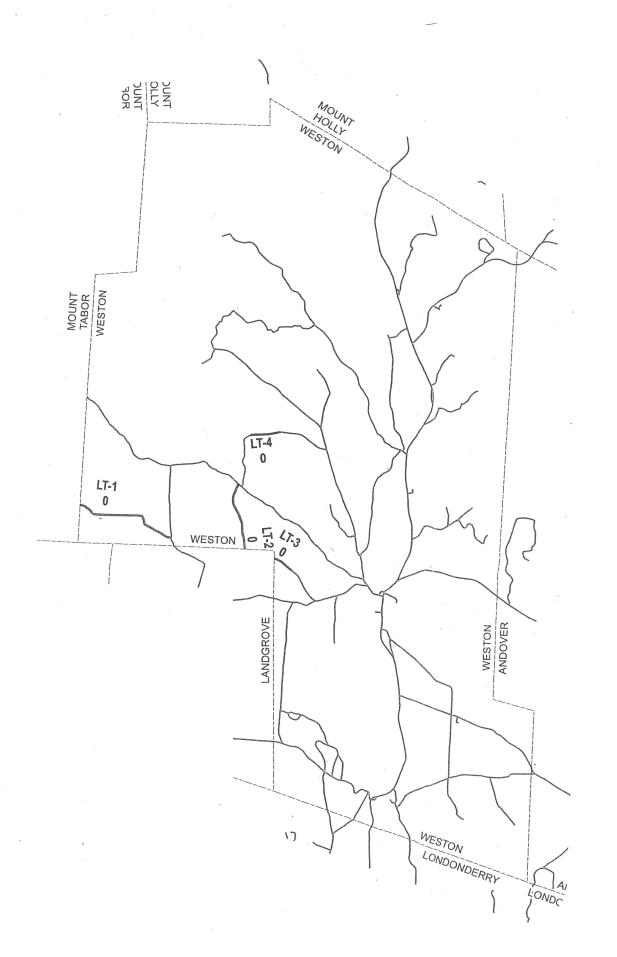
A map showing the Legal Trail numbers and mileage has been included with this packet to further assist in this project. Any additional trails that exist should be added to the Mileage Certificate, as defined in the provided guidelines. Please feel free to contact us with any questions or comments regarding the above information, or the Mileage Certificates in general.

HIGHWAY / LEGAL TRAIL IDENTIFIER (RTNAME)	AOTMILES	FORMER TOWN HIGHWAY NUMBER (FORMER RTNAME)		
LT-1	0.00	1.30	` /	
E1-1	0.00	1.50	_	
LT-2	0.00	0.85	- ,	
LT-3	0.00	0.26	-	
LT-4	0.00	0.36		

If you have any questions, please call me at 802-828-2109 or send email to sara.moulton@state.vt.us

Thank you.

Sara Moulton
Sara Moulton
Mapping and GIS Specialist



LEGAL TRAIL NUMBER	LENGTH IN MILES			
LT-1	0			
LT-2	0			
LT-3	0			
LT-4	0			

HIGHWAYS

---- PUBLIC HIGHWAYS

---- LEGAL TRAILS

TOWN OF WESTON

WINDSOR COUNTY

Map generated: November, 2006

SCALE: 1:72805

0 0.5 1 1.5 2

Miles



STATE OF VERMONT AGENCY OF TRANSPORTATION 133 State Street, Administration Building Montpelier, Vermont 05633-5001



July 6, 1998

Mr. David Hart Chairman Weston Selectboard P.O. Box 98 Weston, VT 05161

Dear Mr. Hart:

As a follow-up to your letter of June 30, 1998 and our telephone conversation concerning information about a section of trail left off our latest town maps, between the end of T-29 and the Weston/Landgrove Town Line, I submit the following:

A check of 14 old maps in our files between 1945 and 1981 does show this trail, but any map after our 1986 update does not.

I believe this portion of trail was left off the map in 1986 when we went to a new computer base, and was an error on our part, and should be restored to the map.

We never received any paperwork from the Town concerning any change in the status of this trail, so I feel its removal was our fault.

Sorry for our error and if I can be of any further assistance, please call me at (802) 828-2568.

Sincerely,

Donald C. Harvey

Mapping Engineer

DCH/mb



United States
Department of
Agriculture

Forest Service Green Mountain & Finger Lakes National Forests

Tel. - (802) 747-6700

231 North Main Street Rutland, Vermont 05701 Fax - (802) 747-6766 TTY -(802) 747-6765

File Code: 5460 Right-of Way

Weston Town Rd.

Date: May 29, 1998

Selectboard of Weston Mr. Don Hart, Chairman P.O. Box 98 Weston, VT 05161

Dear Don:

JUN 2 1998

It has been a while since we came to the Weston Selectboard on April 14, 1998, and presented our opinion on the old road near John Spaulding's land. Following our meeting, the board was going to follow-up with the State of Vermont Dept. of Transportation and search for prior Town Highway Maps to gather information on the road. I was wondering if this has been done, and what the next logical step might be?

It is important to confirm the public status of this road so the Horsemen's Club and Forest Service can proceed with recreational plans in this area. I would appreciate any information you can provide me with concerning this matter.

If you need anything further from the Forest Service or Jim Philbrook, please give me a call at 362-2307.

Sincerely,

DENNIS P. ROY District Ranger

cc: Jim Philbrook



TOWN OF WESTON P O BOX 98 WESTON, VERMONT Ø5161

June 30, 1998

State of Vermont
Agency of Transportation
Policy and Planning Division
Donald Harvey
133 State Street
Montpelier, Vermont Ø5633-5001

RE: Untravelled Right of Ways

Dear Donald:

This is a follow up letter of our conversation of Friday, June 26, 1998, about untravelled right of ways removed from General Highway Maps Town of Weston, sometime between 1983 and 1988. Enclosed please find letter and info gathered by Forest Service and Horseman's Club.

The Weston Selectboard hopes this can be resolved in the interest of the Forest Service and the Horsemen's Club.

If you need more info from Weston Selectboard, please call me at $1-8\emptyset 2-824-6748$.

Sincerely,

Donald W. Hart, Chairman

Weston Selectboard

DWH/shh

cc: Dennis P. Roy



STATUS OF FOREST TRAIL #367.02 IN WESTON, VT

Meeting with the Weston Selectboard, April 14, 1998

HISTORY:

In 1978 - 79, the U.S. Forest Service was planning a timber sale west of John Spaulding's land in Landgrove and Weston. At that time several alternative access routes to the sale area from Weston Town Highway #28 were reviewed. One location was the old road travelling west from TH #28 near Spaulding's residence. The Town Highway maps for 1978 showed it as a Trail. (Exhibit "A")

On 11/27/79, I called Town Clerk, Gil Spaulding, who verbally stated the old road was a Legal Trail. Chairman of the Selectboard, Jim Convery was at the office at that time and confirmed Gil's statement. This information was passed on to the Manchester Ranger District to be used in their planning process. (Exhibit "B")

Although that route was not used as access for the timber sale, the Forest Service presumed a public right-of-way continued to exist on that location. This is evident on the 1986 topographic map (Weston Quadrangle) which currently displays the old road as Forest Trail #367.02. (Exhibit "C")

ROAD STATUS INFO GATHERED:

Extensive record searching revealed the layout of three town roads and one alteration of a town road in this area between 1807 - 1858. Town Record Book 3, page 293 confirms that as of May 5, 1858 there was a town road on this location 3 rods wide. (Exhibit "D") During further search of Town Record Books 1 - 4 we did not find any formal discontinuance of this road by the Town.

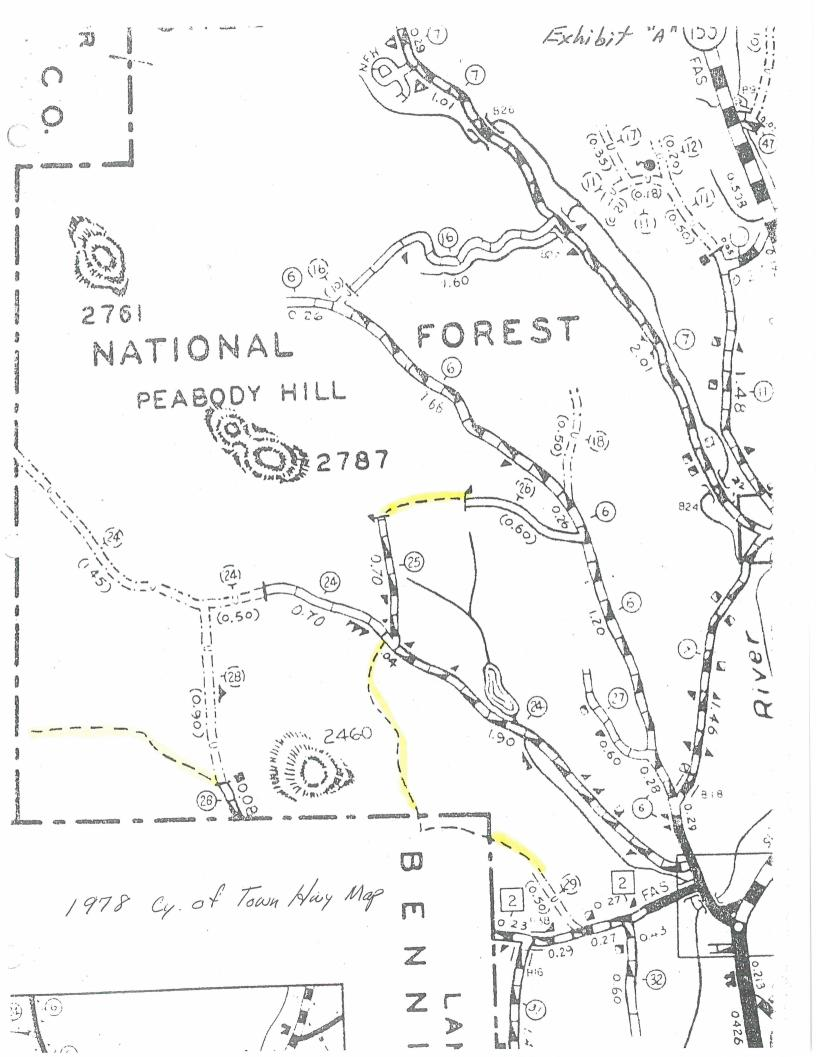
Weston Town Highway Map of 1983 still displayed this road as a Trail. (Exhibit "E") In 1988 the Trail had been removed from the T.H. Map. Because we did not have copies the maps from 1983 - 1988, we're not sure the exact year is was removed. Upon review of the "Selectmen Meeting Book 1982 - 1990" we were unable to find any documented action taken by the Town to formally discontinue the Town Trail status of this road between 1983 - 1988.

PRESENT SITUATION:

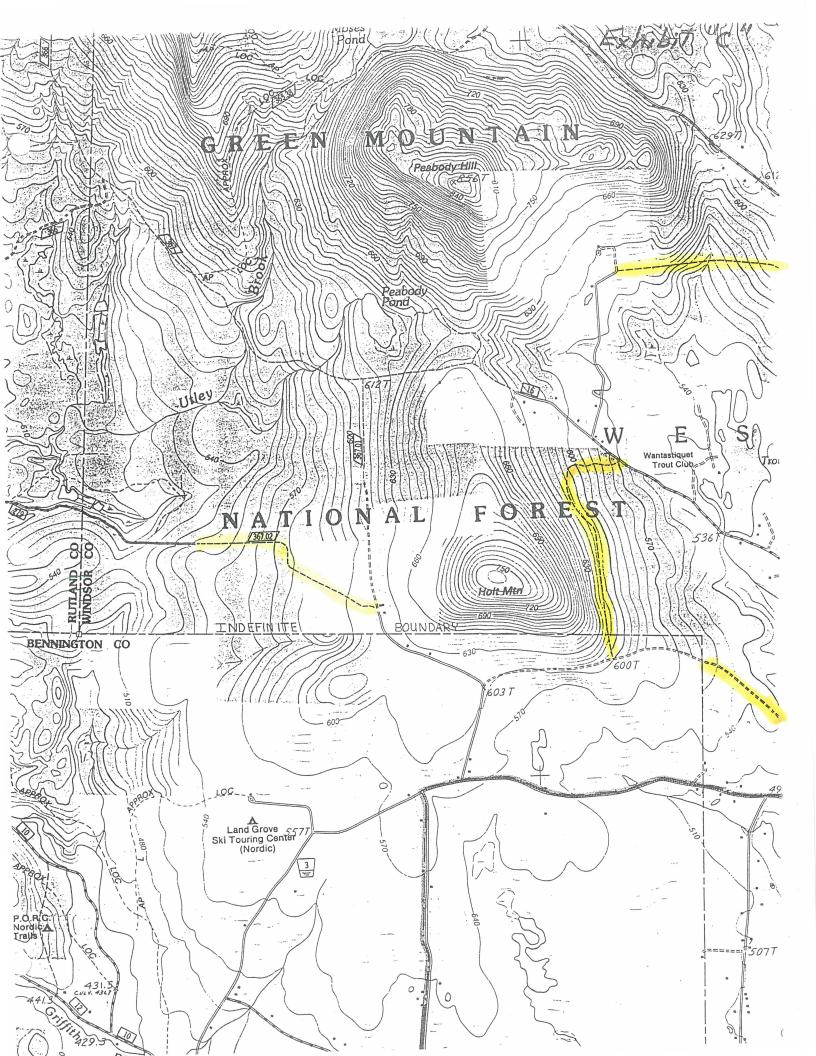
In 1997, I received a call from the Manchester Ranger District requesting the status of this road because it was not shown on the latest Town Highway Maps for Weston. Since the road has been used by the public for several years as a snowmobile trail in the winter, and potentially may be used as a horse trail in the summer, it is necessary to have confirmation from the Selectboard that a public right-of-way still exists.

That's why we're here!

Submitted by Ed Griffith, Lands Forester, U.S. Forest Service.



	U.S. DEPARTMENT OF AGRICULT	
	REFERENCE SLIP	
	Tyselling	Eil.
	100 Tolon	Burt Rd
	ACTION	NOTE AND RETURN
	APPROVAL	PER PHONE CALL
	AS REQUESTED	RECOMMENDATION
	FOR COMMENT	REPLY FOR SIGNATURE OF
	FOR INFORMATION	RETURNED
	INITIALS	SEE ME
	NOTE AND FILE	YOUR SIGNATURE
	TERLARS Called S	il Spanding
	(70. of Wester)	and be said
	the trail goin	g west from
	Sparlding h	ousi was a
	Legal trail us	Public Archa
	Jun Couver	
٠.	d Selectura u	as the and
	continual the	aler (Lesles)
	RA blacell is	Tel him this
	FROM OU	
		•
1	⊅ U.S. G.P.O. 1979-284	-662 FORM AD-314 (8-64)



Town Road Survey - Weston, VT

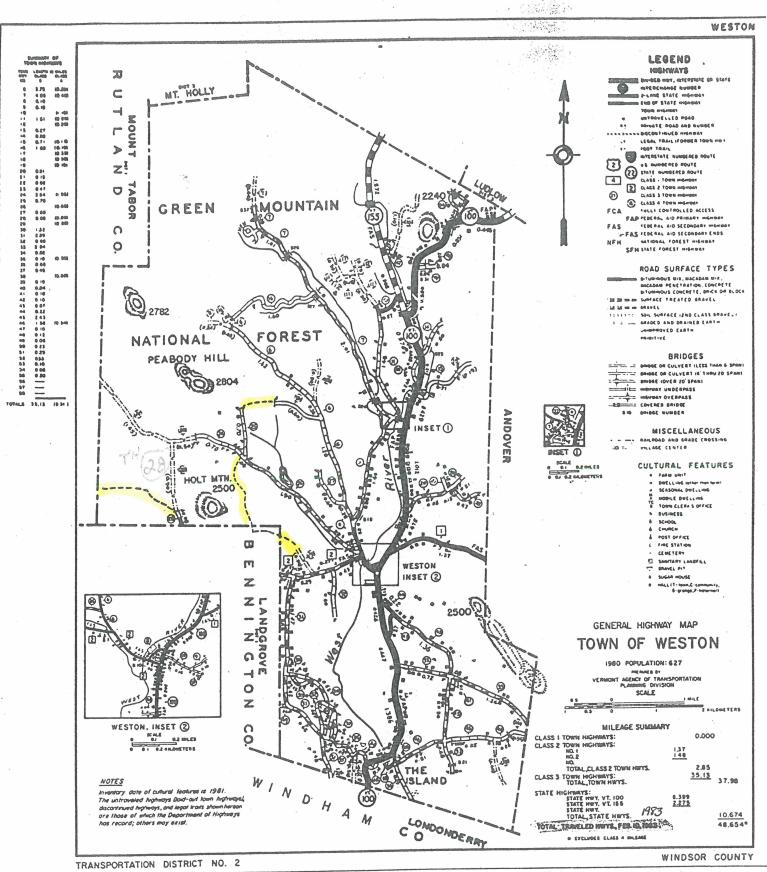
Town Records Book 3, Page 293 dated May 5, 1858

"Alteration of Road near William Campbells

Under direction of the Selectmen of Weston I have this day surveyed another road as follows, Beginning at a point where the middle line of the road leading to the Hillard Mill intersects the road leading from Augustus P. Foster's house to William Campbell's house - thence running S 13° E 7 chains - thence S 3,1/2° E 2, 3/4 chains to where it intersects the road leading from William Campbell's house to the road running by Sumner Rideouts the end of the road."

Joseph C. Fenn, Surveyor

"The foregoing survey is an alteration in the road leading from Augustus P. Fosters by William Campells to the road leading by Sumner Rideouts and is laid three rods wide - one and one half rod each side of the survey - and the old road between the ends of the said survey is from and after the said now laid road is built and open for travel discontinued and made over to the said William Campbell by agreement for full compensation for the damages sustained by him by making said alteration, the petitioners agreeing not to call upon the town to build said road."



(15) 5 13° E 462 (16) 53 E 182

agreed to the state of the state of

. An Italy Andre allows Market

Octevation of Poul near Um Campbells

Gesta Inition of the Delection of Wester & how this stay

surreyed another road as follows, Be at a pt when the middle

live of the road leading to the Hilliard Mill intersects the road

leading from Higuatus P. Foster's house to William Campbelling

house - thence recomming 513° E 7 chains - Thence 53½ E 234

hains to where it intersects the road leading from William Campbelling

house to The road running by Summer Redents The and of the road.

Soseph C. Ferm, Surreyon

The foregains survey is an alteration in the road beding from augustile P. Fosters by Um. Campbells to the road leaking by Summer Rideouts and is laid three rods wide - one rud one had not soul side of the survey - and the old road letteren the ends of the said survey is from and after the said now laid road is built and open for travel descontinued and made over to the said William Campbell by agreement for full compensation for the clamages sustained by him by making said alteration, the pelitionier agreeing not to all upon the

a Tid to Hillards Mill

From Wom Campbellshouse of the road running by Summer Midmits

