DocuSign Envelope ID: 655B8E3F-2D33-4902-A561-545FB9167B22

District3, 4CERTIFICATE OF HIGHWAY MILEAGECertcode1419-0YEAR ENDING FEBRUARY 10, 2023

Received 2/3/2023 VTrans Mapping Section

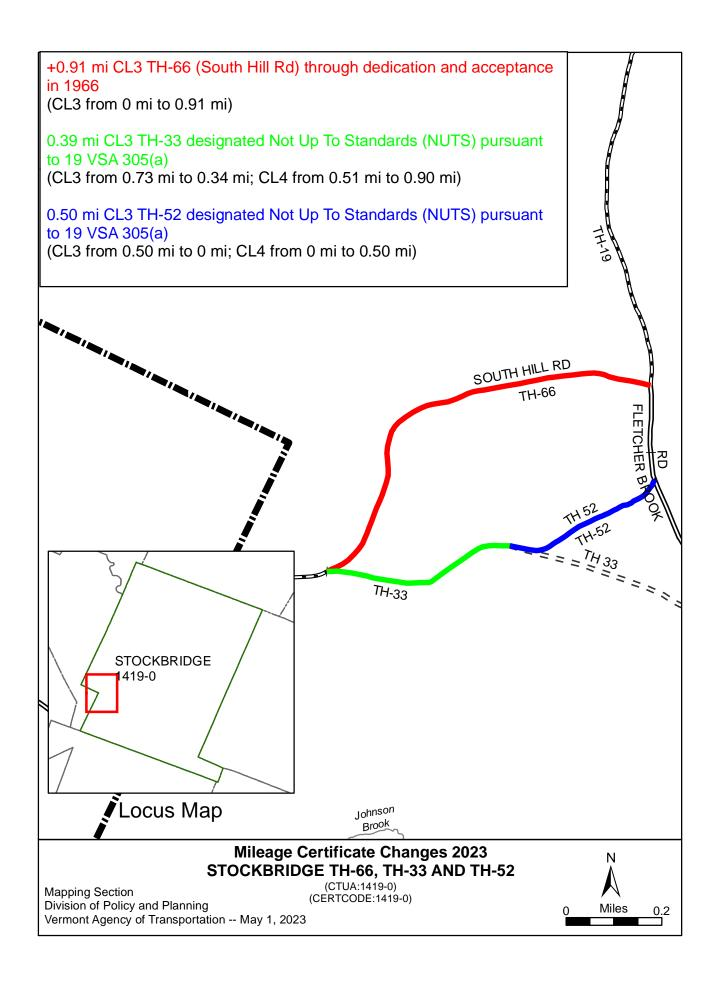
Fill out form, make and file a copy with the Town Clerk, and submit the Mileage Certificate on or before February 20, 2023 to: Vermont Agency of Transportation, Division of Policy, Planning and Intermodal Development, Mapping Section via email to: aot.mileagecertificates@vermont.gov or if necessary via mail to: VTrans PPAID - Mapping Section, 219 North Main Street, Barre VT 05641.

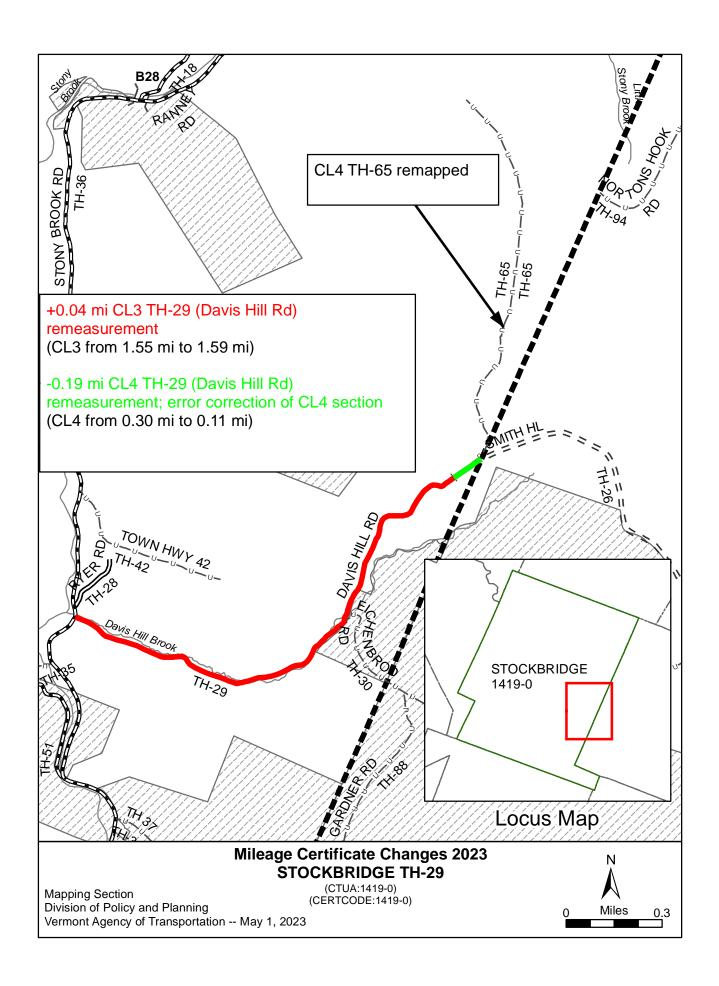
We, the members of the legislative body of STOCKBRIDGE

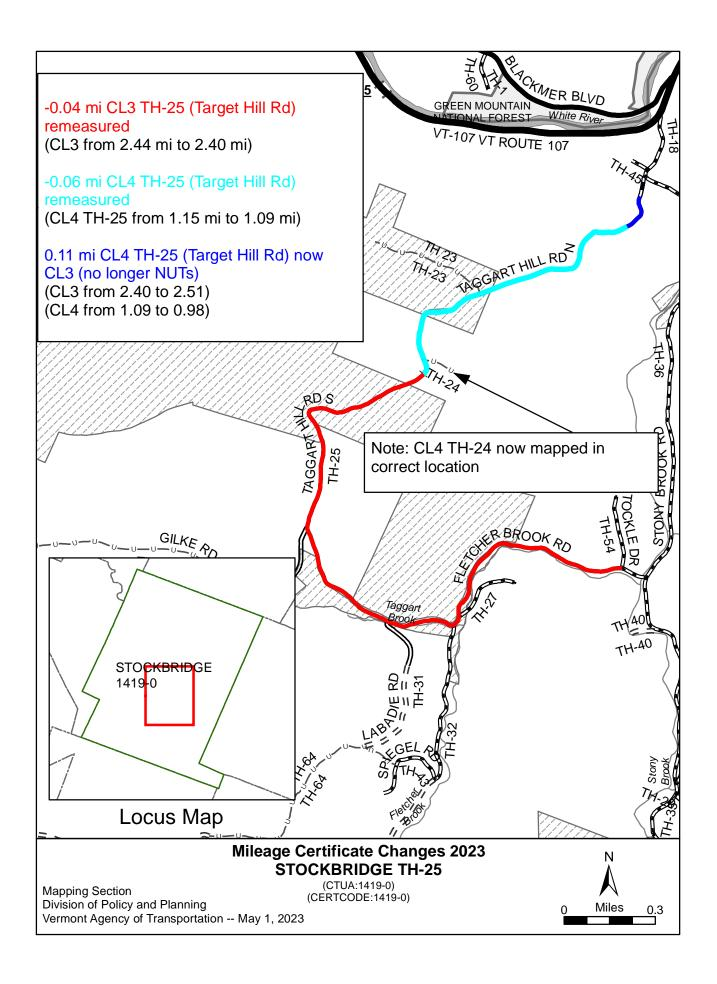
in WINDSOR County

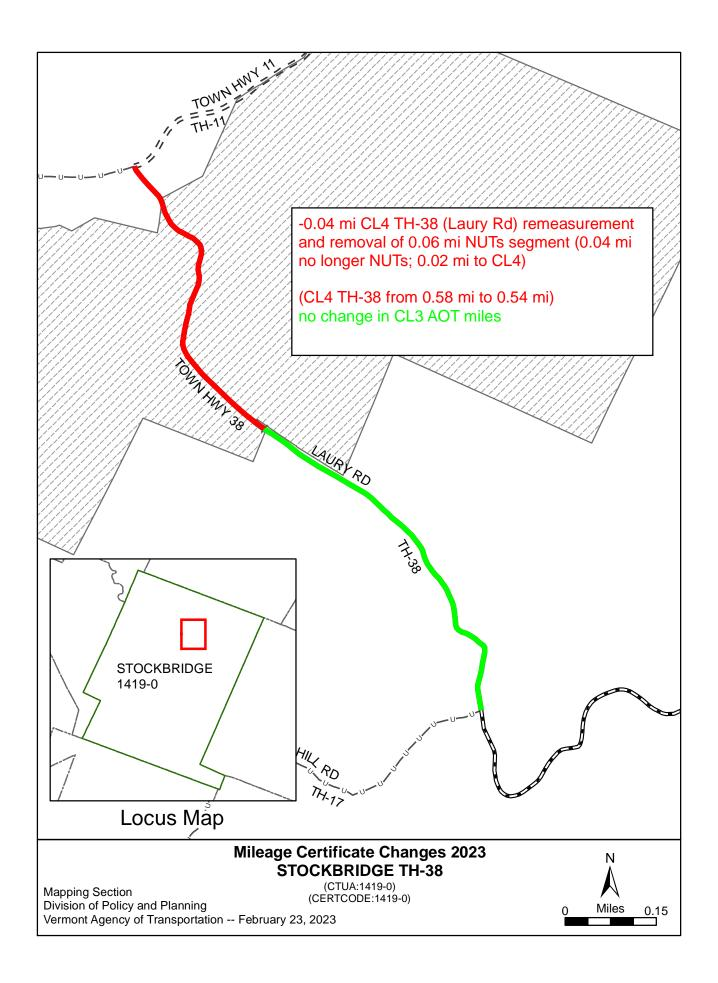
on an oath state that the mileage of highways, according to Vermont Statutes Annotated, Title 19, Section 305, added 1985, is as follows:

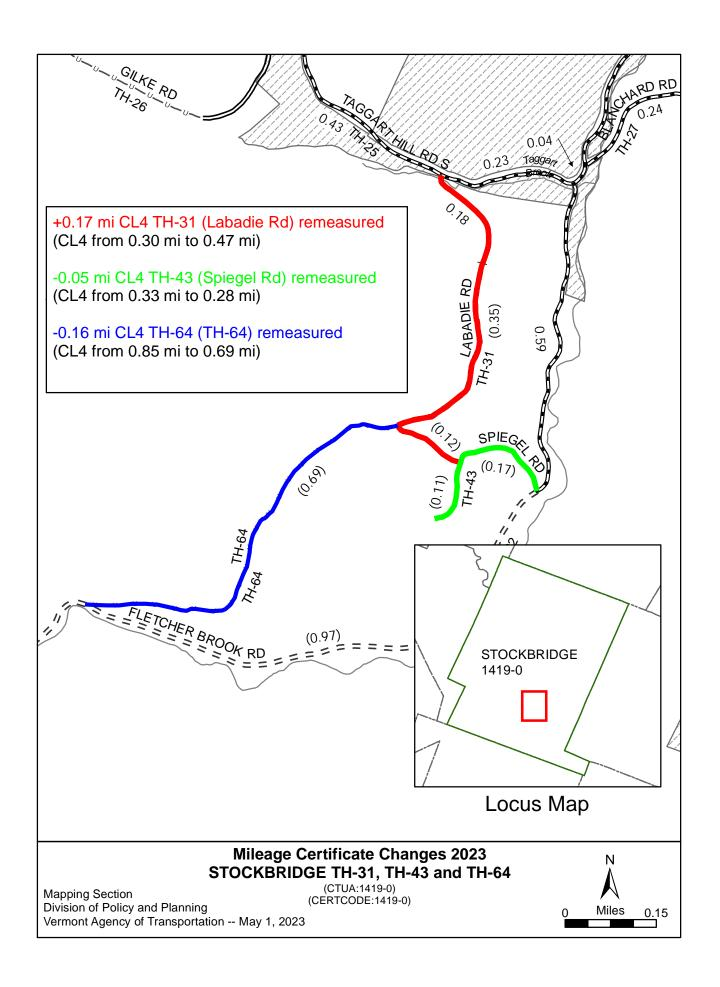
PART I - C	HANGES	TOTALS - Please fill in	and calcu	late totals.					
	wn ghways	Previous Mileage	Added Mileage	Subtracted Mileage		Total		Scenic Tighways	PA
Cla	ass 1	0.000	225.76]	0.000		0.000	
Cla	ass 2	5.120				5.120		0.000	Noting and the
Cla	ass 3	33.40	1.06	-0.89-	0.93	33.57	33.53	0.000	Mileage totals added by
Sta	ate Highwa	y 11.792				11.792		0.000	P. DeAndrea VTrans
To	otal	50.312	1.06	-0.89	0.93	50.482	50.442	0.000	1/19/2023
* Cla	ass 1 Lane	0.000				0.000			Mileage update added by
* Cla	ass 4	25.60	1.06	_0.55_	0.61	-26.11	26.05	0.000	P. DeAndrea VTrans
* Leg	gal Trail	0.00	h se se s			0.00			2/22/2023 per correspondence
* Mile	eage for Cla	ss 1 Lane, Class 4, and Legal Tr	ail classifice	ations are NOT inc	luded in	total.			2/22/2023
remeasurem alignment co -0.19 mi CL4 T +0.04 mi CL3	ent and prrections: TH-29 (Davis TH-29 (Davis	(REMEASURED: Please att) -0.04 mi CL4 TH-38 (Laury +0.17 mi CL4 TH-31 (Labad Hill Rd) -0.05 mi CL4 TH-43 (Spieg Hill Rd) -0.16 mi CL4 TH-64 -0.04 mi CL4 TH-64 -0.04 mi CL4 TH-64 -0.04 mi CL4 TH-64 -0.04 mi	Rd) 0.11 die Rd) (Tag el Rd) now	L mi CL4 TH-25 ggart Hill Rd) v CL3 (no longer NUTS CL4 TH-25 remeasured	0.39 (Stand) 0.50 (Stand	ni CL3 TH-33 di lards (NUTS) pi ni CL3 TH-52 di lards (NUTS) pi	esignated ursuant to esignated ursuant to	Not Up To 19 VSA 305(a)	Note added by P. DeAndrea VTrans 2/23/2023 per
									correspondence 2/22/2023
		HANGES IN MILEAGE: PI	ace an X	in the box and si	gn belo	ow.			
		VRES - PLEASE SIGN.							
Signatures of LeeCem (Selectmen	/ Aldermen/ Trustees:		the	2		_		
Signature of			15		te File	d: _3/3	3/200	23	
	and the second second second	and return it for Transporta	0						
AGENCY O	FTRANS	POdeusigned WN APPROVA	L: Sign	ned copy will be r			lerk.		
APPROVE	D:	Johnathan Croft Representative, Agency of Tru	ansportatio	DAT	<i>TE:</i> 5,	/1/2023			

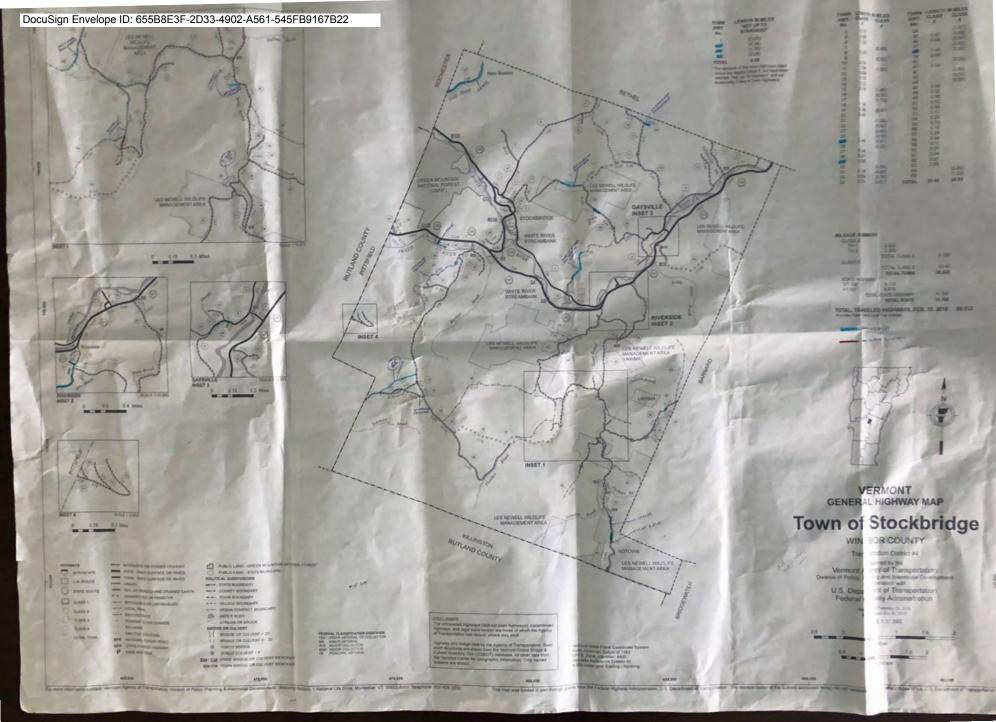












From:Lori ScottTo:DeAndrea, PamCc:RoadsSubject:Stockbridge Highway CertificateDate:Wednesday, February 1, 2023 2:08:18 PM

EXTERNAL SENDER: Do not open attachments or click on links unless you recognize and trust the sender.

Hi Pam,

Attached is a picture of the current map with the corrections. This was discussed at a special Selectboard meeting yesterday. The Board will review and approve the minutes at the standing Selectboard tomorrow evening. I will email you a copy of the signed minutes and the Certificate on Friday.

Have a great week and try to stay warm

Lori

Lori Scott - Town Clerk/Treasurer **Stockbridge Town Office** 1722 VT RTE 100 PO Box 39 Stockbridge VT, 05772 **802-746-8400**

Town Office Hours Closed Monday, Open Tuesday-Thursday 8am-4:30pm and Friday 8am-noon

DISCLAIMER: The Town of Stockbridge does not do legal searches nor bear any responsibility or liability for missing or incorrect information or documents or guarantee this correspondence is up to date or accurate for personal or legal use by others.

Disclosure: This email message, along with any response or reply, is considered a public record and is subject to disclosure under the Vermont Public Records Law 1 V.S.A. §§ 315-320.

Stockbridge Selectboard

January 31, 2023, 1:00PM

Town Office

Present: Lee Ann Isaacson, Mike Ketchum, Kevin Bagley, Lori Scott

Highway Certification Review Meeting

Meeting called to order at 1:00pm

Kevin has been working with VTrans to correct the road classification on the town map.

Changes Reviewed.

Davis Hill – TH 29 Subtracting mileage of .19 of the Not Up to Standards (NUTS) sections. Also adjusting the class 3 mileage by increasing it by .04. That brings you to the current turnaround.

Laury Road – TH 38 subtracting .04 miles of class 4 road. There are no longer any Not Up to Standards sections of Laury Road

Junction of Labadie Road, Spiegel Road, and TH 64 - Adjustment made to correctly map the actual location of the road. Labadie TH 31 Class 4 will increase by .17 miles, Spiegel Road TH 43 Class 4 will decrease by .04 miles. TH64 Class 4 will decrease by .16 miles.

Taggart Hill TH 25 - .11 miles have been upgraded from Not Up to Standards to class 3.

South Hill Road

- TH 33 Class 3 .39 miles designated as NUTS.
- TH 52 Class 3 .5 miles designated at NUTS.
- Through dedication and acceptance, the board added .91 miles of class 3. The new town highway is TH 66. Formally known as Plantation Road. See 1/5/2023 Selectboard minutes.

Lee Ann motioned to accept the changes with a correction of the spelling of Taggart Hill Road on the Highway Mileage Certification Form. Mike seconded and the motion was approved.

Next Steps: These minutes will be approved at the next Selectboard meeting. The Certificate of Highway Mileage will be signed at the 2/2/2023 Selectboard Meeting. Highway Certificate and map will be emailed to Pam DeAndrea at Vtrans.

Adjournment - Mike motioned to adjourn. Lee Ann seconded, and the meeting adjourned at 1:36pm.

Lori Scott-Town Clerk

From: To: Cc: Subject: Date: Attachments:	DeAndrea, Pam Kevin Bagley Lori Scott; selectboard@stockbridgevt.gov TH-25 additional change and TH-24 Wednesday, February 22, 2023 11:42:00 AM TH25 Stockbridge RoadMeasurementsInventory.pdf image002.png
Attachments:	

Good morning Kevin and Lori,

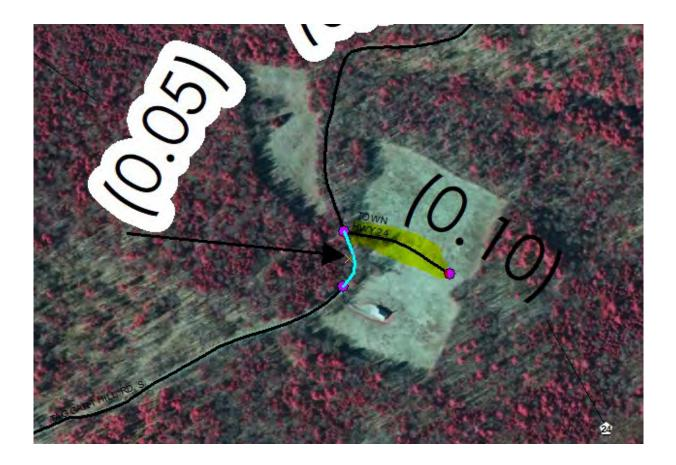
Thank you for speaking with me yesterday Kevin regarding TH-24 and TH-25. Below are the additional changes regarding TH-25 and the mapping change for TH-24 which I can add to the Mileage Certificate before we sing it on our end. I have cc'd the Selectboard so they are aware as well of the changes. I tried to print the map you sent me but it is pretty ineligible at the scale it was scanned. Can you send me the map in the mail?

I realigned and remeasured TH-25 so that it reflected where you indicated the Class 4 section begins (blue highlight below). I also moved TH-24 based on your description of the middle of the field and where I could see it on the LiDAR elevation data and imagery (see yellow below). There will be no mileage changes for TH-24, just a map change. I referred to the attached road inventory to make sure the mileages matched well with the inventory.

I realigned and remeasured the rest of TH-25 based on imagery and LiDAR elevation data and recalculated the AOT miles based on the more accurate alignment. I also updated the break of Class 4 NUTS and Class 3 on the northern end of TH-25 based on Class 4 beginning at the driveway to the house (see 2nd image below, blue highlight and yellow highlight for driveway).

Let me know if these changes look accurate.

Based on these changes, the additional mileage adjustments for TH-25 based on the more accurate alignment is as follows: -0.04 mi CL3 -0.06 mi CL4





- I - - - -

Thank you so much again for your help!

Pam

Pamela DeAndrea | AOT GIS Professional III Policy, Planning & Research Bureau – Mapping Section Policy, Planning & Intermodal Development Division Vermont Agency of Transportation 219 North Main Street | Barre, VT 05641 802-793-7555 phone | pam.deandrea@vermont.gov http://vtrans.vermont.gov



From:	Town Clerk			
То:	DeAndrea, Pam; Roads			
Subject:	Stockbridge Town Roads			
Date:	Wednesday, January 25, 2023 5:02:49 PM			
Attachments:	Stockbridge ROW South Hill Analysis.xlsx			
	MX-M2651 20230125 175105.pdf			
	MX-M2651 20230125 175018.pdf			

EXTERNAL SENDER: Do not open attachments or click on links unless you recognize and trust the sender.

Hi Pam,

Making good progress, but before I go any further, I wanted you to take a look at where the data. Kevin and I reviewed this afternoon.

Attached are two maps.

- 1. Tax map showing the road that the crew currently maintains as a class 3.
- 2. Survey map for Paul Albertazzi. The Albertazzi's purchased their current parcel from Fellows, it is a poor copy, but I'm sure we can get something better picture. This map shows the ROW at the Kay property and what Albertazzi purchased from Fellows. It matches right up with the town tax map.

I've also attached a spreadsheet showing a good number of the current parcel owners and the deed trail leading back to Fellows on both sides of the road after the ROW just before the current Kay property

I may be working from home tomorrow so email me when you might have a minute to talk.

Have a great evening.

Lori

Lori Scott - Town Clerk/Treasurer **Stockbridge Town Office** 1722 VT RTE 100 PO Box 39 Stockbridge VT, 05772 **802-746-8400**

Town Office Hours

Closed Monday, Open Tuesday-Thursday 8am-4:30pm and Friday 8am-noon

DISCLAIMER: The Town of Stockbridge does not do legal searches nor bear any responsibility or liability for missing or incorrect information or documents or guarantee this correspondence is up to date or accurate for personal or legal use by others.

Disclosure: This email message, along with any response or reply, is considered a public record and is subject to disclosure under the Vermont Public Records Law 1 V.S.A. §§ 315-320.

From:	Kevin Bagley
То:	DeAndrea, Pam
Subject:	RE: TH-38 break of CL3 and CL4; NUTs?
Date:	Tuesday, January 10, 2023 9:37:41 AM
Attachments:	image002.png

EXTERNAL SENDER: Do not open attachments or click on links unless you recognize and trust the sender.

Pam, I checked the class 3 mileage on Laury Road TH 38 The class 3 is the 1.46 and ends at the location that we turn around at the driveway that you have below. The turnaround has culvert #23 in the turnaround in our culvert inventory. I put a note in comment 1 this morning saying it is at the end of the class 3.

Kevin

From: DeAndrea, Pam <Pam.DeAndrea@vermont.gov>
Sent: Monday, December 19, 2022 10:27 AM
To: Kevin Bagley <Kevin.Bagley@stockbridgevt.gov>
Cc: AOT - Mileage Certificates <AOT.MileageCertificates@vermont.gov>
Subject: TH-38 break of CL3 and CL4; NUTs?

Good morning Kevin,

I looked into the remaining "NUTs" mileage of TH-38 (Laury Rd). The total road mileage that we have for TH-38, which dates back to the 70s is 2.04 miles. The inventory from 1990 (attached) indicates the road becomes AWD at 1.46 miles from the intersection of TH-5. It looks perhaps that based on the inventory, that when the Class 4 portion of the road was brought back up to Class 3 standards, the mileage of 0.49 miles was used. In 1991, 0.49 miles was removed from NUTs and put back to Class 3 mileage. This left 0.06 miles remaining NUTs (yellow line in image below), since 0.55 miles was designated as NUTs in 1982.

In order for us to determine that there is no longer any Class 3 mileage on TH-38 not up to standards, we really need to know a landmark where the original Class 3 and Class 4 break was and a landmark to where the town is currently maintaining the road to Class 3 standards. We have some clues, but nothing concrete. For instance, we have the line of where the conserved land parcel begins (hatched area in image below) and we have some information on a parcel where there was a wastewater permit back in 2017 (blue highlighted parcel below with a yellow highlighted access). Does the town maintain to Class 3 standards up to the driveway for this parcel? Since these lines are not surveys, we can't use them as a distinct landmarks, but if you can provide us some evidence of landmarks where you maintain to Class 3 standards, we can perhaps adjust where the NUTs is or not located on TH-38.



Feel free to give me a call to discuss.

Thanks!

Pam

Pamela DeAndrea (she/her) | AOT GIS Professional III, Mapping Section
Vermont Agency of Transportation
219 North Main Street | Barre, VT 05641
802-793-7555 | pam.deandrea@vermont.gov



From:	DeAndrea, Pam
To:	Kevin Bagley
Subject:	RE: Historic documents TH-33 and TH-52
Date:	Tuesday, December 13, 2022 4:27:00 PM
Attachments:	image002.png
	image003.png
	image001.png

Hi Kevin,

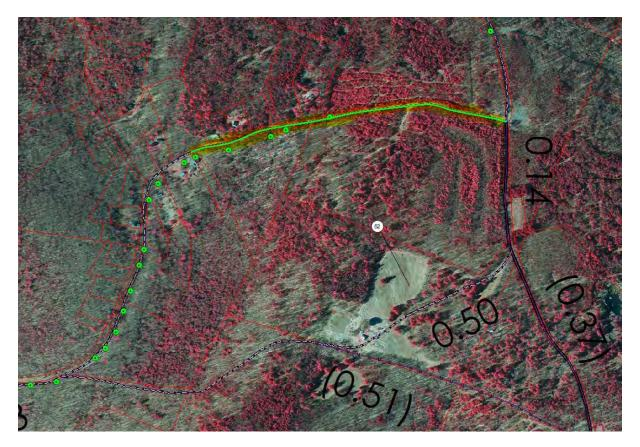
I added the road with the surveying information from 1966 we had and it only covered about half of the road. But it followed exactly where you thought it would. See the green highlighted line below. The survey shows the intersection of TH-33 right at the end of it. But that is supposed to be further south as you said. There is a road on the USGS topo map (see yellow highlight) and perhaps the intersection of TH-33 was confused to be there and not further south when the survey was done. I am not sure. See the second image below.

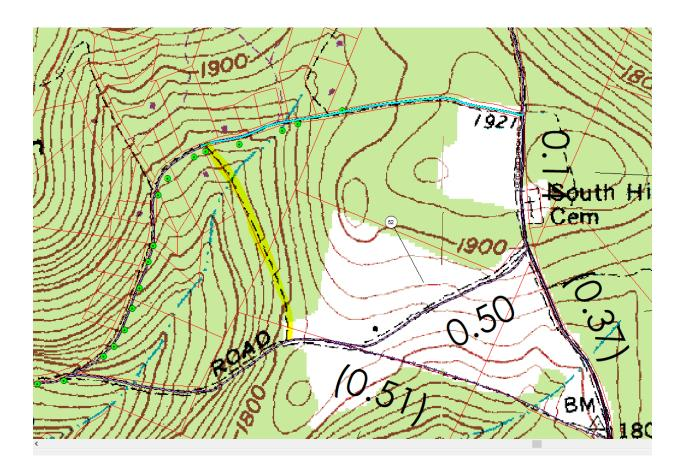
I also figured out that the mileage for TH-19 that was on the 2016 map was not correct. It totaled 0.51 miles (0.14 + 0.37), but what I have below is more accurate.

To answer your questions, I still need more information to complete the road. I would need the rest of the survey if the Town has it somewhere as we do not have it here at our office. That maybe explains why Sarah didn't finish it.

I also still wonder if that driveway where we currently have TH-52 ever a town road and where the survey information for that is if it was.

If we would be able to get all of the correct information for the northern part of South Hill Road, add it as a class 3 then I would really suggest the Town go through the reclassification process for the unmaintained class 3 portion of TH-33 so as not to be getting class 3 funding for both Class 3 roads. If what we are calling TH-52 is only used as a driveway, it may make sense for the town to discontinue that road.





Thanks!

Pam

Pamela DeAndrea | AOT GIS Professional III Policy, Planning & Research Bureau – Mapping Section Policy, Planning & Intermodal Development Division Vermont Agency of Transportation 219 North Main Street | Barre, VT 05641 802-793-7555 phone | pam.deandrea@vermont.gov http://vtrans.vermont.gov



From: Kevin Bagley <Kevin.Bagley@stockbridgevt.gov> Sent: Tuesday, December 13, 2022 2:25 PM To: DeAndrea, Pam <Pam.DeAndrea@vermont.gov> Subject: RE: Historic documents TH-33 and TH-52

EXTERNAL SENDER: Do not open attachments or click on links unless you recognize and trust the sender.

Pam yes that is the road. Are you able to add it with the info you have? We will then have to change the class on the others?

Thank you.

Kevin

From: DeAndrea, Pam <<u>Pam.DeAndrea@vermont.gov</u>> Sent: Tuesday, December 13, 2022 2:05 PM To: Kevin Bagley <<u>Kevin.Bagley@stockbridgevt.gov</u>> Subject: Historic documents TH-33 and TH-52

Hi Kevin,

Attached please find some documents relating to where that the added highway would have been added in 1966. I also found some survey documents with it but they are too large to scan. I will run a traverse from the bearings on the documents and see where the road comes out. It looks like there was a road called "Plantation Road" deeded to the Town back in 1966 from International Paper Company, Frank Bump and Albert Kivisto, and N. and John Fellows. I have attached those deeds here. We received a letter from the Town and some parcel maps with the letter (also attached) along with these deeds.

I have also attached the 1967 Mileage Certificate, the Certificate of Completing and Opening Highway, and associated sketch map. I think this is all referring to the now TH-52 even though it is named TH-19A on the documentation based on the map. That would make sense then the next Town Highway map we see that on is the 1971 one.

I will let you know whether the road described in the deeds and in the survey matches.

Best,

Pam

Pamela DeAndrea | AOT GIS Professional III Policy, Planning & Research Bureau – Mapping Section Policy, Planning & Intermodal Development Division Vermont Agency of Transportation 219 North Main Street | Barre, VT 05641 802-793-7555 phone | pam.deandrea@vermont.gov http://vtrans.vermont.gov



From:	DeAndrea. Pam			
To:	Kevin Bagley			
Subject:	RE: Stockbridge TH-33 and TH-52			
Date:	Tuesday, December 13, 2022 10:10:00 AM			
	3.			
Attachments:	TH52 Cert 1977.pdf			
	image012.png			
	image013.png			
	image014.png			
	image015.png			
	image016.png			
	image018.png			
	image019.png			
	image020.png			
	image021.png			
	image022.png			
	image023.png			
	TH52_Cert_1982.pdf			
	TH52_Stockbridge_RoadMeasurementsInventory.pdf			
	TH52 Stockbridge RecordOfMileageChanges.pdf			
	TH33and52_1967_1977_Stockbridge_RMC.pdf			
	TH33 Stockbridge RoadMeasurementsInventory.pdf			
	SurveyPages SouthHillRd.pdf			
	Stockbridge Act63 Cert 1974.pdf			
	Stuckbridge Actos Cert 1974.pdf			

Hi again Kevin,

Thank you for our conversation this morning. We will get this all sorted out. I wanted to forward you the documentation we have here at VTrans regarding TH-33 and TH-52. This includes the 1974 Certificate and Act63 list of roads, Mileage Certificates from 1977 and 1982 to show the reclassifications, the Road inventories from 1990, VTrans record of mileage changes, and survey information for TH-33.

You can send anything that Laurie may find my way and I will look through our documentation here as well. In terms of the renumbering, if you could perhaps make a list in an email of what you would like to have renumbered and I can run that by Johnathan to see what may make sense. I will also look at the mileage for TH-19 and let you know what I figure out.

Thank you again for your help on all this!

Best,

Pam

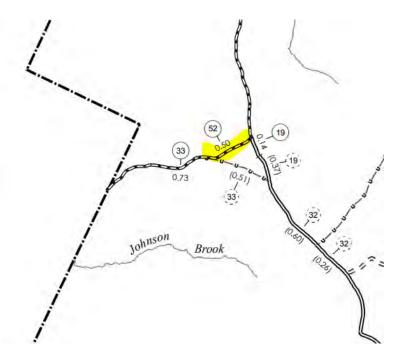
Pamela DeAndrea | AOT GIS Professional III Policy, Planning & Research Bureau – Mapping Section Policy, Planning & Intermodal Development Division Vermont Agency of Transportation 219 North Main Street | Barre, VT 05641 802-793-7555 phone | pam.deandrea@vermont.gov http://vtrans.vermont.gov



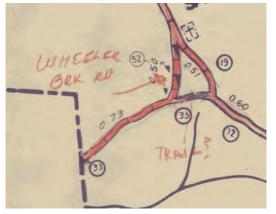
From: DeAndrea, Pam
Sent: Monday, December 12, 2022 11:15 AM
To: Kevin Bagley <Kevin.Bagley@stockbridgevt.gov>
Subject: Stockbridge TH-33 and TH-52

Good morning Kevin,

I worked through TH-33 and TH-52. The way that the two roads are currently mapped on our Town Highway map matches what we have in historical documentation. See excerpt from the Town Highway map below. The highlighted section of TH-52 in the following image was added in 1971. You can see the addition on the second image, which shows it intersecting with TH-19 right by the cemetery, which is close to where it intersects now. Was this added in the correct location?



From 1971 TH Map:

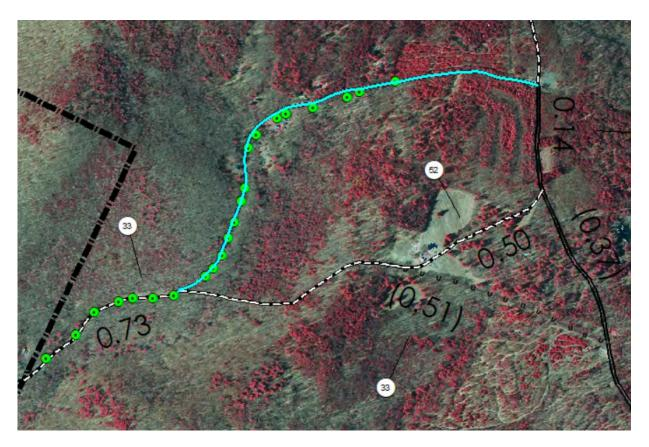


If you look at the historic Beers atlas in the image below, you can see TH-33 highlighted in yellow at 379 rods = 1.18 miles and matches our mileage of TH-33 pretty well (1.24 miles). I was able to find the original laying out documentation for this road and the traverse matches the shape of the road rather well.

A Chan GEggleston. Cemetery * MrsDickerm Ingham School H Sawye Echandler 11 SHolland *RLazelle*

I think the road you were referring to when discussing TH-52 during our phone conversation may be the road highlighted in blue in the image below, which we do not have on our Town Highway map yet. It's length to the intersection of TH-33 is just under 1 mile, which matches with what you were saying that the length of TH-52 to the intersection of TH-33 should be. I also brought in points from the culvert inventory data (from 2014) which are shown by the green points. It looks like the town is maintaining those culverts on the blue highlighted road. I looked at the MRGP data and that is recorded on the roads that are currently mapped as TH-33 and TH-52 on the Town Highway map.

We do not have any documentation of this blue highlighted road being added at any point in time. If this is a Town Highway that the town maintains, we would need the laying out records or documentation of dedication and acceptance. We can add this road to the 2023 Mileage Certificate and the Town Highway map if we get the proper documentation that we never received per Vermont Title 19, Chapter 7: https://legislature.vermont.gov/statutes/chapter/19/007.



Something else of interest is that the 0.50 miles of TH-52 went through reclassification in 1977 (CL3 to CL4) and in 1982 (CL4 to CL3). I wonder if this was meant to be the highlighted blue road? The current TH-52 does not look like Class 3 at all and should probably be reclassified if it is in the correct location. If the Town does not maintain this road, we would make it NUTs until it is either brought up to Class 3 standards or reclassified to Class 4. Per the Act 63 listing of roads that VTrans received from the Town, which occurred in 1974, TH-33 was listed as 0.73 Class 3 and 0.51 Class 4. TH-52 was listed as 0.50 Class 3. This matches the mileage that we currently have mapped.

Whatever light you could shed on this road or documentation that the Town may have including any surveys, notices of public hearings, notices to landowners, deeds, and acceptance of new highway miles per selectboard decision would be greatly appreciated.

Thank you so much and please feel free to call me to discuss or with any questions!

Pam

Pamela DeAndrea (she/her) | AOT GIS Professional III, Mapping Section Vermont Agency of Transportation 219 North Main Street | Barre, VT 05641 802-793-7555 | pam.deandrea@vermont.gov



From: Kevin Bagley <<u>Kevin.Bagley@stockbridgevt.gov</u>>
Sent: Friday, December 9, 2022 8:23 AM
To: DeAndrea, Pam <<u>Pam.DeAndrea@vermont.gov</u>>
Subject: RE: Stockbridge TH-29 updates

EXTERNAL SENDER: Do not open attachments or click on links unless you recognize and trust the sender.

Pam yes, they look good and correct.

Let me know when you get a chance to look at the others.

Thank You Kevin

From: DeAndrea, Pam <<u>Pam.DeAndrea@vermont.gov</u>>
Sent: Tuesday, December 6, 2022 11:44 AM
To: Kevin Bagley <<u>Kevin.Bagley@stockbridgevt.gov</u>>
Cc: AOT - Mileage Certificates <<u>AOT.MileageCertificates@vermont.gov</u>>
Subject: Stockbridge TH-29 updates

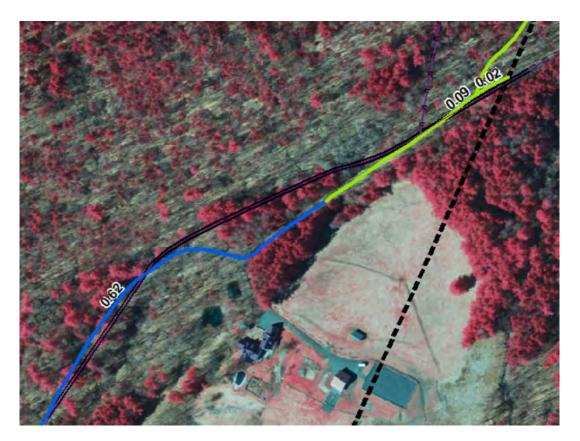
Hi again Kevin,

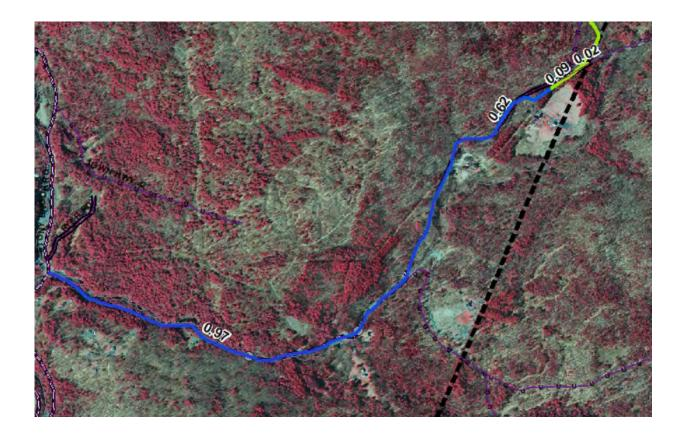
Thank you so much for speaking with me today and helping to update the Class 3 and Class 4 mileage for TH-29. Below are images that represent the CL3 (blue) and CL4 (yellow) sections for TH-29. The updated CL4 mileage, which is currently NUTs for CL3, is 0.11 miles and the CL3 mileage for TH-29 is 1.59 miles for a total of 1.70 miles.

If you could confirm the acceptance of this change along with the change in the intersection and alignment for TH-65, that would be great. I will be sending you other updates we discussed in subsequent emails.

Thank you!

Pam





Pamela DeAndrea (she/her) | AOT GIS Professional III, Mapping SectionVermont Agency of Transportation219 North Main Street | Barre, VT 05641802-793-7555 | pam.deandrea@vermont.gov



From: DeAndrea, Pam
Sent: Tuesday, December 6, 2022 9:26 AM
To: kevin.bagley@stockbridgevt.gov
Cc: AOT - Mileage Certificates <<u>AOT.MileageCertificates@vermont.gov</u>>
Subject: FW: Stockbridge TH-29 updates

Hi again Kevin,

I need to clarify something for TH-29 and also ask a question. We had the Class 4 portion as NUTS. Is it still not up to Class 3 standards? If so, does the Town have any plan to reclassify that portion to Class 4 or bring it up to Class 3 standards?

I also let you know that I inadvertently made an addition error. I told you the new total AOT miles for TH-29 should be 1.69 mi but it should be **1.70 mi**, with **1.55 Class 3** miles and **0.15 Class 4** (NUTs) miles.

Thank you!

Pam

Pamela DeAndrea (she/her) | AOT GIS Professional III, Mapping Section Vermont Agency of Transportation 219 North Main Street | Barre, VT 05641 802-793-7555 | pam.deandrea@vermont.gov



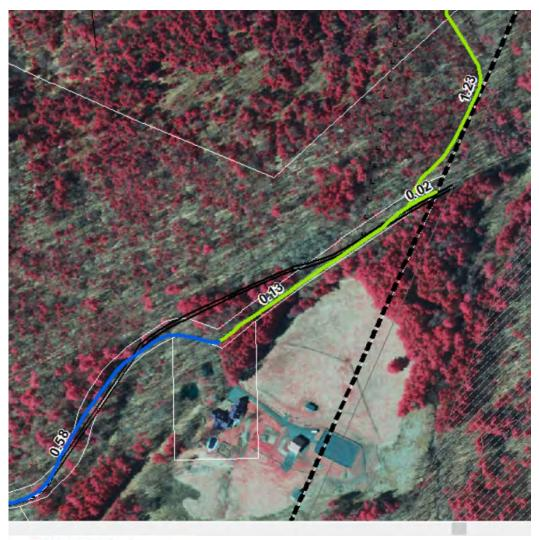
From: DeAndrea, Pam
Sent: Thursday, December 1, 2022 3:34 PM
To: kevin.bagley@stockbridgevt.gov
Cc: AOT - Mileage Certificates <<u>AOT.MileageCertificates@vermont.gov</u>>; Croft, Johnathan
<<u>Johnathan.Croft@vermont.gov</u>>
Subject: Stockbridge TH-29 updates

Good afternoon Kevin,

Johnathan Croft filled me in on some of the issues with Town Highways in Stockbridge and I am happy to help out with this effort. I looked into TH-29 and you are correct that the alignment and mileage do not match up with what is currently on the Town Highway Map. I did some re-measurement using improved satellite imagery and elevation data (LiDAR) along with looking through old documents and came up with the following alignment and classification for TH-29 (see image below). I also was able to update the intersection of TH-29 and TH-65 is located and altered the alignment as best I could using the LiDAR data. You can see the old alignment of TH-65 noted with the "u" symbology and TH-29 with the double black line.

We also were able to update the town boundary with Barnard which was off as you can tell with the parcel lines (white) and old boundary (dashed black line).

Another correction was where the change from CL3 to CL4 is located. I moved it to be at the last house on the road, which is what was referenced in the attached inventory.



Discontinued Road
 Town Highway Class 3
 Town Highway Class 4

I looked at the historic Beers map (see image below) and the Rod measurement for TH-29 was 542 = 1.69 miles. When I recalculated the mileage after redoing the alignment, I got 1.70 miles! So, I believe we a have a good measurement as was originally laid out in the town.



I also think there may have been a calculation error in mileage when the intersection with TH-30 was updated in the 1980s. Mileage northeast of the intersection was updated but not adjusted southwest of the intersection most likely leading to an error in the total mileage for TH-29. When I update the total AOT mileage for TH-29, I get 1.69 miles. Let me know if you agree with the corrected alignments for TH-29 and TH-65 based on the following image in blue (Class 3) and yellow (Class 4). If you agree with the updated mileages for TH-29 of Class 3 = 1.54 mi and Class 4 = 0.15 mi (total = 1.69 mi), I can add this to the 2023 Mileage Certificate and update the Town Highway Map in 2023. Even though I changed the alignment for TH-65, the mileage did not change very much so that can stay at 1.23 miles.



Thank you so much for bringing this to our attention!

Pam

Pamela DeAndrea (she/her) | AOT GIS Professional III, Mapping SectionVermont Agency of Transportation219 North Main Street | Barre, VT 05641802-793-7555 | pam.deandrea@vermont.gov



Kevin Bagley
DeAndrea, Pam
RE: TH-31, TH-43 and TH-64
Tuesday, January 10, 2023 11:12:17 AM
image003.png
image004.png

EXTERNAL SENDER: Do not open attachments or click on links unless you recognize and trust the sender. Pam, that looks good I think we have it right.

Thank You Kevin

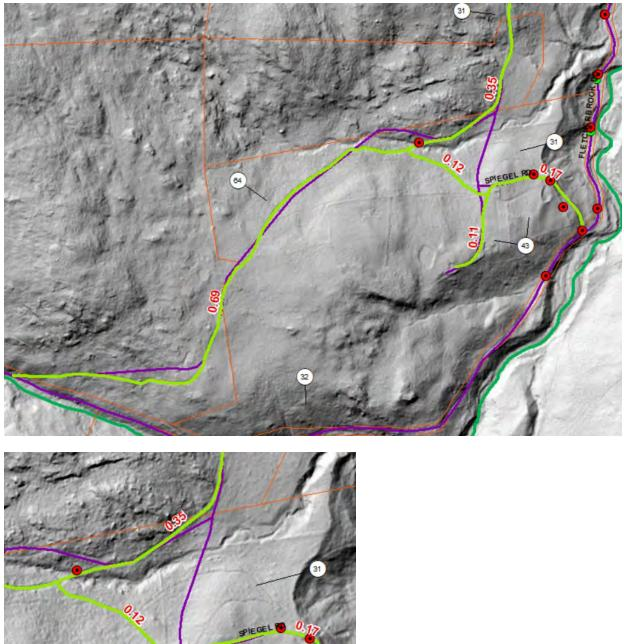
From: DeAndrea, Pam <Pam.DeAndrea@vermont.gov> Sent: Tuesday, January 10, 2023 10:21 AM To: Kevin Bagley <Kevin.Bagley@stockbridgevt.gov> Subject: TH-31, TH-43 and TH-64

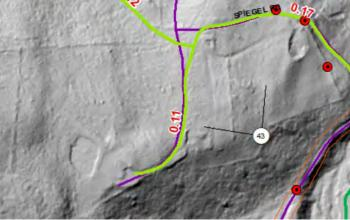
Hi Kevin,

I worked through a remeasure update of TH-31, TH-64 and TH-43. The first image is a zoomed out image and the second is zoomed into TH-43 and the intersection. The purple is the old road geometry and the green is the new geometry. The red dots are the culverts I downloaded today from VTculverts. I brought in that last map you suggested and lined it all up as best I could and used the LiDAR as my guide for where the roads should be. I also used a couple of maps that were in the Certificate packet from 2009 (attached) and the one you mentioned that was at the end of the packet. Look over this and see if it looks correct and we can make the remeasuring updates. The numbers in red would be the AOT mileage updates.

If this looks correct, we can update the mileage for each road as follows:

Class 4 TH-31: from 0.30 miles to 0.47 miles Class 4 TH-43: from 0.33 miles to 0.28 miles Class 4 TH-64: from 0.85 miles to 0.69 miles





Thank you so much for your help!

Pamela DeAndrea (she/her)| AOT GIS Professional III, Mapping SectionVermont Agency of Transportation219 North Main Street | Barre, VT 05641802-793-7555 | pam.deandrea@vermont.gov



From:	Kevin Bagley
To:	DeAndrea, Pam
Subject:	RE: Stockbridge TH-64
Date:	Friday, January 6, 2023 8:09:52 AM
Attachments:	image001.png
	image002.png
	image004.png
	image005.png

EXTERNAL SENDER: Do not open attachments or click on links unless you recognize and trust the sender.

Pam, I left you a voicemail yesterday, If you go to the last map on the link you sent me it clearly shows how the intersection is. That is how the TH map needs to be changed to.

Thank You Kevin

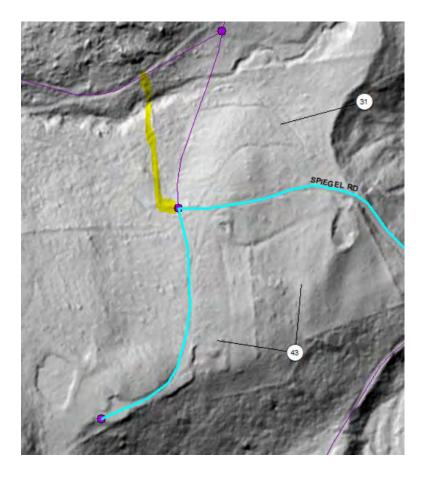
From: DeAndrea, Pam <Pam.DeAndrea@vermont.gov> Sent: Thursday, January 5, 2023 3:11 PM To: Kevin Bagley <Kevin.Bagley@stockbridgevt.gov> Subject: RE: Stockbridge TH-64

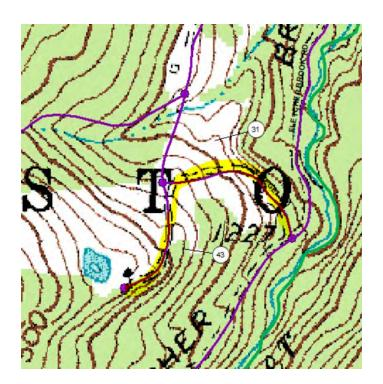
Hi Kevin,

In terms of TH-64, it was added in 2009 as Town Highways not currently on map. You can access the Mileage Certificate and supporting documentation from 2009 via this link:

https://maps.vtrans.vermont.gov/Maps/Publications/MileageCertificates/ArchivedMileageCertificates/WINDSOR_Co/STOCKBRIDGE/ STOCKBRIDGE_MILEAGECERT_2009_C_OCR.PDF

The intersection of TH-43 and TH-31 follow the LiDAR relatively well best up to the intersection (see blue line and the yellow highlight on second topo map image below), but TH-31 may trend more to the west after that following what I see on the LiDAR (see yellow highlight on LiDAR in first image). I would need to find old surveys again for anything definitive.





Thanks,

Pam

 Pamela DeAndrea (she/her) | AOT GIS Professional III, Mapping Section

 Vermont Agency of Transportation

 219 North Main Street | Barre, VT 05641

 802-793-7555 | pam.deandrea@vermont.gov



From: Kevin Bagley <<u>Kevin.Bagley@stockbridgevt.gov</u>> Sent: Thursday, January 5, 2023 6:28 AM To: DeAndrea, Pam <<u>Pam.DeAndrea@vermont.gov</u>> Subject: RE: Stockbridge TH-40

EXTERNAL SENDER: Do not open attachments or click on links unless you recognize and trust the sender.

Pam, the 1986 TH map I have here at the garage shows TH40 in the correct location. Do you know why it was moved we have no other info on it.

The 1986 map also shows the correct layout for TH 43 and 31 intersection. I believe that TH 64 was added as an ancient road?

Kevin

From: DeAndrea, Pam < Pam.DeAndrea@vermont.gov>

Sent: Friday, December 16, 2022 11:29 AM

To: Kevin Bagley <<u>Kevin.Bagley@stockbridgevt.gov</u>>

Cc: AOT - Mileage Certificates <<u>AOT.MileageCertificates@vermont.gov</u>>; Croft, Johnathan <<u>Johnathan.Croft@vermont.gov</u>> **Subject:** RE: Stockbridge TH-40

Hi Kevin,

I could not find any specific documents to the original laying out or location for TH-40. The inventory from 1990 just indicates it as

From:	Kevin Bagley
To:	DeAndrea, Pam
Subject:	RE: Stockbridge TH-40
Date:	Monday, January 9, 2023 2:52:35 PM
Attachments:	image003.png
	image004.png
	image008.png
	image010.png
	image011.png

EXTERNAL SENDER: Do not open attachments or click on links unless you recognize and trust the sender.

Pam, I checked, and TH 40 is at .20 miles past TH25 on TH 36 and is located as you had shown in the first picture you sent below. I would also change it from untraveled to primitive.

Thanks Kevin

From: DeAndrea, Pam <Pam.DeAndrea@vermont.gov>
Sent: Thursday, January 5, 2023 9:17 AM
To: Kevin Bagley <Kevin.Bagley@stockbridgevt.gov>
Cc: Alley, Kerry <Kerry.Alley@vermont.gov>; Croft, Johnathan <Johnathan.Croft@vermont.gov>
Subject: RE: Stockbridge TH-40

Hi Kevin,

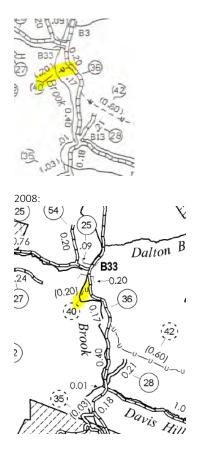
Yes I can see on the 1986 map that the house is actually north of the road and not south of it like we have it (see below). What is strange is that prior to 1986, it was mapped with the house south of the road. Unfortunately, after 1994 we didn't put buildings on the maps so we can't really use that as a reference as to why it may have changed and I am having a difficult time really seeing the difference based only on the river and the road geometry after that time. Looks like it may have changed in 1994 and then you can really tell that it did in 2008 where the river was mapped much better and you can see the road is like it is on the current map. I went through the mileage certificates from the late 80s through 2008 and could not find anything referencing TH-40. I will ask other folks here at VTrans if they can recall why this may have changed but I do not have any documentation to support it. Someone may have just updated it based on imagery or something like that. If you could find the original laying out of the road if it wasn't destroyed during Irene, that would be very helpful.

Thanks!

1986:







Pam

Pamela DeAndrea (she/her) | AOT GIS Professional III, Mapping Section Vermont Agency of Transportation 219 North Main Street | Barre, VT 05641 802-793-7555 | pam.deandrea@vermont.gov



From: Kevin Bagley <<u>Kevin.Bagley@stockbridgevt.gov</u>> Sent: Thursday, January 5, 2023 6:28 AM To: DeAndrea, Pam <<u>Pam.DeAndrea@vermont.gov</u>> Subject: RE: Stockbridge TH-40

EXTERNAL SENDER: Do not open attachments or click on links unless you recognize and trust the sender. Pam, the 1986 TH map I have here at the garage shows TH40 in the correct location. Do you know why it was moved we have no other info on it.

The 1986 map also shows the correct layout for TH 43 and 31 intersection. I believe that TH 64 was added as an ancient road?

Kevin

From: DeAndrea, Pam <<u>Pam.DeAndrea@vermont.gov</u>>
Sent: Friday, December 16, 2022 11:29 AM
To: Kevin Bagley <<u>Kevin.Bagley@stockbridgevt.gov</u>>
Cc: AOT - Mileage Certificates <<u>AOT.MileageCertificates@vermont.gov</u>>; Croft, Johnathan <<u>Johnathan.Croft@vermont.gov</u>>
Subject: RE: Stockbridge TH-40

Hi Kevin,

I could not find any specific documents to the original laying out or location for TH-40. The inventory from 1990 just indicates it as an untraveled road and it is on the Act 63 list from 1977 as 0.20 mi and the comment is "from untraveled to CL4", but then it is untraveled in the inventory. I have attached both for you to see. If the Town could find specific documentation of the road location, we can change it on the TH map. Let me know if you find anything on your end.

Best,

Pam

 Pamela DeAndrea (she/her) | AOT GIS Professional III, Mapping Section

 Vermont Agency of Transportation

 219 North Main Street | Barre, VT 05641

 802-793-7555 | pam.deandrea@vermont.gov



From: Kevin Bagley <<u>Kevin.Bagley@stockbridgevt.gov</u>>
Sent: Thursday, December 15, 2022 11:37 AM
To: DeAndrea, Pam <<u>Pam.DeAndrea@vermont.gov</u>>
Cc: AOT - Mileage Certificates <<u>AOT.MileageCertificates@vermont.gov</u>>; Croft, Johnathan <<u>Johnathan.Croft@vermont.gov</u>>
Subject: RE: Stockbridge TH-40

EXTERNAL SENDER: Do not open attachments or click on links unless you recognize and trust the sender.

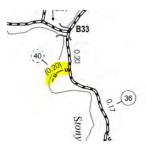
Pam Yes, that road still exists and that was another one we have looked at. It is in the wrong spot on the current map and is still usable. At one time it connected to TH27.

Kevin

From: DeAndrea, Pam <<u>Pam.DeAndrea@vermont.gov</u>>
Sent: Thursday, December 15, 2022 11:16 AM
To: Kevin Bagley <<u>Kevin.Bagley@stockbridgevt.gov</u>>
Cc: AOT - Mileage Certificates <<u>AOT.MileageCertificates@vermont.gov</u>>; Croft, Johnathan <<u>Johnathan.Croft@vermont.gov</u>>
Subject: Stockbridge TH-40

Good morning Kevin,

We have a question for you regarding TH-40 in Stockbridge which is currently mapped as a Class 4 untraveled road off of Stony Brook Rd. Can you let us know what the location of the road is? We have it last mapped as the highlighted yellow road in the image below:



But our data currently shows it as the yellow highlighted line shown in this image below and it looks like it was changed on our end in 2018. We are not sure why it was changed but would like to confirm with you where the actual road is and if it still exists or not. I also could not see a road cut at all in Bing imagery street map.



It seems that either way, this road is not really used. Would the Town maybe want to discontinue this road?

Thanks!

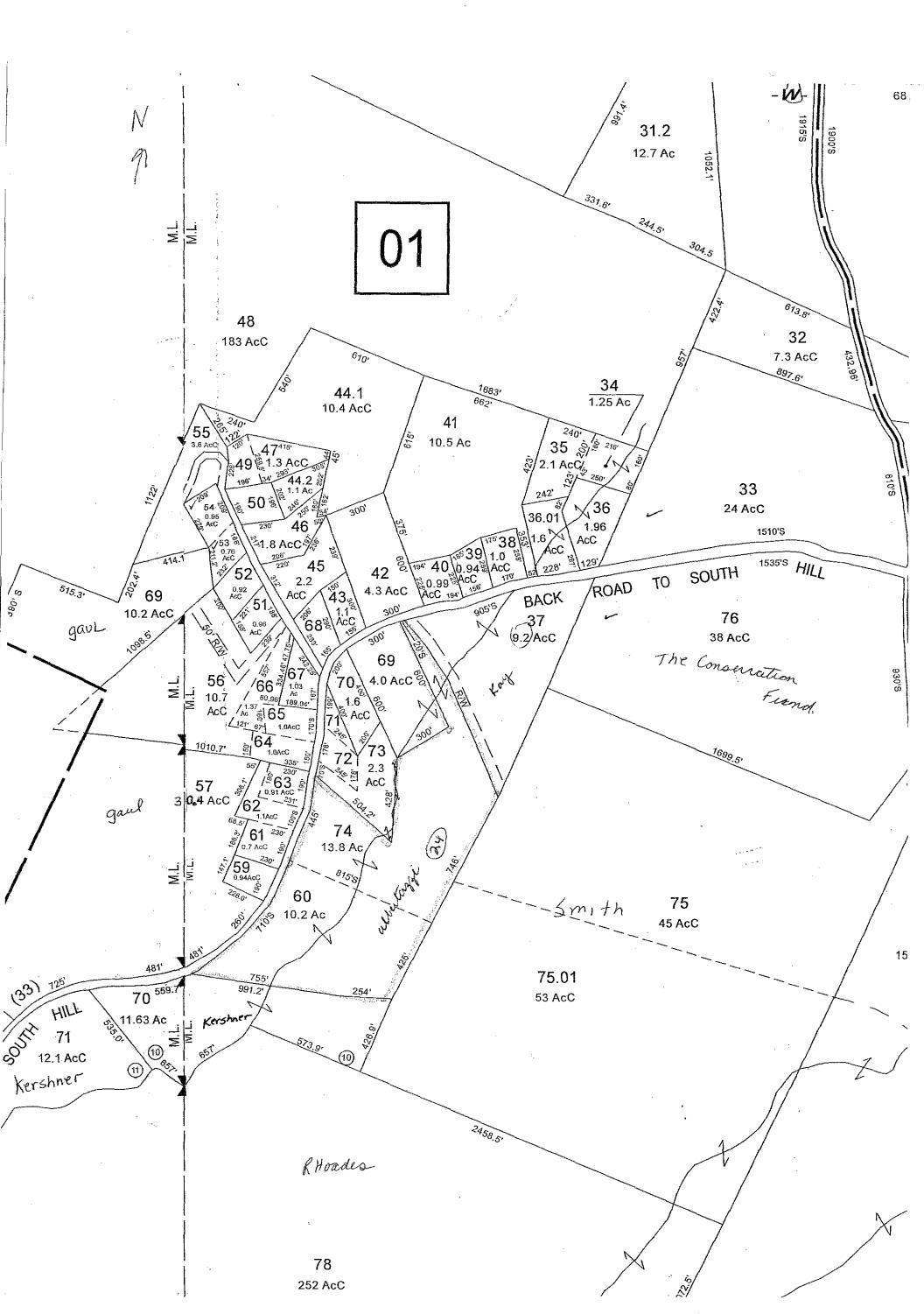
Pam

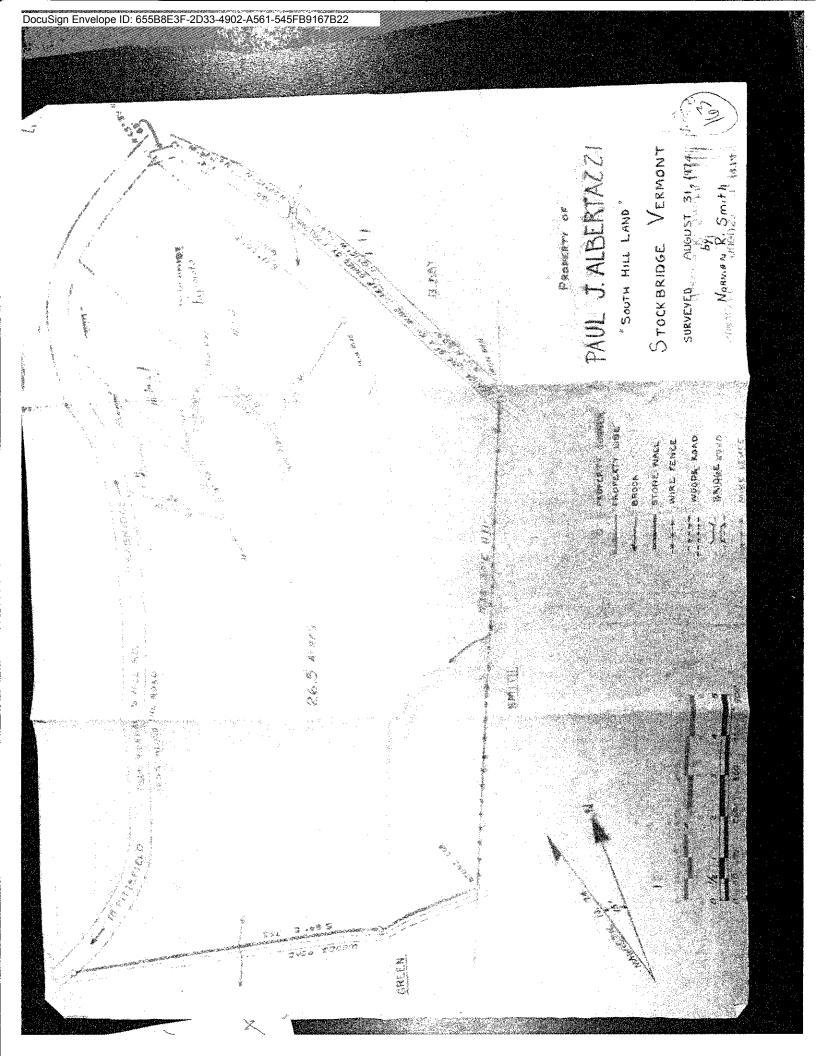
 Pamela DeAndrea (she/her)
 | AOT GIS Professional III, Mapping Section

 Vermont Agency of Transportation
 219 North Main Street | Barre, VT 05641

 802-793-7555 | pam.deandrea@vermont.gov







Date	Grantor	Grantee	Book		Page		Tax Map ID	Parcel ID
3/2/1966	6 Randall, Alan	Fellows, Warren N & John F		31		79		
11/14/1974	Fellows, John F	Albertazzi, Paul		34		280	09-01-060 & 09-01-074	10-108.000
11/30/1982	2 Albertazzi	Hemond		39	490-92		09-01-071, 072, 073	10-105.000
8/2/1963	8 Fellows, Warren N & John F	Schmidt, Robert		32		217		
8/17/1967	7 Schmidt, Robert	Fujimoto, Roland		32		480		
5/17/1994	l Fujimoto, Roland	Harvey, Burton		51	78-79			
9/28/2007	⁷ Harvey, Burton	Palazzalo, Carolyn		71	37-38		09-01-069	10-084.000
8/17/1963	3 Fellows, Warren N & John F	Quinn , Walter		32		220		
12/1/1966	5 Quinn , Walter	Schmidt, Robert		32		444		
8/17/1967	7 Schmidt, Robert	McNeal, Don & Doris		32		481		
10/19/1977	7 McNeal, Don & Doris	Gorman, George & Mary		36	114-11	5		
11/3/1986	6 Gorman, George & Mary	Sagar, John		43	101-02			
8/29/2013	3 Sagar, John	Gleichenhaus, John & Laura		78	328-29)	09-01-070	10-087.000
10/26/1971	L Fellows, John F	Kay, Norman		33		396	09-01-037	10-079.000
12/12/1986	5 Fellows, John F	Grace, A. James		43	139-41			
2/16/1988	3 Grace, A. James	Gaul, Francis		44	420-22		09-01-057	10-115.000
11/10/1967	7 Fellows, Warren N & John F	Mach, Jerome		33		51		
9/8/1969	9 Mach, Jerome	Dusckett, Robert & Pauline		33		169		
9/8/1980) Dusckett, Robert & Pauline	Plaziak		38		188	09-01-059	10-113.000
10/7/1967	7 Fellows, Warren N & John F	Smyth, Michael John & Mary & Harty, John		32		482		
11/14/1988	3 Smyth, Michael J	Ring, Mary		48	454-55			
10/7/1967	7 Fellows, Warren N & John F	Ring, Mary		32		483		
2/19/2000) Harty, John	Henderson, Richarg G & Regehr, Tracey R		56	531-33		09-01-061,062,063	10-109.000

TOWN OF STOCKBRIDGE

P.O. BOX 39 STOCKBRIDGE, VT 05772

TELEPHONE: 802-746-8400

Received VT Agency of Transportation

SEP 0 7 2010

Planning Outreach and Community Affairs Division

September 1, 2010

Ms. Sara Moulton Mapping Unit Agency of Transportation 1 National Life Drive Montpelier, VT 05633-5001

Dear Ms. Moulton:

The Town of Stockbridge has recently been doing a lot of research of town highways and discovered that a town highway has not been added to the town highway map. This is not an ancient road but one that is treated as a class 3 highway and has several full time residents.

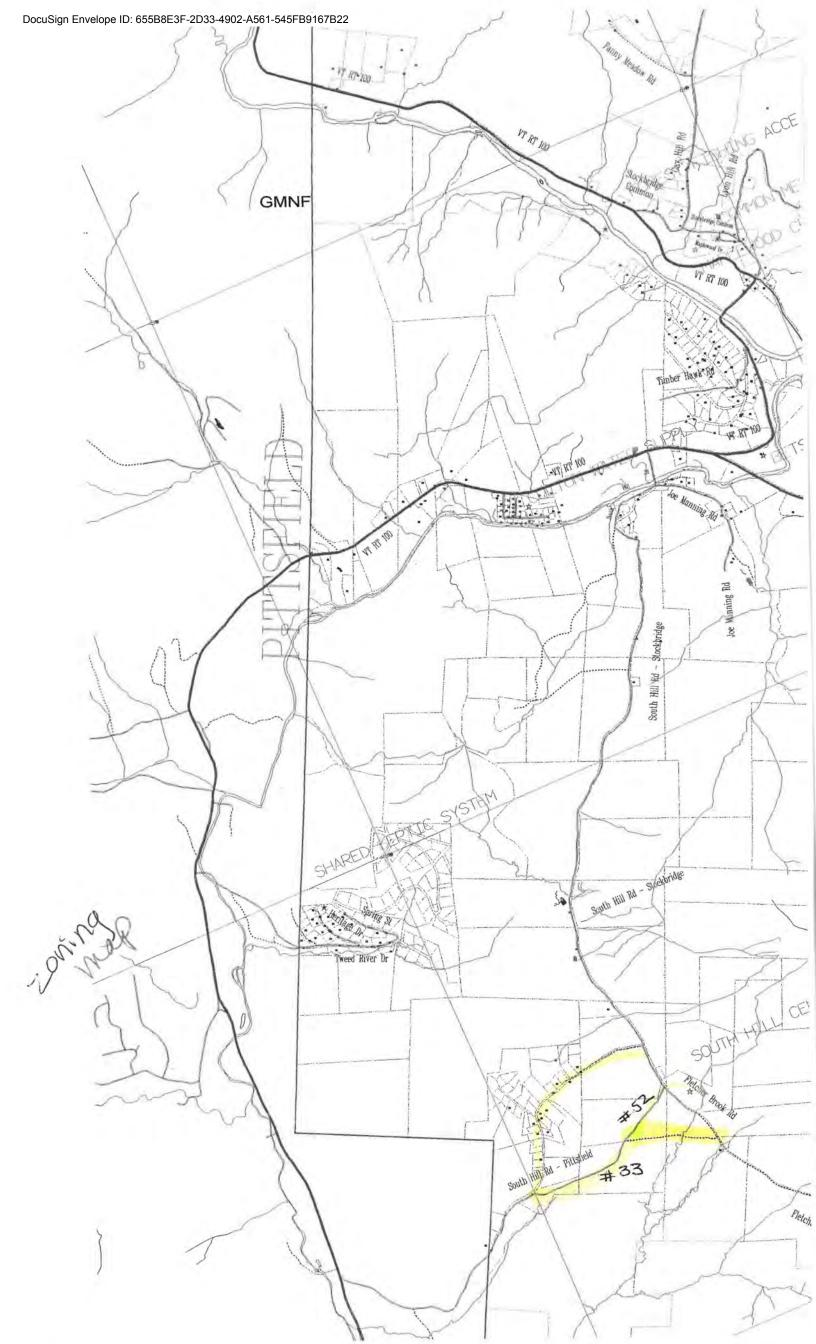
I have included the information that we have on this highway and hope that the road can now be added to the Stockbridge highway map.

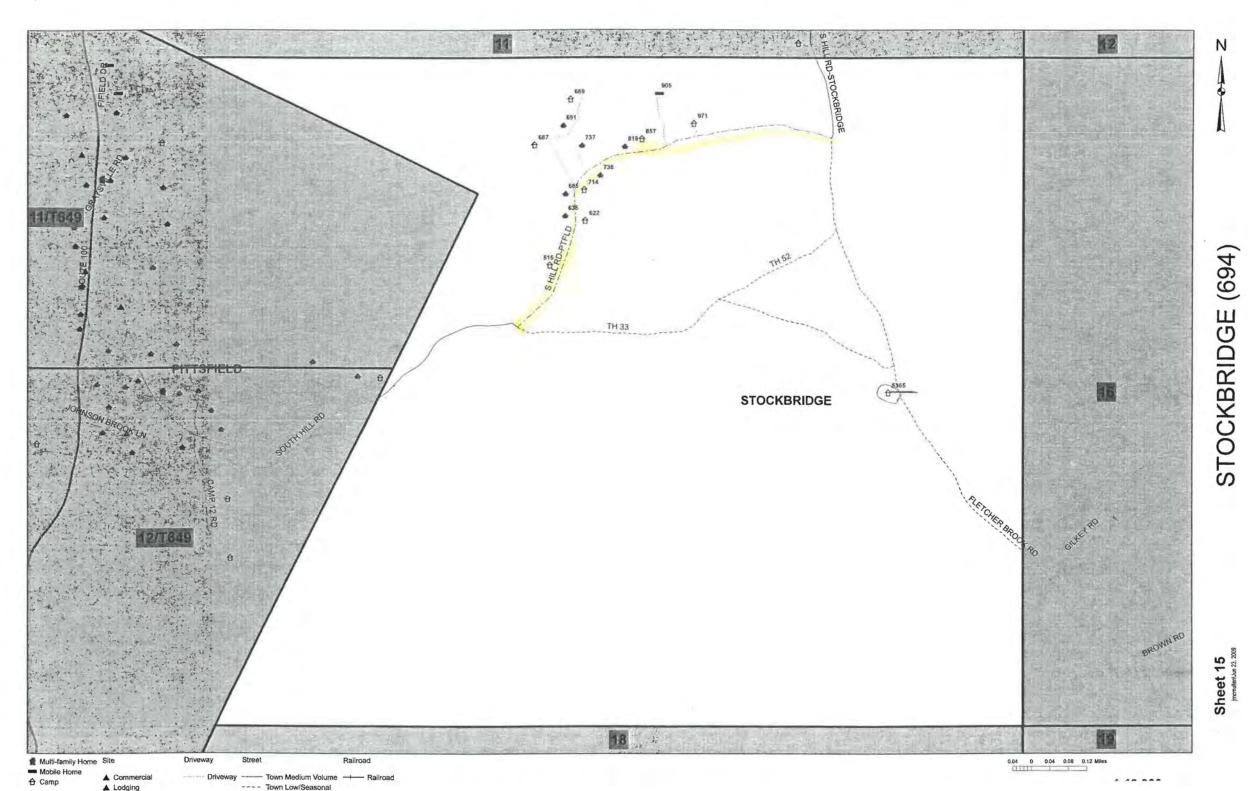
Sincerely,

all a

Catherine Brown Town Clerk

Stocklindge Town Clerk's Ofic Filed July 16, 1966 attest, Jamona adams Town Clerk





INTERNATIONAL PAPER COMPANY, INC. TO TOWN OF STOCKBRIDGE

KNOW ALL MEN BY THESE PRESENTS: That, INTERNATIONAL PAPER COMPANY, a corporation organized and existing by virtue of the laws of the State of New York, with principal office at 220 East 42nd Street, New York, N.Y. 10017, in the county of New York and State of New York, in the consideration of One (\$1.00) Dollar and other valuable consideration paid to its full satisfaction by THE TOWN OF STOCKBRIDGE, a municipal corporation in Stockbridge, in the County of Windsor and State of Vermont, have remised, released and forever quitclaimed unto the said Town of Stockbridge all right and title which it, International Paper Company, its successors and assigns has in, and to a certain piece of land in Stockbridge in the County of Windsor and State of Vermont, described as follows:

Being a right-of-way three rods in width, and extending across its land and premises in that section of Stockbridge known as South Hill, and same as conveyed by two deeds of Thomas and Henrietta Kathan dated September 27, 1912 (see Book 22, pp. 149, 450 & 451, Stockbridge land records) to Champlain Realty Company, and to American Realty Company by merger on April 11, 1934 (see Book 27, pp. 473 - 485) and to International Paper Company by merger (see Book 29, pp. 396-7, all Stockbridge land records). Said right-of-way herein granted is to follow the course of a certain log road sometimes known as the "Plantation Road" entering International Paper Company's land where it is bounded by lands of Frank Bump and Albert Kivisto, and leaving it where said International Paper Company's lands are bounded by Town Highway No. 19, Town of Stockbridge. It being the intention of said Town of Stockbridge to construct a town highway following the course of the "Plantation Road" from Town Highway No. 19 to Town Highway No. 33, survey of which proposed highway was filed with the Stockbridge Town Clerk on July 16, 1966, and to which reference is made. International Paper Company quitclaims this right-of-way to the Town of Stockbridge, on condition that in the event that this connecting highway is ever abandoned or ceases to be used as such, then that this connecting highway is ever abandoned or ceases to be used as such, then that this connecting highway is ever abandoned or ceases to be used as such, then that this connecting highway is ever abandoned or ceases to be used as such, then that this connecting highway is ever abandoned or ceases to be used as such, then that this connecting highway is ever abandoned or ceases to be used as such, then that this connecting highway is ever abandoned or ceases to be used as such, then that this connecting highway is ever abandoned or ceases to be used as such, then that this connecting highway is ever abandoned or ceases to be used as such, then that the sound content here of the sai

The Town of Stockbridge accepts this deed subject to all easements and resert vations of record.

TO HAVE AND TO HOLD, the afore remised, released and quitclaimed premises, with the appurtenances therof, to the said Town of Stockbridge, its successors and assigns forever.

IN WITNESS WHEREOF, INTERNATIONAL PAPER COMPANY, has caused its corporate seal to be hereunto affixed and these presents to be signed by its duly authorized officer this 28th day of October, 1966.

INTERNATIONAL PAPER COMPANY

C.J. Kugelman Vice President

By:___

ATTEST:

Ey: F.W. Brown Assistant Secretary

Signed sealed and delivered in the presence of:

Ana M Welsch

John J Dillon

STATE OF NEW YORK)) ss.: COUNTY OF NEW YORK)

At New York, N.Y. this 28th day of October A.D. 1966, personally appeared L.J. Kugelman of the said International Paper Company, signer and sealer of the foregoing written instrument, and acknowledged the same to be his free act and deed and the free act and deed of said corporation.

> Before me, <u>Willard Leininger</u> Notary Public

1

A True Copy

Stockbridge, Vermont Town Clerk's Office received for record on November 18th 1966 at 9:15 p.m.

adams Attest: Jamona Town Clerk

QUIT-CLAIM DEED - FRANK E. BUMP and ALREST KIVISTO TO TOWN OF STOCKBRIDGE

KNOW ALL MEN BY THESE PRESENTS THAT we, FRANK E. BUMP and EBERT Kivisto, of Proctor in the County of Rutland and State of Vermont Grintors, in the consideration of One Dollar and Other Valuable Consideration paid to our full satisfaction by The Town of Stockbridge, a municipal corporation of Stockbridge in the County of Windsor and State of Vermont Grintee, have RCMISED, RELEASED, AND FOREVER QUIT-CLAIMED unto the said Town of Stockbridge all right and title which we or our heirs have in, and to a certaim right of way in Stockbridge in the County of Windsor and State of Vermont, described as follows, viz:

A right of way twenty-four and one-half feet in whidth and extending across our premises in that part of Stockbridge known as South Hill, same as conveyed to us by deed of N. Warren Fellows and John Fellows, dated March 3, 1965 and recorded in Stockbridge land records in Book 32, page 367, to which reference is hereby made. The said right of way herein granted is to follow the center of the course of a certain log road sometimes known as 'plantation road', entering our premises where they are bounded by lands of the said N. Warren Fellows and John Fellows and leaving it where bounded by the said Fellows' land and land of the International Paper Company. The said Town of Stockbridge having the intention to construct a town highway following the course of the said 'plantation road! from town highway #19 to town highway #33, survey of which proposed town highway being filed with the Stockbridge Town Clerk on July 16, 1966, to which reference is had, therefore we quit-claim this right of way provided that in the event that this town highway is ever abandoned, the right and title to the same shall revert to us, or our successors in ownership.

TO HAVE AND TO HOLD all of our right and title in and to said quit-claimed premises, with the appurtenances thereof, to the said Town of Stockbridge its successors and assigns forever.

AND FURTHERMORE we the seid Frank E. Bump and Albert Kivisto do for ourselves our heirs, executors and administrators, covenant with the said Town of Stockbridge its successors and assigns, that from and after the ensealing of these presents we, the said Frank E. Bump and Albert Kivisto will have and claim no right, in, or to the said quit-claimed premises.

IN WITNESS WHEREOF, we hereunto set our hands and seals this 2nd day of November A.D. 1966

IN PRESENCE OF

Virginia W. Wrigh	t /s/	Frank E. Bump	/s/	L.S.
Alice P. Ball	/s/	Frank E. Bump	/s/	L.S.
		for Albert Kivi	sto	L.S.

STATE OF VERMONT Rutland County

85.

At Proctor this 2nd day of November A.D. 1966 Frank E. Bump and Frank E. Bump for Albert Kivisto personally appeared, and he acknowledged this instrument, by him sealed and subscribed, to be his free act and deed.

Before me Bruno C. Baccei Notary Public

A True Copy.

Stockbridge, Vermont Town Clerk's Office received for record on November 18, 1966 at 9:20 P.M.

wa Udame Attest Jamo

CUIT-CLAIM DEED - N. WARR N FELLOWS and JOHN F. FELLOWS TO TOWN OF STOCKBRIDGE

KNOW ALL MAN BY THESE PRESENTS THAT we, N. Warren Fellows and John F. Fellows of Pittsfield in the County of Rutland and State of Vermont Grantor, in the consideration of one dollar and other valuable consideration paid to our full satisfaction by the town of Stockbridge, a municipal corporation in Stockbridge in the County of Windsor and State of Vermont Grantee, have REMISED, RELEASED, AND FOREVER QUIT-CHAIMED unto the said Town of Stockbridge all right and title which we or our heirs have in, and to a certain piece of land in Stockbridge in the County of Windsor and State of Vermont, described as follows, viz:

1.0

Being a right of way three rods in width and extending across-our premises located on South Hill, so-called, and same as conveyed to us by the deed of Alan L. Randall, date: February 6, 1956 and recorded in Book 31, page 79, Stockbridge land records to which reference is had. Said right of way to follow the course of a certain log road sometimes known as the plantation road', entering our land where it is bounded by Stockbridge town highway #33, and leaving it when it is bounded by land of Frank Bump, and Albert Kivisto, our land, and land of the International Paper Company.

It is the intention of said Town of Stockbridge to construct a town highway following the course of said 'plantation road' from town highway #19 to town highway #33, survey of which proposed town highway being filed with the town clerk of Stockbridge on July 16, 1966 to which reference is had.

We quit-claim this showe described right of way, provided and conditioned that in the event that said town highway is ever abandoned and ceases to be used, the right and title to the same shall revert to us, the said Grantors, or our successors in ownership.

TO HAVE AND TO HOLD all our right and title in and to said quit-claimed premises, with the appurtenances therof, to the said Town of Stockbridge its successors, and assigns forever.

AND FURTHERMORE we, the said N. Warren Fellows and John F. Fellows do for ourselves and our heirs, executors and administrators, covenant with the said Town of Stockbridge its successors and assigns, that from and after the ensealing of these presents we, the said N. Warren Fellows and John F. Fellows will have and claim no right, in, or to the said quit-claimed premises.

IN WITNESS WHERE OF, we hereunto set our hands and seals this 12th day of October A.D. 1966

IN FRESENCE OF

Marion S. Fetersen	/8/	N. Warren Fellows	/s/
Joseph Petersen	/s/	John F. Fellows	/s/

STATE OF VERMONT,) Rutland County)

At Pittsfield this 12th day of October A.D. 1966 N. Warren Fellows and John F. Fellows personally appeared, and they acknowledged this instrument, by them sealed and subscribed, to be their free act and deed.

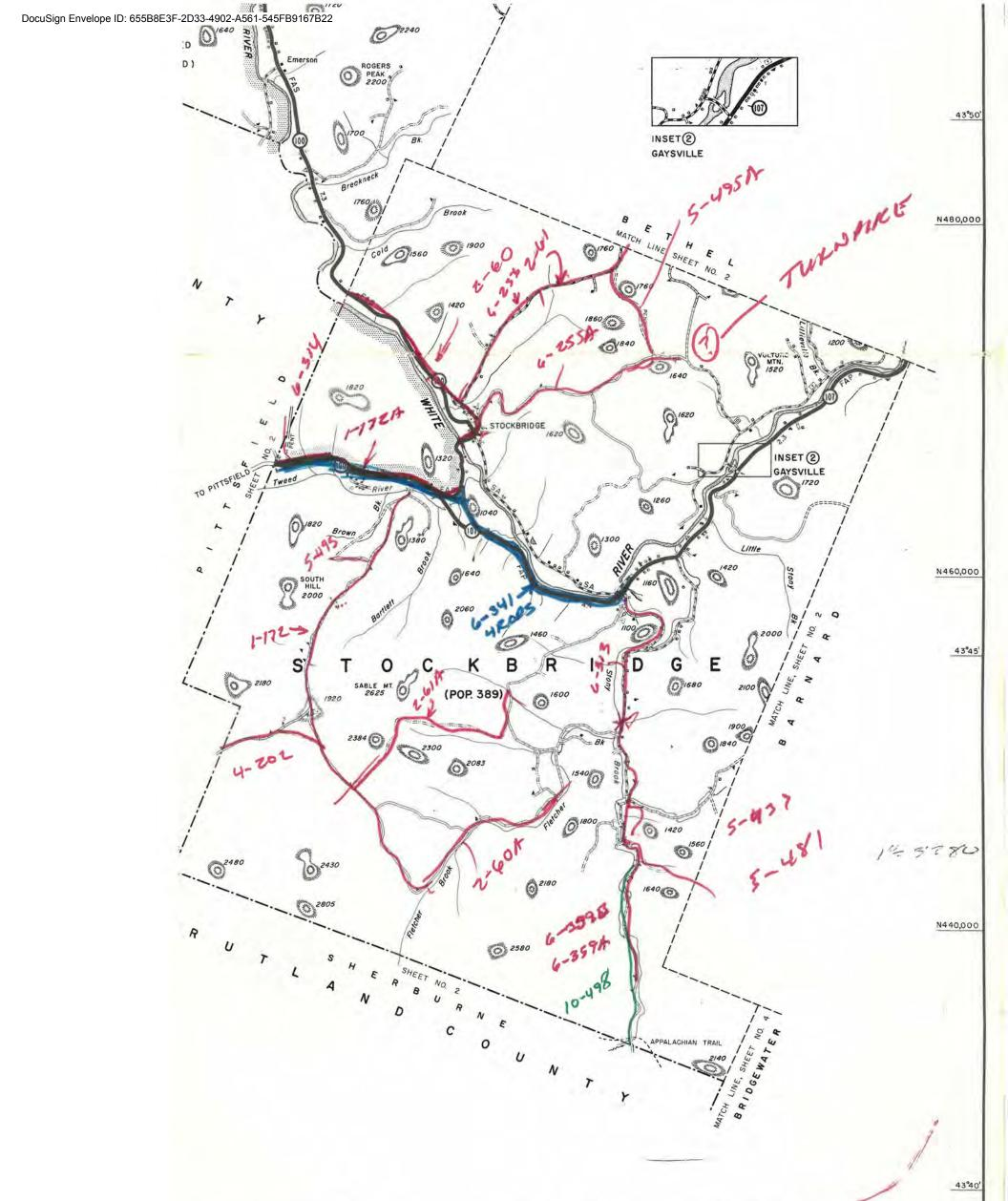
Notary Public

Before me Marion S. Petersen /s/

A true copy.

Stockbridge, Vermont Town Clerk's Office received for record on November 18, 1966 at 9:25 p.m.

adams Gamona Town Clerk Attest,





GENERAL HIGHWAY MAP WINDSOR COUNTY VERMONT PREPARED BY THE DEPARTMENT OF HIGHWAYS HIGHWAY PLANNING DIVISION IN COOPERATION WITH THE **U.S. DEPARTMENT OF TRANSPORTATION** FEDERAL HIGHWAY ADMINISTRATION SCALE 2 MILES CHILL HOLE IMILE 0.5 0 SCALE FOR INSETS (UNLESS OTHERWISE NOTED) COPIES OF THIS MAP AVAILABLE (81/2'x11", 18"x27", 36"x54") FOR PUBLIC USE AT NOMINAL COST FROM DEPT. OF HIGHWAYS MONTPELIER, VERMONT 05602 1967 000' 1 2.40'

N 420,000

0000

DocuSign Envelope ID: 655B8E3F-2D33-4902-A561-545FB9167B22

2

) 2

)

HIGHWAY SURVEYS

RECORD OF ROAD SURVEYS

Completed for filing February 28, 1981 Brown Tiresa M Attest: Teresa M. Brown, Asst. Clerk BOARD OF SELE APPROVED: Om Thomas Jenkens, Chairman. 110 Res .7 Whitcomb Victor no Na lo Vance Stratton

STOCKBRIDGE

SOUTH HILL -- Pittsfield Back road

Book 4 Page 202

A widthe of three (3) rod is given.

Surveyed May 22, 1815

Road from Samuel Bent's -- on South Hill, Right No. 42--to Major Fuller's in Pittsfield.

11

NOTE:

DocuSign Envelope ID: 655B8E3F-2D33-4902-A561-545FB9167B22

The right of Lasell Junior College, its successors and assigns to cross Parcel A at all times, and to pile pulp and logs near the road temporarily for removal purposes cited in Bk 29, pg. 413.

The right of I.P.Co. to cross Parcel & for the removal of timber on adjoining lands owned by I.P.Co. cited in BK 31, pg. 270.

Record description of easement conveyed by Richard E. Bischop and M. Helen Harrington Bischop to C.V.P.S. Corp. (BK 29, pg 502) does not agree in part with the existing utility line location.

The NE line (N-P) of the Flint parcel could not be determined accurately from the record description. The spring as shown was supposedly existing and intended to lie within the parcel. A group of four blazed trees was found around sta.N. A witness corner to the brook was set at sta O, and the NE line surveyed by projecting the deed bearing of NITOW to the road (computed bearing varies slightly from magnetic in that area).

Davis Hill road shown in presently used location, except for the NE end where traffic detours to the south of the road. No discontinuance of the Former locations was found indexed in the land records, or title to the Town of Stockbridge for the relocated sections of road.

Stockbridge - Barnard town line shown in approximate location based on stonewall at NE and , and a tie to the corner of Rights at the swend (I.P.Co. deed: BK 31, pg 270)

Transit and tape survey. Bearings refer to line 1-2 (N821/2Wmagnetic). E.C. west of road = 1/5000; east of road = 1/13,300. Actual Field distances shown.

Records searched by John Dutton. Field assistants: Dutton and Daniel Dover.

Interior lines remarked with white - painted tree blazes, Oct., 1979. Area measured by planimeter to the right of way of T.H. # 29.

AREA: STOCKBRIDGE - 113 ACRES! BARNARD - 13 - 126 TOTAL

INTERNATIONAL PAPER COMPANY

(22-142: 11/02/1908)

Note:

41:5.0

4

The southerly line of Flint was surveyed with staff compass and tape, 7/15/1981. Flint's acreage measured by plan meter to the assumed right of way of Davis Hill Road.

39: 5.C.F. by blazed 12" W. birch V 40: 5.5.F.S N86°09W 373.98

Pri

G

PARCEL 31-157: 10/29/1946 (easement) (31-270: 9/21/1953) 1 35.9 ac. t

3

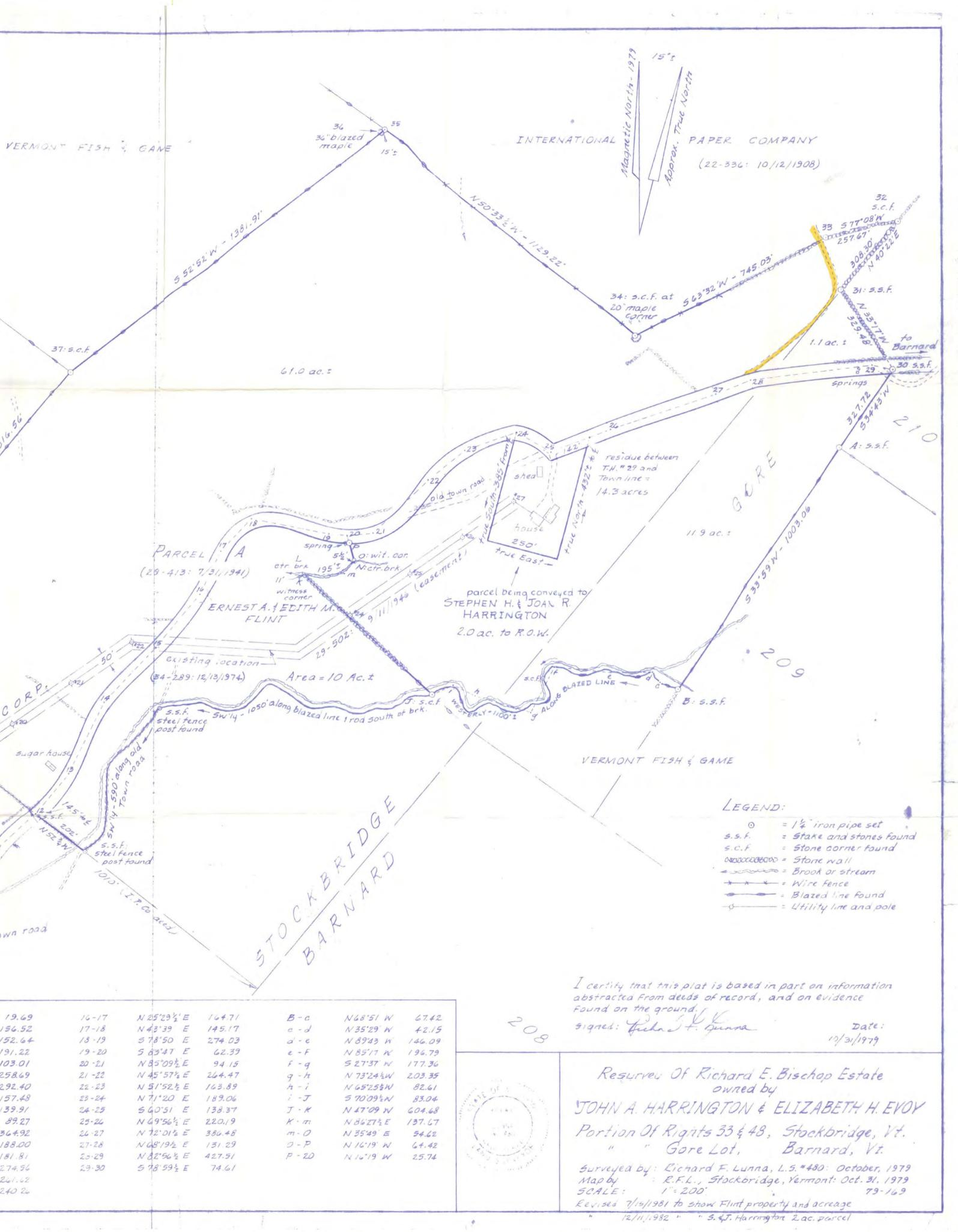
P

38: s.c.t.

ola town road

sugar hous

	.0	o. the				ROAT 43-1		10.10	
	42. s.c.F.		1		11/V		533°21' W	19.69	
	14 blazed	where the			1.6.2	1-2	N82.45 E	156.52	
olai	ck cherry W	A'/:	11	1	1 AV	2.3	N7842 E	152.64	
	3	PX			11	3-4	586'15 E	191.22	
	5%	07		R: 1	.5	4 - 5	N 70'31'2 E	103.01	
Stoney	43	h.	1	5/1	7	5-6	N 47º 15 5 E	258.69	
Brook	5.5.F.		·3 /	ADA		6-7	N 62'37' E	292.40	
Road _	S)	.2	- de	+ V		7-8	N. 67"42 E	157.48	
rmi -		-11		1		8-9	N 63 412 E	139.91	
						9-10	N 48'37 E	89.27	
						10-11	N 34º15 2 E	364.92	
						11-12	N 47º16 E	188.00	
		SCALE in	FEET	0		12-13	N 39°45 E	181.81	
	0	200	400	600	800	13-14	N 26-26 - E	274.56	
200						14-15	N. 43 214 E	261.62	
200									



d)

and

reso

allott

Jan

m re

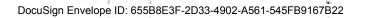
2-1

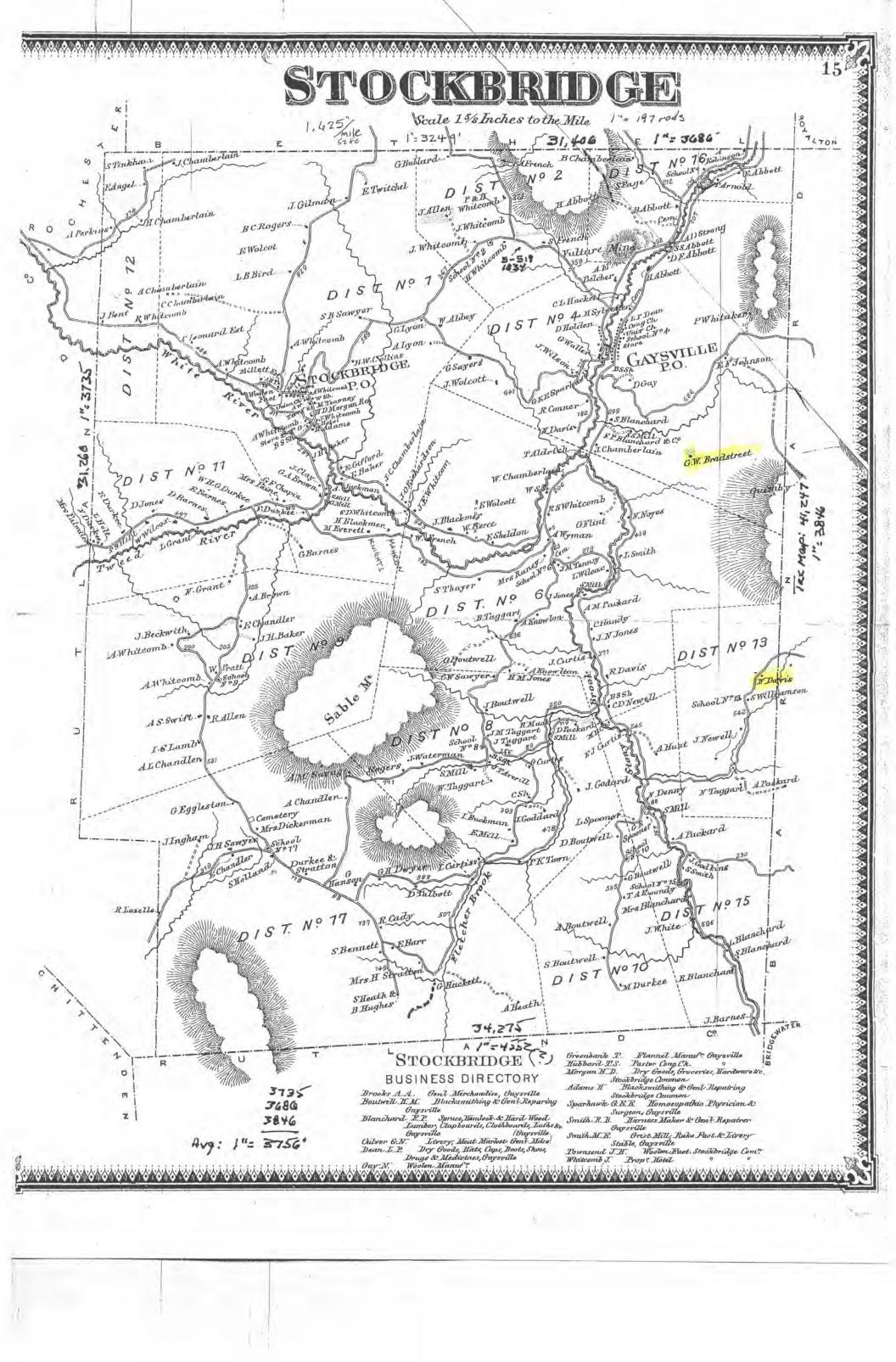
matrick

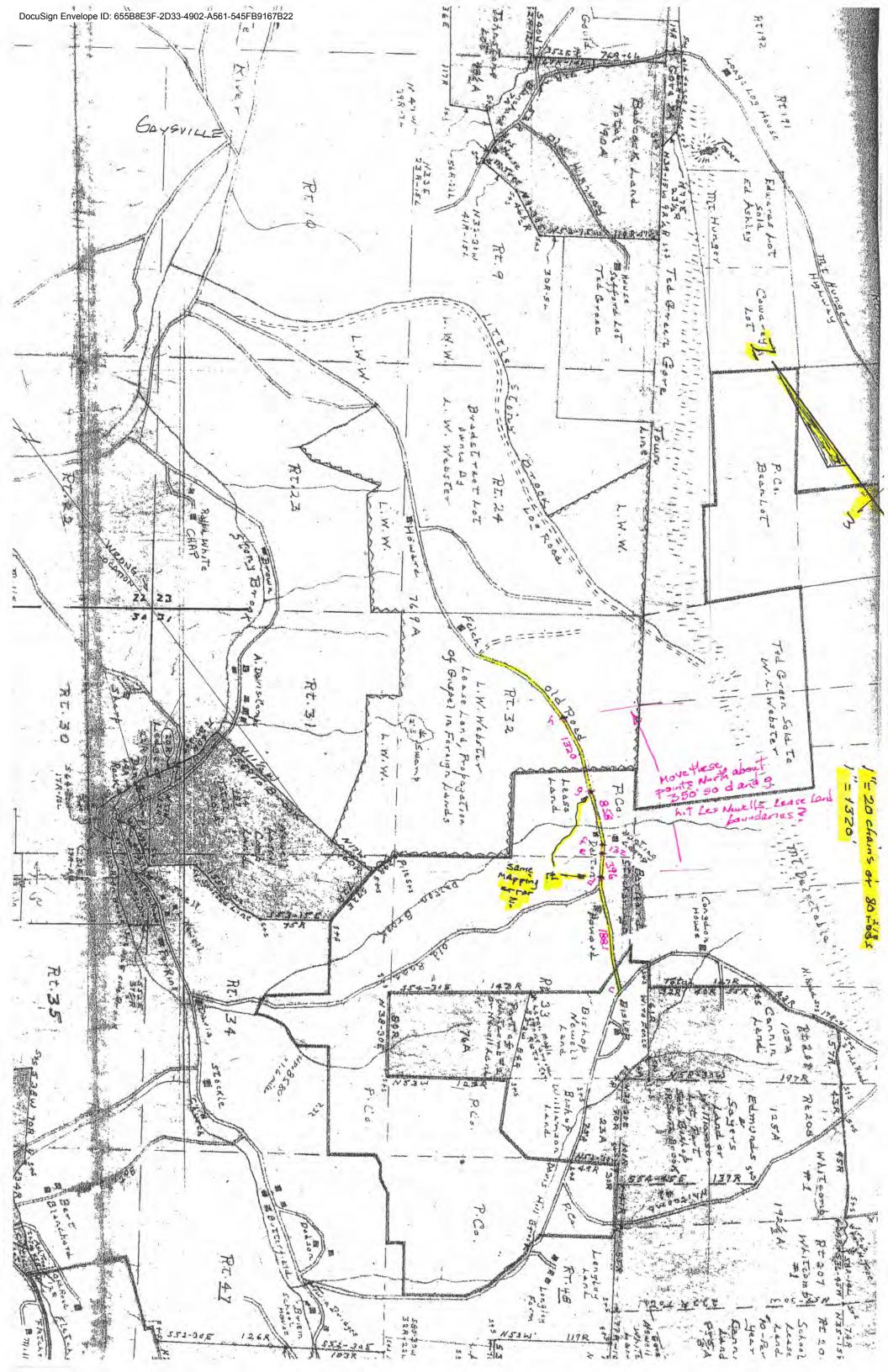
Datro

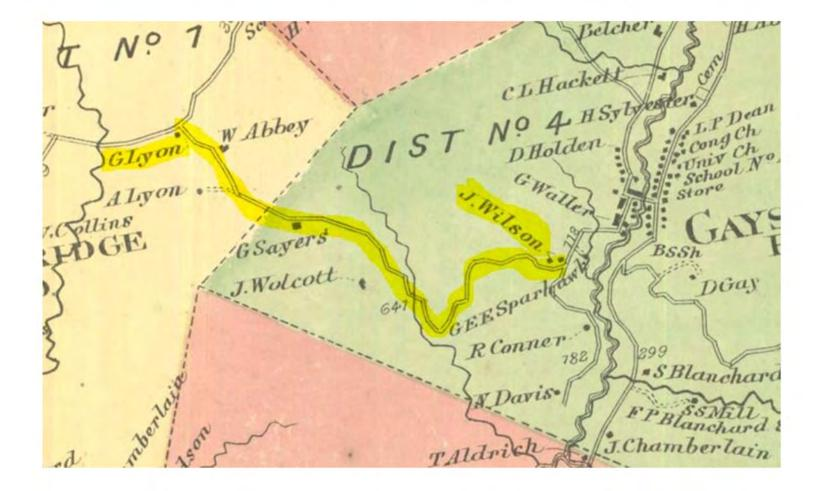
the

Teut Rood Survey 14-157 Turvey of Peut-Road Jone the Highway over Davies Biguing at a point on the public Highway hading for Stony Brook by the Nathan Davie House & Damardy four rode enst from the torn line between Bamard Stockbudge at a gates running in a northery direction on the present brardle road 16 rode when it intersecte with the Burnard line and there main have paralel with said live 11 rods thruce an baid road in a northrshy direction fast the John Howard shouse 114 rods to a gate in the line fruce between said Howard and las die landy - Theace in Same direction on the fineral travelled highway & 4 rods Thence leaving the pursul-travelled wood und beaving about 16 fort East through , 8 rock where it intersects with Dund present travelled road and running in fame duration on Said road to the live between Tro Va Bradshirt & Sandian lowdry 52 rode - there and said road to Bro W. Bradstrirt - Thouse non occupierd by Q. B. Dove 80 rode The above road to be one rod wide, giving the occupants of the land through which daid road paeses the priviliage of encling such Bates as in messan Stockhidge May 27th 1871 A. A. Brooks () fort Bluekmon gelset min James Brot May 27 1871 Ree + Relanded the cobor attest telson bay for blinks He the undersigness Select men of the torm of Stockbridge have this day baild out the above described Road Stockbridg May 27th 1871 Hill Rd Job Blackmer & Lelect men famme Bent Road off Davis Hill Rd 5032.5 and the same line the Western international them Dig 5 mi proved a relation of the second



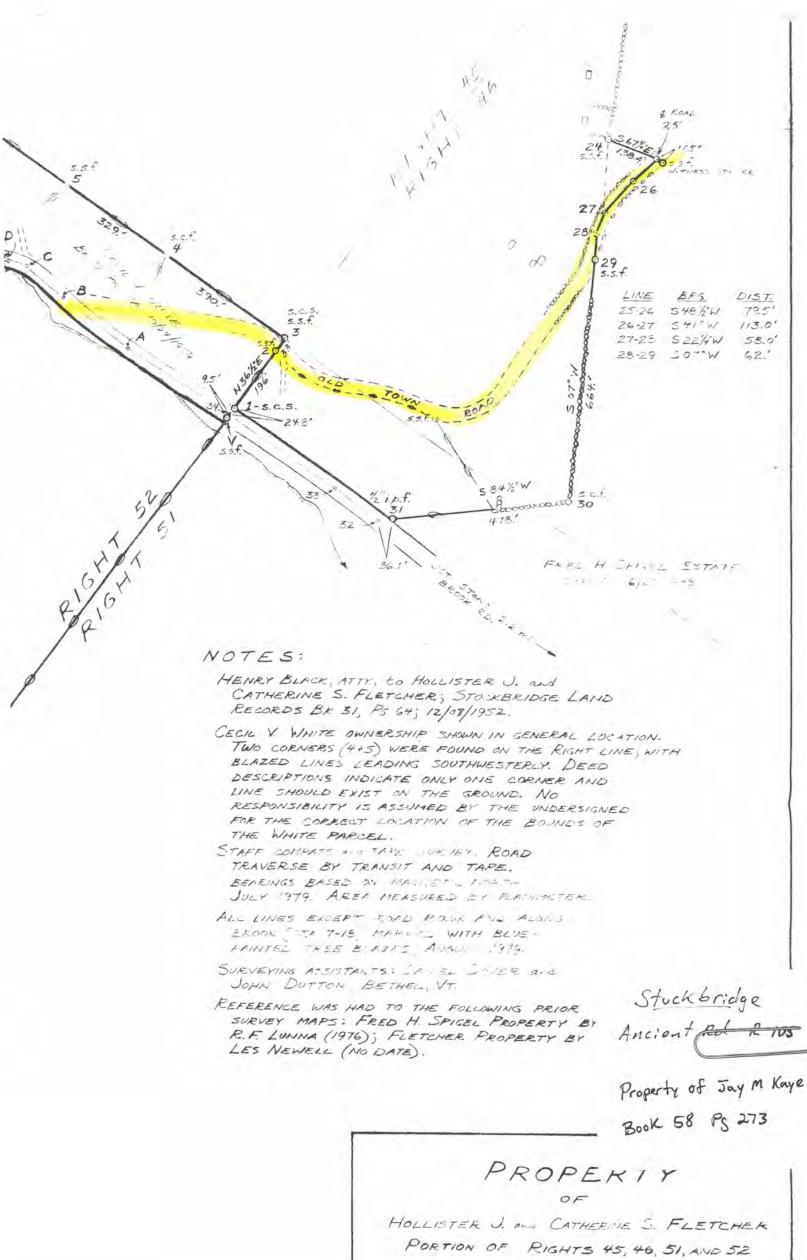






DocuSign Envelope ID: 655B8E3F-2D33-4902-A561-545FB9167B22

survey of Road from formingh Wilson tor de Lyon We the undersigned Scheck mun of Stathbridge have the a large stone in the center of the road mar formich Wilson develling have three South 750 30" enchands thruce North 73 0 evert 11 rode thruce north 45 30" work 11 rode and 17 links thruce morth ett 30" everb 6 rock thruce north 117 wish 12 rode. thruce worth 56 evist 5 rode themee north del? evist 10 rods and 8 links theme north 47 + errt 6 rods and 16 links three north 42 30" ensty so de and 12 links thruce north 68° east 10 rods Thrun South 74° east goode and 16 links thener scorth 77 " 30" curst y roals and 16 links three north 40° 30" with goods intrincting with the road laid out a. D. 1861. above mad is laid out the mode with and Surrigid in the center John Suger f. Rook har South and the start of the start o Toad fin Berge I. Rook for formed commencing at a small bridge on the road hading for hand Rook knue Spencer Burnett, theme timing to the right for this bridge thence down across Mone Haditt land to the fin Hackett dwelling base had road to be and centime in the same place when the said Rochfaut brack ait I now travels, said road is land out for the pusint eventre and 200 A. Mitcuis Stilech mm longing Recorded March 2nd 1864



and a subscription of the second

