APPROVED:

CERTIFICATE OF HIGHWAY MILEAGE YEAR ENDING FEBRUARY 10, 2012

Fill out form, make and file copy with the Town Clerk, and mail ORIGINAL, before February 20, 2012 to: Vermont Agency of Transportation, Division of Policy, Planning and Intermodal Development, One National Life Drive, Montpelier, VT 05633.

We, the members of the legislative body of SPRINGFIELD

in WINDSOR

County

on an oath state that the mileage of highways, according to Vermont Statutes Annotated, Title 19, Section 305, added 1985, is as follows:

PART I - CHANGES TOTALS - Please fill in and calculate totals.

Town Highways	Previous Mileage	Added Mileage	Subtracted Mileage	Total	Scenic Highways
Class 1	2.879			2.879	0.000
Class 2	19.940	0.12	0.17	9.8919.940	0.000
Class 3	100.72	0.10	0.12 .05	100.670	0.000 100, 70
State Highway	28.107		1	28.107	0.000
Total	151.646			151.596	0.000 151.57
* Class 1 Lane	2.906			2.906	0.000
* Class 4	2.49	0.04		2.490	2.53
* Legal Trail	4.71			4.710	
* Unidentified Corridor	0.00			0.000	

* Mileage for Class 1 Lane, Class 4, Legal Trail, and Unidentified Corridor classifications are NOT included in total.

PART II - INFORMATION AND DESCRIPTION OF CHANGES SHOWN ABOVE.

- 1. NEW HIGHWAYS: Please attach Selectmen's "Certificate of Completion and Opening".
- 2. DISCONTINUED: Please attach SIGNED copy of proceedings (minutes of meeting).

Representative, Agency of Transportation

Subtract 250 feet from Main Street, North Springfield due to the discontinuance and closing of Bridge #59 in 2001. See attached map.

- 3. RECLASSIFIED/REMEASURED: Please attach SIGNED copy of proceedings (minutes of meeting).
- 4. SCENIC HIGHWAYS: Please attach a copy of order designating/discontinuing Scenic Highways.

IF THERE ARE NO CHANGES IN MILEAGE: Check box and sign below. []
PART III - SIGNATURES - PLEASE SIGN.
Selectmen/ Aldermen/ Trustees Signatures: Thyly Knows Color
T/C/V Clerk Signature: TOWNER OF Transportation signature. Date Filed: 1/10/2012 Please sign ORIGINAL and return it for Transportation signature.
AGENCY OF TRANSPORTATION APPROVAL: Signed copy will be returned to T/C/V Clerk.
APPROVED: DATE: 6/25/2012

Received JAN 1 7 2012 Poliny, Planning & Intermodal Devicement Division

Vermont Statutes Annotated

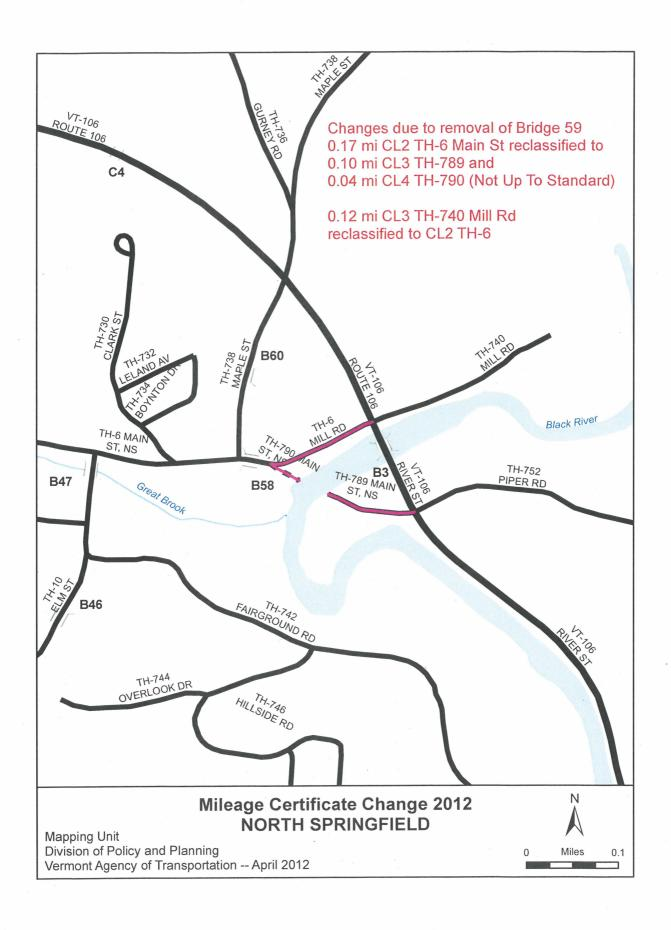
19 V.S.A. § 305. Measurement and inspection

§ 305. Measurement and inspection

- (a) After reasonable notice to the selectboard, a representative of the agency may measure and inspect the class 1, 2, and 3 town highways in each town to verify the accuracy of the records on file with the agency. Upon request, the selectboard or their designee shall be permitted to accompany the representative of the agency during the measurement and inspection. The agency shall notify the town when any highway, or portion of a highway, does not meet the standards for its assigned class. If the town fails, within one year, to restore the highway or portion of the highway to the accepted standard, or to reclassify, or to discontinue, or develop an acceptable schedule for restoring to the accepted standards, the agency for purposes of apportionment under section 306 of this title shall deduct the affected mileage from that assigned to the town for the particular class of the road in question.
- (b) Annually, on or before February 10, the selectboard shall file with the town clerk a sworn statement of the description and measurements of all class 1, 2, 3, and 4 town highways and trails then in existence, including any special designation such as a throughway or scenic highway. When class 1, 2, 3, or 4 town highways, trails, or unidentified corridors are accepted, discontinued, or reclassified, a copy of the proceedings shall be filed in the town clerk's office and a copy shall be forwarded to the agency.
- (c) All class 1, 2, 3, and 4 town highways and trails shall appear on the town highway maps by July 1, 2015.
- (d) At least 45 days prior to first including a town highway or trail that is not clearly observable by physical evidence of its use as a highway or trail and that is legally established prior to February 10, 2006 in the sworn statement required under subsection (b) of this section, the legislative body of the municipality shall provide written notice and an opportunity to be heard at a duly warned meeting of the legislative body to persons owning lands through which a highway or trail passes or abuts.
- (e) The agency shall not accept any change in mileage until the records required to be filed in the town clerk's office by this section are received by the agency. A request by a municipality to the agency for a change in mileage shall include a description of the affected highway or trail, a copy of any surveys of the affected highway or trail, minutes of meetings at which the legislative body took action with respect to the changes, and a current town highway map with the requested deletions and additions sketched on it. A survey shall not be required for class 4 town highways that are legally established prior to February 10, 2006. All records filed with the agency are subject to verification in accordance with subsection (a) of this section.
- (f) The selectboard of any town who are aggrieved by a finding of the agency concerning the measurement, description or classification of a town highway may appeal to the transportation board by filing a notice of appeal with the executive secretary of the transportation board.
- (g) The agency shall provide each town with a map of all of the highways in that town together with the mileage of each class 1, 2, 3, and 4 highway, as well as each trail, and such other information as the agency deems appropriate.

Excerpt of 19 V.S.A. § 305 - Measurement and inspection from Vermont Statutes Online located at – http://www.leg.state.vt.us/statutes/fullsection.cfm?Title=19&Chapter=003&Section=00305

12/20/2010



Moulton, Sara

From:

Croft, Johnathan

Sent:

Friday, April 20, 2012 3:25 PM

To:

Moulton, Sara; Trunzo, Michael; Alley, Kerry

Subject:

FW: Springfield Minor Collector 0562: Re-routing.

Attachments:

Approval Notice Memo_Springfield Main St and Mill St MinColl-041912.doc

FYI

Johnathan

From: Spicer, Mary

Sent: Thursday, April 19, 2012 7:32 AM

To: Cole, Chris; Tetreault, Richard; Rogers, Scott; White, Rob; Ellis, Tammy; Gammell, Wayne; Velander, Russell;

Hedges, Mike; Croft, Johnathan; Nyquist, Bruce; Gupta, Rajnish; Fowler, Mike; Clark, Susan; Nailor, Shawn; Keller, Craig;

White, Mandy

Subject: Springfield Minor Collector 0562: Re-routing.

To all,

A section of Minor Collector #0562 on Main Street in North Springfield has been rerouted. Please see attached memo for the details.

Let me know if questions.

Mary

Mary C. Spicer ,Highway Research Mgr. Vermont Agency of Transportation, PPAID National Life Building, Drawer33,Montpelier,VT 05633 Phone: (802) 828-2681 Fax: (802) 828-3983

Email: mary.spicer@state.vt.us

HPMS, Crash System, State and Federal Highway

Classification, Videolog, Sufficiency Ratings, FARS Supervisor

Crash Help: <u>AOT-CrashRequests@state.vt.us</u> Videolog Web: <u>http://videologs.vermont.gov/</u>

DPPA: http://dmv.vermont.gov/sites/dmv/files/pdf/DMV-VG118-DPPA Agreement Individual.pdf

For Highway Research Publications:

http://www.aot.state.vt.us/Planning/Documents/HighResearch/Publications/pub.htm

Policy, Planning and Intermodal Development

Highway Research Section

TO:

DISTRIBUTION

FROM:

Mary C. Spicer, Highway Research Manager

DATE:

April 19, 2012

SUBJECT:

Functional Classification Approval: Minor Collector #0562

Springfield, Main St. (TH-6) and Mill Road (TH-740)

Re-routing due to bridge removal.

FHWA has approved the re-routing of Minor Collector #0562 in Springfield as outlined on page 2 of the March 1, 2012 VTrans letter to FHWA (attached).

Please update your records as necessary.

attach

DISTRIBUTION LIST:

Chris Cole, Director of PPAID Rich Tetreault, Director of Program Development Scott Rogers, Director of Operations Rob White, ROW, Utilities, and Survey Tammy Ellis, DTA Wayne Gammell, Maintenance Transportation Administrator Russ Velander, Traffic Shop Mike Hedges, Structures Jonathan Croft, Mapping and GIS Administrator Bruce Nyquist, Highway Safety and Asset Mgmt. Raj Gupta, Traffic Research Engineer Mike Fowler, Pavement Management Susan Clark, Planning Coordinator Shawn Nailor, GIS System Administrator Craig Keller, VTrans Utilities Mandy White, Crash Supervisor



State of Vermont
Policy, Planning & Intermodal Development
Highway Research Section
One National Life Drive
Montpelier, VT 05633-5001
www.aot.state.vt.us

Agency of Transportation

[phone] 802-828-2681 [fax] 802-828-3983 [ttd] 800-253-0191

March 1, 2012

Federal Highway Administration
Matthew Hake, Division Administrator
Attn: Chris Jolly, Planning and Programming Engineer
P.O. Box 568
Montpelier, VT 05601

Re:

Functional Classification: North Springfield, Main Street (TH-6, Minor Collector 0562, 0.17 miles) and Mill Road (TH-740, 0.12 miles).

Dear Chris:

This Agency has received a Functional Classification request from the Southern Windsor County Regional Planning Commission (SWCRPC) for the subject highway segments. The SWCRPC, on behalf of the Town of Springfield, is requesting a change in the Functional Classification of Main Street, currently a segment of Minor Collector 0562 on a State Class 2 town highway. I am submitting the information below for your approval.

In discussion with this Agency's Mapping staff, it was brought to my attention that a section of Main Street in North Springfield between Mill Road and VT-106 is comprised of two dead end segments due to the elimination of a bridge over the Black River in 2001. Main Street, from Mill Road to the VT-106 intersection, is currently classified as a State Class 2 Town Highway (TH-6). This segment is also on the Federal Functional Classification system as a Minor Collector (#0562).

Due to the elimination of the bridge creating two dead end segments, my comments to the town and SWCRPC were that two issues will need to be resolved:

 A State Class 2 TH cannot be a dead end unless it serves a significant traffic generator. In this case, if I were to reevaluate Main Street based on the Class 2 TH guidelines, this road would not meet the minimum class rating.

FAFuncCitSpringfield-Main St and Mill St-MinColl switch\text{FHWA No Springfield-MinColl change request-2012.doc}
Page 1 of 2

The current dead end segments do not satisfy the Federal Functional Classification criteria for Minor Collector.

My recommended solution to the town and the SWCRPC:

 Reassign the current Class 2 segment on Main Street to Mill Road and reclassify the two Main Street dead end segments to Class 3.

The town will continue their work with Johnathan Croft on the State's TH Classification changes.

Re-assign Minor Collector #0562 from along Main Street (Mill to VT-106) to along Mill Road (Mill to VT-106).

The town and the SWCRPC have since provided me with their request for each of the recommendations above. (Copy of their letter to this Agency is attached.)

Since the elimination of the bridge on Main Street over the Black River, through traffic from Main Street has been diverted to the Mill Road section. (The estimated AADT in 2008 on Mill Road was 1050.) Mill Road is paved and the land use activity includes residential.

Based on my review and my discussion with the SWCRPC staff, I am requesting approval for my recommendation #2 above as it relates to the reassignment of MinColl 0562 in the village of North Springfield.

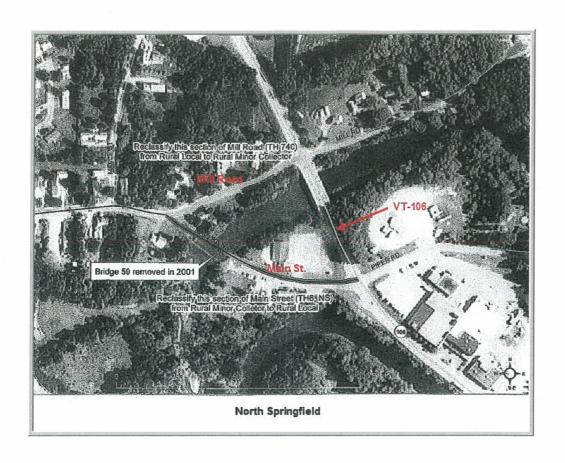
Sincerely,

Chris Cole Director PPAID

By: Mary C. Spicer Highway Research (802) 828-2681

attach

Susan Clark, VTrans Planning Coordinator
Johnathan Croft, VTrans GIS/Mapping Unit
Tammy Ellis, VTrans District Transportation Administrator
Jason Rasmussen, Sr. Planner SWCRPC
Town of Spring field, Mar.
Page 2 of 2



Robert J. Forguites
Town Manager

TOWN OF SPRINGFIELD

Springfield, Vermont 05156 (802) 885-2104 FAX (802) 885-1617

January 12, 2012

Sara Moulton, Mapping & GIS Unit Vermont Agency of Transportation One National Life Drive Montpelier, Vermont 05633-5001

Dear Sara:

Enclosed is a Certificate of Highway Mileage for the Town of Springfield for the year ending February 10, 2012 from the Town of Springfield, Vermont.

I have listed on the form a subtraction of .05 miles. I discussed this with you on the phone last week. It is for the short section of Main Street, North Springfield that was closed about ten years ago when the Vermont Agency of Transportation did a Reconstruction Project on Mill Road and removed the former "Decorating Center Bridge." That section of Main Street and the Bridge have not been removed from the State Highway Map. I'm enclosing a map showing the section I am referring to. Hopefully, this will allow you to remove that section. Having it on the Map creates problems for truckers because the mapping service tries to route them across the non existent Bridge and they have trouble turning around.

Thank you for your assistance with this and if you have nay problems, please contact me.

Very truly yours,

Robert J. Forguites

Town Manager

RJF/pap Enclosure



Moulton, Sara

From:

Croft, Johnathan

Sent:

Friday, March 02, 2012 8:40 AM

To:

Moulton, Sara

Subject:

FW: Springfield Functional Classification Request: Main St. and Mill Street.

Attachments:

FHWA No.Springfield-MinColl change request-2012.pdf

Sara.

FYI on Springfield's functional class change.

Johnathan

From: Spicer, Mary

Sent: Friday, March 02, 2012 6:38 AM

To: Clark, Susan; Croft, Johnathan; Ellis, Tammy; 'Jason Rasmussen'

Subject: Springfield Functional Classification Request: Main St. and Mill Street.

Happy Friday all!

Attached is a scanned copy of the letter I am sending to FHWA for approval to reassign Minor Collector #0562 in North Springfield from Main Street to Mill Road.

(The town is also working with Johnathan Croft to reassign the State TH classification on those two streets ,both between the Mill Road and VT-106 intersection.)

Once I get a response from FHWA, I will send out another note.

Jason: I am mailing a hard copy of this request to FHWA to Mr. Forguites, Springfield Town Manager.

If any questions, just let me know.

Mary

Mary C. Spicer ,Highway Research Mgr. Vermont Agency of Transportation, PPAID National Life Building, Drawer33,Montpelier,VT 05633

Phone: (802) 828-2681 Fax: (802) 828-3983

Email: mary.spicer@state.vt.us

HPMS, Crash System, State and Federal Highway

Classification, Videolog, Sufficiency Ratings, FARS Supervisor

Crash Help: AOT-CrashRequests@state.vt.us Videolog Web: http://videologs.vermont.gov/

DPPA: http://dmv.vermont.gov/sites/dmv/files/pdf/DMV-VG118-DPPA Agreement Individual.pdf

For Highway Research Publications:

http://www.aot.state.vt.us/Planning/Documents/HighResearch/Publications/pub.htm



www.aot.state.vt.us

State of Vermont Agency of Transportation Policy, Planning & Intermodal Development **Highway Research Section** One National Life Drive [fax] Montpelier, VT 05633-5001

[ttd]

[phone] 802-828-2681

802-828-3983

800-253-0191

March 1, 2012

Federal Highway Administration Matthew Hake, Division Administrator Attn: Chris Jolly, Planning and Programming Engineer P.O. Box 568 Montpelier, VT 05601

Functional Classification: North Springfield, Main Street (TH-6, Minor Collector Re: 0562, 0.17 miles) and Mill Road (TH-740, 0.12 miles).

Dear Chris:

This Agency has received a Functional Classification request from the Southern Windsor County Regional Planning Commission (SWCRPC) for the subject highway segments. The SWCRPC, on behalf of the Town of Springfield, is requesting a change in the Functional Classification of Main Street, currently a segment of Minor Collector 0562 on a State Class 2 town highway. I am submitting the information below for your approval.

In discussion with this Agency's Mapping staff, it was brought to my attention that a section of Main Street in North Springfield between Mill Road and VT-106 is comprised of two dead end segments due to the elimination of a bridge over the Black River in 2001. Main Street, from Mill Road to the VT-106 intersection, is currently classified as a State Class 2 Town Highway (TH-6). This segment is also on the Federal Functional Classification system as a Minor Collector (#0562).

Due to the elimination of the bridge creating two dead end segments, my comments to the town and SWCRPC were that two issues will need to be resolved:

> 1. A State Class 2 TH cannot be a dead end unless it serves a significant traffic generator. In this case, if I were to reevaluate Main Street based on the Class 2 TH guidelines, this road would not meet the minimum class rating.

2. The current dead end segments do not satisfy the Federal Functional Classification criteria for Minor Collector.

My recommended solution to the town and the SWCRPC:

1. Reassign the current Class 2 segment on Main Street to Mill Road and reclassify the two Main Street dead end segments to Class 3.

The town will continue their work with Johnathan Croft on the State's TH Classification changes.

2. Re-assign Minor Collector #0562 from along Main Street (Mill to VT-106) to along Mill Road (Mill to VT-106).

The town and the SWCRPC have since provided me with their request for each of the recommendations above. (Copy of their letter to this Agency is attached.)

Since the elimination of the bridge on Main Street over the Black River, through traffic from Main Street has been diverted to the Mill Road section. (The estimated AADT in 2008 on Mill Road was 1050.) Mill Road is paved and the land use activity includes residential.

Based on my review and my discussion with the SWCRPC staff, I am requesting approval for my recommendation #2 above as it relates to the reassignment of MinColl 0562 in the village of North Springfield.

Sincerely,

Chris Cole Director PPAID

By: Mary C. Spicer Highway Research (802) 828-2681

attach

Susan Clark, VTrans Planning Coordinator
Johnathan Croft, VTrans GIS/Mapping Unit
Tammy Ellis, VTrans District Transportation Administrator
Jason Rasmussen, Sr. Planner SWCRPC
Town of Spring field, Mgr.
Page 2 of 2

Moulton, Sara

From:

Spicer, Mary

Sent:

Tuesday, January 31, 2012 3:11 PM

To:

Croft, Johnathan

Cc:

Clark, Susan; Moulton, Sara

Subject:

Springfield: Main St. Class 2 TH and MinCollecor 0562 changes

Attachments:

PDF-Letter to Town of Springfield-TH6 MainSt-013012.pdf

Johnathan,

Attached is a PDF of the letter I will be sending out to Mr. Forguites at the Town of Springfield.

If you wish to move the Class 2 resolution along sooner than later, feel free to email the attached letter to him. I will still

send the hard copy.

Mary

Mary C. Spicer ,Highway Research Mgr.

Vermont Agency of Transportation, PPAID

National Life Building, Drawer33, Montpelier, VT 05633

Phone: (802) 828-2681 Fax: (802) 828-3983

Email: mary.spicer@state.vt.us

HPMS, Crash System, State and Federal Highway

Classification, Videolog, Sufficiency Ratings, FARS Supervisor

Crash Help: <u>AOT-CrashRequests@state.vt.us</u> Videolog Web: <u>http://videologs.vermont.gov/</u>

DPPA: http://dmv.vermont.gov/sites/dmv/files/pdf/DMV-VG118-DPPA Agreement Individual.pdf

For Highway Research Publications:

http://www.aot.state.vt.us/Planning/Documents/HighResearch/Publications/pub.htm



State of Vermont

Agency of Transportation

Policy, Planning and Intermodal Development

Highway Research Section One National Life Drive [phone] 802-828-2681 [fax] 802-828-3983

Montpelier, VT 05633-5001

[ttd] 800-253-0191

www.aot.state.vt.us

January 31, 2012

Town of Springfield

ATTN: Robert J. Forguites, Town Manager

96 Main St.

Springfield, VT 05156

Re: Main St (TH-6) Class 2/Minor Collector #0562

Mr. Forguites:

I am the Highway Research chief in VTrans and two of my areas of responsibility include the State's town highway classification and the Federal Functional Classification inventory. I am writing to you regarding these two classification types in how they relate to VTrans' findings regarding Main Street in North Springfield.

In discussion with this Agency's Mapping staff, it was brought to my attention that a section of Main Street in North Springfield between Mill Road and VT-106 is comprised of two dead end segments due to the elimination of a bridge over the Black River.

Main Street, from Mill Road to the VT-106 intersection, is currently classified as a State Class 2 Town Highway (TH-6). This segment is also on the Federal Functional Classification system as a Minor Collector (#0562).

Due to the elimination of the bridge creating two dead end segments, two issues will need to be resolved:

- 1. A Class 2 TH cannot be a dead end unless it serves a significant traffic generator. In this case, if I were to reevaluate Main Street based on the Class 2 TH guidelines, this road would not meet the minimum class rating.
- 2. The current dead end segments do not satisfy the Federal Functional Classification criteria for Minor Collector.

My recommended solution:

1. Reassign the current Class 2 segment on Main Street to Mill Road and reclassify the two Main Street dead end segments to Class 3. It is my understanding that the mileage change will be zero, and involve simply a trade in location.

You can continue to work with Johnathan Croft on the State's TH Classification changes. I have reviewed the information I have at hand for the Mill Road segment (0.12 miles, from TH-6 to VT-106) and it looks like the guidelines for qualifying under Class 2 TH are satisfied.

2. Re-assign Minor Collector #0562 from along Main Street to along Mill Road. Again, there will be no mileage changes.

You will be working with me on this change. I have attached the steps necessary to make the changes to Minor Collector #0562. Please let me know if you have any questions. (My contact information is below.)

I have included a map of the subject highway segments. I have also copied VTrans' Mapping staff (Johnathan Croft and Sara Moulton) for their reference.

Please contact me in regards to my suggestions above. I look forward to working with you.

Sincerely,

Mary C. Spicer

Highway Research Manager Phone: (802) 828-2681

Email: mary.spicer@state.vt.us

EXAMPLE: A Town wishes to classify a Town Highway a Rural Minor Collector.

The Town should bring forward their request for classification to the attention of the Regional Planning Commission.

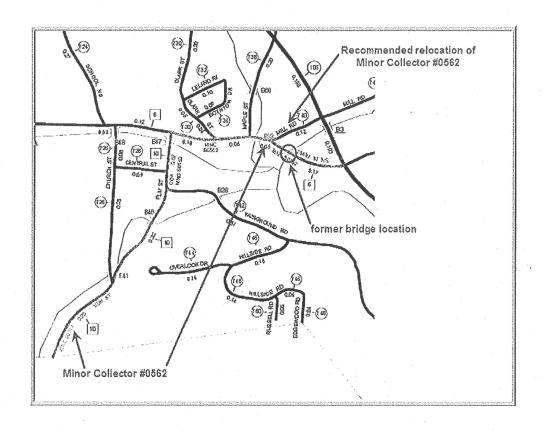
The Town needs to submit a letter to this Agency's Policy, Planning and Intermodal Development (PPAID) Division, ATTN: Mary Spicer, Highway Research, a formal request to classify the Town Highway as a Minor Collector. (Mailing address is below.) This is usually done via the Regional Planning Commission or MPO. The letter should provide a justification for the classification, and include a detailed description about the characteristics of the road under review. (Such as traffic volume, how the road is used by the town, types of land use activities, mobility and land access information, etc.)

If the request was previously discussed with Mary Spicer, please note in the letter that discussion. Refer to any dated VTrans letter and/or email.

VTrans' Highway Research Section will use the information provided by the Town and/or RPC/MPO, as well as in-house references, to determine if the request complies with the criteria as stated in the *Highway Functional Classification Concepts*, *Criteria and Procedures* report. (http://www.tpd.az.gov/gis/fclass/fc_fhwa_gdeln.php.)

If the request meets the criteria per above report, then VTrans submits the request to FHWA (Federal Highway Administration) for final approval.

Requests should be mailed to:
Vermont Agency of Transportation
Policy, Planning and Intermodal Development
ATTN: Mary Spicer
National Life Building
Drawer 33
Montpelier, VT 05633



attach

cc: Johnathan Croft, Chief of Mapping Sara Moulton, Mapping & GIS Specialist Susan Clark, PPAID Planning Coordinator



State of Vermont Agency of Transportation

Policy, Planning and Intermodal Development

 Highway Research Section
 [phone]
 802-828-2681

 One National Life Drive
 [fax]
 802-828-3983

 Montpelier, VT 05633-5001
 [ttd]
 800-253-0191

www.aot.state.vt.us

January 30, 2012

Town of Springfield ATTN: Robert J. Forguites, Town Manager 96 Main St. Springfield, VT 05156

Re: Main St (TH-6) Class 2/Minor Collector #0562

Mr. Forguites:

I am the Highway Research chief in VTrans and two of my areas of responsibility include the State's town highway classification and the Federal Functional Classification inventory. I am writing to you regarding these two classification types in how they relate to VTrans' findings regarding Main Street in North Springfield.

In discussion with this Agency's Mapping/GIS staff, it was brought to my attention that Main Street in North Springfield is comprised of two dead end segments due to the elimination of a bridge over the Black River.

Main Street, from Mill Road to the VT-106 intersection is currently classified as a State Class 2 Town Highway (TH-6). This segment is also on the Federal Functional Classification system as a Minor Collector (MinColl #0562).

Due to the elimination of the bridge creating two dead end segments, two issues will need to be resolved:

- 1. A Class 2 TH cannot be a dead end unless it serves a significant traffic generator. In this case, if I were to reevaluate Main Street based on the Class 2 TH guidelines, this road would not meet the minimum class rating.
- 2. The current dead end segments do not satisfy the Federal Functional Classification criteria for Minor Collector.

My recommended solution:

1. Reassign the current Class 2 segment on Main Street to Mill Road and reclassify the two Main Street dead end segments to

- Class 3. It is my understanding that the mileage change will be zero, and involve simply a trade in location.
- 2. Re-assign Minor Collector #0562 from along Main Street to along Mill Road. Again, there will be no mileage changes.

I have included a map of the subject highway segments below. I have also copied VTrans' Mapping/GIS staff (Johnathan Croft and Sara Moulton) for their reference.

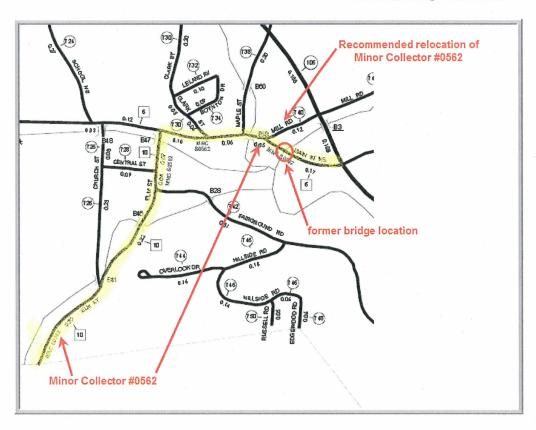
Please contact me in regards to my suggestions above. I look forward to working with you.

Sincerely

Mary C. Spicer Highway Research Manager

Phone: (802) 828-2681

Email: mary.spicer@state.vt.us

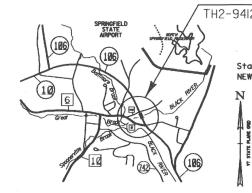


cc: Johnathan Croft, Mapping and GIS Chief Sara Moulton, Mapping/GIS Susan Clark, PPAID Planning Coord.



STATE OF VERMONT AGENCY OF TRANSPORTATION





TH2-94|2

State of NEW YORK

ADDISON ORANGE State of NEW HAMPSHIRE

RUTLAND X

WHO HAMPSHIRE

MASSACHUSETTS

PROPOSED IMPROVEMENT

TOWN OF SPRINGFIELD COUNTY OF WINDSOR TH 6 & TH 740 (COLLECTOR)

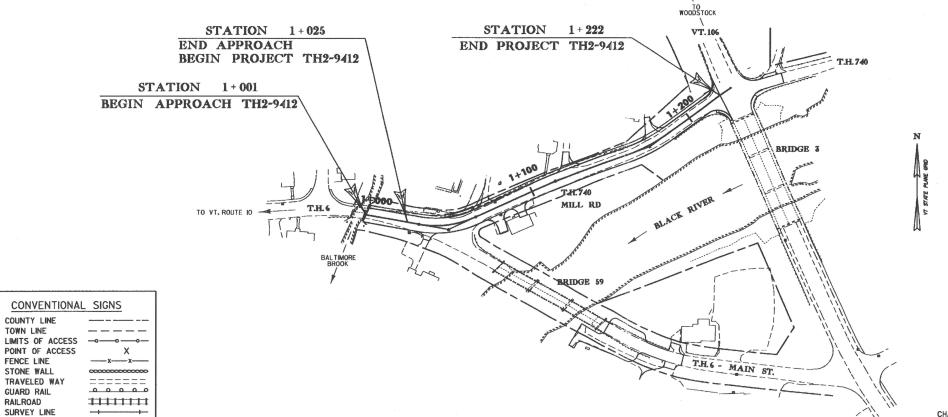
BEGINNING ON T.H. 6 AT THE BRIDGE OVER BALTIMORE BROOK AND EXTENDING EASTERLY ALONG T.H. 740 197 m TO THE INTERSECTION WITH VT. ROUTE 106

LENGTH OF ROADWAY = 197.00 m = 0.197 km LENGTH OF PROJECT = 197.00 m = 0.197 km

WORK TO BE PERFORMED UNDER THIS PROJECT INCLUDES RECONSTRUCTION OF T.H. 6 AND T.H. 740
WITH NEW PAVEMENT, SUBBASE, DRAINAGE, CURB, AND SIDEWALK PLUS THE REMOVAL OF BRIDGE 59 ON T.H. 6
AND GUARDRAIL REPLACEMENT AND DITCH WORK ON THE WEST SIDE OF VT 106

SCALE IN METERS

1:1000



CULVERT

TREES

POWER POLE

TELEPHONE POLE

PROPERTY LINE

SLOPE RIGHTS

TOE OF SLOPE

TOP OF CUT

R.O.W. TAKING LINE

CONTROL OF ACCESS -

DATUM

VERTICAL

HORIZONTAL

NAVD88

NAD83(92)

SR ___

RECORD PLANS CONTRACTOR: WHITCOME CONTRUCTION - WALPOLE, NH RESIDENT ENGINEER: CHARLIE HARDING CONSTRUCTION BEGAN: JULY 2, 2001 CONSTRUCTION COMPLETE: RECORD PLANS BY: CADD FINALS & CHARLIE HARDING I HEREBY CERTIFY THAT ALL THE CONSTRUCTION REQUIRED BY THIS SET OF DRAWINGS HAS BEEN ACCOMPLISHED AS INDICATED HEREIN. BY RESIDENT ENGINEER DATE JULY 06, 2007

elative to this project may be found on micrfilm in Central Files.

TRAFFIC DATA

1999 ADT = 1890 2019 ADT = 2560 2019 DHV = 360 2019 ADTT = 30 EB %D = 54 WB %D = 46 2019 %T = 1 DESIGN SPEED = 40 km/h 20 yr 18-KIP ESAL'S = 253,000 40 yr 18-KIP ESAL'S = 776,000



THESE PLANS ARE SUBJECT TO SUCH ENGINEERING CHANGES AS MAY BE REQUIRED BY THE FEDERAL HIGHWAY ADMINISTRATION OR THE CHIEF ENGINEER.

CONSTRUCTION IS TO BE CARRIED ON IN ACCORDANCE WITH THESE PLANS AND THE STANDARD SPECIFICATIONS FOR CONSTRUCTION DATED 1995, AS APPROVED BY THE FEDERAL HIGHWAY ADMINISTRATION ON AUGUST 21, 1995 FOR USE ON THIS PROJECT, INCLUDING ALL SUBSEQUENT REVISIONS AND SUCH REVISED SPECIFICATIONS AND SPECIAL PROVISIONS AS ARE INCORPORATED IN THESE

APPROVED DATE 4/3/01

PROJECT MANAGER: ALEC PORTALUPI

PROJECT SPRINGFIELD
TH2 9412
SHEET 1 OF 58 SHEETS

94J074/structures/dJ074bdr.dgn/dJ074tlt

