APPROVED:

CERTIFICATE OF HIGHWAY MILEAGE YEAR ENDING FEBRUARY 10, 2012

Fill out form, make and file copy with the Town Clerk, and mail ORIGINAL, before February 20, 2012 to: Vermont Agency of Transportation, Division of Policy, Planning and Intermodal Development, One National Life Drive, Montpelier, VT 05633.

We, the members of the legislative body of READING

in WINDSOR

County

on an oath state that the mileage of highways, according to Vermont Statutes Annotated, Title 19, Section 305, added 1985, is as follows:

PART I - CHANGES	TOTALS - Please	fill in and calculate totals.
	I CITIES I CUSC	per on the Cutchent Course

Town Highways	Previous Mileage	Added Mileage	Subtracted Mileage	Total	Scenic Highways
Class 1	0.000		1		0.000
Class 2	9.100			9.100	0.000
Class 3	30.24		-	30.24	0.000
State Highway	7.481		0.002	7.479	0.000
Total	46.821			46.819	0.000
* Class 1 Lane	0.000				0.000
* Class 4	17.36			17.36	
* Legal Trail	0.25	*		0.25	1
* Unidentified Corridor	0.00				

* Mileage for Class 1 Lane, Class 4, Legal Trail, and Unidentified Corridor classifications are NOT included in total.

PART II - INFORMATION AND DESCRIPTION OF CHANGES SHOWN ABOVE.

Totals by 5. Moulton

1. NEW HIGHWAYS: Please attach Selectmen's "Certificate of Completion and Opening".

2/6/2012

2. DISCONTINUED: Please attach SIGNED copy of proceedings (minutes of meeting).

Representative, Agency of Transportation

- 3. RECLASSIFIED/REMEASURED: Please attach SIGNED copy of proceedings (minutes of meeting). -0.002 mi VT-44 due to replacement of bridge B1 over Mill Brook and realignment of VT-44
- 4. SCENIC HIGHWAYS: Please attach a copy of order designating/discontinuing Scenic Highways.

IF THERE ARE NO CHANGE	S IN MILEAGE: Check l	box and sign below. [X]	
PART III - SIGNATURES -	PLEASE SIGN.	200	
Selectmen/ Aldermen/ Truste	es Signatures:/	est K. Gellen	
		Jonahn East	mer 1 1 2 12
T/C/V Clerk Signature:	Ry Ochen	Date Fi	led: 1/26/2012
Please sign ORIGINAL and ret	urn it for Transportation s	ignature.	
AGENCY OF TRANSPORT	ATION APPROVAL:	Signed copy will be return	ed to T/C/V Clerk.
APPROVED:		DATE:	3/27/2012

Vermont Statutes Annotated

Received

JAN 27 2012

Policy, Planning & Intermodal
Development Division

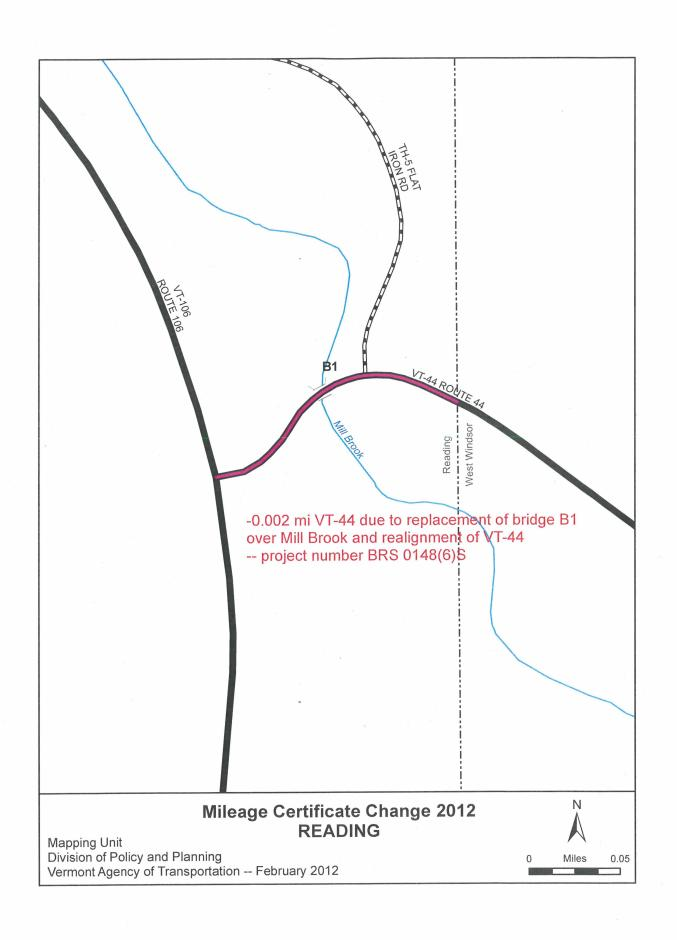
19 V.S.A. § 305. Measurement and inspection

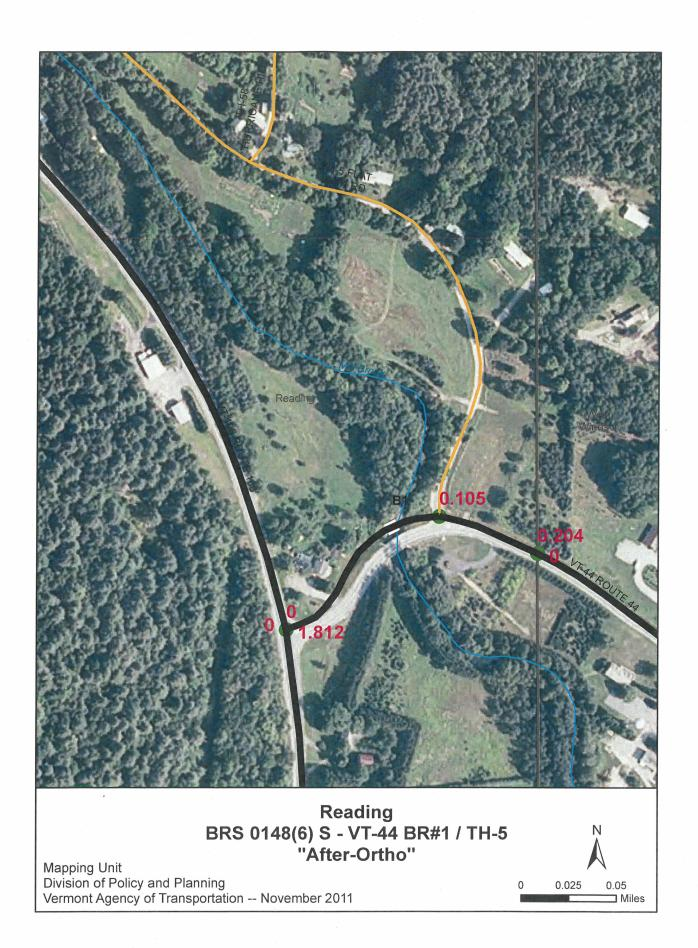
§ 305. Measurement and inspection

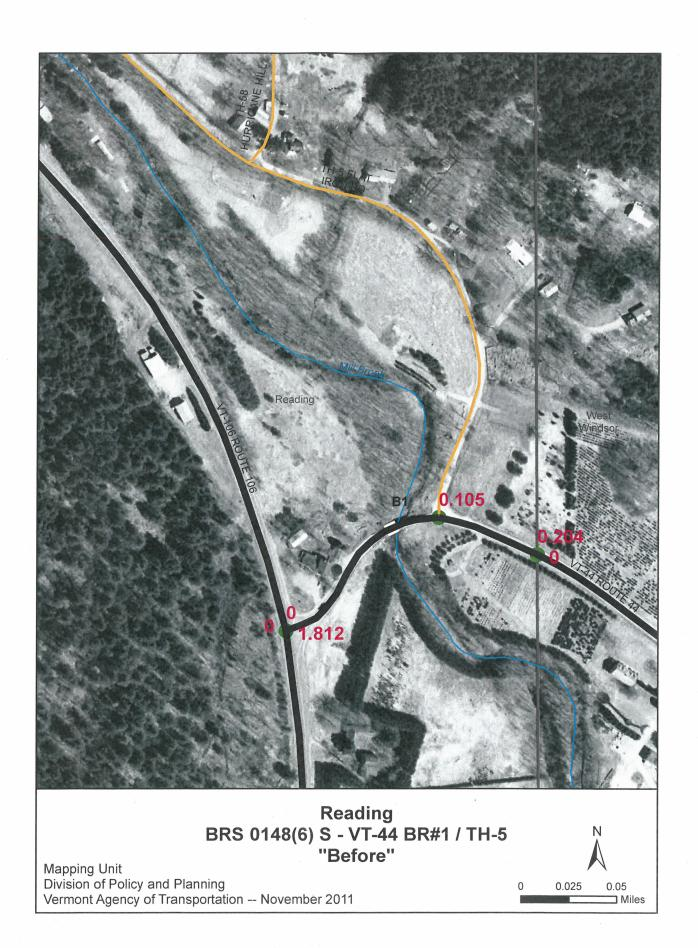
- (a) After reasonable notice to the selectboard, a representative of the agency may measure and inspect the class 1, 2, and 3 town highways in each town to verify the accuracy of the records on file with the agency. Upon request, the selectboard or their designee shall be permitted to accompany the representative of the agency during the measurement and inspection. The agency shall notify the town when any highway, or portion of a highway, does not meet the standards for its assigned class. If the town fails, within one year, to restore the highway or portion of the highway to the accepted standard, or to reclassify, or to discontinue, or develop an acceptable schedule for restoring to the accepted standards, the agency for purposes of apportionment under section 306 of this title shall deduct the affected mileage from that assigned to the town for the particular class of the road in question.
- (b) Annually, on or before February 10, the selectboard shall file with the town clerk a sworn statement of the description and measurements of all class 1, 2, 3, and 4 town highways and trails then in existence, including any special designation such as a throughway or scenic highway. When class 1, 2, 3, or 4 town highways, trails, or unidentified corridors are accepted, discontinued, or reclassified, a copy of the proceedings shall be filed in the town clerk's office and a copy shall be forwarded to the agency.
- (c) All class 1, 2, 3, and 4 town highways and trails shall appear on the town highway maps by July 1, 2015.
- (d) At least 45 days prior to first including a town highway or trail that is not clearly observable by physical evidence of its use as a highway or trail and that is legally established prior to February 10, 2006 in the sworn statement required under subsection (b) of this section, the legislative body of the municipality shall provide written notice and an opportunity to be heard at a duly warned meeting of the legislative body to persons owning lands through which a highway or trail passes or abuts.
- (e) The agency shall not accept any change in mileage until the records required to be filed in the town clerk's office by this section are received by the agency. A request by a municipality to the agency for a change in mileage shall include a description of the affected highway or trail, a copy of any surveys of the affected highway or trail, minutes of meetings at which the legislative body took action with respect to the changes, and a current town highway map with the requested deletions and additions sketched on it. A survey shall not be required for class 4 town highways that are legally established prior to February 10, 2006. All records filed with the agency are subject to verification in accordance with subsection (a) of this section.
- (f) The selectboard of any town who are aggrieved by a finding of the agency concerning the measurement, description or classification of a town highway may appeal to the transportation board by filing a notice of appeal with the executive secretary of the transportation board.
- (g) The agency shall provide each town with a map of all of the highways in that town together with the mileage of each class 1, 2, 3, and 4 highway, as well as each trail, and such other information as the agency deems appropriate.

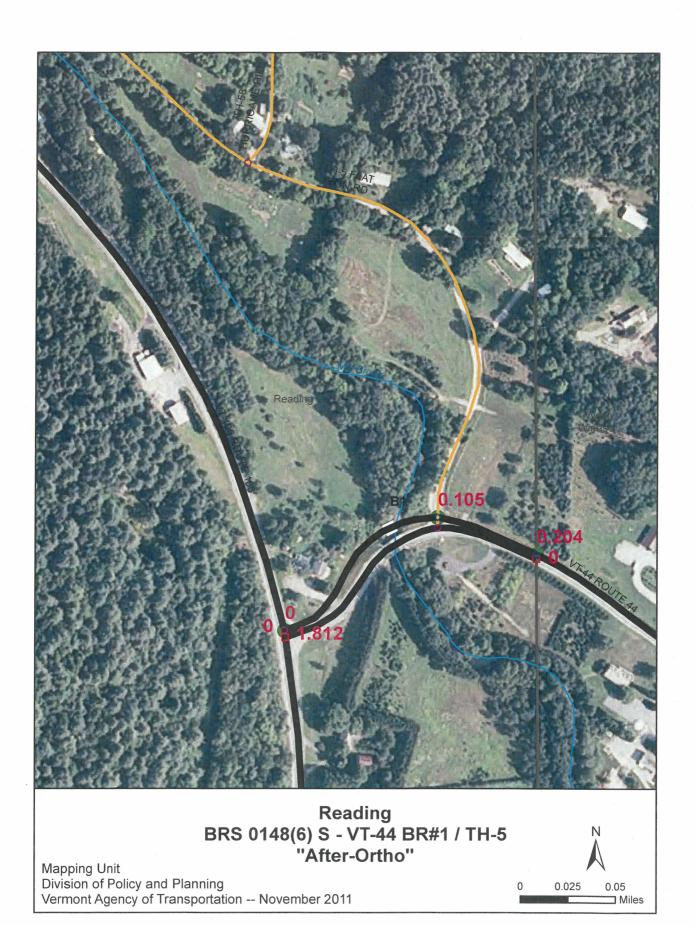
Excerpt of 19 V.S.A. § 305 - Measurement and inspection from Vermont Statutes Online located at – http://www.leg.state.vt.us/statutes/fullsection.cfm?Title=19&Chapter=003&Section=00305

12/20/2010











Copy for DIA

RELINQUISHMENT AND MAINTENANCE AGREEMENT BETWEEN VERMONT AGENCY OF TRANSPORTATION AND TOWN OF READING

THIS AGREEMENT, made by and between the State of Vermont, Agency of Transportation, ("STATE"), and the Town of Reading, a municipal corporation located in the County of Windsor and State of Vermont, acting through its Selectboard ("TOWN").

WITNESSETH:

WHEREAS, the State, in connection with Highway Project Reading BRS 0148(6) S , a project that replaced Vermont Route 44 Bridge #1 over the Mill Brook; recently concluded improvements to the town highway approach at the intersection of Vermont Route 44 and Town Highway #5; and

WHEREAS, the parties agree that upon conclusion of construction, that is now appropriate to relinquish a certain section of highway from STATE control to TOWN control, referred to as "relinquishment"; and that the maintenance and repair of a certain portion of Town Highway # 5, referred to as "maintenance agreement zone," should be under the control of the TOWN pursuant to 19 V.S.A. § 310 and that the relinquishment and assignment of maintenance and repair to the Town is in the best public interest;

NOW, THEREFORE, the parties, intending to be legally bound, hereby agree as follows:

1. Relinquishment. The State hereby relinquishes and the Town hereby accepts control of the following described section of Town Highway #5:

RELINQUISHMENT #1: (Town Highway 5)

Beginning at a point in the existing northwesterly right-of-way boundary of Town Highway #5, 51.86 feet distant northerly radially from approximate station 15+14.829 of the established centerline of Highway Project Reading BRS 0148 (6)S;

thence 130.43 feet, more or less, northeasterly to a point in the northwesterly right-of-way boundary of Town Highway #5, 24.75 feet distant northwesterly from approximate station 101+69.737 of the Town Highway 5 centerline of the Highway Project;

thence 129.57 feet, more of less, southwesterly along the northwesterly right-of-way boundary of Town Highway #5 to the point of beginning.

The relinquishment area also includes slope easements within and adjacent to the relinquishment area and is subject to any utility rights-of-way and /or easements of record (if any).

The State retains ownership of the underlying fee.

2. Control of Junkyards. No junkyards as defined in 23 U.S.C.§ 136 and 24 V.S. A. § 2241, shall be established or maintained on the relinquishment area.

- 3. Control of Outdoor Advertising. Any outdoor advertising structures erected on the relinquishment area herein described shall comply with 23 U.S. C. § 131 and 10 V.S. A. Chapter 21.
- 4. Future Maintenance and Repairs. The Town will be responsible for all future maintenance and repairs in connection with the relinquishment agreement described above.
- 5. Encroachments. The Town will not permit any encroachments on the relinquishment area without written permission of the State.
- 6. Maintenance Agreement Zone. In a certain area, hereinafter referred to a "maintenance agreement zone", the operation and maintenance of a certain portion of Town Highway #5 should be under control of the Town.
- 7. Description of Maintenance Agreement Zone. The STATE turns over and the TOWN accepts the right and obligation for future maintenance and repairs on the section of highway located within the maintenance agreement zone. The maintenance agreement zone as follows:

MAINTENANCE AGREEMENT ZONE #1: (Town Highway #5)

Beginning at a point on Town Highway #5 centerline at station 100+11.000 of Highway Project Reading BRS 0148 (6)S;

thence 37.00 feet, more or less, northeasterly along the Town Highway #5 centerline to station 100+48.000 of the Town Highway #5 centerline of the Highway Project.

- 8. Encroachments. The Town will not permit any encroachments on the maintenance agreement zone described above without written permission of the Vermont Agency of Transportation.
- 9. Release. The TOWN hereby releases and discharges the STATE from any and all damages or claims of damages now or in the future in connection with the right and obligation herein contained.
- 10. Incorporation by Reference. In aid of the description herein contained in this Agreement, reference is hereby made to plans of Highway Project Reading BRS 0148 (6)S, as filed on the 19th day of July, 2004, in the clerk's office of the Town of Reading and on any revisions thereto subsequently filed therein.

IN WITNESS WHEREOF, the STATE OF VERMONT has caused its name to be subscribed, RICHARD TEMENTER this 17 day of
By: Auta / Iteaux David C. Dill Its Secretary of Transportation and Duly Authorized Agent
STATE OF VERMONT WASHINGTON COUNTY, ss. At Montpelier, this
appeared David C. Dill and acknowledged the foregoing instrument by him as Secretary of Transportation and duly authorized agent of the STATE OF VERMONT subscribed, to be his free act and deed, and the free act and deed of the STATE OF VERMONT.
Before me, Notary Public Notary Public
APPROVED AS TO FORM:
DATED: 4-23-2010

IN WITNESS WHEREOF, the	TOWN OF READING has caused this instrument to be sign
by its Selectboard, this day o	f, 20 <u>10</u>
	TOWN OF READING
	("TOWN")
	By: Kobert K. Cellew
	Selectboard Member
	C! James Teffan
	Selectboard Member
	Howlon Eastman
	Selectboard Member
TATE OF VERMONT	
WINDSOR COUNTY, ss. if	<i>▶</i>
14	11/4
At Reading, this day of	, 20 10, personally appeared
Robert Allen, james fe	place of Gordon Eastman.
nd acknowledged this instrument, by them	subscribed, to be their free act and deed and the free act
nd deed of the TOWN OF READING.	and the field
induced of the 10 Wil of Tablibario.	Defere me
	Before me,
	Mmy Hacken
	Notary Public '

READING VERMONT, TOWN CLERK'S OFFICE
RECEIVED FOR RECORD

June 28

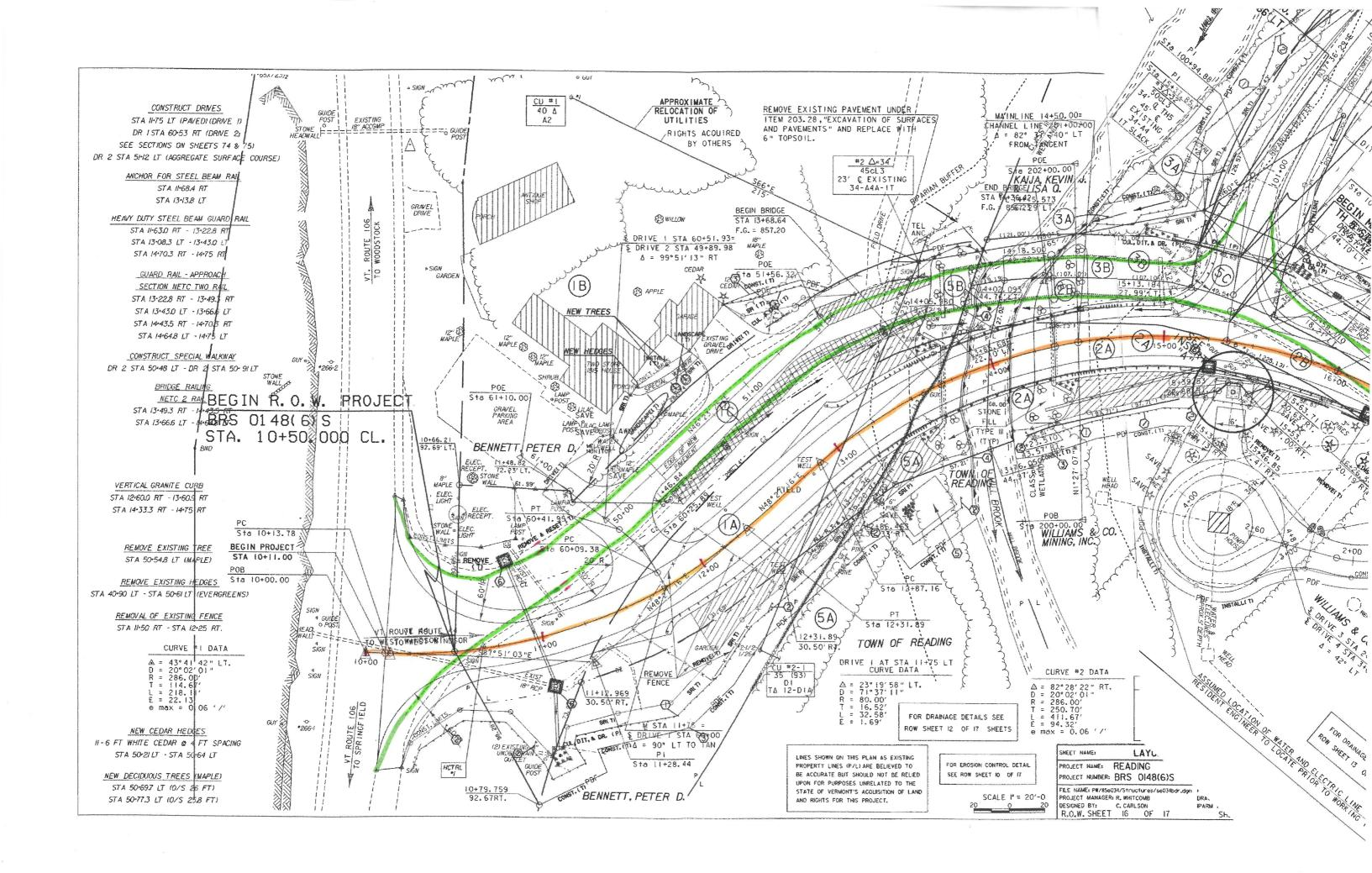
A.D. 2010

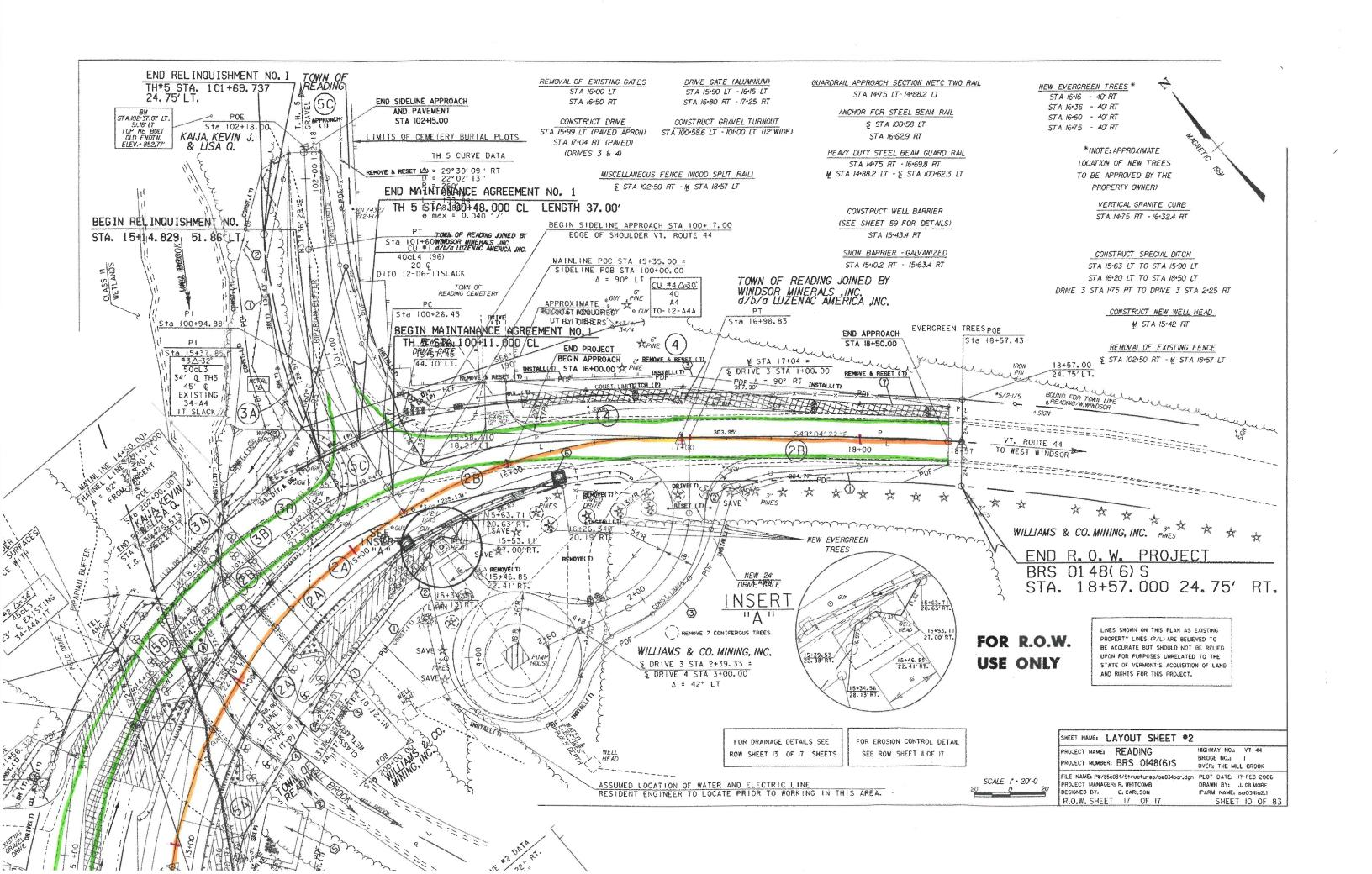
at 10 o'clock 30 minutes 1 M

and recorded in Book 51 Page 427 - 430

Attest: Town Clerk

Re: Reading BRS 0148 (6) S Relinquishment and Maintenance Agreement Page 4 of 4





R.O.W. PLANS

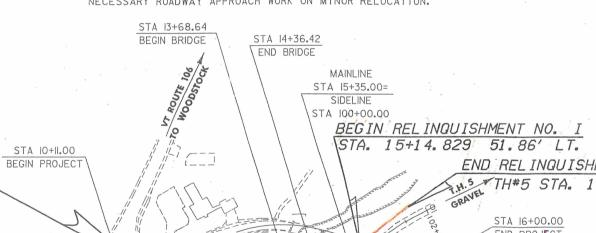
STATE OF VERMONT AGENCY OF TRANSPORTATION



PROPOSED IMPROVEMENT BRIDGE PROJECT

THE PROJECT BEGINS ON VT. 44 AT THE INTERSECTION OF VT. 106 AND CONTINUES EASTERLY ALONG VT. 44 FOR 0.112 MILES

RUADWAY LENGTH = 521.22 FEET
BRIDGE LENGTH = 67.78 FEET
PROJECT LENGTH = 589.00 FEET
R.O.W. PROJECT LENGTH = 807.00 FEET
THE PROJECT CONSISTS OF REPLACING BRIDGE NO. I ON VT. 44
OVER MILL BROOK WITH A NEW SINGLE SPAN BRIDGE INCLUDING
NECESSARY ROADWAY APPROACH WORK ON MINOR RELOCATION.



END RELINQUISHMENT NO. I 1.5 TH#5 STA. 101+69.737 24.75' LT.

BRIDGEWATER

READING

CAVENDISH

END MAINTANANCE AGREEMENT ZONE NO.1 TH 5 STA. 100+48,000 CL. LENGTH 37,00

BEGIN MAINTANANCE AGREEMENT ZONE NO. 1 TH,5 STA. 100+11.000 CL

> END R.O.W. PROJECT BRS 0148(6)S STA. 18+57.000 24.75' RT.

THESE PLANS ARE SUBJECT TO SUCH ENGINEERING CHANGES AS MAY BE REQUIRED BY THE FEDERAL HIGHWAY ADMINISTRATION OR THE DIRECTOR OF PROJECT DEVELOPMENT.

CONSTRUCTION IS TO BE CARRIED ON IN ACCORDANCE WITH THESE PLANS AND THE STANDARD SPECIFICATIONS FOR CONSTRUCTION DATED 2001, AS APPROVED BY THE FEDERAL HIGHWAY ADMINISTRATION ON JANUARY 4, 2001 FOR USE ON THIS PROJECT, INCLUDING ALL SUBSEQUENT REVISIONS AND SUCH REVISED SPECIFICATIONS AND SPECIAL PROVISIONS AS ARE INCORPORATED IN THESE



LINES SHOWN ON THIS PLAN AS EXISTING PROPERTY LINES (P/L) ARE BELIEVED TO

BE ACCURATE BUT SHOULD NOT BE RELIED UPON FOR PURPOSES UNRELATED TO THE STATE OF VERMONT'S ACQUISITION OF LAND AND RIGHTS FOR THIS PROJECT.

CANADA

MASSACHUSETTS

State of NEW YORK

BRS 0148(6)5 LOCATION

> READING RRS NIARIEIS

CONVENTIONAL SYMBOLS

COUNTY LINE TOWN LINE LIMITS OF ACCESS POINT OF ACCESS FENCE LINE STONE WALL TRAVELED WAY GUARD RAIL RAII ROAD SURVEY LINE CULVERT POWER POLE TELEPHONE POLE TREES CONTROL OF ACCESS PROPERTY LINE R.O.W. TAKING LINE SLOPE RIGHTS TOP OF CUT

BRS 0148(6)S

BEGIN R.O.W. PROJECT

RIGHT-OF-WAY AGENT OF PROJECT: TIM FRENCH

STA. 10+50.000 CL

SURVEYED BY : C. REED SURVEYED DATE : FEBRUARY 1991

VERTICAL · NGVD 1929

ALL DRIVES AS INDICATED ON PLANS ARE SUBJECT TO PERMITS PURSUANT TO TITLE 19 SECTION IIII, V.S.A.



ROADWAY LENGTH = 521.22 FEET

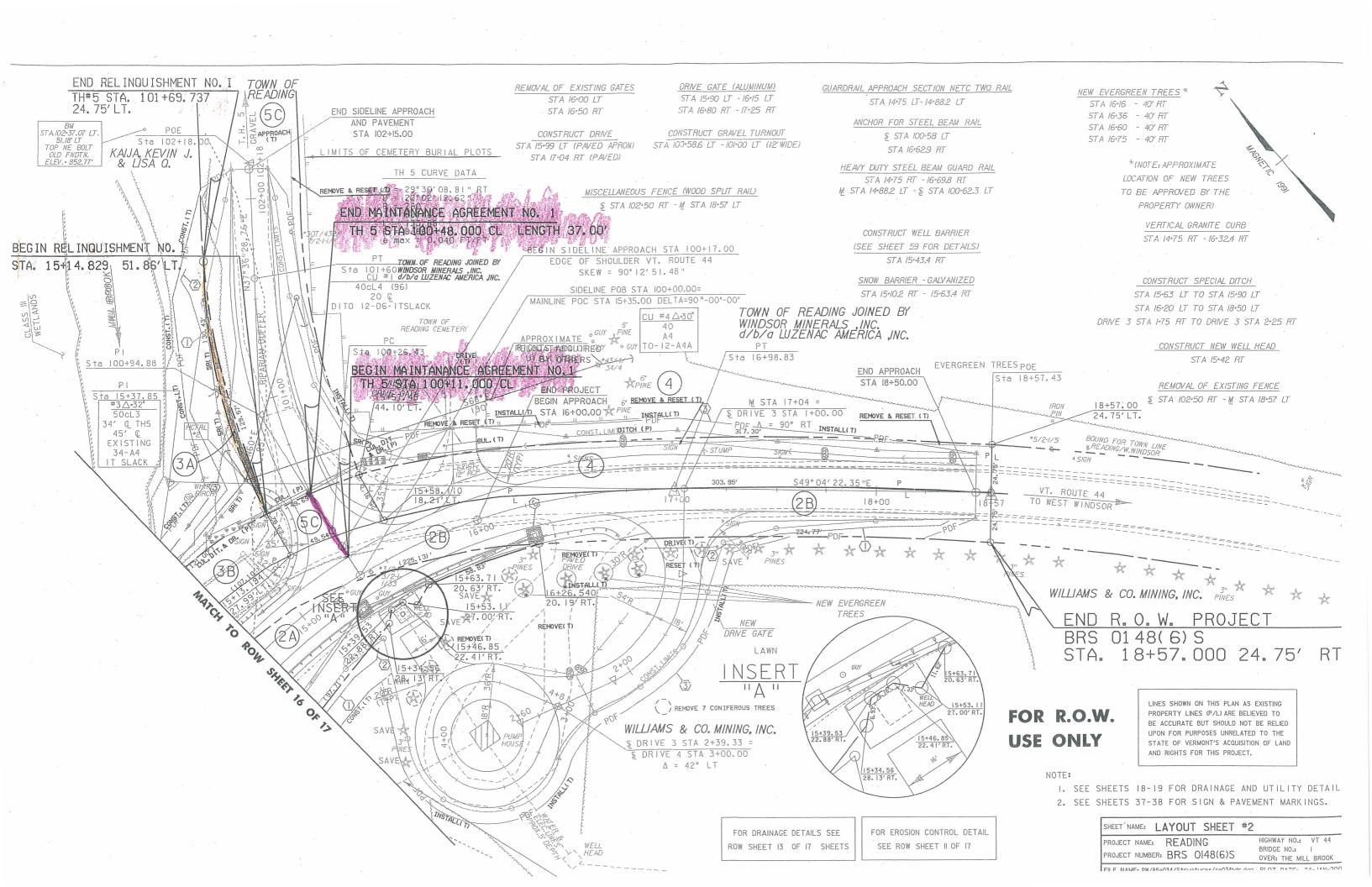


TABLE OF PROJE_ PROPERTY ACQUISITION

AGENCY OF TRANSPORTATION RIGHT OF WAY PLANS DETAIL SHEET

PARCEL NO.	GRANTOR	SHEET NO.	BEGINNING STATION	ENDING STATION	TAKING	REM.		TITLE TAKEN	DATE TOWN OR RECORDS	CITY ED BK. P	G. REMARKS	REVISION NO.	SHEET	DESCRIPTION OF REVISION	DATE	MADE. BY	APPE
3A KAIJA, KEV	VIN J. & LISA Q.	16,17	15+14.829 LT. 14+58.282 LT.	TH 5 101+69.737 LT. TH 5 102+03.825 LT.	323 S.F.±	CONST.	(T) 0.07A±	WD 0.	3-22-05 READING	71 43	4 IMCLUDES EROSION CONTROL & PDF						
			14+58.282 LT. 14+86.923 LT.	15+14.829 LT. TH 5 101+54.979 LT.		CUL., DIT. &	DR. (P) (T) 613 S.F.±				2, 915 S.F. ±						
38		16, 17	14+02.093 LT.	15+58.110 LT.	0.10A±	ALL R. T. & I.					HWY. EASE. VT. RTE. 44 & TH 5						
	EADING WINDSOR MINERALS, INC. ZENAC AMERICA, INC.)	17	15+13.194 LT. TH 5 102+50.000 RT.	18+57,000 LT.	0.20A±	ALL R.T. & I.		QCD 1:	2-20-04 READ ING		8- HWY. EASE. 1 VT. RTE. 44 & TH 5 FENCE						
TUYBYH LUZ	ZEINHO HERICH, INC. 7		TH 5 100+96.506 RT. 15+58.179 LT. 15+59.836 LT.	16+02, 464 LT. 15+90, 000 LT. 16+02, 464 LT. 16+20, 261 LT.		INSTALL CUL., DIT. & SLOPE	(T) 294 S.F.± DR. (P) (P) 522 S.F.±				EROSION CONTROL & PDF				·		
			15+88.253 LT. 15+99.000 LT. 16+00.000 LT. 16+12.418 LT.	17+28. 212 LT.		CULVERT DRIVE REMOVE & RESE DITCH	(P) 607 S.F.±				12' GRAVEL MM 0012 GATE						
- TOUR OF PE			16+12, 418 LT.	18+03.339 LT.		INSTALL	(T) 934 S.F.±				EROSION CONTROL & PDF						
5A TOWN OF RE	-AU ING	16	12+86. 463 RT. 12+25. 980 RT.	14+05.980 LT. 13+65.192 RT.	2941 S.F.±	CONST.	(T) 0.06A±	QCD 1	12-20-04 READ ING	71 20	5- 7 INCLUDES EROSION CONTROL - SEDIMENT SETTLING BASIN, & PDF 2,678 S.F.±						
			12+79.064 RT. 12+80.171 RT.	13+25,000 RT, 12+86,463 RT,		SLOPE ALL R.T. & I.					STONE WALL						
5B		16	13+85, 686 LT.	14+18,500 LT.	508 S.F.±	ALL R.T. & I.					HIGHWAY EASE. VT. RTE. 44						
50		17	15+13.194 LT. TH 5 100+48.000 CL	15+58.110 LT. TH 5 102+15.00 CL	1176 S.F.±	ALL R.T. & I.	(T)				HWY. EASE. TH 5 & VT. RTE. TH 5 INCLUDES EROSION CONT & PDF						
6 VERIZON NEV	W ENGLAND, INC.		15+14.829 LT.	15+58.179 LT.		CUL.	(P)				UTILITY		-				
7 CENTRAL VEF	RMONT PUBLIC SERVICE CORP.										UTILITY		-				
8 VERMONT TEL	LEPHONE COMPANY, INC.										UTILITY						
MAINTENANCE	E AGREEMENT ZONE *1	17	TH 5 100+11.000 CL	TH 5 100+48,000 CL						1	TH 5 LENGTH 37, 00'						
				TH 5 101+69.737 LT.					READING		323 S. F. ±						
									THE THE								
			DR.(P)- DRAINAGI	IG RIGHT		PRESENT TAKING WI	THOUT ACCESS	0.00000	TV LINE	LEGEND	C&T (P) CLEARING CZ (P) CLEAR Z CONST.(T) CONSTRU	G & TRIMMING	UE	(P) PERMANENT UTILITY EASEMENT	R.O.W. PL	ANS EADING	 }
ACCT.mryan IP_PWP:dms02502\re034 DATE PLOTTED 02-DEC			CH.(P)- CHANNEL DRIVE (T)- DRIVE CUL.(P)- CULVER W- WATER SOUF	RIGHT T RIGHT	(P)	PÉRMANEN	HOUT ACCESS ALONG TH ACCESS IT EASEMENT * Y EASEMENT	, KKUPEK	I I LINE	. ,	CONST.(T) CONSTRUING SR SR SR SLOPE R PROPERT TOP OF CONSTRUING SR SLOPE R PROPERT TOP OF CONSTRUING SR SLOPE R SLOPE	IGHTS Y LINE CUT SLOPE	ı	APPROVED: ROGER P. DUMAS DATE: 05-13-0: CHIEF, PLANS & TITLES	BRS R. O. W. SHEE	0148(T 15 OF T 8 OF	6) 17 §

SEE SHEET 2 FOR INDEX OF SHEETS AND LIST OF STANDARDS

RECORD PLANS
CONTRACTOR: MILLER CONSTRUCTION, INC. – WINDSOR, VT
RESIDENT ENGINEER: JACOUES COUTURE
RESIDENT ENGINEER: JACQUES COUTURE
CONSTRUCTION BEGAN: MAY 30, 2006
CONSTRUCTION COMPLETE: SEPTEMBER 28, 2007
RECORD PLANS BY: JACQUES COUTURE & M. BIRCHARD
I HEREBY CERTIFY THAT ALL THE CONSTUCTION REQUIRED BY THIS SET
OF DRAWINGS HAS BEEN ACCOMPLISHED AS INDICATED HEREIN.
BY Jacques & Contura RESIDENT ENGINEER
DATE JAN 6. 2011
NOTE: Any further information concerning final quantities, amounts or other details relative to this project may be found at Central Files in the electronic archives.
relative to this project may be found at Central Files in the electronic archives.

CONVENTIONAL SYMBOLS COUNTY LINE LIMITS OF ACCESS POINT OF ACCESS FENCE LINE STONE WALL TRAVELED WAY GUARD RAIL RAILROAD SURVEY LINE CULVERT POWER POLE TELEPHONE POLE TREES CONTROL OF ACCESS PROPERTY LINE R.O.W. TAKING LINE SLOPE RIGHTS TOP OF CUT TOE OF SLOPE

SURVEYED BY : C. REED SURVEYED DATE : FEBRUARY 1991

DATUM

VERTICAL NGVD 1929 HORIZONTAL NA

STATE OF VERMONT AGENCY OF TRANSPORTATION



PROPOSED IMPROVEMENT BRIDGE PROJECT

TOWN OF READING

COUNTY OF WINDSOR

ROUTE NO.: VT 44 MAJOR COLLECTOR BRIDGE NO.: I

PROJECT LOCATION:

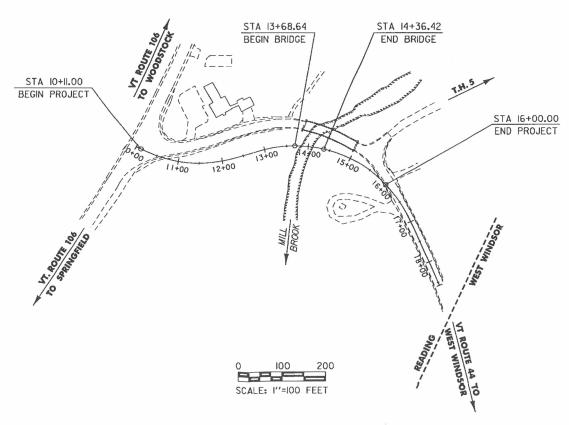
BEGINNING AT A POINT AT THE INTERSECTION OF VT 106 AND VT 44 AND EXTENDING EASTERLY 0.112 MILES ALONG VT 44.

PROJECT DESCRIPTION: REPLACEMENT OF THE EXISTING BRIDGE INCLUDING RELATED APPROACH ROADWAY ON MINOR RELOCATION AND CHANNEL WORK.

> LENGTH OF STRUCTURE: LENGTH OF ROADWAY:

LENGTH OF PROJECT :

67.78 FEET 521.22 FEET 589.00 FEET





BRIDGEWATER

READING

CAVENDISH

DPRPIN 85e034

CANADA

Commonwealth of

MASSACHUSETTS

State of NEW HAMPSHIRE

State of NEW YORK

BRS 0148(6)5 LOCATION

Project Acceptance Date 5/8/2008

THESE PLANS ARE SUBJECT TO SUCH ENGINEERING CHANGES AS MAY BE REQUIRED BY THE FEDERAL HIGHWAY ADMINISTRATION OR THE DIRECTOR OF PROGRAM DEVELOPMENT.

CONSTRUCTION IS TO BE CARRIED ON IN ACCORDANCE WITH THESE PLANS AND THE STANDARD SPECIFICATIONS FOR CONSTRUCTION DATED 2001, AS APPROVED BY THE FEDERAL HIGHWAY ADMINISTRATION ON JANUARY 4, 2001 FOR USE ON THIS PROJECT, INCLUDING ALL SUBSEQUENT REVISIONS AND SUCH REVISED SPECIFICATIONS AND SPECIAL PROVISIONS AS ARE INCORPORATED IN THESE se034ti.

PW/85e034/Structures/se034bdr. dgn

DIRECTOR OF PROGRAM DEVELOPMENT

PROJECT NAME : READING PROJECT NUMBER: BRS 0148 (6) S

03-FEB-2006 SHEET I OF 83 SHEETS

APPROVED Tuelo John DATE 2-6-06 PROJECT MANAGER : ROGER WHITCOMB

