CERTIFICATE OF HIGHWAY MILEAGE YEAR ENDING FEBRUARY 10, 2012

Fill out form, make and file copy with the Town Clerk, and mail ORIGINAL, before February 20, 2012 to: Vermont Agency of Transportation, Division of Policy, Planning and Intermodal Development, One National Life Drive, Montpelier, VT 05633.

We, the members of the legislative body of PLYMOUTH

in WINDSOR

County

on an oath state that the mileage of highways, according to Vermont Statutes Annotated, Title 19, Section 305, added 1985, is as follows:

Town Highways	Previous Mileage	Added Mileage	Subtracted Mileage	Total	Scenic Highways
Class 1	0.000	1			0.000
Class 2	3.720	1		2	0.000
Class 3	36.8637.13	0.263		37.123	0.000 37. /
State Highway	14.488		1	1	0.000
Total	55.338				0.000
* Class 1 Lane	0.000		1		0.000
* Class 4	26.13		0.8600	25.27	7 25.90
* Legal Trail	1.16		I		

* Mileage for Class 1 Lane, Class 4, Legal Trail, and Unidentified Corridor classifications are NOT included in total.

PART II - INFORMATION AND DESCRIPTION OF CHANGES SHOWN ABOVE. Adjustine of the

- 1. NEW HIGHWAYS: Please attach Selectmen's "Certificate of Completion and Opening". 5. Mon / hon 4/11/2012
- 2. DISCONTINUED: Please attach SIGNED copy of proceedings (minutes of meeting).

 See attached minutes and explaination/addendum
- 3. RECLASSIFIED/REMEASURED: Please attach SIGNED copy of proceedings (minutes of meeting).

 See a Hached mnotes and attached addendon.
- 4. SCENIC HIGHWAYS: Please attach a copy of order designating/discontinuing Scenic Highways.

IF THERE ARE NO CHANGES IN MILEAGES	Check box and sign below. []
PART III - SIGNATURES - PLEASE SIGN Selectmen/ Aldermen/ Trustees Signatures:	All Marie Transport
T/C/V Clerk Signature: Barbara L.	Raktoy Date Filed: 3/13/12
Please sign ORIGINAL and return it for Transportation APPRO	
APPROVED:	DATE: 6/25/2017

Received

MAR 14 2012

Policy, Planning & Intermodal Development Division

Vermont Statutes Annotated

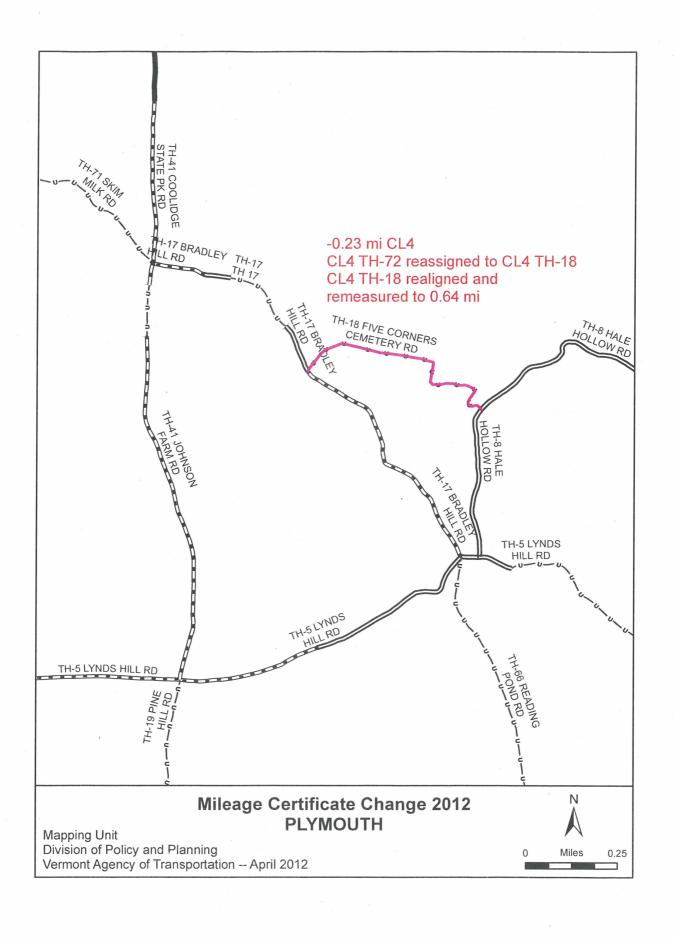
19 V.S.A. § 305. Measurement and inspection

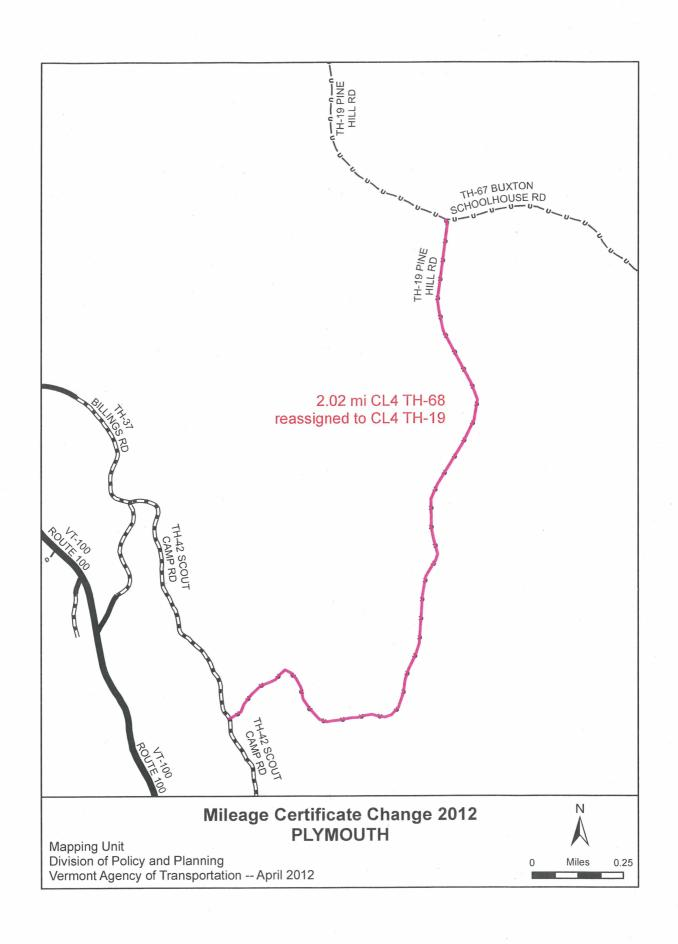
§ 305. Measurement and inspection

- (a) After reasonable notice to the selectboard, a representative of the agency may measure and inspect the class 1, 2, and 3 town highways in each town to verify the accuracy of the records on file with the agency. Upon request, the selectboard or their designee shall be permitted to accompany the representative of the agency during the measurement and inspection. The agency shall notify the town when any highway, or portion of a highway, does not meet the standards for its assigned class. If the town fails, within one year, to restore the highway or portion of the highway to the accepted standard, or to reclassify, or to discontinue, or develop an acceptable schedule for restoring to the accepted standards, the agency for purposes of apportionment under section 306 of this title shall deduct the affected mileage from that assigned to the town for the particular class of the road in question.
- (b) Annually, on or before February 10, the selectboard shall file with the town clerk a sworn statement of the description and measurements of all class 1, 2, 3, and 4 town highways and trails then in existence, including any special designation such as a throughway or scenic highway. When class 1, 2, 3, or 4 town highways, trails, or unidentified corridors are accepted, discontinued, or reclassified, a copy of the proceedings shall be filed in the town clerk's office and a copy shall be forwarded to the agency.
- (c) All class 1, 2, 3, and 4 town highways and trails shall appear on the town highway maps by July 1, 2015.
- (d) At least 45 days prior to first including a town highway or trail that is not clearly observable by physical evidence of its use as a highway or trail and that is legally established prior to February 10, 2006 in the sworn statement required under subsection (b) of this section, the legislative body of the municipality shall provide written notice and an opportunity to be heard at a duly warned meeting of the legislative body to persons owning lands through which a highway or trail passes or abuts.
- (e) The agency shall not accept any change in mileage until the records required to be filed in the town clerk's office by this section are received by the agency. A request by a municipality to the agency for a change in mileage shall include a description of the affected highway or trail, a copy of any surveys of the affected highway or trail, minutes of meetings at which the legislative body took action with respect to the changes, and a current town highway map with the requested deletions and additions sketched on it. A survey shall not be required for class 4 town highways that are legally established prior to February 10, 2006. All records filed with the agency are subject to verification in accordance with subsection (a) of this section.
- (f) The selectboard of any town who are aggrieved by a finding of the agency concerning the measurement, description or classification of a town highway may appeal to the transportation board by filing a notice of appeal with the executive secretary of the transportation board.
- (g) The agency shall provide each town with a map of all of the highways in that town together with the mileage of each class 1, 2, 3, and 4 highway, as well as each trail, and such other information as the agency deems appropriate.

Excerpt of 19 V.S.A. § 305 - Measurement and inspection from Vermont Statutes Online located at – http://www.leg.state.vt.us/statutes/fullsection.cfm?Title=19&Chapter=003&Section=00305

12/20/2010





From:

rtonks@aol.com

Sent:

Tuesday, October 16, 2012 2:18 PM

To:

Moulton, Sara

Cc:

ralph@michael-engineering.com

Subject:

2012 Plymouth map

Sara

As previously mentioned, there are several road naming errors and short sections with errors which were not understood by Vtrans with our Feb COM. I was hoping to get together with you and possibly our road foreman to explain these errors so we can get them corrected in 2013. What would be the best way for this to happen? My thoughts are that you might need to see the actual road and then would understand why we are requesting changes. Could you come to Plymouth?

Thank you for your help.

Russ Tonkin Plymouth Selectman

From:

rtonks@aol.com

Sent:

Thursday, April 05, 2012 3:56 PM

To:

Moulton, Sara

Subject:

Re: Plymouth cert of mileage

Sara

Thank you for your response. I will mark on my calander to email you after 1 July to set up a work session for help with resolving further issues with the map. In the mean time we will work on deficiencies.

Russ Tonkin

Plymouth

----Original Message----

From: Moulton, Sara <Sara.Moulton@state.vt.us>

To: 'rtonks@aol.com' <rtonks@aol.com>

Cc: Croft, Johnathan < Johnathan. Croft@state.vt.us>

Sent: Thu, Apr 5, 2012 11:03 am Subject: RE: Plymouth cert of mileage

I am in the process of closing the Mileage Certificate process for 2012, and won't be able to come down for a visit before completing the process for this year. I could come down later in the year for a follow up visit to see if I can help you prepare for next year's Mileage Certificate.

We could schedule for sometime after July 1st if you still have questions at that time. In the meantime, I will process the changes as summarized in my letter.

Sara Moulton, GISP Mapping & GIS Specialist, Mapping Unit Division of Policy and Planning Vermont Agency of Transportation (VTrans)

Tel: 802-828-2109

From: rtonks@aol.com [mailto:rtonks@aol.com]

Sent: Monday, April 02, 2012 4:25 PM

To: Moulton, Sara

Subject: Plymouth cert of mileage

Sara

Thank you for your recent letter. There obviously are a number of issues which need to be clarified which would be difficult in letters. Is it possible for you to visit Plymouth some afternoon?We could meet with the road forman and explain the issues and then make a list of what exactly needs to be done??

Thanks

Russ Tonkin Selectman Plymouth

From:

Croft, Johnathan

Sent:

Monday, March 26, 2012 9:33 AM

To:

'ajschulz@optonline.net'

Subject:

Plymouth 2011 Mileage Certificate & LT-2 documentation

Good morning Mr. Schulz,

Please find attached the 2011 Mileage Certificate from Plymouth and documentation from the 2009 Mileage Certificate submittal pertinent to LT-2.

Please feel free to contact me with any questions or comments regarding the Mileage Certificate or mapping in general.

Johnathan Croft VTrans Mapping Unit

(802) 828-2600



State of Vermont

Agency of Transportation

Division of Policy, Planning and Intermodal Development - Mapping Unit

Telephone: 802-828-2109 1 National Life Drive Montpelier, VT 05633-5001 Fax: 802-828-2334 http://www.aot.state.vt.us

Email: sara.moulton@state.vt.us

March 22, 2012

Chair, Selectboard Plymouth, c/o Town Clerk 68 Town Office Rd Plymouth, VT 05056

Dear Town Clerk and Selectboard Chair:

The Vermont Agency of Transportation Mapping Unit has received and reviewed Plymouth's 2012 Certificate of Highway Mileage. Among the changes requested are numerous town highway numbering changes. It is the policy of the VTrans Mapping Unit to not renumber town highways unless the renumbering has been reviewed and approved by the Selectboard. There are many legal documents that use the highway numbers (deeds, classification changes, etc.). Although not required by statute, we recommend that if the Selectboard is intent on renumbering town highways, it should follow the reclassification process outlined in statute and submit documentation indicating that the Selectboard has discussed and approved the renumbering being requested.

We will also request documentation that confirms that the Selectboard coordinated the renumbering with the E911 Board to make sure that the renumbering is based on the most current and official road names.

The following documentation is what we typically request as part of the V.S.A. Title 19, § 709. Notice and hearing process.

- -- copies of the Selectboard's minutes of the meetings at which the Selectboard took action on these reclassifications.
- -- a copy of the notice that was sent to the abutting landowners via certified mail,
- -- a copy of the notice that was sent to the local newspaper including the name of the newspaper, and
- -- a copy of the minutes of the site visit.

The Vermont Statutes Annotated can be referred to online at this address: http://www.leg.state.vt.us/statutes/sections.cfm?Title=19&Chapter=007

Another resource that might be helpful is "The 'Orange Book' a Handbook for Local Officials" available online at http://www.aot.state.vt.us/ops/documents/AOT-OPS OrangeBook.pdf.

I have reviewed the changes submitted with Plymouth's 2012 Mileage Certificate. The details are itemized below.

TOWN HIGHWAY	REMARKS
TH-5	Plymouth TH 5 does not continue past TH 8. This is a new road and has been numbered TH 51.
	VTrans Response The 1.10-mile section of TH-5 that continues past TH-8 has been on the map since 1974 when the current classification scheme was implemented.
	A 0.31-mile section was added in 2011.
	TH-51 is a previously used number referring to a road between Amherst Lake and Echo Lake that was Discontinued in 2009.
	We will not renumber TH-5 east of TH-8.
TH-14	Plymouth TH 14 (0.193 cl3) should be added which comes off Rt 100A (existed on previous map)
	VTrans Response TH-14 was discontinued in 1987 It comes off TH-5 about 0.53 miles south of the intersection of TH-5 with VT-100A
	We will not re-add this without documentation demonstrating that there has been legal establishment of a new highway on this alignment.
TH-15	Plymouth TH 15 continues to the intersection of TH 21, TH 43 and TH 23. It does not continue along "Patch Brook"
	VTrans Response This is a renumbering situation, the alignment of TH-15 has been in place since 1974. We will not implement this renumbering.
TH-17	Plymouth TH 17 continues through the Coolidge State Forest (not TH 41)
	VTrans Response This is a renumbering situation, this section of town highway has been numbered TH-14 since 1974. We will not implement this renumbering.
TH 18	Plymouth TH 18 should be shown as drawn in green. The short section, 0.23m, that continues into the state forest was a logging skid and should be deleted.
TH-18 CL4 = 0.64 mi / TH- 72 CL4 = 0.00 mi	VTrans Response The alignment for TH-18/TH-72 has been corrected. It results in the elimination of TH-72 and a total mileage of 0.64 for TH-18.
TH-19	Plymouth TH 19 extends from TH 5 to TH 42
TH-19 CL4 = 3.02 mi / TH- 68 CL4 = 0.00	VTrans Response This includes TH-68 that was added in 2011. The documentation submitted by the town in 2009- 2011 ties TH-68 with the existing TH-19. Since this is a newly assigned town highway number, we will consider this change to be an error correction and assign this portion of town highway to TH- 19.
TH-23	Plymouth The class 3 mileage listed on the current map is incorrect and should have been 1.07
	VTrans Response I'm not sure where you are referring to. More documentation and detail is needed regarding this issue.
TH-25	Plymouth The road along Patch Brook should be TH 25. The 1 mi section after TH 25 turns left should be new number TH 53

TOWN HIGHWAY	REMARKS
	VTrans Response This is a renumbering situation, the alignment of TH-25 has been in place since 1974. TH-53 is a previously used number referring to a road of TH-8 between TH-39 and the Bridgewater town line that was Discontinued in 1990.
	We will not implement this renumbering.
TH-27	Plymouth TH 65 is an extension of TH 27.
	VTrans Response Based on the documentation supplied by the town 2009-2011, it might be possible to consider TH-66 (rather than 65) as an extension of TH-27 although it isn't as strongly supported as the merging of TH-68 into TH-19 noted above.
	Since this is a newly assigned town highway number, we can consider making this change upon further communication with the town.
TH-39	Plymouth TH 70 is an extension of TH 39 and the 0.15 spur is a drive not a town road.
	VTrans Response In November 2010 I wrote to the town asking for clarification on the alignment of TH-39 and TH-70 (copy enclosed). I did not receive a response from the town at the time.
	I am still unsure of the alignment (see enclosed map titled "TH-39 / TH-39 Extension"). Does the eastern portion of the road generally follow the parcel boundary (Alignment A) or does it follow the LT7 Survey (Alignment B).
	Please review the enclosed map of the alignments and provide clarification.
TH-41	Plymouth The short section of TH41, 0.14m (class 4) had been upgraded to class 3 (previously submitted) VTrans Response
	In reviewing the Mileage Certificates for the past five years, it looks like Plymouth submitted a request to reclassify the 0.14 Class 4 portion of TH-41 to Class 3. In a letter dated February 2, 2009, my supervisor, Johnathan Croft, responded, "Before I can continue processing the Mileage Certificate, I need the proper documentation for the reclassification of TH-41" In reviewing our files, I am unable to find that the documentation was submitted.
	In a letter written by Jim Allen, Plymouth Selectboard Chair, dated March 11, 2009, he states "I believe Peter [Fellows] has already submitted documentation for the discontinuance of TH-51 (Amherst Rd) and is working on TH-41 (Johnson's Farm Rd)."
	We have not received the documentation. If a copy of the appropriate reclassification documentation is supplied, we can process this reclassification.
TH-41	Plymouth The 0.07m spur in Coolidge State Park should be eliminated. VTrans Response
	The 0.07-mile spur has been eliminated. There is no change in mileage. Mileage on the adjacent section of town highway is distributed more correctly.
TH-51	Plymouth TH 51 should be added at the end of TH 5 (exists on map as TH 5)
	VTrans Response See TH-5 above, TH-51 has been discontinued and this number will not be reused.
TH-53	Plymouth TH 53 should be added at the end of TH 25 (was TH 15)
	VTrans Response See TH-25 above
TH-65	Plymouth TH 65 is an extension of TH 27
	VTrans Response See TH-27 above

TOWN HIGHWAY	REMARKS
TH-68	Plymouth TH 19 extends from TH 5 to TH 42 [covers TH-68]
	VTrans Response change processed - see TH-19 above
TH-70	See TH-39 above
TH-73	Plymouth TH 73 ends at a property line 1.00 mi from Rt 100. It does not continue to TH 5 (this was submitted with GPS data previously)
	VTrans Response Two of the maps (on a USGS base, copies enclosed) submitted with the original 2009 request show this road extending from VT-100 to TH-5. The distance calculated at 1.34 miles. It was this mileage that the Selectboard approved as part of the 2011 Certificate process. In order to implement this change, I will need to have a copy of the minutes in which the Selectboard reviewed and approved the reduction in mileage from 1.34 to 1.00.

The following table summarizes the mileage changes prompted by the review of the 2012 Certificate of Highway Mileage.

TOWN HIGHWAY	2011 Mileage	New Mileage based on above changes	Difference	Difference Subtotal
TH-18	0.34	0.64	+0.30	
TH-72	0.53	0.00	-0.53	-0.23
	- 1			
TH-19	1.00	3.02	+2.02	
TH-68	2.02	0.00	-2.02	0.00 (no mileage change)
TH-39/TH-70	changes p	ending clarification	of alignment	
TH-39	0.47	0.47	0.00	
TH-70	0.40	0.21	-0.19	-0.19
			TOTAL	-0.42 miles Class 4

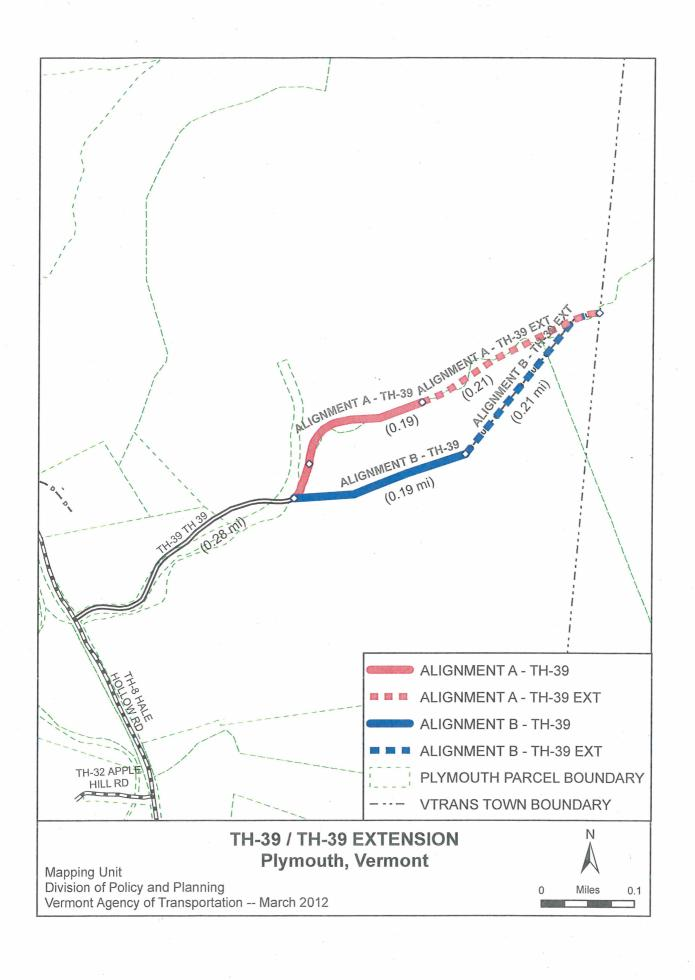
I am starting to close the 2012 Certificate review process, but can continue to work with the town during the remainder of the year on any of the issues that are not resolved by the time the process is closed for 2012.

Please let me know if you have any questions.

Thank you.

Sincerely,

Sara Moulton Mapping & GIS Specialist





State of Vermont

Agency of Transportation

Division of Policy, Planning and Intermodal Development - Mapping Unit

1 National Life Drive Montpelier, VT 05633-5001

http://www.aot.state.vt.us

Telephone: 802-828-2109 Fax: 802-828-2334

Email: sara.moulton@state.vt.us

March 22, 2012

Chair, Selectboard Plymouth, c/o Town Clerk 68 Town Office Rd Plymouth, VT 05056

Dear Town Clerk and Selectboard Chair:

The Vermont Agency of Transportation Mapping Unit has received and reviewed Plymouth's 2012 Certificate of Highway Mileage. Among the changes requested are numerous town highway numbering changes. It is the policy of the VTrans Mapping Unit to not renumber town highways unless the renumbering has been reviewed and approved by the Selectboard. There are many legal documents that use the highway numbers (deeds, classification changes, etc.). Although not required by statute, we recommend that if the Selectboard is intent on renumbering town highways, it should follow the reclassification process outlined in statute and submit documentation indicating that the Selectboard has discussed and approved the renumbering being requested.

We will also request documentation that confirms that the Selectboard coordinated the renumbering with the E911 Board to make sure that the renumbering is based on the most current and official road names.

The following documentation is what we typically request as part of the V.S.A. Title 19, § 709. Notice and hearing process.

- -- copies of the Selectboard's minutes of the meetings at which the Selectboard took action on these reclassifications,
- -- a copy of the notice that was sent to the abutting landowners via certified mail,
- -- a copy of the notice that was sent to the local newspaper including the name of the newspaper, and
- -- a copy of the minutes of the site visit.

The Vermont Statutes Annotated can be referred to online at this address: http://www.leg.state.vt.us/statutes/sections.cfm?Title=19&Chapter=007

Another resource that might be helpful is "The 'Orange Book' a Handbook for Local Officials" available online at http://www.aot.state.vt.us/ops/documents/AOT-OPS OrangeBook.pdf.

I have reviewed the changes submitted with Plymouth's 2012 Mileage Certificate. The details are itemized below.

TOWN HIGHWAY	REMARKS
TH-5	Plymouth TH 5 does not continue past TH 8. This is a new road and has been numbered TH 51.
	VTrans Response The 1.10-mile section of TH-5 that continues past TH-8 has been on the map since 1974 when the current classification scheme was implemented.
¥ ¥	A 0.31-mile section was added in 2011.
	TH-51 is a previously used number referring to a road between Amherst Lake and Echo Lake that was Discontinued in 2009.
	We will not renumber TH-5 east of TH-8.
TH-14	Plymouth TH 14 (0.193 cl3) should be added which comes off Rt 100A (existed on previous map)
	VTrans Response TH-14 was discontinued in 1987 It comes off TH-5 about 0.53 miles south of the intersection of TH-5 with VT-100A
	We will not re-add this without documentation demonstrating that there has been legal establishment of a new highway on this alignment.
TH-15	Plymouth TH 15 continues to the intersection of TH 21, TH 43 and TH 23. It does not continue along "Patch Brook"
	VTrans Response This is a renumbering situation, the alignment of TH-15 has been in place since 1974. We will not implement this renumbering.
TH-17	Plymouth TH 17 continues through the Coolidge State Forest (not TH 41)
	VTrans Response This is a renumbering situation, this section of town highway has been numbered TH-14 since 1974. We will not implement this renumbering.
TH 18	Plymouth TH 18 should be shown as drawn in green. The short section, 0.23m, that continues into the state forest was a logging skid and should be deleted.
TH-18 CL4 = 0.64 mi / TH- 72 CL4 = 0.00 mi	VTrans Response The alignment for TH-18/TH-72 has been corrected. It results in the elimination of TH-72 and a total mileage of 0.64 for TH-18.
TH-19	Plymouth TH 19 extends from TH 5 to TH 42
TH-19 CL4 = 3.02 mi / TH- 68 CL4 = 0.00	VTrans Response This includes TH-68 that was added in 2011. The documentation submitted by the town in 2009- 2011 ties TH-68 with the existing TH-19. Since this is a newly assigned town highway number, we will consider this change to be an error correction and assign this portion of town highway to TH- 19.
TH-23	Plymouth The class 3 mileage listed on the current map is incorrect and should have been 1.07
·	VTrans Response I'm not sure where you are referring to. More documentation and detail is needed regarding this issue.
TH-25	Plymouth The road along Patch Brook should be TH 25. The 1 mi section after TH 25 turns left should be new number TH 53

TOWN HIGHWAY	REMARKS
	VTrans Response
	This is a renumbering situation, the alignment of TH-25 has been in place since 1974. TH-53 is a previously used number referring to a road of TH-8 between TH-39 and the Bridgewate town line that was Discontinued in 1990.
	We will not implement this renumbering.
TH-27	Plymouth TH 65 is an extension of TH 27.
	VTrans Response Based on the documentation supplied by the town 2009-2011, it might be possible to consider TH-66 (rather than 65) as an extension of TH-27 although it isn't as strongly supported as the merging of TH-68 into TH-19 noted above.
	Since this is a newly assigned town highway number, we can consider making this change upon further communication with the town.
TH-39	Plymouth TH 70 is an extension of TH 39 and the 0.15 spur is a drive not a town road.
	VTrans Response In November 2010 I wrote to the town asking for clarification on the alignment of TH-39 and TH-70 (copy enclosed). I did not receive a response from the town at the time.
	I am still unsure of the alignment (see enclosed map titled "TH-39 / TH-39 Extension"). Does the eastern portion of the road generally follow the parcel boundary (Alignment A) or does it follow the LT7 Survey (Alignment B).
	Please review the enclosed map of the alignments and provide clarification.
TH-41	Plymouth The short section of TH41, 0.14m (class 4) had been upgraded to class 3 (previously submitted) VTrans Response
	In reviewing the Mileage Certificates for the past five years, it looks like Plymouth submitted a request to reclassify the 0.14 Class 4 portion of TH-41 to Class 3. In a letter dated February 2, 2009, my supervisor, Johnathan Croft, responded, "Before I can continue processing the Mileage Certificate, I need the proper documentation for the reclassification of TH-41" In reviewing our files, I am unable to find that the documentation was submitted.
	In a letter written by Jim Allen, Plymouth Selectboard Chair, dated March 11, 2009, he states "I believe Peter [Fellows] has already submitted documentation for the discontinuance of TH-51 (Amherst Rd) and is working on TH-41 (Johnson's Farm Rd)."
•	We have not received the documentation. If a copy of the appropriate reclassification documentation is supplied, we can process this reclassification.
TH-41	Plymouth The 0.07m spur in Coolidge State Park should be eliminated.
	VTrans Response The 0.07-mile spur has been eliminated. There is no change in mileage. Mileage on the adjacent section of town highway is distributed more correctly.
TH-51	Plymouth TH 51 should be added at the end of TH 5 (exists on map as TH 5)
	VTrans Response See TH-5 above, TH-51 has been discontinued and this number will not be reused.
TH-53	Plymouth TH 53 should be added at the end of TH 25 (was TH 15)
	VTrans Response See TH-25 above
TH-65	Plymouth TH 65 is an extension of TH 27
	VTrans Response See TH-27 above

TOWN HIGHWAY	REMARKS
TH-68	Plymouth TH 19 extends from TH 5 to TH 42 [covers TH-68]
	VTrans Response change processed - see TH-19 above
TH-70	See TH-39 above
TH-73	Plymouth TH 73 ends at a property line 1.00 mi from Rt 100. It does not continue to TH 5 (this was submitted with GPS data previously)
	VTrans Response Two of the maps (on a USGS base, copies enclosed) submitted with the original 2009 request show this road extending from VT-100 to TH-5. The distance calculated at 1.34 miles. It was this mileage that the Selectboard approved as part of the 2011 Certificate process. In order to implement this change, I will need to have a copy of the minutes in which the Selectboard reviewed and approved the reduction in mileage from 1.34 to 1.00.

The following table summarizes the mileage changes prompted by the review of the 2012 Certificate of Highway Mileage.

TOWN HIGHWAY	2011 Mileage	New Mileage based on above changes	Difference	Difference Subtotal
TH-18	0.34	0.64	+0.30	
TH-72	0.53	0.00	-0.53	-0.23
) A		
TH-19	1.00	3.02	+2.02	
TH-68	2.02	0.00	-2.02	0.00 (no mileage change)
,				
TH-39/TH-70	ochanges p	ending clarification	of alignment	
TH-39	0.47	0.47	0.00	
TH-70	0.40	0.21	-0.19	-0.19
	*		TOTAL	-0.42 miles Class 4

I am starting to close the 2012 Certificate review process, but can continue to work with the town during the remainder of the year on any of the issues that are not resolved by the time the process is closed for 2012.

Please let me know if you have any questions.

Thank you.

Sincerely,

Sara Moulton

Mapping & GIS Specialist

Sara Moulton

PLYMOUTH 2012 MILEAGE CERTIFICATE REVIEW NOTES Sara Moulton, Mapping and GIS Specialist 21-22 March 2012

It is the policy of the VTrans Mapping Unit to not renumber town highways unless the renumbering has been reviewed and approved by the Selectboard. There are many legal documents that use the highway numbers (deeds, classification changes, etc.). Although not required by statute, we recommend that if the Selectboard is intent on renumbering town highways, it should follow the reclassification process outlined in statute and submit documentation indicating that the Selectboard has discussed and approved the renumbering being requested.

We will also request documentation that confirms that the Selectboard coordinated the renumbering with the E911 Board to make sure that the renumbering is based on the most current and official road names.

The following documentation is what we typically request as part of the V.S.A. Title 19, § 709. Notice and hearing process.

- -- copies of the Selectboard's minutes of the meetings at which the Selectboard took action on these reclassifications,
- -- a copy of the notice that was sent to the abutting landowners via certified mail,
- -- a copy of the notice that was sent to the local newspaper including the name of the newspaper, and
- -- a copy of the minutes of the site visit.

The Vermont Statutes Annotated can be referred to online at this address: http://www.leg.state.vt.us/statutes/sections.cfm?Title=19&Chapter=007

Another resource that might be helpful is "The 'Orange Book' a Handbook for Local Officials" available online at http://www.aot.state.vt.us/ops/documents/AOT-OPS OrangeBook.pdf.

I have reviewed the changes submitted with Plymouth's 2012 Mileage Certificate. The details are itemized below.

TOWN HIGHWAY	REMARKS
TH-5	Plymouth TH 5 does not continue past TH 8. This is a new road and has been numbered TH 51.
	VTrans Response The 1.10-mile section of TH-5 that continues past TH-8 has been on the map since 1974 when the current classification scheme was implemented.
	A 0.31-mile section was added in 2011.
	TH-51 is a previously used number referring to a road between Amherst Lake and Echo Lake that was Discontinued in 2009.
	We will not renumber TH-5 east of TH-8.
TH-14	Plymouth TH 14 (0.193 cl3) should be added which comes off Rt 100A (existed on previous map)

TOWN HIGHWAY	REMARKS
	VTrans Response TH-14 was discontinued in 1987 It comes off TH-5 about 0.53 miles south of the intersection of TH-5 with VT-100A
	We will not re-add this without documentation demonstrating that there has been legal establishment of a new highway on this alignment.
TH-15	Plymouth TH 15 continues to the intersection of TH 21, TH 43 and TH 23. It does not continue along "Patch Brook"
	VTrans Response This is a renumbering situation, the alignment of TH-15 has been in place since 1974. We will not implement this renumbering.
TH-17	Plymouth TH 17 continues through the Coolidge State Forest (not TH 41)
	VTrans Response This is a renumbering situation, this section of town highway has been numbered TH-14 since 1974. We will not implement this renumbering.
TH 18	Plymouth TH 18 should be shown as drawn in green. The short section, 0.23m, that continues into the state forest was a logging skid and should be deleted.
TH-18 CL4 = 0.64 mi / TH- 72 CL4 = 0.00 mi	VTrans Response The alignment for TH-18/TH-72 has been corrected. It results in the elimination of TH-72 and a total mileage of 0.64 for TH-18.
TH-19	Plymouth TH 19 extends from TH 5 to TH 42
TH-19 CL4 = 3.02 mi / TH- 68 CL4 = 0.00	VTrans Response This includes TH-68 that was added in 2011. The documentation submitted by the town in 2009- 2011 ties TH-68 with the existing TH-19. Since this is a newly assigned town highway number, we will consider this change to be an error correction and assign this portion of town highway to TH- 19.
TH-23	Plymouth The class 3 mileage listed on the current map is incorrect and should have been 1.07
	VTrans Response I'm not sure where you are referring to. More documentation and detail is needed regarding this issue.
TH-25	Plymouth The road along Patch Brook should be TH 25. The 1 mi section after TH 25 turns left should be new number TH 53
	VTrans Response This is a renumbering situation, the alignment of TH-25 has been in place since 1974. TH-53 is a previously used number referring to a road of TH-8 between TH-39 and the Bridgewater town line that was Discontinued in 1990.
	We will not implement this renumbering.
TH-27	Plymouth TH 65 is an extension of TH 27.

TOWN HIGHWAY	REMARKS
iioiiwa1	VTrans Response Based on the documentation supplied by the town 2009-2011, it might be possible to consider TH 66 (rather than 65) as an extension of TH-27 although it isn't as strongly supported as the merging of TH-68 into TH-19 noted above.
	Since this is a newly assigned town highway number, we can consider making this change upon further communication with the town.
TH-39	Plymouth TH 70 is an extension of TH 39 and the 0.15 spur is a drive not a town road.
	VTrans Response In November 2010 I wrote to the town asking for clarification on the alignment of TH-39 and TH-70 (copy enclosed). I did not receive a response from the town at the time.
	I am still unsure of the alignment (see enclosed map titled "TH-39 / TH-39 Extension"). Does the eastern portion of the road generally follow the parcel boundary (Alignment A) or does it follow the LT7 Survey (Alignment B).
	Please review the enclosed map of the alignments and provide clarification.
TH-41	Plymouth The short section of TH41, 0.14m (class 4) had been upgraded to class 3 (previously submitted)
	VTrans Response In reviewing the Mileage Certificates for the past five years, it looks like Plymouth submitted a request to reclassify the 0.14 Class 4 portion of TH-41 to Class 3. In a letter dated February 2, 2009, my supervisor, Johnathan Croft, responded, "Before I can continue processing the Mileage Certificate, I need the proper documentation for the reclassification of TH-41" In reviewing our files, I am unable to find that the documentation was submitted.
	In a letter written by Jim Allen, Plymouth Selectboard Chair, dated March 11, 2009, he states "I believe Peter [Fellows] has already submitted documentation for the discontinuance of TH-51 (Amherst Rd) and is working on TH-41 (Johnson's Farm Rd)."
	We have not received the documentation. If a copy of the appropriate reclassification documentation is supplied, we can process this reclassification.
TH-41	Plymouth The 0.07m spur in Coolidge State Park should be eliminated.
	VTrans Response The 0.07-mile spur has been eliminated. There is no change in mileage. Mileage on the adjacen section of town highway is distributed more correctly.
TH-51	Plymouth TH 51 should be added at the end of TH 5 (exists on map as TH 5) VTrans Response See TH-5 above, TH-51 has been discontinued and this number will not be reused.
TH-53	Plymouth TH 53 should be added at the end of TH 25 (was TH 15)
	VTrans Response See TH-25 above
TH-65	Plymouth TH 65 is an extension of TH 27
	VTrans Response See TH-27 above
TH-68	Plymouth TH 19 extends from TH 5 to TH 42 [covers TH-68]

TOWN HIGHWAY	REMARKS
	VTrans Response change processed - see TH-19 above
TH-70	See TH-39 above
TH-73	Plymouth TH 73 ends at a property line 1.00 mi from Rt 100. It does not continue to TH 5 (this was submitted with GPS data previously)
	VTrans Response Two of the maps (on a USGS base, copies enclosed) submitted with the original 2009 request show this road extending from VT-100 to TH-5. The distance calculated at 1.34 miles. It was this mileage that the Selectboard approved as part of the 2011 Certificate process. In order to implement this change, I will need to have a copy of the minutes in which the Selectboard reviewed and approved the reduction in mileage from 1.34 to 1.00.

The following table summarizes the mileage changes prompted by the review of the 2012 Certificate of Highway Mileage.

TOWN HIGHWAY	2011 Mileage	New Mileage based on above changes	Difference	Difference Subtotal
TH-18	0.34	0.64	+0.30	
TH-72	0.53	0.00	-0.53	-0.23
		, Y		
TH-19	1.00	3.02	+2.02	
TH-68	2.02	0.00	-2.02	0.00 (no mileage change)
TH-39/TH-70	0 changes p	ending clarification	of alignment	
TH-39	0.47	0.47	0.00	
TH-70	0.40	0.21	-0.19	-0.19
*			TOTAL	-0.42 miles Class 4

I am starting to close the 2012 Certificate review process, but can continue to work with the town during the remainder of the year on any of the issues that are not resolved by the time the process is closed for 2012.

PLYMOUTH 2012 MILEAGE CERTIFICATE REVIEW NOTES Sara Moulton, Mapping and GIS Specialist 21-22 March 2012

It is the policy of the VTrans Mapping Unit to not renumber town highways unless the renumbering has been reviewed and approved by the Selectboard. There are many legal documents that use the highway numbers (deeds, classification changes, etc.). Although not required by statute, we recommend that if the Selectboard is intent on renumbering town highways, it should follow the reclassification process outlined in statute and submit documentation indicating that the Selectboard has discussed and approved the renumbering being requested.

We will also request documentation that confirms that the Selectboard coordinated the renumbering with the E911 Board to make sure that the renumbering is based on the most current and official road names.

The following documentation is what we typically request as part of the V.S.A. Title 19, § 709. Notice and hearing process.

- -- copies of the Selectboard's minutes of the meetings at which the Selectboard took action on these reclassifications,
- -- a copy of the notice that was sent to the abutting landowners via certified mail,
- -- a copy of the notice that was sent to the local newspaper including the name of the newspaper, and
- -- a copy of the minutes of the site visit.

The Vermont Statutes Annotated can be referred to online at this address: http://www.leg.state.vt.us/statutes/sections.cfm?Title=19&Chapter=007

Another resource that might be helpful is "The 'Orange Book' a Handbook for Local Officials" available online at http://www.aot.state.vt.us/ops/documents/AOT-OPS OrangeBook.pdf.

I have reviewed the changes submitted with Plymouth's 2012 Mileage Certificate. The details are itemized below.

TOWN HIGHWAY	REMARKS
TH-5	Plymouth TH 5 does not continue past TH 8. This is a new road and has been numbered TH 51.
	VTrans Response The 1.10-mile section of TH-5 that continues past TH-8 has been on the map since 1974 when the current classification scheme was implemented. A 0.31-mile section was added in 2011. TH-51 is a previously used number referring to a road between Amherst Lake and Echo Lake that was Discontinued in 2009. We will not renumber TH-5 east of TH-8.
TH-14	Plymouth TH 14 (0.193 cl3) should be added which comes off Rt 100A (existed on previous map)

TOWN HIGHWAY	REMARKS				
	VTrans Response				
	TH-14 was discontinued in 1987				
	It comes off TH-5 about 0.53 miles south of the intersection of TH-5 with VT-100A				
	We will not re-add this without documentation demonstrating that there has been legal of the house has been legal. Plymouth				
TH-15	Brook"				
	VTrans Response This is a renumbering situation, the alignment of TH-15 has been in place since 1974. We will not implement this renumbering.				
TH-17	Plymouth TH 17 continues through the Coolidge State Forest (not TH 41)				
	VTrans Response This is a renumbering situation, this section of town highway has been numbered TH-14 since 1974. We will not implement this renumbering.				
TḤ 18	Plymouth TH 18 should be shown as drawn in green. The short section, 0.23m, that continues into the state forest was a logging skid and should be deleted.				
TH-18 CL4 = 0.64 mi / TH-72 CL4 =	VTrans Response The alignment for TH-18/TH-72 has been corrected. It results in the elimination of TH-72 and a total mileage of 0.64 for TH-18.				
0.00 mi	Plymouth				
TH-19	TH 19 extends from TH 5 to TH 42				
TH-19 CL4 = 3.02 mi / TH-68 CL4 = 0.00	VTrans Response This includes TH-68 that was added in 2011. The documentation submitted by the town in 2009-2011 ties TH-68 with the existing TH-19. Since this is a newly assigned town highway number, we will consider this change to be an error correction and assign this portion of town highway to TH-19.				
TH-23	Plymouth The class 3 mileage listed on the current map is incorrect and should have been 1.07				
	VTrans Response I'm not sure where you are referring to. Records these issue.				
TH-25	Plymouth The road along Patch Brook should be TH 25. The 1 mi section after TH 25 turns left should be new number TH 53				
	VTrans Response This is a renumbering situation, the alignment of TH-25 has been in place since 1974. TH-53 is a previously used number referring to a road of TH-8 between TH-39 and the Bridgewater town line that was Discontinued in 1990.				
	We will not implement this renumbering.				
TH-27	Plymouth TH 65 is an extension of TH 27.				

TOWN HIGHWAY	REMARKS	
IOIIWAT	VTrans Response Based on the documentation supplied by the town 2009-2011, it might be possible to consider TH-66 (rather than 65) as an extension of TH-27 although it isn't as strongly supported as the merging of TH-68 into TH-19 noted above.	
	Since this is a newly assigned town highway number, we can consider making this change upon further communication with the town.	
TH-39	Plymouth TH 70 is an extension of TH 39 and the 0.15 spur is a drive not a town road.	
	VTrans Response In November 2010 I wrote to the town asking for clarification on the alignment of TH-39 and TH-70 (copy enclosed). I did not receive a response from the town at the time.	
	I am still unsure of the alignment (see enclosed map titled "TH-39 / TH-39 Extension"). Does the eastern portion of the road generally follow the parcel boundary (Alignment A) or does it follow the LT7 Survey (Alignment B).	ws a
TH-41	Plymouth The short section of TH41, 0.14m (class 4) had been upgraded to class 3 (previously submitted)	
	VTrans Response In reviewing the Mileage Certificates for the past five years, it looks like Plymouth submitted a request to reclassify the 0.14 Class 4 portion of TH-41 to Class 3. In a letter dated February 2, 2009, my supervisor, Johnathan Croft, responded, "Before I can continue processing the Mileage Certificate, I need the proper documentation for the reclassification of TH-41" In reviewing our files, I am unable to find that the documentation was submitted.	
	In a letter written by Jim Allen, Plymouth Selectboard Chair, dated March 11, 2009, he states "I believe Peter [Fellows] has already submitted documentation for the discontinuance of TH-51 (Amherst Rd) and is working on TH-41 (Johnson's Farm Rd)."	
	We have not received the documentation. If a copy of the appropriate reclassification documentation is supplied, we can process this reclassification.	
TH-41	The 0.07m spur in Coolidge State Park should be eliminated.	
	VTrans Response The 0.07-mile spur has been eliminated. There is no change in mileage. Mileage on the adjacent section of town highway is distributed more correctly.	
TH-51	Plymouth TH 51 should be added at the end of TH 5 (exists on map as TH 5)	
	See TH-5 above, TH-51 has tern disrodinced and this number will	not be
TH-53	Plymouth TH 53 should be added at the end of TH 25 (was TH 15)	
	VTrans Response see TH-25 above	
TH-65	Plymouth TH 65 is an extension of TH 27	
	VTrans Response see TH-27 above	
TH-68	Plymouth TH 19 extends from TH 5 to TH 42 [covers TH-68]	
	VTrans Response change processed - see TH-19 above	

TOWN HIGHWAY	REMARKS
TH-70	see TH-39 above
TH-73	Plymouth TH 73 ends at a property line 1.00 mi from Rt 100. It does not continue to TH 5 (this was submitted with GPS data previously)
	VTrans Response Two of the maps (on a USGS base) submitted with the original 2009 request show this road extending from VT-100 to TH-5. The distance calculated at 1.34 miles. It was this mileage that the Selectboard approved as part of the 2011 Certificate process. In order to implement this change, I will need to have a copy of the minutes in which the Selectboard reviewed and approved the reduction in mileage from 1.34 to 1.00. ????? is this the right approach? (Sara)

The pertone associated downdarin reguling this my of the source.

need to summarise the mileage changer $\frac{CL \, 4}{0.34} - 70.64 + 0.30$ 7H-72 0.53 - 0.23 7H-19 1.00 - 3.02 + 2.02

TH-19
TH-68 2.02 -7 0.00 - 2.02 0.00 no mile age charge

TH-39 0.47 7 0.47 0.00 TH-70 0.40 \rightarrow 0.21 -0.19 -0.19

Total - 0.42 Ciy

From:

rtonks@aol.com

Sent:

Thursday, March 15, 2012 10:57 AM

To: Subject:

Moulton, Sara Re: Cert of Mileage

Sara

Thank you. The map is in the mail. I believe that most of the changes are # and name changes to be consistant with mailing address's etc. I know the is a section on TH 41 that was upgraded years ago to Cl 3. There is a short stub in Coolidge the new TH 17 (.07mi) that is paved but then hooks on to the State Park road. Also TH 18 has always been drawn wrong and went into the woods as a logging trail. Do all these small changes need to be warned etc?? If so, other than the numbering changes, we won't be having a town hearing until April so the changes will have to be submitted next year. I am new on the selectboard and am trying hard to get these roads straightened out. Reviewing the PDF, many of the mileage changes were due to correcting the road numbers and not reclassifications.

Russ Tonkin Plymouth

----Original Message-----

From: Moulton, Sara < Sara.Moulton@state.vt.us >

To: 'rtonks@aol.com' <<u>rtonks@aol.com</u>>

Cc: Croft, Johnathan < Johnathan.Croft@state.vt.us >

Sent: Thu, Mar 15, 2012 10:02 am Subject: RE: Cert of Mileage

It is hard to tell which specific minutes we need based on what we have received (I've attached a PDF copy of what we received).

Based on Part II of the Certificate and the addendum, it looks like some discontinuances and reclassifications might have occurred. If so, we need documentation that demonstrates that the town followed the reclassification and discontinuance process as defined in V.S.A. Title 19, § 709. Notice and hearing. Specifically, we need the following items:

- copies of the Selectboard's minutes of the meetings at which the Selectboard took action on these reclassifications.
- -- a copy of the notice that was sent to the abutting landowners via certified mail,
- -- a copy of the notice that was sent to the local newspaper including the name of the newspaper, and
- -- a copy of the minutes of the site visit.

Sara Moulton

From: rtonks@aol.com [mailto:rtonks@aol.com]
Sent: Thursday, March 15, 2012 9:41 AM

To: Moulton, Sara

Subject: Re: Cert of Mileage

Sara

Which selectboard minutes do you need??

Russ Tonkin

----Original Message-----

From: Moulton, Sara <Sara.Moulton@state.vt.us>

To: rtonks <rtonks@aol.com>

Cc: Croft, Johnathan < Johnathan.Croft@state.vt.us >

Sent: Thu, Mar 15, 2012 9:30 am Subject: RE: Cert of Mileage The 2012 Certificate of Highway Mileage we have received is incomplete. On the Certificate is a note to "See attached minutes." There were no minutes included with the Certificate we received. Also, an enclosed addendum states "Please refer to the enclosed color coded map for clarity." No map was included.

I will be unable to process the Certificate without the documentation. My target date for closing the review of the Certificates for 2012 is March 20.

Sara Moulton, GISP Mapping & GIS Specialist, Mapping Unit Division of Policy and Planning Vermont Agency of Transportation (VTrans)

Tel: 802-828-2109

From: Croft, Johnathan

Sent: Thursday, March 15, 2012 8:45 AM

To: 'rtonks@aol.com'
Cc: Moulton, Sara

Subject: RE: Cert of Mileage

Good morning Russ,

We received it in the mail yesterday and will be reviewing the submittal. I will let you know if we have any questions regarding the submittal.

Johnathan Croft VTrans Mapping Unit (802) 828-2600

From: rtonks@aol.com [mailto:rtonks@aol.com]

Sent: Thursday, March 15, 2012 7:33 AM

To: Croft, Johnathan Subject: Cert of Mileage

Johnathan

Just checking to see if you received Plymouth,s Cert of Mileage?

Thanks Russ Tonkin Selectman

From:

Moulton, Sara

Sent:

Thursday, March 15, 2012 10:02 AM

To: Cc: 'rtonks@aol.com' Croft, Johnathan

Subject: Attachments: RE: Cert of Mileage Plymouth cert 2012.pdf

It is hard to tell which specific minutes we need based on what we have received (I've attached a PDF copy of what we received).

Based on Part II of the Certificate and the addendum, it looks like some discontinuances and reclassifications might have occurred. If so, we need documentation that demonstrates that the town followed the reclassification and discontinuance process as defined in V.S.A. Title 19, § 709. Notice and hearing. Specifically, we need the following items:

- -- copies of the Selectboard's minutes of the meetings at which the Selectboard took action on these reclassifications.
- -- a copy of the notice that was sent to the abutting landowners via certified mail,
- -- a copy of the notice that was sent to the local newspaper including the name of the newspaper, and
- -- a copy of the minutes of the site visit.

Sara Moulton

From: rtonks@aol.com [mailto:rtonks@aol.com]

Sent: Thursday, March 15, 2012 9:41 AM

To: Moulton, Sara

Subject: Re: Cert of Mileage

Sara

Which selectboard minutes do you need??

Russ Tonkin

----Original Message-----

From: Moulton, Sara <Sara.Moulton@state.vt.us>

To: rtonks <rtonks@aol.com>

Cc: Croft, Johnathan < Johnathan.Croft@state.vt.us >

Sent: Thu, Mar 15, 2012 9:30 am Subject: RE: Cert of Mileage

The 2012 Certificate of Highway Mileage we have received is incomplete. On the Certificate is a note to "See attached minutes." There were no minutes included with the Certificate we received. Also, an enclosed addendum states "Please refer to the enclosed color coded map for clarity." No map was included.

I will be unable to process the Certificate without the documentation. My target date for closing the review of the Certificates for 2012 is March 20.

Sara Moulton, GISP Mapping & GIS Specialist, Mapping Unit Division of Policy and Planning Vermont Agency of Transportation (VTrans)

Tel: 802-828-2109

From: Croft, Johnathan

Sent: Thursday, March 15, 2012 8:45 AM

To: 'rtonks@aol.com'

Cc: Moulton, Sara

Subject: RE: Cert of Mileage

Good morning Russ,

We received it in the mail yesterday and will be reviewing the submittal. I will let you know if we have any questions regarding the submittal.

Johnathan Croft VTrans Mapping Unit (802) 828-2600

From: rtonks@aol.com [mailto:rtonks@aol.com]

Sent: Thursday, March 15, 2012 7:33 AM

To: Croft, Johnathan Subject: Cert of Mileage

Johnathan

Just checking to see if you received Plymouth,s Cert of Mileage?

Thanks Russ Tonkin Selectman Mileage **Changes** for Plymouth February 2012

Old mileage is in parenthesis See enclosed color coded Vtrans map

Class 3

Class 4

TH 5

0(1.41)

TH 14*

0.193(0.0) was on previous map

TH 15

1.9(3.25) 0(1.0)

TH 17

1.94(1.06) 0.96(0.21)

TH 18

0.64(0.34)

TH 19

3.02(1.00)

3.02(1.00)

TH 23 0.33(1.07) 0.77 (note: the class 3 mileage listed on the current map is incorrect and should have been 1.07)

TH 25

2.34(0.30)

TH 27

3.49(2.43)

TH 39

0.72(0.47)

TH 41

1.2(2.01)

0.0(0.14)

TH 51*(end of TH 5)

1.41

TH 53*(end of TH 25)

1.00

(was TH 15)

TH 73

1.00(1.34)

Delete

TH 65

TH 68

TH 69

TH 70

TH 72

TOTAL

37.123(36.86)

25.27(26.13)

^{*} New numbers assigned by Selectboard

Received
MAR 14 2012

Policy, Planning & Intermodal Development Division

TOWN OF PLYMOUTH



BIRTHPLACE OF CALVIN COOLIDGE 30TH PRESIDENT OF THE UNITED STATES 68 Town Office Road Plymouth, Vermont 05056 Tel. (802) 672-3655 Fax (802) 672-5466

January 10, 2012

Addendum to 2012 Certificate of Mileage-Plymouth

The following corrections need to be made on our official Vtrans map. Mileage corrections are listed on the attachment to certificate of mileage. Please refer to enclosed color coded map for clarity:

- TH 14 (0.193 cl 3) should be added which comes off of Rt 100A(existed on previous map)
- TH 51 should be added at the end of TH 5(exists on map as TH 5)
- TH 53 should be added at the end of TH 25(was TH 15)
- TH 17 continues through the Coolidge State Forest (not TH 41)
- The 0.07m spur in Coolidge State Park should be eliminated.
- TH 70 is an extension of TH 39 and the 0.15 spur is a drive not a town road.
- TH 18 should be shown as drawn in green. The short section, 0.23m, that continues into the state forest was a logging skid and should be deleted
- The short section of TH41, 0.14m (class 4) had been upgraded to class 3.(previously submitted)
- TH 5 does not continue past TH 8. This is a new road and has been numbered TH 51
- TH 65 is an extension of TH 27.
- TH 73 ends at a property line 1.00mi from Rt 100. It does not continue to TH 5.(this was submitted with GPS data previously)
- TH 15 continues to the intersection of TH 21, TH 43 and TH 23. It does not continue along "Patch Brook".
- The road along Patch Brook should be TH 25.
- The 1 mi section after TH 25 turns left should be new number TH 53
- TH 19 extends from TH 5 to TH 42

An updated mileage list is included with changes that were made above. If you have any questions concerning these changes, please feel free to contact us. We will continue to review the map and submit further changes as necessary.

Selectboard, Plymouth



State of Vermont

Policy, Planning and Intermodal Development Division-Mapping Unit

1 National Life Drive Montpelier, VT 05633-5001 http://www.aot.state.vt.us Telephone: 802-828-2600 Fax: 802-828-2334

March 8, 2012

Chair, Selectboard Plymouth, c/o Town Clerk 68 Town Office Rd Plymouth, VT 05056

TO: TOWN CLERK and SELECTBOARD

In early January, the Vermont Agency of Transportation mailed the annual Certificate of Highway Mileage to you for completion and return. To date, your town's certificate has not been received. We use this certificate to confirm highway mileage for the purpose of allocating state aid for town roads. If we do not receive a completed mileage certificate from you by March 20, we will assume there are no changes from last year's certificate and state aid will be based on those mileages.

The completed mileage certificate should be returned to:

Vermont Agency of Transportation PPIDD - Mapping Unit 1 National Life Drive Montpelier, VT 05633-5001

Please feel free to contact me with any questions or comments regarding the Mileage Certificates or the process. I can be reached via telephone at (802) 828-2600 or via email at johnathan.croft@state.vt.us.

Sincerely,

Johnathan Croft

AOT GIS Database Administrator

Worth My

JFC/sem

Mileage Certificate File CC:



Agency of Transportation

CERTIFICATE OF HIGHWAY MILEAGE YEAR ENDING FEBRUARY 10, 2012

Fill out form, make and file copy with the Town Clerk, and mail ORIGINAL, before February 20, 2012 to: Vermont Agency of Transportation, Division of Policy, Planning and Intermodal Development, One National Life Drive, Montpelier, VT 05633.

We, the members of the legislative body of PLYMOUTH in WINDSOR County on an oath state that the mileage of highways, according to Vermont Statutes Annotated, Title 19, Section 305, added 1985, is as follows:

PART I - CHANGES TOTALS - Please fill in and calculate totals.

Town Highways	Previous Mileage	Added Mileage	Subtracted Mileage	Total	Scenic Highways
Class 1	0.000		 		0.000
Class 2	3.720				0.000
Class 3	37.13				0.000
State Highway	14.488				0.000
Total	55.338				0.000
* Class 1 Lane	0.000				0.000
Class 4	26.13				
Legal Trail	1.16				1
Unidentified Corridor	0.00				

^{*} Mileage for Class 1 Lane, Class 4, Legal Trail, and Unidentified Corridor classifications are NOT included in total.

PART II - INFORMATION AND DESCRIPTION OF CHANGES SHOWN ABOVE.

- 1. NEW HIGHWAYS: Please attach Selectmen's "Certificate of Completion and Opening".
- 2. DISCONTINUED: Please attach SIGNED copy of proceedings (minutes of meeting).
- 3. RECLASSIFIED/REMEASURED: Please attach SIGNED copy of proceedings (minutes of meeting).
- 4. SCENIC HIGHWAYS: Please attach a copy of order designating/discontinuing Scenic Highways.

AGENCY OF TRANSPORTATION APPRO		Military
Please sign ORIGINAL and return it for Transpo	ortation signature.	
T/C/V Clerk Signature:	Date Filed:	_
Selectmen/ Aldermen/ Trustees Signatures:		
PART III - SIGNATURES - PLEASE SIGN.	7.	
IF THERE ARE NO CHANGES IN MILEAGE:	Check box and sign below. []	

From:

Moulton, Sara

Sent:

Thursday, February 24, 2011 11:14 AM

To:

'Pete Fellows'

Subject:

RE: Plymouth COM

Yes, we received it Feb. 9, 2011. I haven't had a chance to review it yet.

Sara Moulton, GISP Mapping & GIS Specialist, Mapping Unit Division of Policy and Planning Vermont Agency of Transportation (VTrans)

Tel: 802-828-2109

From: Pete Fellows [mailto:pfellows@trorc.org] Sent: Thursday, February 24, 2011 10:20 AM

To: Moulton, Sara

Subject: Plymouth COM

Have you guys rec'd Plymouth yet?

From: rtonks@aol.com [mailto:rtonks@aol.com]

Sent: February 24, 2011 8:50 AM

To: pfellows@trorc.org

Subject: Roads

Pete

Could you check one more time with your state contact to see if they received Plymouth's COM?

Thanks

Russ T

From:

Moulton, Sara

Sent:

Tuesday, February 08, 2011 9:57 AM 'Pete Fellows'; rtonks@aol.com

To: Subject:

RE: Roads

We have not received Plymouth's Certificate of Highway Mileage for the Year Ending February 10, 2011.

Sara Moulton, GISP Mapping & GIS Specialist, Mapping Unit Division of Policy and Planning Vermont Agency of Transportation (VTrans)

Tel: 802-828-2109

From: Pete Fellows [mailto:pfellows@trorc.org]
Sent: Tuesday, February 08, 2011 9:22 AM

To: rtonks@aol.com
Cc: Moulton, Sara
Subject: RE: Roads

Sara-

Plymouth was curious to see if your office received the COM?

Thanks
-Pete

From: rtonks@aol.com [mailto:rtonks@aol.com]

Sent: February 8, 2011 9:18 AM

To: pfellows@trorc.org
Subject: Roads

Pete

Could you check with you State source to see if they received Plymouth COM.

Thanks

Russ Tonkin

From:

Pete Fellows [pfellows@trorc.org] Monday, November 29, 2010 9:27 AM

Sent: To:

Moulton, Sara

Subject:

RE: Plymouth

Looks good. The Mecawee one is about a ½ mile from my house... so I will get with the town and get back to you.

From: Moulton, Sara [mailto:Sara.Moulton@state.vt.us]

Sent: November 29, 2010 9:20 AM

To: 'Pete Fellows' **Subject:** RE: Plymouth

Attached is a copy of a letter I mailed to Plymouth last week (plus maps). I've also attached a zipped shapefile with my interpretation of the documentation the town submitted plus the centerlines you emailed to me. Let me know if you think I am significantly wrong with my interpretation.

Sara Moulton

From: Pete Fellows [mailto:pfellows@trorc.org]
Sent: Monday, November 29, 2010 9:02 AM

To: Moulton, Sara **Subject:** Plymouth

FYI...should correspond to my attributes.

From: rtonks@aol.com [mailto:rtonks@aol.com]

Sent: November 29, 2010 8:59 AM

To: <u>pfellows@trorc.org</u> **Subject:** Re: Vtrans

Pete

Can we get a copy. You might know we dropped Johnson Rd and there is still negotiations on Crown Point. We also are not submitting Reggies and beyond. There are 15 roads we are requesting(not including CP). They are PTH 1,2,3,4,5,6,7,8,11,12,13,14,15,16 and 17.

Russ

----Original Message-----

From: Pete Fellows <pfellows@trorc.org>

To: rtonks@aol.com

Sent: Mon, Nov 29, 2010 7:55 am

Subject: RE: Vtrans

Sure...I have already sent the data to the map tech up there last week.

From: rtonks@aol.com [mailto:rtonks@aol.com]

Sent: November 28, 2010 11:17 AM

To: pfellows@trorc.org

Subject: Vtrans

Pete

We are trying to finish up the ancient roads. We have submitted all our data to the State but they will need a map of the additions. Is it possible to put the roads we have submitted on a Vtrans map to submit with the cert of mileage in Feb?

Russ T

From:

Moulton, Sara

Sent:

Monday, November 29, 2010 9:20 AM

To: Subject: 'Pete Fellows' RE: Plymouth

Attachments:

Plymouth review.pdf; Plymouth_LT7.pdf; Plymouth_LT7_ortho.pdf; VTrans_2011

Plymouth.zip

Attached is a copy of a letter I mailed to Plymouth last week (plus maps). I've also attached a zipped shapefile with my interpretation of the documentation the town submitted plus the centerlines you emailed to me. Let me know if you think I am significantly wrong with my interpretation.

Sara Moulton

From: Pete Fellows [mailto:pfellows@trorc.org]
Sent: Monday, November 29, 2010 9:02 AM

To: Moulton, Sara **Subject:** Plymouth

FYI...should correspond to my attributes.

From: rtonks@aol.com [mailto:rtonks@aol.com]

Sent: November 29, 2010 8:59 AM

To: <u>pfellows@trorc.org</u> **Subject:** Re: Vtrans

Pete

Can we get a copy. You might know we dropped Johnson Rd and there is still negotiations on Crown Point. We also are not submitting Reggies and beyond. There are 15 roads we are requesting(not including CP). They are PTH 1,2,3,4,5,6,7,8,11,12,13,14,15,16 and 17.

Russ

----Original Message-----

From: Pete Fellows <pfellows@trorc.org>

To: rtonks@aol.com

Sent: Mon. Nov 29, 2010 7:55 am

Subject: RE: Vtrans

Sure...I have already sent the data to the map tech up there last week.

From: rtonks@aol.com [mailto:rtonks@aol.com]

Sent: November 28, 2010 11:17 AM

To: pfellows@trorc.org
Subject: Vtrans

Pete

We are trying to finish up the ancient roads. We have submitted all our data to the State but they will need a map of the additions. Is it possible to put the roads we have submitted on a Vtrans map to submit with the cert of mileage in Feb?

Russ T

From:

Pete Fellows [pfellows@trorc.org]

Sent:

Monday, November 29, 2010 9:02 AM

To: Subject:

Moulton, Sara Plymouth

FYI...should correspond to my attributes.

From: rtonks@aol.com [mailto:rtonks@aol.com]

Sent: November 29, 2010 8:59 AM

To: pfellows@trorc.org
Subject: Re: Vtrans

Pete

Can we get a copy. You might know we dropped Johnson Rd and there is still negotiations on Crown Point. We also are not submitting Reggies and beyond. There are 15 roads we are requesting(not including CP). They are PTH 1,2,3,4,5,6,7,8,11,12,13,14,15,16 and 17.

Russ

----Original Message-----

From: Pete Fellows pfellows@trorc.org>

To: rtonks@aol.com

Sent: Mon, Nov 29, 2010 7:55 am

Subject: RE: Vtrans

Sure...I have already sent the data to the map tech up there last week.

From: rtonks@aol.com [mailto:rtonks@aol.com]

Sent: November 28, 2010 11:17 AM

To: pfellows@trorc.org
Subject: Vtrans

Pete

We are trying to finish up the ancient roads. We have submitted all our data to the State but they will need a map of the additions. Is it possible to put the roads we have submitted on a Vtrans map to submit with the cert of mileage in Feb?

Russ T

From:

Moulton, Sara

Sent:

Friday, November 19, 2010 11:29 AM

To:

'Pete Fellows'

Subject:

RE: Plymouth Ancient Roads

Thank you, very helpful.

>>> 9, 10, 18 may be in Court <<<

Confirmed, I received a letter from Plymouth stating that those are being dropped from their request.

Sara

From: Pete Fellows [mailto:pfellows@trorc.org]
Sent: Friday, November 19, 2010 11:21 AM

To: Moulton, Sara

Subject: RE: Plymouth Ancient Roads

Here you are...

Caveats:

GPS data with town records modification on some 9, 10, 18 may be in Court.

From: Moulton, Sara [mailto:Sara.Moulton@state.vt.us]

Sent: November 19, 2010 10:42 AM

To: 'Pete Fellows'

Subject: Plymouth Ancient Roads

Do you happen to have the centerlines for the ancient roads that Plymouth is proposing to add? They are identified as PLT1 (or LT1) through PLT17 (or LT17)?

Sara Moulton, GISP
Mapping & GIS Specialist, Mapping Unit
Division of Planning, Outreach and Community Affairs
Vermont Agency of Transportation (VTrans)
Tel: 802-828-2109

From:

Sent:

To:

Subject:

Moulton, Sara Wednesday, February 24, 2010 10:58 AM Croft, Johnathan Accepted: Plymouth - Meeting with Russ Tonkins



State of Vermont Division of Planning, Outreach and Community Affairs Agency of Transportation

Mapping Unit

1 National Life Drive Montpelier, VT 05633-5001 http://www.aot.state.vt.us Telephone: 802-828-2109 Fax: 802-828-2334

Email: sara.moulton@state.vt.us

November 19, 2010

Chair, Selectboard Plymouth, c/o Town Clerk 68 Town Office Rd Plymouth, VT 05056

Dear Selectboard:

After reviewing the documentation supplied by the Selectboard of the Town of Plymouth in their letters to the VTrans Mapping Unit dated July 12, 2010 and November 15, 2010. the following questions have arisen.

PLT/PTH7 (Mecawee Pond Rd or Trail)

(PLT = Plymouth Trail, PTH = Plymouth Town Highway)

I have several questions about this addition. First, what classification does the town want applied to this? One document states that it is to be added as a trail, another document refers to it as a Class 4.

Also, I need clarification about the appropriate location and alignment of TH-39 (please see enclosed map titled "TH-39 / LT7"). Is the current alignment as drawn on the map correct or should it follow the ROW as defined by the Plymouth parcel data?

In plotting the alignment of LT7 from the information contained in the original survey and laying out document dated 1847. I am coming up with a different location and alignment than what is shown on the map provided by the town titled "PLT7 Mecawee Trl" (copy enclosed).

Please provide clarification regarding the appropriate alignments for TH-39 and LT7.

PTH13 (Pollard Cemetery Rd) and PTH14 (Dix Hill)

The documentation consisting of the original survey and laying out documents are adequate for us to add these roads to the town highway map as follows: PTH13 (Pollard Cemetery Rd) Class 4 0.41 miles

PTH14 (Dix Hill) - Class 4 Pent 0.54 miles

PTH, PTH, PTH5, PTH6, PTH8, PTH11, PTH12, PTH15, TLT16 and PLT17

These roads do not have enough historical documentation to support adding them to the town highway map, but may be included in the 2011 edition. In its letter dated November 15, 2010, the Town of Plymouth Selectboard noted:

"We realize not all these roads have been substantiated by a formal survey; however, extensive research has been done to find surveys including town land records and select board minutes. The Plymouth selectboard understands that we are adding these roads at our own peril."

At this point, if these roads are added to the 2011 Certificate of Highway Mileage, the VTrans Mapping Unit plans to add them to the 2011 town highway map.

The following is a summary of the roads and the mileage we have calculated for them:

PTH1 (Colby Pond Rd) - Class 4 1.06 miles

PTH2 (Reading Pond Rd) - Class 4 1.90 miles

PTH3 (Buxton Schoolhouse Rd) - Class 4 1.22 miles

PTH4 (Pine Hill Rd) - Class 4 2.02 miles

PTH5 (Ranger Station Rd) - Class 4 0.75 miles

PTH6 (Mt. Moses Rd) - Class 4 0.31 miles

PTH8 (Skim Milk Rd) - Class 4 1.43 miles

PTH11 (Five Corners Cemetery Rd) - Class 4 0.53 miles

PTH12 (Old Notch Rd) - Class 4 1.34 miles

PTH15 (Bruyn Rd) - Class 4 0.80 miles

PLT16 (Frank Hall Trl) - Legal Trail 0.23 miles

PLT17 (Barbara Mann Trl) - Legal Trail 0.93 miles

Please forward clarification regarding the questions above and we will prepare the 2011 Mileage Certificate with these changes noted on it.

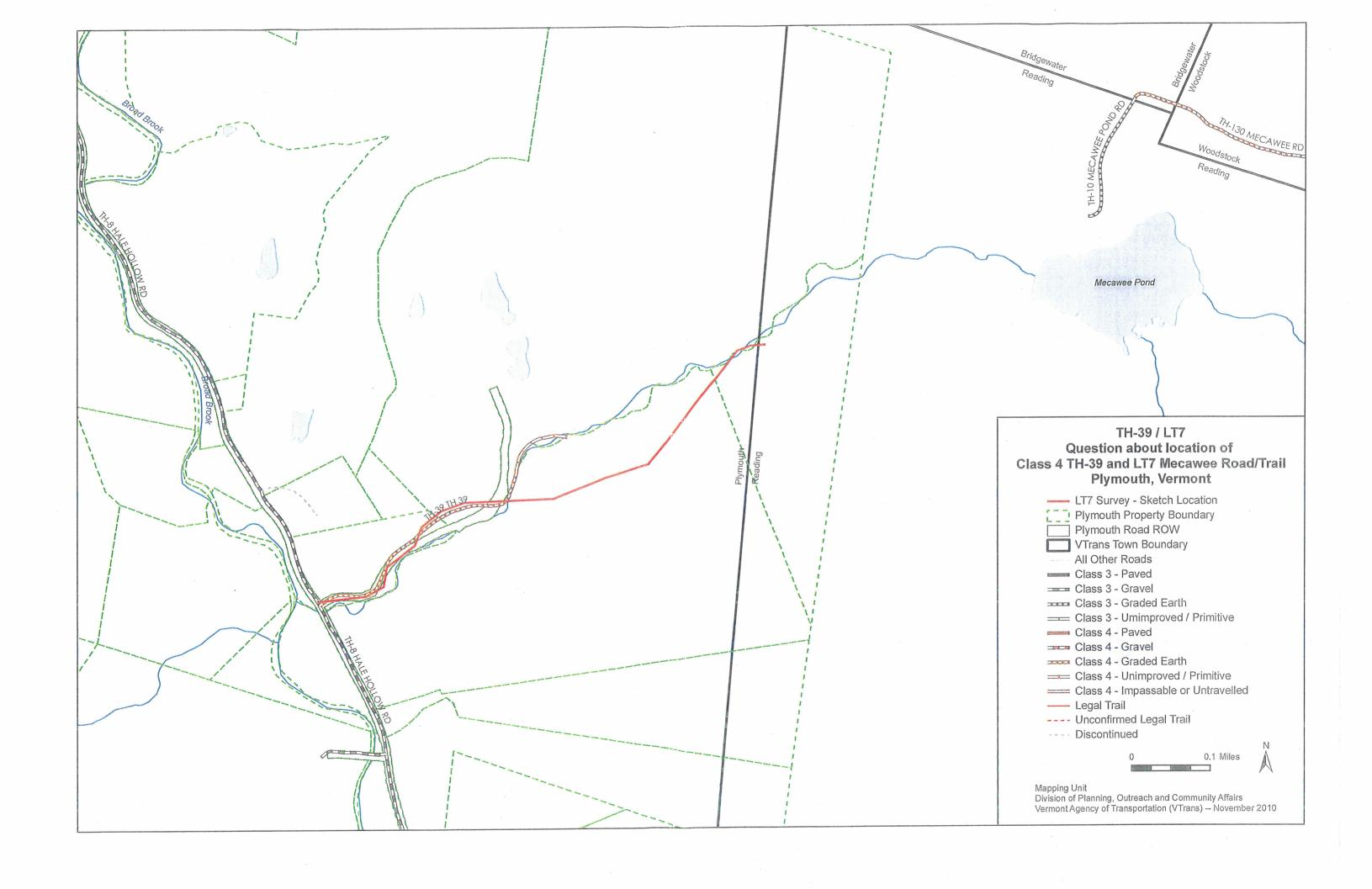
Please let me know if you have any questions.

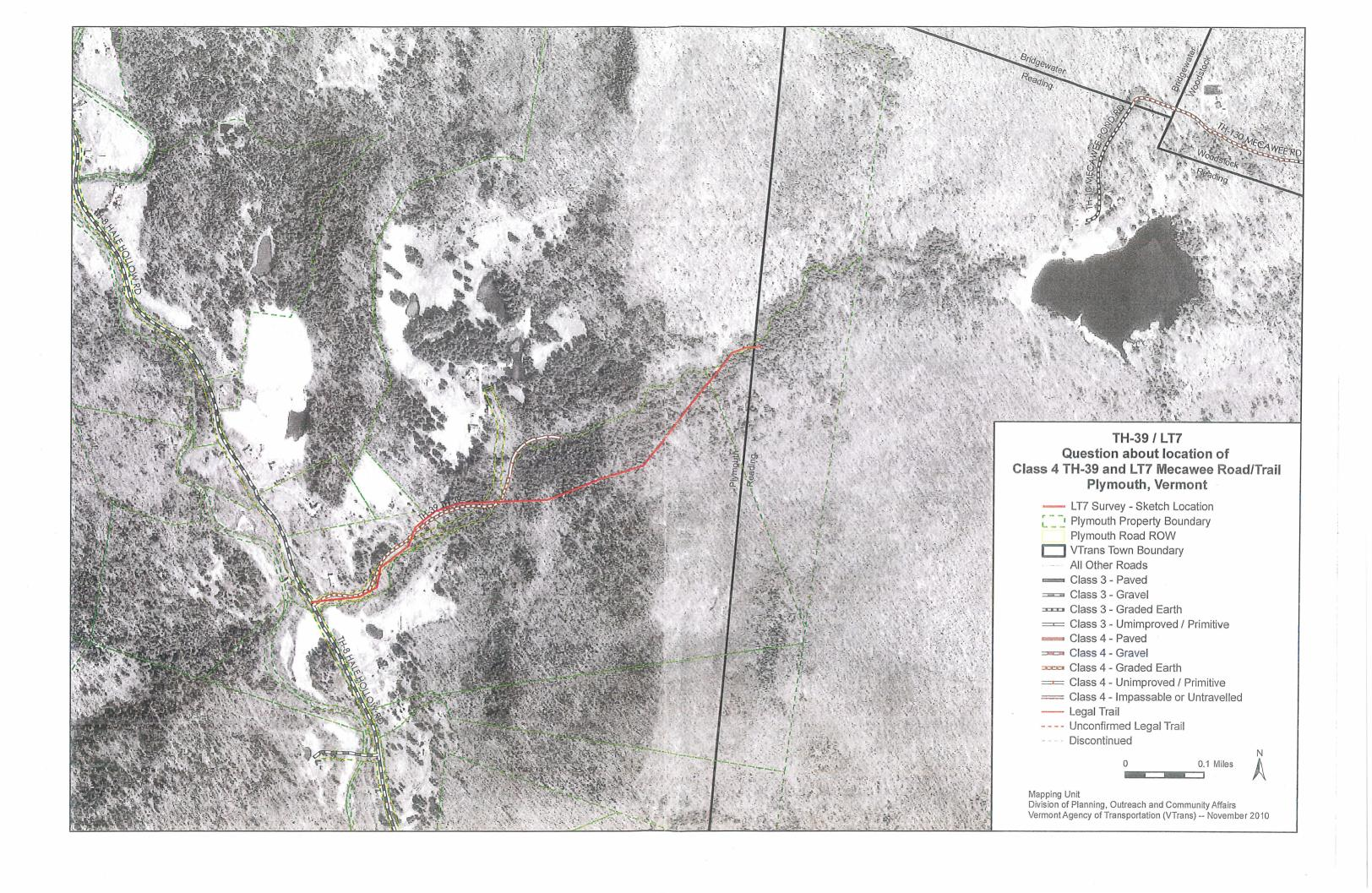
Sincerely,

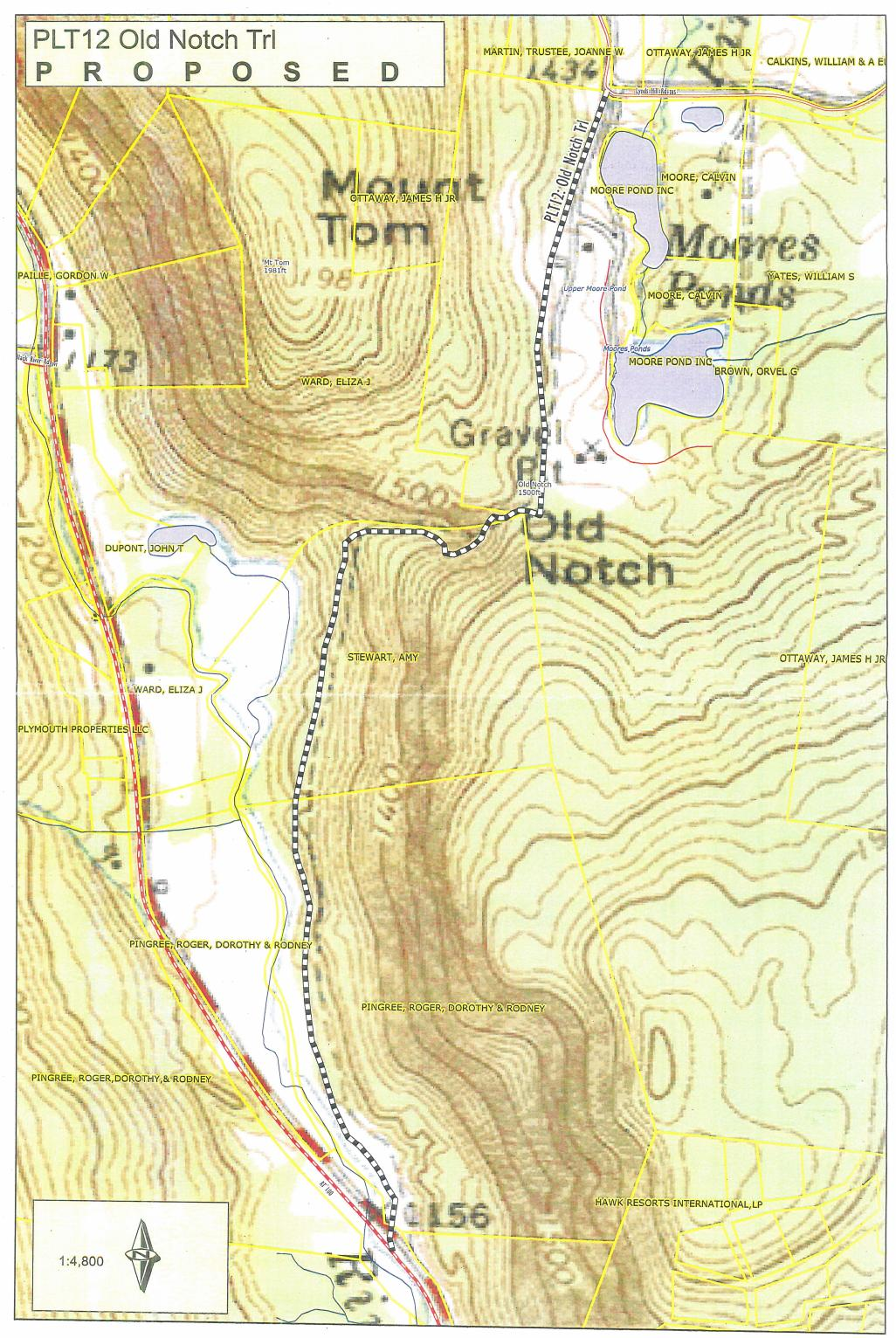
Sara Moulton

Mapping & GIS Specialist

Sara Monlyon







TH- 73



State of Vermont
Division of Planning, Outreach and Community Affairs

Mapping Unit
1 National Life Drive

Montpelier, VT 05633-5001 http://www.aot.state.vt.us

Agency of Transportation

Telephone: 802-828-2109

Fax: 802-828-2334

Email: sara.moulton@state.vt.us

November 19, 2010

Chair, Selectboard Plymouth, c/o Town Clerk 68 Town Office Rd Plymouth, VT 05056

Dear Selectboard:

After reviewing the documentation supplied by the Selectboard of the Town of Plymouth in their letters to the VTrans Mapping Unit dated July 12, 2010 and November 15, 2010, the following questions have arisen .

PLT/PTH7 (Mecawee Pond Rd or Trail)

(PLT = Plymouth Trail, PTH = Plymouth Town Highway)

I have several questions about this addition. First, what classification does the town want applied to this? One document states that it is to be added as a trail, another document refers to it as a Class 4.

Also, I need clarification about the appropriate location and alignment of TH-39 (please see enclosed map titled "TH-39 / LT7"). Is the current alignment as drawn on the map correct or should it follow the ROW as defined by the Plymouth parcel data?

In plotting the alignment of LT7 from the information contained in the original survey and laying out document dated 1847, I am coming up with a different location and alignment than what is shown on the map provided by the town titled "PLT7 Mecawee Trl" (copy enclosed).

Please provide clarification regarding the appropriate alignments for TH-39 and LT7.

PTH13 (Pollard Cemetery Rd) and PTH14 (Dix Hill)

The documentation consisting of the original survey and laying out documents are adequate for us to add these roads to the town highway map as follows:

PTH13 (Pollard Cemetery Rd) Class 4 0.41 miles

PTH14 (Dix Hill) - Class 4 Pent 0.54 miles

PTH, PTH, PTH5, PTH6, PTH8, PTH11, PTH12, PTH15, TLT16 and PLT17

These roads do not have enough historical documentation to support adding them to the town highway map, but may be included in the 2011 edition. In its letter dated November 15, 2010, the Town of Plymouth Selectboard noted:

"We realize not all these roads have been substantiated by a formal survey; however, extensive research has been done to find surveys including town land records and select board minutes. The Plymouth selectboard understands that we are adding these roads at our own peril."

At this point, if these roads are added to the 2011 Certificate of Highway Mileage, the VTrans Mapping Unit plans to add them to the 2011 town highway map.

The following is a summary of the roads and the mileage we have calculated for them:

PTH1 (Colby Pond Rd) - Class 4 1.06 miles

PTH2 (Reading Pond Rd) - Class 4 1.90 miles

PTH3 (Buxton Schoolhouse Rd) - Class 4 1.22 miles

PTH4 (Pine Hill Rd) - Class 4 2.02 miles

PTH5 (Ranger Station Rd) - Class 4 0.75 miles

PTH6 (Mt. Moses Rd) - Class 4 0.31 miles

PTH8 (Skim Milk Rd) - Class 4 1.43 miles

PTH11 (Five Corners Cemetery Rd) - Class 4 0.53 miles

PTH12 (Old Notch Rd) - Class 4 1.34 miles

PTH15 (Bruyn Rd) - Class 4 0.80 miles

PLT16 (Frank Hall Trl) - Legal Trail 0.23 miles

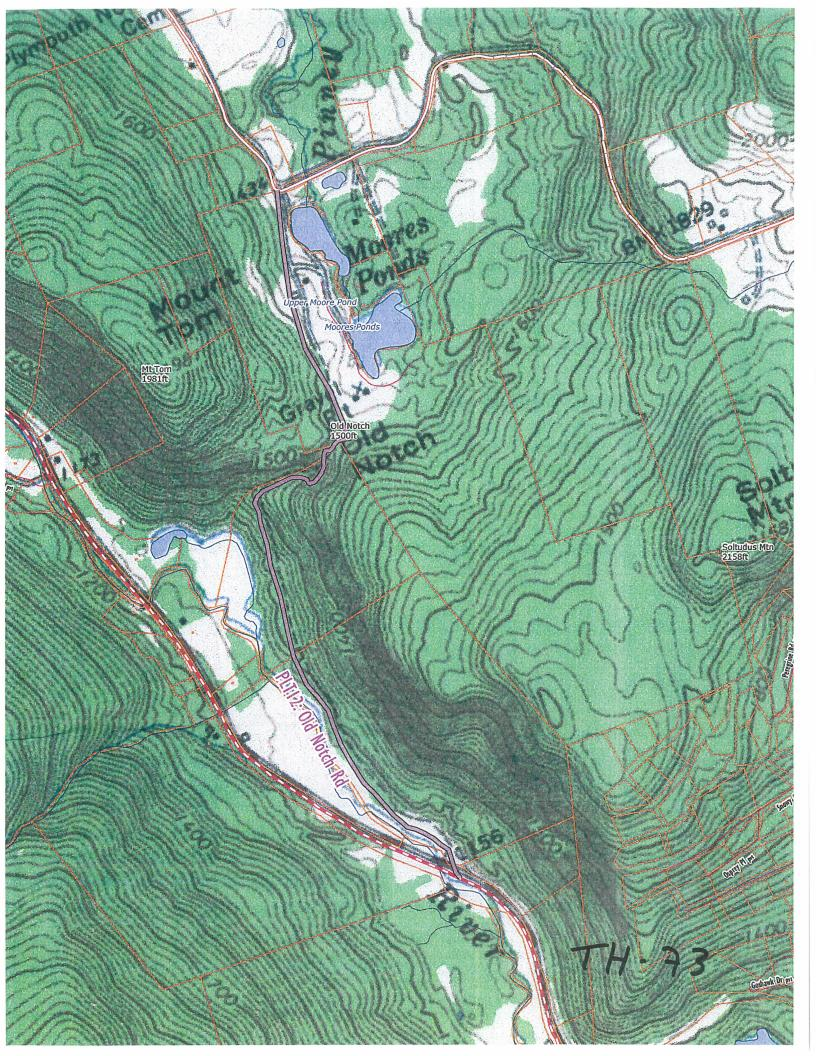
PLT17 (Barbara Mann Trl) - Legal Trail 0.93 miles


Please forward clarification regarding the questions above and we will prepare the 2011 Mileage Certificate with these changes noted on it.

Please let me know if you have any questions.

Sincerely,

Sara Moulton Mapping & GIS Specialist





- Took Comback in the find the dign must 18500

3, dh - 74-18

REPORT OF DISCONTINUANCE OF HIGHWAY

We, the Selectmen of the Town of Plymouth, after receiving a written request from Mary H. Ottaway to discontinue the Old Notch Road that leads through her property, did hold a properly warned Hearing, pursuant to Article 8 of Title 19, VSA, to listen to interested parties on the discontinuance of the "Old Notch Road" leading from T.H. #5, "Lynds Hill Road", so called, to Rt. 100, in said town on November 14, 1983 at 7:00 P.M.

After hearing the interested parties, we, the Selectmen of Plymouth, decided to discontinue the section of the road that leads from T.H. #5, Lynds Hill Road, so called, through the property now owned by Mary H. Ottaway to a large maple tree at the southwestern edge of the Ottaway property.

Whereupon, it is ordered by the Selectmen that the said part of highway be discontinued and that the same shall hereby revert to the landowner abuting thereto.

Done at Plymouth in said County this /6 day of April, 1984.

In presence of:

Maismond J. Ashlingthe Selectmen, Town of Plymouth

STATE OF VERMONT) SS.

At Plymouth this 16^{12} day of April A.D. 1984

Donald K. Martin, John S. Sailer, Raymond L. Billings, Selectmen of the Town of Plymouth $\,$

personally appeared, and they acknowledged this instrument, by them sealed and subscribed, to be their free act and deed and the free act and deed of the Town of Plymouth.

Before me,

Spyllis B. Martin

