CERTIFICATE OF HIGHWAY MILEAGE YEAR ENDING FEBRUARY 10, 2008

Fill out form, make and file copy with the Town Clerk, and mail ORIGINAL, before February 20, 2008 to: Vermont Agency of Transportation, Policy and Planning Division, One National Life Drive, Montpelier, VT 05633.

We, the Selectmen or Aldermen or Trustees of BETHEL

in WINDSOR

County

on an oath state that the mileage of highways, according to Title 19, V.S.A, Sec #305, added 1985, is as follows:

PART I - CHANGES TOTALS - Please fill in and calculate totals.

Town Highways	Previous Mileage	Added Mileage	Subtracted Mileage	Total	Scenic Highways
Class 1	0.892			0.892	0.000
Class 1 Lane	0.000			0.000	
Class 2	11.940			11.940	0.000
Class 3	56.190			56.190	0.000
State Highway	14.286	*		14.286	0.000
Class 4	27.210	6.740		33.950	0.000
Legal Trail	0.000			0.000	
Total	83.308	6.740		83.308	0.000

* Mileage for Class 1 Lane, Class 4, and Legal Trail classifications is NOT included in total.

PART II - INFORMATION AN	DESCRIPTION OF CHAN	GES SHOWN ABOVE.	Adjustment h.

1. NEW HIGHWAYS: Please attach Selectmen's "Certificate of Completion and Opening" 3/19/08

- 2. DISCONTINUED: Please attach SIGNED copy of proceedings (minutes of meeting
- 3. RECLASSIFIED/REMEASURED: Please attach SIGNED copy of proceedings (minutes of meeting The "Added Mileage" of Class 4 Town Highways is submitted as part of the Town's response to Act No. 178. Copy of minutes and other data is enclosed.
- 4. SCENIC HIGHWAYS: Please attach a copy of order designating/discontinuing Scenic Highways

PART III - SIGNATURES - PLEASE SIGN.

Selectmen/ Aldermen/ Trustees Signatures:

T/C/V Clerk Signature: 2an Burnam

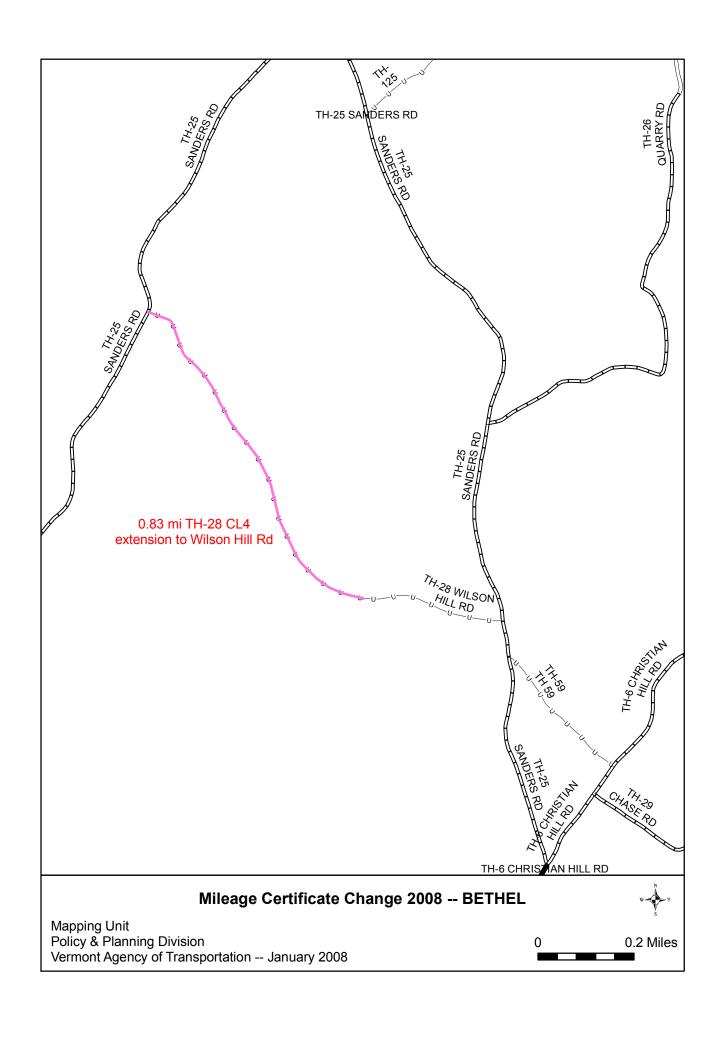
Date Filed: 2 - 4 - 2008

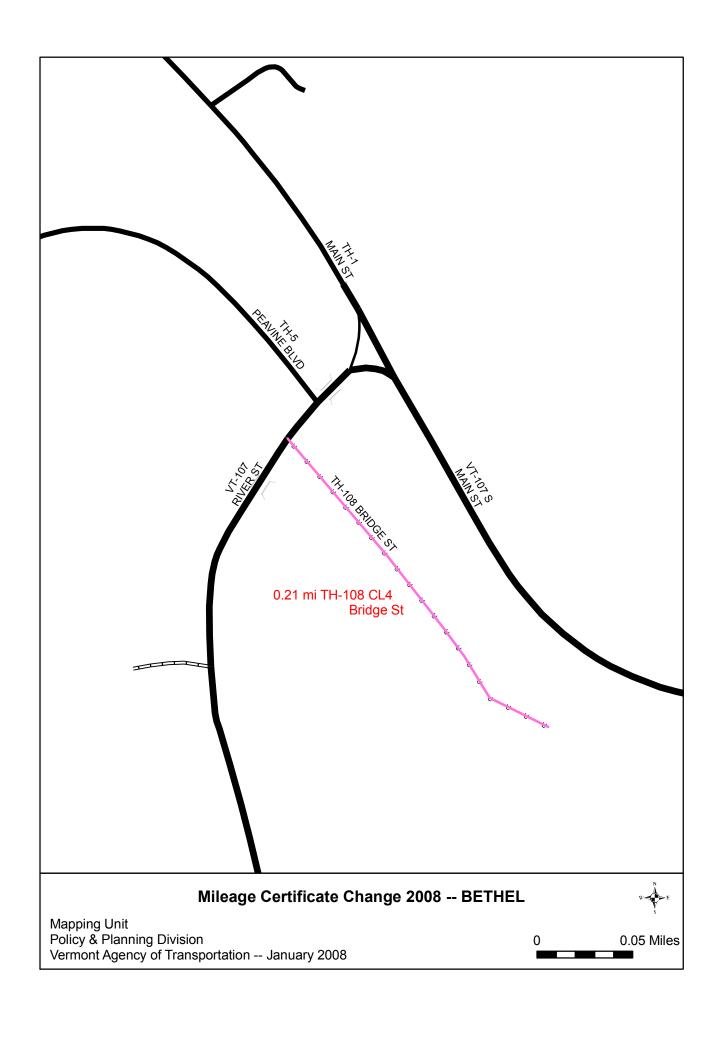
Please sign ORIGINAL and return it for Transportation signature.

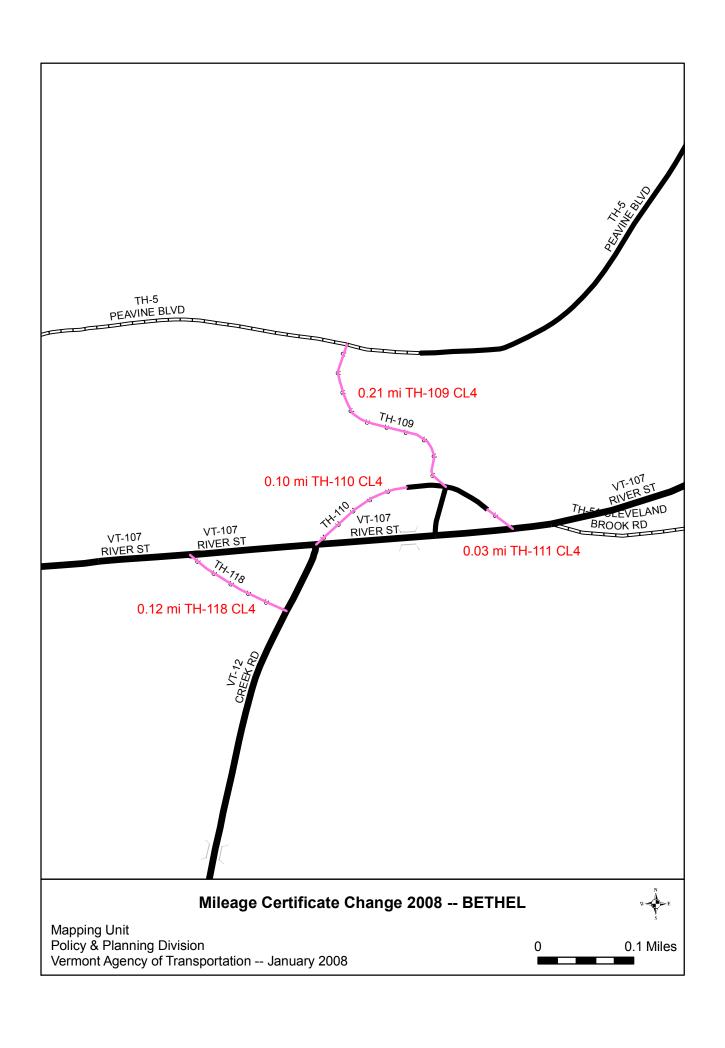
AGENCY OF TRANSPORTATION APPROVAL: Signed copy will be returned to T/C/V Clerk.

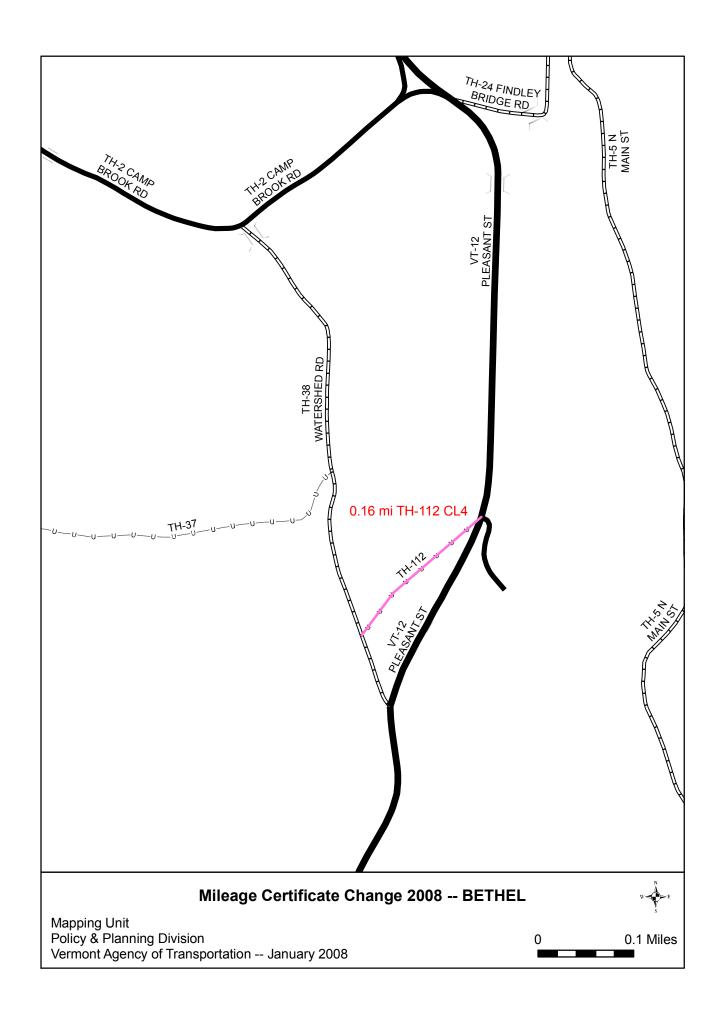
APPROVED: Representative, Agency of Transportation

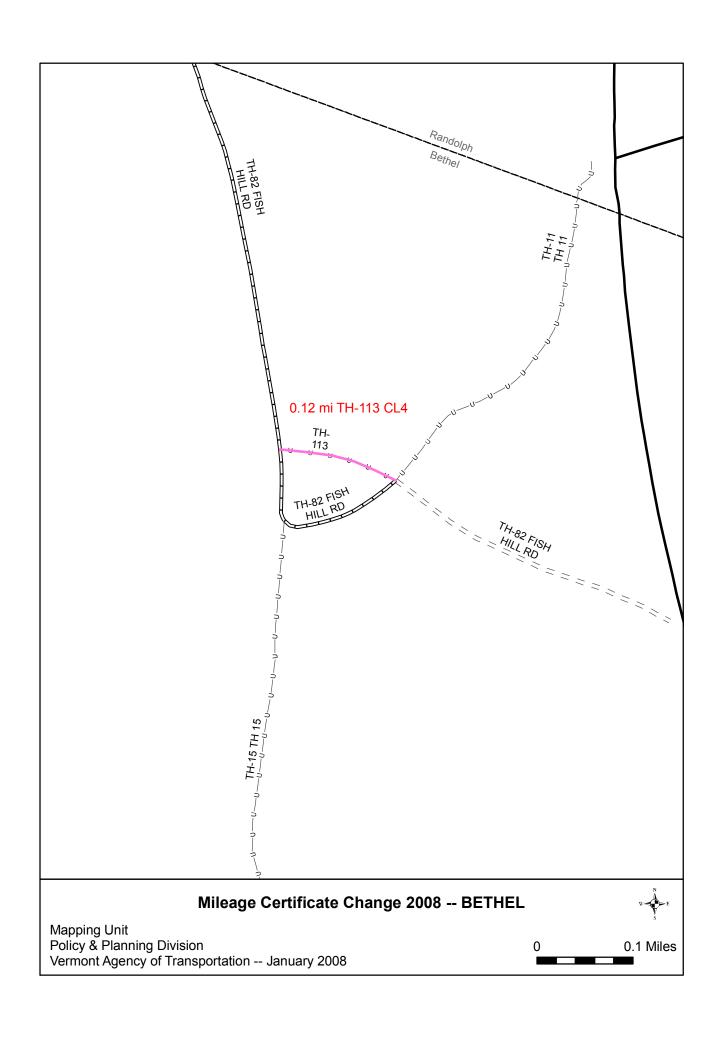
DATE: 4/17/2008

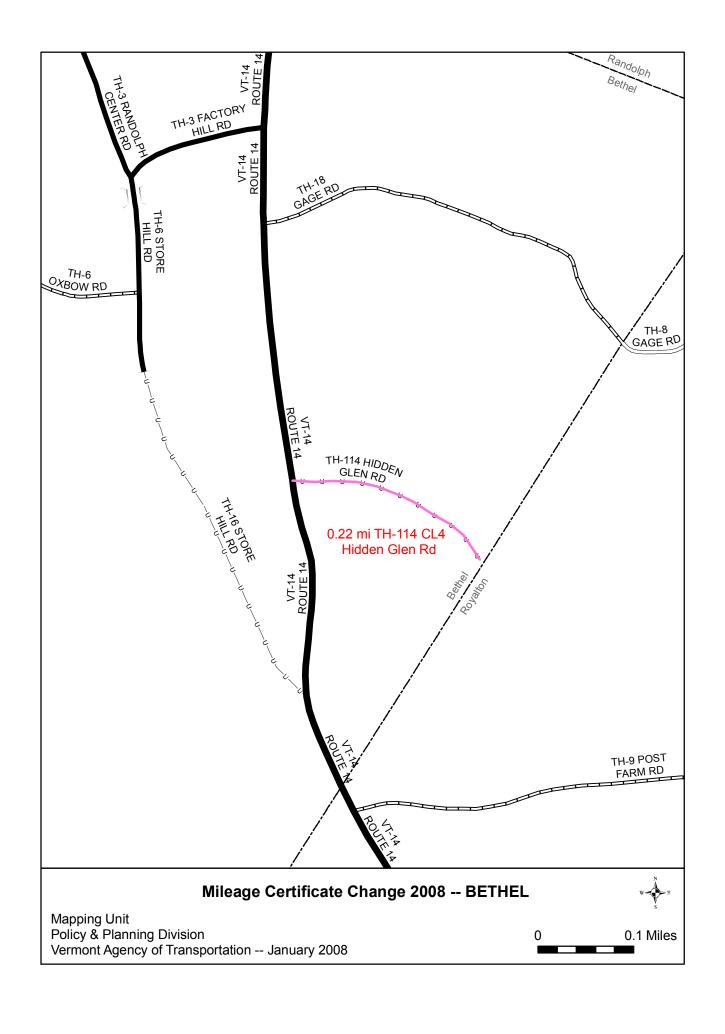


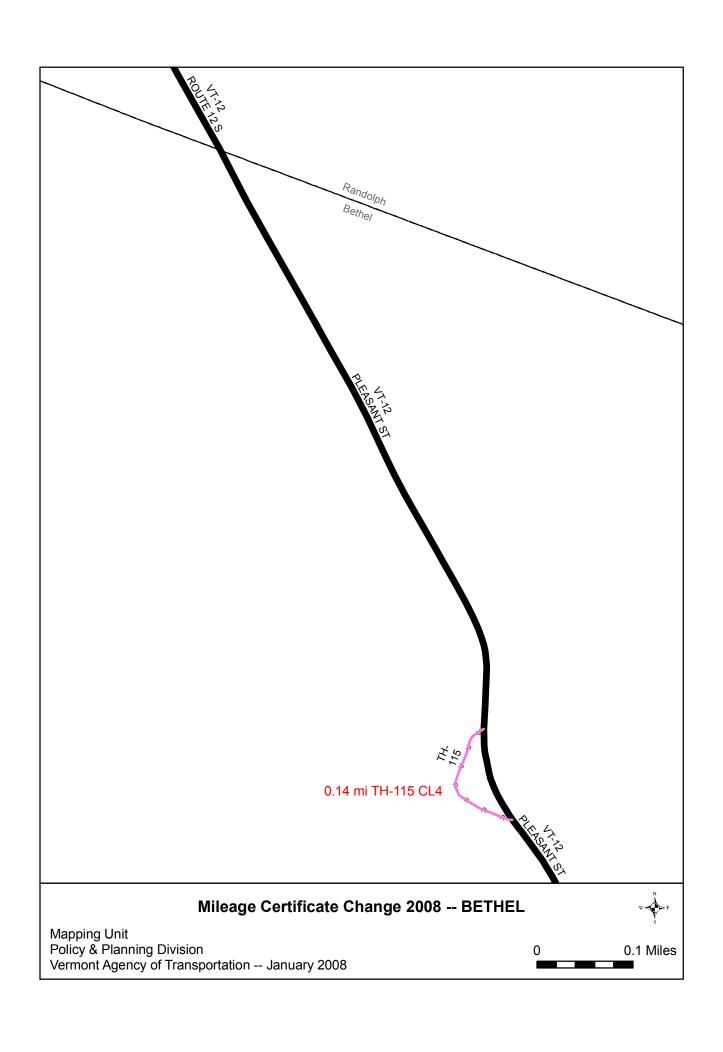


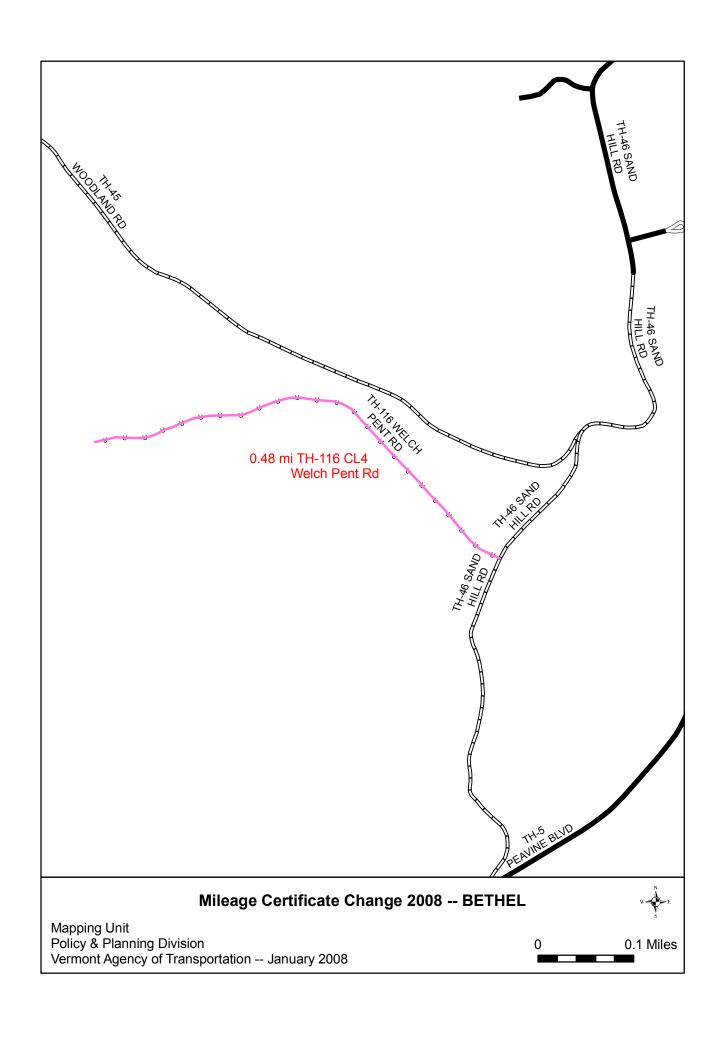


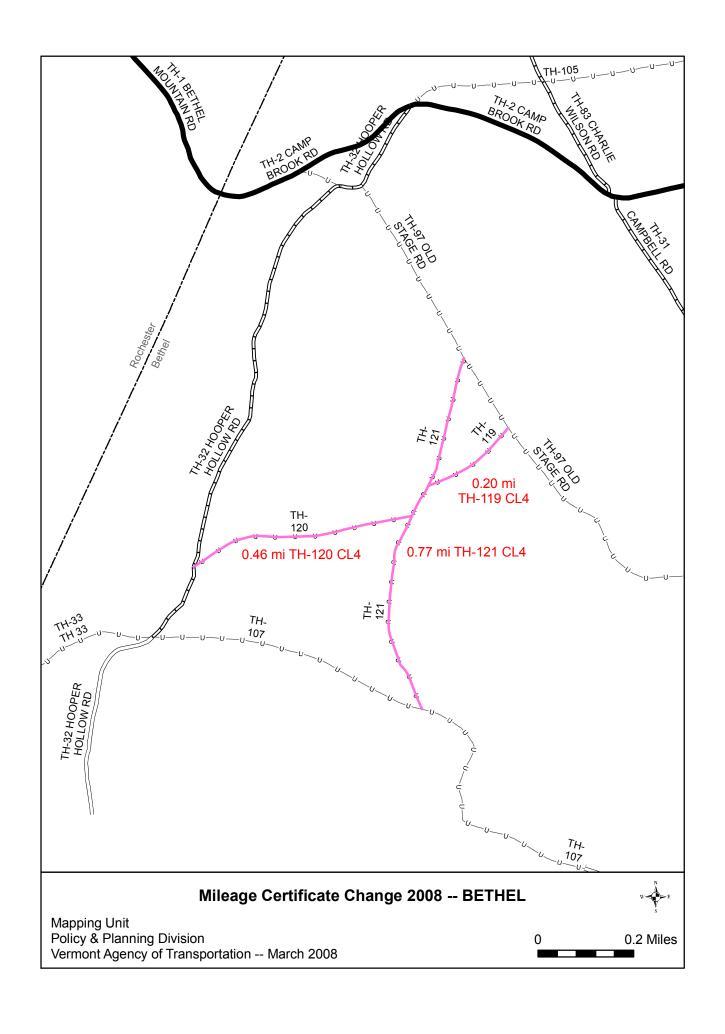


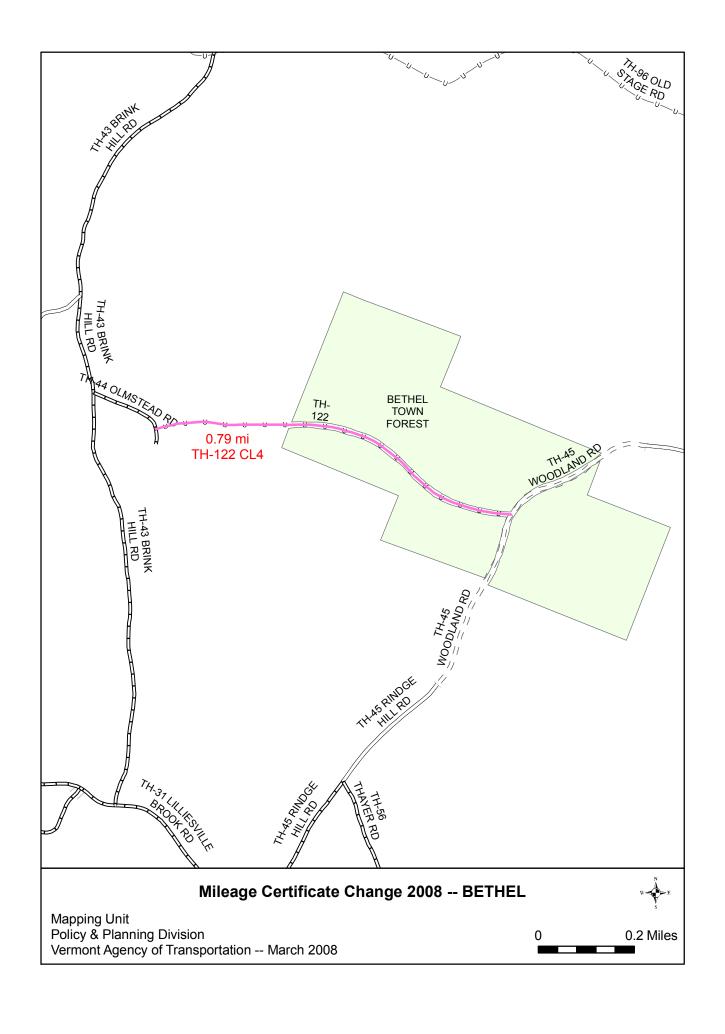


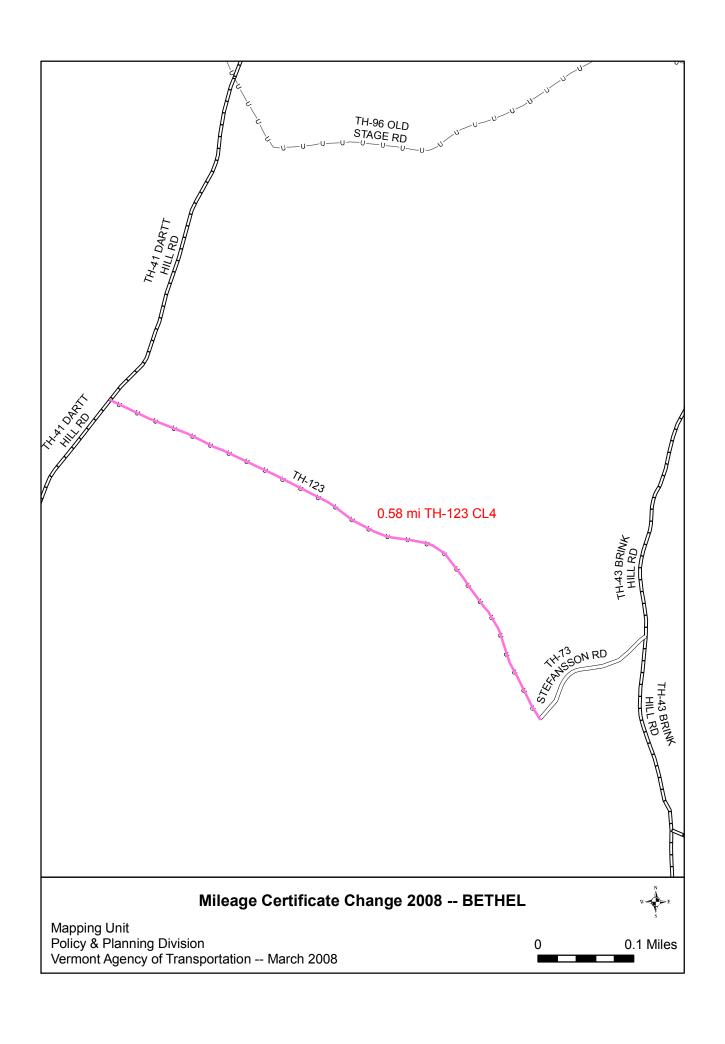


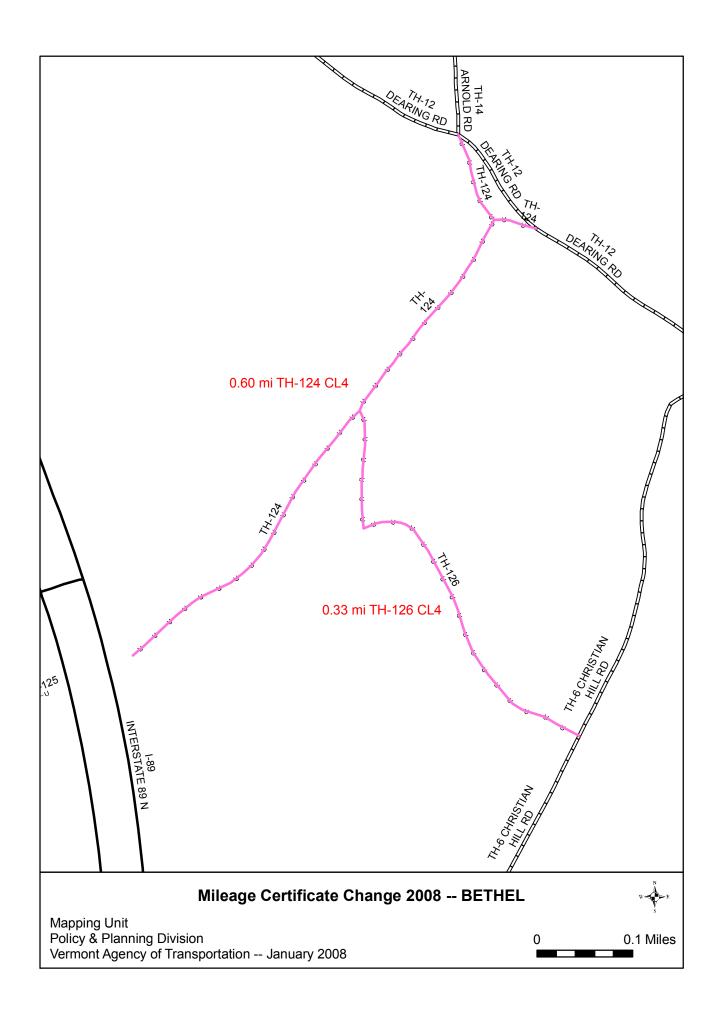


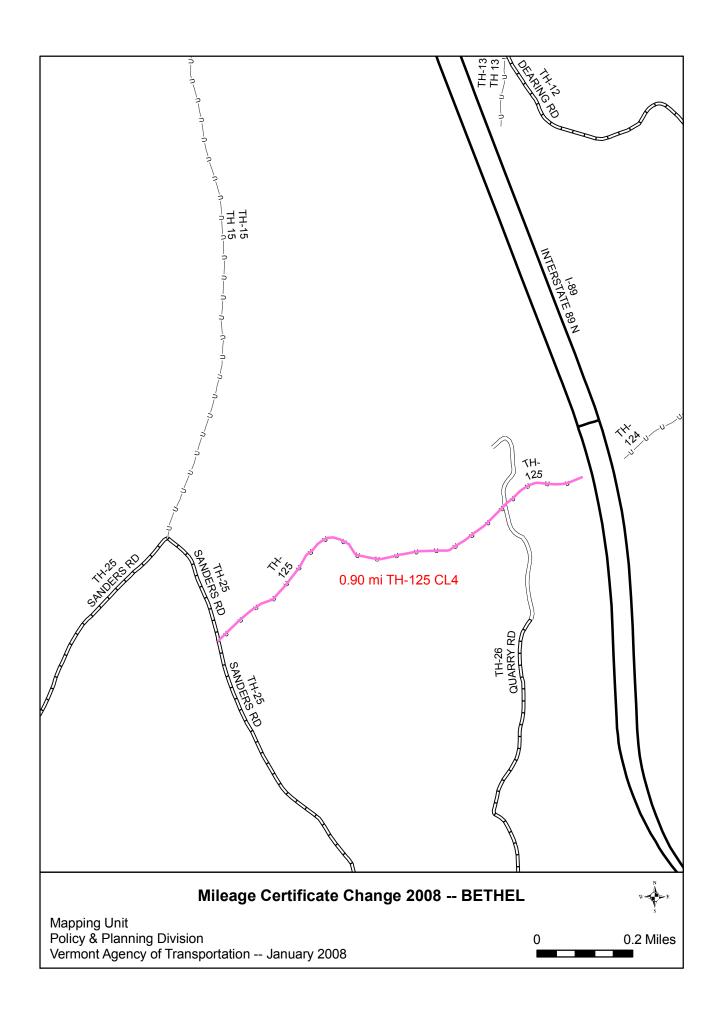












To: Bethel Selectboard FILE

From: Sara Moulton, GIS and Mapping Specialist

Date: 8 February 2008 19 Mar 2008

Subject: Bethel - Summary of 2008 Certificate of Highway Mileage Changes

	Description Number (based on attached minutes)	Tentative Town Highway Number	Submitted Mileage	Error Correction Adjustment (miles)	Adjusted Town Highway Mileage	Mileage per Description Number	
	1 -	TH-108	0.21			0.21	
	2	TH-109	0.21			0.21	
	3	TH-110	0.1			0.13	
		TH-111	0.03			0.15	
	4 ~	TH-112	0.16			0.16	*
	5	TH-113	0.12			0.12	
	6	TH-16	mapped p	ropyly in	2007, Mile	age alreed	y accounted fa.
	7	TH-114	0.22	(0.22	1 da
	*8 *	TH-115	0.14			0.14	
	9	TH-116	0.48			0.48	
,	10	TH-117	0.83		-	0.83	
	11 🗸	TH-118	0.12			0.12	
	12	TH-119	0.20			0.66	
	12	Th-120	0.46		w.	0.00	
	13	TH-121	0.77			0.77	
	14	TH-122	0.28	* +0.51	0.79	1.37	
	17	TH-123	0.58			1.07	*
	15	TH-124	0.60			1.50	
	-	TH-125	0.90			1.00	
	16	TH-126	0.33			0.33	
	Total		6.74	+0.51	7.25	7.25	

 $^{^{\}star}\,$ This mileage amount is for the section of road traveling through the Bethel Municipal Forest.

TH-28 ->



State of Vermont Policy & Planning Division-Mapping Unit

Telen

 $Agency\ of\ Transportation$

1 National Life Drive

Montpelier, VT 05633-5001 http://www.aot.state.vt.us

Telephone: 802-828-2109 Fax: 802-828-2334

Email: sara.moulton@state.vt.us

February 8, 2008

Chair, Selectboard Bethel c/o Town Clerk 134 South Main Street Bethel, VT 05032

Dear Town Clerk and Selectboard:

I have received your Year 2008 Certificate of Highway Mileage. After reviewing the supporting documents, I would like to make an adjustment to the mileage of the section of road between TH-44 and TH-45.

Because of how the Public Lands data layer was drawn on the 2007 town highway map, it appeared that the Agency had already accounted for a public road going through the Bethel Municipal Forest. We hadn't, so the mileage which goes through the Municipal Forest needs to be added.

On the following sheet is a summary of the Class 4 changes submitted with this year's certificate.

If you have any questions, please call me at 802-828-2109 or send e-mail to sara.moulton@state.vt.us

Thank you.

Sincerely,

Sara Moulton

Mapping & GIS Specialist

Bara Moulton



To: Bethel Selectboard

From: Sara Moulton, GIS and Mapping Specialist

Date: 8 February 2008

Subject: Bethel - Summary of 2008 Certificate of Highway Mileage Changes

Description Number (based on attached minutes)	Tentative Town Highway Number	Submitted Mileage	Error Correction Adjustment (miles)	Adjusted Town Highway Mileage	Mileage per Description Number
1	TH-108	0.21	*	*,	0.21
2	TH-109	0.21		- ,	0.21
3	TH-110	0.1			0.13
	TH-111	0.03	,		0.13
4	TH-112	0.16			0.16
5	TH-113	0.12		*	0.12
6	TH-16			*	
7	TH-114	0.22			0.22
.8	TH-115	0.14			0.14
9	TH-116	0.48			0.48
10	TH-117	0.83			0.83
11	TH-118	0.12			0.12
12	TH-119	0.20			0.66
12	Th-120	0.46		~	0.00
13	TH-121	0.77			0.77
14	TH-122	0.28	* +0.51	0.79	1.37
14	TH-123	0.58			1.57
15	TH-124	0.60	,		1.50
10	TH-125	0.90			1.50
16	TH-126	0.33			0.33
Total		6.74	+0.51	7.25	7.25

^{*} This mileage amount is for the section of road traveling through the Bethel Municipal Forest.



Minutes of the January 28, 2008 meeting of the Board of Selectmen.

Present: Neal Fox, Bill Richards, Eric Benson, Delbert Cloud, Geneva Gaiko, John Dutton, Richard Adams, Joe De Freitas, and Mary Anderson for the "Herald of Randolph."

The meeting was called to order at 6:00 PM by Chairman Neal Fox, the Board first reviewing and approving the weekly payroll and payables. The Constable's report of January 20, 2008 was reviewed and placed on file. The minutes of the January 14, 2008 meeting of the Board of Selectmen were approved by motion of Bill Richards, seconded by Eric Benson and unanimously carried.

The Board next reviewed the January 16, 2008 minutes of the Bethel Planning Commission. With respect to the "Emergency Card" which is to be available for distribution to the public for informational/preparedness purposes, the Board members concurred that it appeared to be complete and appropriate; the only suggestion was from Chairman Fox, that a reference date should be added in order to identify it from any subsequent revisions. Motion to approve the card, subject to the reference date being added, was made by Eric Benson, seconded by Bill Richards and unanimously carried.

The minutes of the Development Review Board for October 2 and December 4, 2007 were reviewed and placed on file. It was agreed that Delbert Cloud should discuss the status of the Town's application for a gravel extraction permit on the Placy/Pratt property on Sand Hill Road with legal counsel, and continue to await word from the Act 250 Board before determining a course of action re. securing permits.

The Town Hall Finance Committee minutes of November 29, 2007 were then reviewed and placed on file. The Regional Planning Commission minutes of November 14 and December 12, 2007 were similarly reviewed and filed.

The Board next reviewed the report from the Trustees of Public Funds for the "Cowdrey Fund," as entered on the "Summary of Account of Trustee." By motion of Eric Benson, seconded by Bill Richards and unanimously carried, Chairman Fox was authorized to sign the "Summary of Account of Trustee" and the accompanying "Motion to Allow Account" on behalf of the Board, for submittal to Probate Court.

Several matters pertaining to statutes about class 4 roads, reclassification and discontinuance, were discussed; this was primarily for clarification of statutory provisions and did not require action by the Board.

A January 18, 2008 letter from Kristen Smith was then reviewed and discussed, this being a request for the Board to take up the process of evaluating a portion of the "Rochester Stage Road" for discontinuance. After due discussion, it was agreed that the letter would be taken under advisement and considered further after the Class 4 Road Committee makes it's final report and submits any recommendations.

The Board then reviewed the instructions for filing the annual "Certificate of Highway Mileage" with the Vermont Agency of Transportation. Entries for class 1, 2, and 3 highways were found to be correct as per the previous mileage submittal. Given that certain additional class 4 roads have been evaluated by Town officials and the Class 4 Roads Committee, the Board examined the files thus created and determined that the following class 4 roads were legally existent as of February 2006 and should be submitted to the Vermont Agency of Transportation for inclusion on the official Town Highway Map:

- (1) A road commencing on the southeasterly side of Vermont State Route 107 near the easterly end of River Street bridge, so-called, and running adjacent to the main branch of the White River in a generally southeasterly direction ending within lands owned by the Town of Bethel, this road being commonly known as "Bridge Street."
- (2) A road commencing on the northerly side of Town Highway #78 (Poplar Manor Road, so-called) and running in a northerly direction fording the main branch of the White River and intersecting class 2 Town Highway #5 (Peavine Boulevard) near the site of the "Putnam Cemetery," this road being a part of the so-called "Middlebury Turnpike."
- (3) Town Highway #78 (Poplar Manor Road) is extended at both the easterly and westerly end points to intersect with Vermont State Routes 107 and 12 at each end.
- (4) A road commencing on the easterly side of Town Highway #38 (Watershed Road, so-called) and running in a northeasterly direction to intersect the westerly side of Vermont State Route 12; this end being within Town-owned land commonly known as "Fairview Cemetery."

7H.108 0.21 mi

TH-109 0.21 m.

711 110 - West 0.10 m

1H-111 - (637 0.03 m

TH-112 0.16 mi

- (5) A road commencing on the easterly side of Fish Hill Road, so-called, extending in an easterly direction approximately .12 miles to intersect with Town Highway 11, and being commonly known as a portion of the Benjamin Crane Road.
- (6) A road commencing in East Bethel Village, being an extension of Store Hill Road so-called, running in a generally southerly direction crossing the "Middle Branch of the White River" and intersecting with Vermont State Route 14 just northerly of the Bethel-Royalton Town Line.
- (7) A road commencing on the easterly side of Vermont State Route 14 and running in a generally easterly direction to the Royalton Town Line and being commonly known as "Hidden Glen Road."
- (8) A road commencing on the westerly side of Vermont State Route 12 and running in a northwesterly thence northeasterly direction to again intersect Vermont State Route 12, in the vicinity of the so-called "Midway Diner" property and having originally been a segment of Vermont State Route 12, now relocated.

TH-115 0.14 mi

(9) A road commencing on the westerly side of Town Highway #46 (Sand Hill Road) and running in a generally westerly direction approximately .48 miles to intersect with a purported class 4 Town Highway as yet unmapped, the subject highway being commonly known as the "Welch Pent Road."

71116

(10) Being an extension from the westerly end of class 4 Town Highway #28 running in a westerly and northwesterly direction to intersect with Town Highway #25 (Sanders Road) this being commonly known as "Wilson Hill Road."

7H-/17 0.83 m

(11) A road commencing on the northwesterly side of Vermont State Route 12 and running in a northwesterly direction to intersect with Vermont State Route 107, and being a former alignment of said latter highway.

TH-118 0.12 mi

(12) A road commencing on the southwesterly side of the "Rochester Stage Road" so-called, and running in a southwesterly direction to intersect with Town Highway #32 (Hooper Hollow Road).

TH 120 - 0,46 m

(13) A road commencing at the westerly end of Town Highway #54 (Bryant Road) and running in a northerly direction to intersect with the "Rochester Stage Road."

TH - 121 - 0.77 m:

(14) Being two segments of highway which connect with previously mapped segments of Town Highway, collectively being the "Original Stage Road to Rochester": (a) a road commencing at the presently mapped westerly end of a class 4 road at the westerly edge of the Bethel Town Forest commonly known as the "Quimbly Lot" and running in a westerly direction to intersect Town Highway #44 (Olmstead Road) and (b) commencing at the presently mapped westerly end point of Bethel Town Highway #73 (Stefansson Road) and continuing in a westerly direction to intersect with Town Highway #41 (Dartt Hill Road).

TH-122 0.28 m

7H-123 0,58 mi

(15) A road commencing on the southwesterly side of Town Highway #12.(Dearing Road) and running in a west-southwesterly direction to intersect with Town Highway #25 (Sanders Road) this corridor being bisected by the Interstate 89 corridor, but having been originally a portion of an old road running between Bethel and Randolph Center (Old Road to Randolph Center).

TH125 . 0.60 mi

(16) A road commencing on the northwesterly side of Town Highway #6 (Christian Hill Road) and running in a northwesterly direction to intersect with the "Old Road to Randolph Center," being known as the "Jones' Pent Road," and being laid out two rods in width.

TH: 126 0.33 mi

An "Added Mileage" entry of 6.74 miles of class 4 roads was then made on the "Certificate of Highway Mileage for the year ending February 10, 2008," this being the aggregate additional mileage for the above described roads. The submittal for inclusion of the subject class 4 roads for mapping and the "Certificate of Highway Mileage" was then formally approved by motion of Eric Benson, seconded by Bill Richards and unanimously carried. The Board members then signed the "Certificate" accordingly.

A brief review was made of Town concerns associated with the State's replacement of the River Street Bridge. It was noted that a meeting originally scheduled for January 30, 2008 on this project has been postponed at the request of the State engineers and will be re-scheduled in the near future.

0.27 10.0840,42

= 0,77


A January 17, 2008 transmittal from the Vermont Department of Motor Vehicles was next discussed. Delbert Cloud will file the data re, weight limitations due to wood decks on four Town bridges. Cloud will also separately prepare a list of provisions associated with Town-issued over-weight/over-sized vehicle permits for the Board's review at a forthcoming meeting.

A January 14, 2008 memo from Steven E. Jeffrey, Executive Director of the Vermont League of Cities and Towns, was discussed in consort with a proposed "Resolution" on Vermont Education Finance and Property Tax Reform which had been prepared by the Vermont Coalition of Municipalities. Motion was made by Eric Benson to table the subject "Resolution" request, this motion being seconded by Bill Richards and unanimously carried.

A copy of the final draft of the Warning for the Annual Town Meeting was reviewed and found to be correct and appropriate for posting, and publishing in the Annual Town Report.

The following communications were reviewed and placed on file: (1) a January 24, 2008 notice of grant award from the Vermont Department of Homeland Security in the amount of \$13,341.00 for Fire Department communication equipment, (2) a December 26, 2007 letter from the Composting Association of Vermont, (3) notice from the Vermont League of Cities and Towns re. the annual "Local Government Day" in the Legislature, (4) the January 2008 newsletter of the regional planning commission, and (5) a January 22, 2008 letter from the Vermont Division of Historic Preservation confirming that the National Register nomination for Old Christ Church has been submitted to the National Park Service.

With no further business to attend, the motion to adjourn was made by Eric Benson at 9:25 PM, this being seconded by Bill Richards and unanimously carried.



Town of Bethel, Vermont

Incorporated
1779

OFFICE OF THE TOWN MANAGER

134 South Main Street Bethel, Vermont 05032 Tel 802/234-9340 Fax 802/234-6840

Agency of Transportation

FEB - 5 2008

Policy & Pisnning Division

February 4, 2008

Sara Moulton Mapping & GIS Specialist Policy & Planning Division – Mapping Unit One National Life Drive, Drawer 33 Montpelier, VT 05633-5001

RE: Certificate of Highway Mileage

Dear Ms. Moulton:

The following is enclosed with regard to Bethel's filing of the Certificate of Highway Mileage:

- Certificate of Highway Mileage signed by the Board of Selectmen and the Town Clerk.
- A copy of the January 28, 2008 meeting minutes of the Board of Selectmen approving the addition of class 4 highways to the Certificate of Highway Mileage with a description of each highway to be added. These highways were legally established prior to February 10, 2006.
- Copies of various sections of our current highway map with the additional class 4 highways highlighted in yellow.
- A Tax Map Sheet Index provided by Cartographic Technologies with the additional class 4 highways highlighted in red ink.

In addition to the sections of class 4 highway being submitted with this certificate, please note that the Selectboard also approved additional segments which currently appear on the highway map, but did not appear on our previous copy. These segments are highlighted in pink.

Please call me at (802) 234-9340 if you have any questions regarding the enclosed information.

Truly yours,

Delbert Cloud/ Town Manager

Enclosures

Minutes of the January 28, 2008 meeting of the Board of Selectmen.

Present: Neal Fox, Bill Richards, Eric Benson, Delbert Cloud, Geneva Gaiko, John Dutton, Richard Adams, Joe De Freitas, and Mary Anderson for the "Herald of Randolph."

The meeting was called to order at 6:00 PM by Chairman Neal Fox, the Board first reviewing and approving the weekly payroll and payables. The Constable's report of January 20, 2008 was reviewed and placed on file. The minutes of the January 14, 2008 meeting of the Board of Selectmen were approved by motion of Bill Richards, seconded by Eric Benson and unanimously carried.

The Board next reviewed the January 16, 2008 minutes of the Bethel Planning Commission. With respect to the "Emergency Card" which is to be available for distribution to the public for informational/ preparedness purposes, the Board members concurred that it appeared to be complete and appropriate; the only suggestion was from Chairman Fox, that a reference date should be added in order to identify it from any subsequent revisions. Motion to approve the card, subject to the reference date being added, was made by Eric Benson, seconded by Bill Richards and unanimously carried.

The minutes of the Development Review Board for October 2 and December 4, 2007 were reviewed and placed on file. It was agreed that Delbert Cloud should discuss the status of the Town's application for a gravel extraction permit on the Placy/Pratt property on Sand Hill Road with legal counsel, and continue to await word from the Act 250 Board before determining a course of action re. securing permits.

The Town Hall Finance Committee minutes of November 29, 2007 were then reviewed and placed on file. The Regional Planning Commission minutes of November 14 and December 12, 2007 were similarly reviewed and filed.

The Board next reviewed the report from the Trustees of Public Funds for the "Cowdrey Fund," as entered on the "Summary of Account of Trustee." By motion of Eric Benson, seconded by Bill Richards and unanimously carried, Chairman Fox was authorized to sign the "Summary of Account of Trustee" and the accompanying "Motion to Allow Account" on behalf of the Board, for submittal to Probate Court.

Several matters pertaining to statutes about class 4 roads, reclassification and discontinuance, were discussed; this was primarily for clarification of statutory provisions and did not require action by the Board.

A January 18, 2008 letter from Kristen Smith was then reviewed and discussed, this being a request for the Board to take up the process of evaluating a portion of the "Rochester Stage Road" for discontinuance. After due discussion, it was agreed that the letter would be taken under advisement and considered further after the Class 4 Road Committee makes it's final report and submits any recommendations.

The Board then reviewed the instructions for filing the annual "Certificate of Highway Mileage" with the Vermont Agency of Transportation. Entries for class 1, 2, and 3 highways were found to be correct as per the previous mileage submittal. Given that certain additional class 4 roads have been evaluated by Town officials and the Class 4 Roads Committee, the Board examined the files thus created and determined that the following class 4 roads were legally existent as of February 2006 and should be submitted to the Vermont Agency of Transportation for inclusion on the official Town Highway Map:

- (1) A road commencing on the southeasterly side of Vermont State Route 107 near the easterly end of River Street bridge, so-called, and running adjacent to the main branch of the White River in a generally southeasterly direction ending within lands owned by the Town of Bethel, this road being commonly known as "Bridge Street."
- (2) A road commencing on the northerly side of Town Highway #78 (Poplar Manor Road, so-called) and running in a northerly direction fording the main branch of the White River and intersecting class 2 Town Highway #5 (Peavine Boulevard) near the site of the "Putnam Cemetery," this road being a part of the so-called "Middlebury Turnpike."
- (3) Town Highway #78 (Poplar Manor Road) is extended at both the easterly and westerly end points to intersect with Vermont State Routes 107 and 12 at each end.
- (4) A road commencing on the easterly side of Town Highway #38 (Watershed Road, so-called) and running in a northeasterly direction to intersect the westerly side of Vermont State Route 12, this end being within Town-owned land commonly known as "Fairview Cemetery."

TH-108 0.21 mi

TH-109 0.21 mi

TH-110 - West 0.10 mi TH-111 - cast 0.03 mi

TH-112 0.16 mi

- (5) A road commencing on the easterly side of Fish Hill Road, so-called, extending in an easterly direction approximately .12 miles to intersect with Town Highway 11, and being commonly known as a portion of the Benjamin Crane Road.
- (6) A road commencing in East Bethel Village, being an extension of Store Hill Road so-called, running in a generally southerly direction crossing the "Middle Branch of the White River" and intersecting with Vermont State Route 14 just northerly of the Bethel-Royalton Town Line.
- (7) A road commencing on the easterly side of Vermont State Route 14 and running in a generally easterly direction to the Royalton Town Line and being commonly known as "Hidden Glen Road."
- (8) A road commencing on the westerly side of Vermont State Route 12 and running in a northwesterly thence northeasterly direction to again intersect Vermont State Route 12, in the vicinity of the so-called "Midway Diner" property and having originally been a segment of Vermont State Route 12, now relocated.
- (9) A road commencing on the westerly side of Town Highway #46 (Sand Hill Road) and running in a generally westerly direction approximately .48 miles to intersect with a purported class 4 Town Highway as yet unmapped, the subject highway being commonly known as the "Welch Pent Road."
- (10) Being an extension from the westerly end of class 4 Town Highway #28 running in a westerly and northwesterly direction to intersect with Town Highway #25 (Sanders Road) this being commonly known as "Wilson Hill Road."
- (11) A road commencing on the northwesterly side of Vermont State Route 12 and running in a northwesterly direction to intersect with Vermont State Route 107, and being a former alignment of said latter highway.
- (12) A road commencing on the southwesterly side of the "Rochester Stage Road" so-called, and running in a southwesterly direction to intersect with Town Highway #32 (Hooper Hollow Road).

ad).
TH 120 — 0, 46 m.

(13) A road commencing at the westerly end of Town Highway #54 (Bryant Road) and running in a northerly direction to intersect with the "Rochester Stage Road."

TH-121 - 0.77 mi

(14) Being two segments of highway which connect with previously mapped segments of Town Highway, collectively being the "Original Stage Road to Rochester": (a) a road commencing at the presently mapped westerly end of a class 4 road at the westerly edge of the Bethel Town Forest commonly known as the "Quimbly Lot" and running in a westerly direction to intersect Town Highway #44 (Olmstead Road) and (b) commencing at the presently mapped westerly end point of Bethel Town Highway #73 (Stefansson Road) and continuing in a westerly direction to intersect with Town Highway #41 (Dartt Hill Road).

f 7H-123 0,58 mi

(15) A road commencing on the southwesterly side of Town Highway #12 (Dearing Road) and running in a west-southwesterly direction to intersect with Town Highway #25 (Sanders Road) this corridor being bisected by the Interstate 89 corridor, but having been originally a portion of an old road running between Bethel and Randolph Center (Old Road to Randolph Center).

7H-124 0,60 MI

(16) A road commencing on the northwesterly side of Town Highway #6 (Christian Hill Road) and running in a northwesterly direction to intersect with the "Old Road to Randolph Center," being known as the "Jones' Pent Road," and being laid out two rods in width.

TH-126 0.33 mi

An "Added Mileage" entry of 6.74 miles of class 4 roads was then made on the "Certificate of Highway Mileage for the year ending February 10, 2008," this being the aggregate additional mileage for the above described roads. The submittal for inclusion of the subject class 4 roads for mapping and the "Certificate of Highway Mileage" was then formally approved by motion of Eric Benson, seconded by Bill Richards and unanimously carried. The Board members then signed the "Certificate" accordingly.

A brief review was made of Town concerns associated with the State's replacement of the River Street Bridge. It was noted that a meeting originally scheduled for January 30, 2008 on this project has been postponed at the request of the State engineers and will be re-scheduled in the near future.

¥ 7H-28 -1

0.27 + 0.03 + 0.42 = 0.77

A January 17, 2008 transmittal from the Vermont Department of Motor Vehicles was next discussed. Delbert Cloud will file the data re. weight limitations due to wood decks on four Town bridges. Cloud will also separately prepare a list of provisions associated with Town-issued over-weight/over-sized vehicle permits for the Board's review at a forthcoming meeting.

A January 14, 2008 memo from Steven E. Jeffrey, Executive Director of the Vermont League of Cities and Towns, was discussed in consort with a proposed "Resolution" on Vermont Education Finance and Property Tax Reform which had been prepared by the Vermont Coalition of Municipalities. Motion was made by Eric Benson to table the subject "Resolution" request, this motion being seconded by Bill Richards and unanimously carried.

A copy of the final draft of the Warning for the Annual Town Meeting was reviewed and found to be correct and appropriate for posting, and publishing in the Annual Town Report.

The following communications were reviewed and placed on file: (1) a January 24, 2008 notice of grant award from the Vermont Department of Homeland Security in the amount of \$13,341.00 for Fire Department communication equipment, (2) a December 26, 2007 letter from the Composting Association of Vermont, (3) notice from the Vermont League of Cities and Towns re. the annual "Local Government Day" in the Legislature, (4) the January 2008 newsletter of the regional planning commission, and (5) a January 22, 2008 letter from the Vermont Division of Historic Preservation confirming that the National Register nomination for Old Christ Church has been submitted to the National Park Service.

With no further business to attend, the motion to adjourn was made by Eric Benson at 9:25 PM, this being seconded by Bill Richards and unanimously carried.

Neal Fox	
Bill Richards	
Eric Benson	

Moulton, Sara

From:

Croft, Johnathan

Sent:

Friday, March 30, 2007 1:38 PM

To:

Moulton, Sara

Subject:

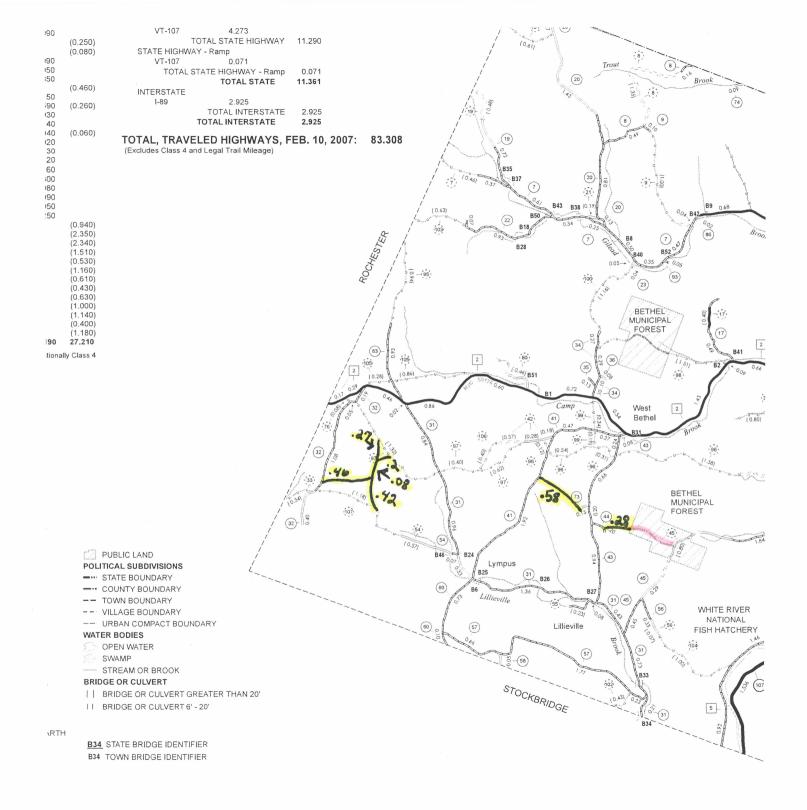
Bethel ROW generated centerlines

Sara,

The Bethel rights of way have been collapsed into single centerlines and can be found in the following layer –

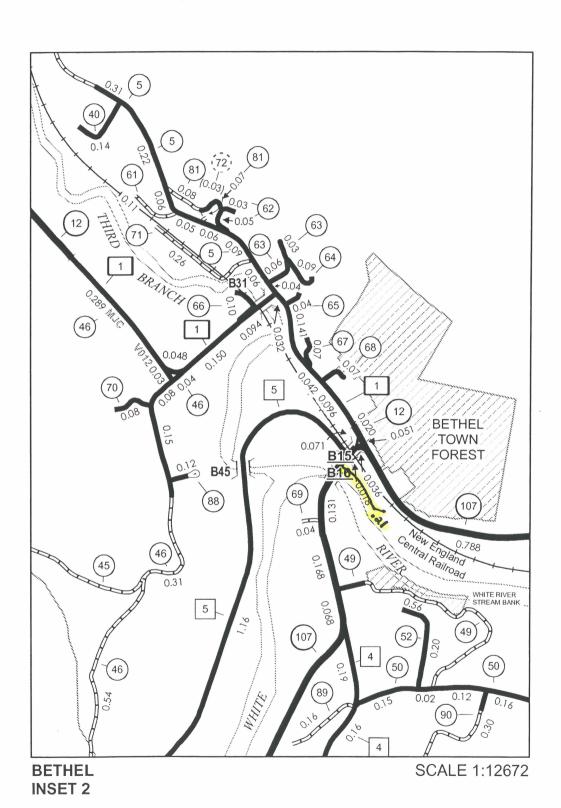
V:\Projects\Shared\Mapping\HighwayMappingSystem\HMS_Geodatabases \HighwayUpdates.mdb NewAlignments BethelRightsOfWay_SingleLine

Johnathan



BETHEL, WINDSOR COUNTY - 2007

496,000



18)

1 Miles

•

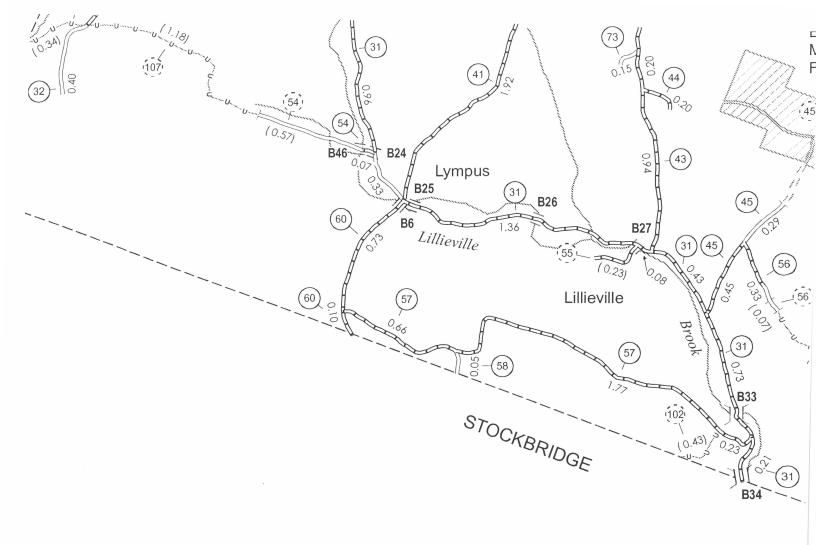
0.25

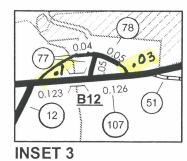
156,000

West side 101 (10Wh) wheeting Records (Vol. 4 Bethel. Vermont A.S. Steenny A. A. Brooks. W. H. Creamer. Jon, - FOR your records P. M. O. Conque David Torm. i and remove from Honry M. Da Town of Bethel C. H. Rood, my that postion Duy Wilson What Allen & of the Orhite River change the limit the contristed Daul Gay. "Bridge Street" G. Sargent River Pridge N. M. Baron 96. Graham S. C. Dunkar S.M. Greene, D. T. Dyk S. Mr. Washburn Moses Ch . H. Walds Ed. Kittred Harry 1. Mr. A Moody, ONE. Presi A.A. Books, May 31 20, a.L. Steams in the fores ame 22h tu Limits of clear for in to lay ou Stintence said Stur the Tom they Could on lectmen. Said Sty and the 15.1893 Red. pely 12th, 1893, all parties interested met and the Jm Clerka. Derry made (which is appended and the Epphraises appround the damage to oaid Stirotevant at #200 Which was paid the same clay nont. Tethet July 100, 1893. in Torm of Mattimer } Selectmen Deletment ed a road Inglimon in the meadon of coul meadon Commercing on highway as the Exotorty gate pax Leasite the Hastorell that Storich & role. Eastert from the southern Corner (approportion) I the abutment of Whate River Bridge Clusterty Enel) There So. 29°E. 26 Relo cheave 1893.

West side 101 (Marting Records (VOI. 4 123 Bethel Vermont M. V. Hastwell. A.S. Steamo. M. H. Creamer. A. A. Brooks. R. M. morse. Com might. P. M. O. Congrell. Daid Torm. Honry M. Davis. 10. H. Rood, Quy Wilson, C. Or. Red. 1. D. Wheeler and remove from OG. On. Miller Alden E. Justalls. my that postion AM. marsh. E. E. Wallace & or the Orhite River M.G. Safford, ORSnynn. O. P. Sham G. E. Graham. F. L. Martin, lofor Allen. change the limit Daul Gay. the south mestery 6. Fr. Haisington. River Pridge G. Sargent W. A Dunham Geo. W. Comball N. M. Barout S. C. Dunkam. G. Graham. apri H. Gilmore la Dunham. (Importer). D. T. Dyke Amos Leviett. S.M. Greene, S. Mr. Washburn M. M. Kendall, G. N. Emery. Mosen Chase. J. D. Hebbard 1. H. Walds, Ausel Burlank Ed. Kittnolge, WE. Preston. S.M. Clough Mr. A Moody, Roll Hable. A. A. Boorles, a.L. Steams May 31 1893, me mit on the ground Called for in the foregoing petition and adjourned to June 22 fine 22 2 met as per adjournment and decided tu Simils of clear for in to lay out a highway between the house of Edmin Stortenent and the River, and agreed with said Sturtement that he should select on Orcan and the Torm another to asset the damage and if they could not agree to select a third. Said Stirtement selected M. On. Whepple of Royaltone lectmen. and the Selictmen, M3. Vial of Randolph. 15.1893 . Red. pely 122, 1693, all parties interested onet and the Jm Clerka. perray made (which is appended) and the Epiporaises appround the damage to oail Stirotevant at # 2:00 Which was paid the same clay niont. Bethet July 120, 1893. a Tom of Deliationen He Lattimer & Selectmena ed a road Inglimony in the meadon of said meachon Commercing on highway as the Exotate gate pax Lasite the Hastonell that Stornes 3 rolo. Easterly from the southerty Corner (approportion) I the abutment of Whate River Bridge Clusterly Enel) Theree So. 29°E. 26 Rolo - chemic 1893.

So. 25° 2. 6 rds. - thence iv. 28° €. 10 rds. 9 lks. - thence So. 22° €. 10 gclo. 11 lko. - thence Sv. 520 E. 6 nds. 20 lks. to laine of M. H Hostmill meadow. thend So. 38° 2/Gords, 12 lks, to a point chiefly Opposite the So. Easterly Corners (new House own her shected by M. DV. Brantwell. The above to be the Easterly vide of road, and the Road to be I note Mide Malames Surveyor. Bethel Form Clerks Office July 120 1893. Read for Record at 4 am, and Recombed auth mr. Holand. Tom (lesky State of Vermont. sept. of Froheris & Same John or. Titamb, Rutland. \ Fial and Game Conjo. Chro C Harreny Waterbury, Know all men by these Irenents. That are John M. Tikomle and Chat. Co. Warren. Fish and Game Commissioners of the State of Vermont do, by Viotue of the authority vested in one by the Legislature & said tato. hereby constitute and appoint An. C. Savage resident in the Torm of Bethet in the Country of (Windoor a Frish Derect Game Warden, Within and for the State of Vermont To held office for the period snaling on the first remorked Fail (hot but duly observe and perform the duties of said office according to lan. Dated this 11th day of march, 1893 John S. Diteomb & Fish & Young le. C. Warren Comuniones Bettel Tom Clerk's Office Marile. 1895. Rend, and Recorded attle Umpholorms Toom Clerk.





SCALE 1:12672

0.2 Miles 0.1

Vermont State Plane Coordinate System North American Datum of 1983 SPCS_Zone_Identifier: 4400 Geodetic Reference System 80 4,000-meter grid, Easting - Northing

480,000

484,000

