District2CERTIFICATE OF HIGHWAY MILEAGECertcode1320-0YEAR ENDING FEBRUARY 10, 2018

Fill out form, make and file copy with the Town Clerk, and mail ORIGINAL, before February 20, 2018 to: Vermont Agency of Transportation, Division of Policy, Planning and Intermodal Development, Mapping Section One National Life Drive, Montpelier, VT 05633.

County

We, the members of the legislative body of WESTMINSTER in WINDHAM

on an oath state that the mileage of highways, according to Vermont Statutes Annotated, Title 19, Section 305, added 1985, is as follows:

Town Highways	Previous Mileage	Added Mileage	Subtracted Mileage	Total	Scenic Highways
Class 1	0.000				0.000
Class 2	20.650				0.000
Class 3	49.09				0.000
State Highway	18.586				0.000
Total	88.326			505,000 <u></u>	0.000
Class I Lane	0.000	· · · · · · · · · · · · · · · · · · ·			
* Class 4	.11.60				0.000
* Legal Trail	2.91				

* Mileage for Class 1 Lane, Class 4, and Legal Trail classifications are NOT included in total.

PART II - INFORMATION AND DESCRIPTION OF CHANGES SHOWN ABOVE.

1. NEW HIGHWAYS: Please attach Selectmen's "Certificate of Completion and Opening".

2. DISCONTINUED: Please attach SIGNED copy of proceedings (minutes of meeting).

3. RECLASSIFIED/REMEASURED: Please attach SIGNED copy of proceedings (minutes of meeting).

4. SCENIC HIGHWAYS: Please attach a copy of order designating/discontinuing Scenic Highways.

IF THERE ARE NO CHANGES IN	MILEAGE: Check box	and sign below. []	
PART III - SIGNATURES - PL. Selectmen/ Aldermen/ Trustees S	1.10	Chin all	Sugfal
T/C/V Clerk Signature: Please sign ORIGINAL and return	Maney Buger Doco it for Transportation sign	<u>Lafell</u> Date File ature.	1: 2/1/18
AGENCY OF TRANSPORTAT	ION APPROVAL: S	Signed copy will be returned	to T/C/V Clerk.
APPROVED:	tive, Agency of Transport	DATE:	2/5/2018

Received FEB 05 2018

Vermont Statutes Annotated

Policy, Planning & Intermodal Development Division 19 V.S.A. § 305. Measurement and inspection

JAN 29 2018

Received

Policy, Planning & Intermodal Development Division

§ 305. Measurement and inspection

(a) After reasonable notice to the selectboard, a representative of the agency may measure and inspect the class 1, 2, and 3 town highways in each town to verify the accuracy of the records on file with the agency. Upon request, the selectboard or their designee shall be permitted to accompany the representative of the agency during the measurement and inspection. The agency shall notify the town when any highway, or portion of a highway, does not meet the standards for its assigned class. If the town fails, within one year, to restore the highway or portion of the highway to the accepted standard, or to reclassify, or to discontinue, or develop an acceptable schedule for restoring to the accepted standards, the agency for purposes of apportionment under section 306 of this title shall deduct the affected mileage from that assigned to the town for the particular class of the road in question.

(b) Annually, on or before February 10, the selectboard shall file with the town clerk a sworn statement of the description and measurements of all class 1, 2, 3, and 4 town highways and trails then in existence, including any special designation such as a throughway or scenic highway. When class 1, 2, 3, or 4 town highways, trails, or unidentified corridors are accepted, discontinued, or reclassified, a copy of the proceedings shall be filed in the town clerk's office and a copy shall be forwarded to the agency.

(c) All class 1, 2, 3, and 4 town highways and trails shall appear on the town highway maps by July 1, 2015.

(d) At least 45 days prior to first including a town highway or trail that is not clearly observable by physical evidence of its use as a highway or trail and that is legally established prior to February 10, 2006 in the sworn statement required under subsection (b) of this section, the legislative body of the municipality shall provide written notice and an opportunity to be heard at a duly warned meeting of the legislative body to persons owning lands through which a highway or trail passes or abuts.

(e) The agency shall not accept any change in mileage until the records required to be filed in the town clerk's office by this section are received by the agency. A request by a municipality to the agency for a change in mileage shall include a description of the affected highway or trail, a copy of any surveys of the affected highway or trail, minutes of meetings at which the legislative body took action with respect to the changes, and a current town highway map with the requested deletions and additions sketched on it. A survey shall not be required for class 4 town highways that are legally established prior to February 10, 2006. All records filed with the agency are subject to verification in accordance with subsection (a) of this section.

(f) The selectboard of any town who are aggrieved by a finding of the agency concerning the measurement, description, or classification of a town highway may appeal to the transportation board by filing a notice of appeal with the executive secretary of the transportation board.

(g) The agency shall provide each town with a map of all of the highways in that town together with the mileage of each class 1, 2, 3, and 4 highway, as well as each trail, and such other information as the agency deems appropriate.

Excerpt of 19 V.S.A. § 305 - Measurement and inspection from Vermont Statutes Online located at – https://legislature.vermont.gov/statutes/section/19/003/00305

December 2017

District2CERTIFICATE OF HIGHWAY MILEAGECertcode1320-0YEAR ENDING FEBRUARY 10, 2018

Fill out form, make and file copy with the Town Clerk, and mall ORIGINAL, before February 20, 2018 to: Vermont Agency of Transportation, Division of Policy, Planning and Intermodal Development, Mapping Section One National Life Drive, Montpelier, VT 05633.

We, the members of the legislative body of WESTMINSTER

in WINDHAM County

on an oath state that the mileage of highways, according to Vermont Statutes Annotated, Title 19, Section 305, added 1985, is as follows:

PART I - CHANGES TOTALS - Please fill in and calculate totals.

Town Highways	Previous Mileage	Added Mileage	Subtracted Mileage	Total	Scenic Highways
Class 1	0.000		****************************		0.000
Class 2	20.650	· · ·			0.000
Class 3	49.09	· · · · · · · · · · ·	·	<u> </u>	0.000
State Highway	18.586	· ·		· · · ·	0.000
Total	88.326				0.000
Class I Lane	0.000				
* Class 4	.11.60			·····	0.000
* Legal Trail	2.91				······································

* Mileage for Class 1 Lane, Class 4, and Legal Trail classifications are NOT included in total.

PART II - INFORMATION AND DESCRIPTION OF CHANGES SHOWN ABOVE.

1. NEW HIGHWAYS: Please attach Selectmen's "Certificate of Completion and Opening".

2. DISCONTINUED: Please attach SIGNED copy of proceedings (minutes of meeting).

3. RECLASSIFIED/REMEASURED: Please attach SIGNED copy of proceedings (minutes of meeting).

4. SCENIC HIGHWAYS: Please attach a copy of order designating/discontinuing Scenic Highways.

 IF THERE ARE NO CHANGES IN MILEAGE: Check box and sign below. []

 PART III - SIGNATURES - PLEASE SIGN.

 Selectmen/ Aldermen/ Trustees Signatures:

 W Beile Cheil Topley (Outloop)

 Joint Colspan="2">Outloop

 T/C/V Clerk Signature:

 Date Filed: March 30, 2013

 Please sign ORIGINAL and return it for Transportation signature.

 AGENCY OF TRANSPORTATION APPROVAL:

 Signed copy will be returned to T/C/V Clerk.

 APPROVED:

 MARE: UP Clerk

 March 30, 2013

 Date Filed: March 30, 2013

 Please sign ORIGINAL and return it for Transportation signature.

 AGENCY OF TRANSPORTATION APPROVAL:

 Signed copy will be returned to T/C/V Clerk.

 APPROVED:

 MATE: UP Clerk

 MATE: UP Clerk

Vermont Statutes Annotated

APR 0.2 2018

Received

19 V.S.A. § 305. Measurement and inspection Policy. Planning & Intermodal Development Division

§ 305. Measurement and inspection

(a) After reasonable notice to the selectboard, a representative of the agency may measure and inspect the class 1, 2, and 3 town highways in each town to verify the accuracy of the records on file with the agency. Upon request, the selectboard or their designee shall be permitted to accompany the representative of the agency during the measurement and inspection. The agency shall notify the town when any highway, or portion of a highway, does not meet the standards for its assigned class. If the town fails, within one year, to restore the highway or portion of the highway to the accepted standard, or to reclassify, or to discontinue, or develop an acceptable schedule for restoring to the accepted standards, the agency for purposes of apportionment under section 306 of this title shall deduct the affected mileage from that assigned to the town for the particular class of the road in question.

(b) Annually, on or before February 10, the selectboard shall file with the town clerk a sworn statement of the description and measurements of all class 1, 2, 3, and 4 town highways and trails then in existence, including any special designation such as a throughway or scenic highway. When class 1, 2, 3, or 4 town highways, trails, or unidentified corridors are accepted, discontinued, or reclassified, a copy of the proceedings shall be filed in the town clerk's office and a copy shall be forwarded to the agency.

(c) All class 1, 2, 3, and 4 town highways and trails shall appear on the town highway maps by July 1, 2015.

(d) At least 45 days prior to first including a town highway or trail that is not clearly observable by physical evidence of its use as a highway or trail and that is legally established prior to February 10, 2006 in the sworn statement required under subsection (b) of this section, the legislative body of the municipality shall provide written notice and an opportunity to be heard at a duly warned meeting of the legislative body to persons owning lands through which a highway or trail passes or abuts.

(e) The agency shall not accept any change in mileage until the records required to be filed in the town clerk's office by this section are received by the agency. A request by a municipality to the agency for a change in mileage shall include a description of the affected highway or trail, a copy of any surveys of the affected highway or trail, minutes of meetings at which the legislative body took action with respect to the changes, and a current town highway map with the requested deletions and additions sketched on it. A survey shall not be required for class 4 town highways that are legally established prior to February 10, 2006. All records filed with the agency are subject to verification in accordance with subsection (a) of this section.

(f) The selectboard of any town who are aggrieved by a finding of the agency concerning the measurement, description, or classification of a town highway may appeal to the transportation board by filing a notice of appeal with the executive secretary of the transportation board.

(g) The agency shall provide each town with a map of all of the highways in that town together with the mileage of each class 1, 2, 3, and 4 highway, as well as each trail, and such other information as the agency deems appropriate.

Excerpt of 19 V.S.A. § 305 - Measurement and inspection from Vermont Statutes Online located at – https://legislature.vermont.gov/statutes/section/19/003/00305

December 2017



State of Vermont Division of Policy, Planning and Intermodal Development - Mapping Section 1 National Life Drive Montpelier, VT 05633-5001 http://vtrans.vermont.gov/

Agency of Transportation

1320

Telephone: 802-828-2600 Fax: 802-828-2334 Email: johnathan.croft@vermont.gov

November 15, 2017

Sheldon Beebee, Selectboard Chair Town of Westminster, c/o Town Clerk PO Box 147 Westminster, VT 05158

Dear Mr. Beebee,

I am seeking clarification about the status and alignment of a portion of Class 4 TH-53 (Cox Rd). Currently, TH-53 consists of a 0.06-mile Class 3 section, and a 0.59mile Class 4 section. The Class 4 section is differentiated on the town highway map as having a graded earth portion (0.21-mile) and an untraveled portion (0.38-mile). In looking at the parcel data for Westminster, the graded earth portion is within the "Road" parcel type.

Here are the specific questions we have about the untraveled portion of Class 4 TH-53:

- Is it still Class 4 untraveled or has it been discontinued?

- What is its alignment and mileage?

Prior to the construction of I-91, TH-53 connected US-5 and Class 2 TH-4, but in the 1960's, the building of I-91 altered the road and created a dead-end TH-53. Up until 1974 when the current highway classification system was enacted, most of the highway was classified as "untraveled" and its mileage was not recorded on the town highway map.

In 1974, the untraveled portion was classified as Class 4 with the creation of the current classification system and assigned a mileage of 0.59 miles. When we compare this mileage against current conditions, it appears that there was too much mileage assigned. If our understanding of the alignment and location are correct, there would only be 0.47 miles of Class 4 TH-53 (0.21 travelable and 0.26 untraveled portion).

I seek clarification from the Westminster Selectboard regarding the classification and alignment of the western portion of TH-53, and seek any information you may have to clarify the location and length of the class 4 section of this highway.

Please find attached a map that provides the alignment that we currently have mapped, with the Westminster parcels to add some context.

Please feel free to contact me with any questions or comments regarding these changes, or mapping in general.

Sincerely,

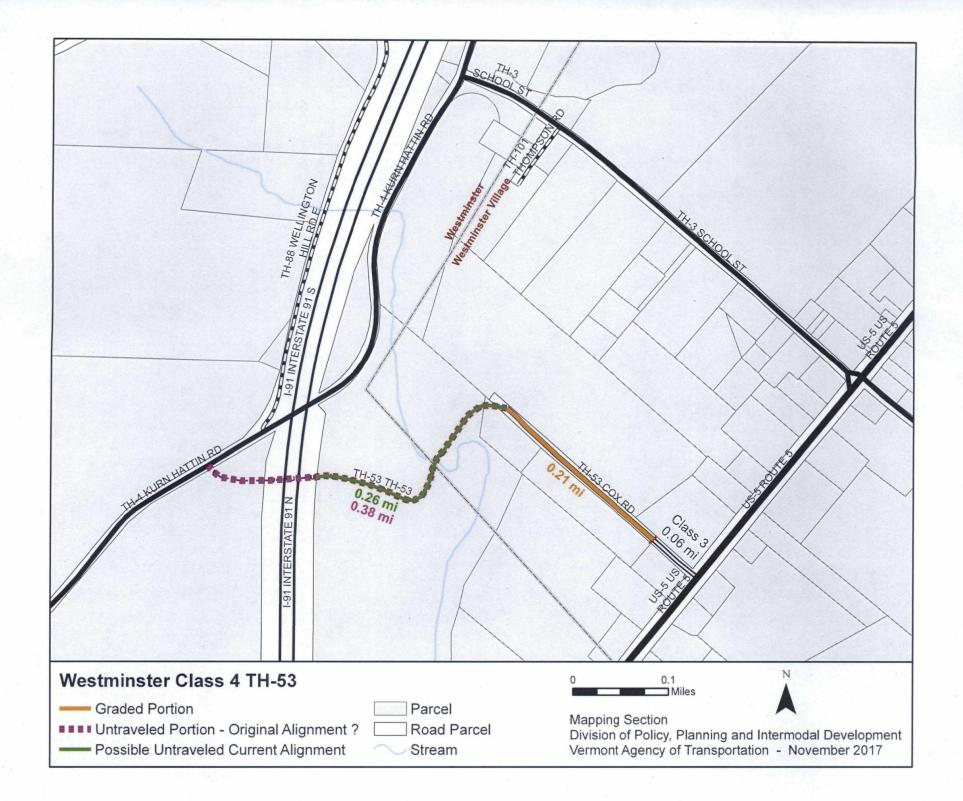
Johnathan Croft VTrans Mapping Section Chief

JFC/sem

Enclosures

cc: Tammy Ellis – District Transportation Administrator – District 2 Marc Pickering – District Project Manager – District 2 Jeff Nugent – GIS Planner, Windham Regional Commission

oossible mileage change produce map



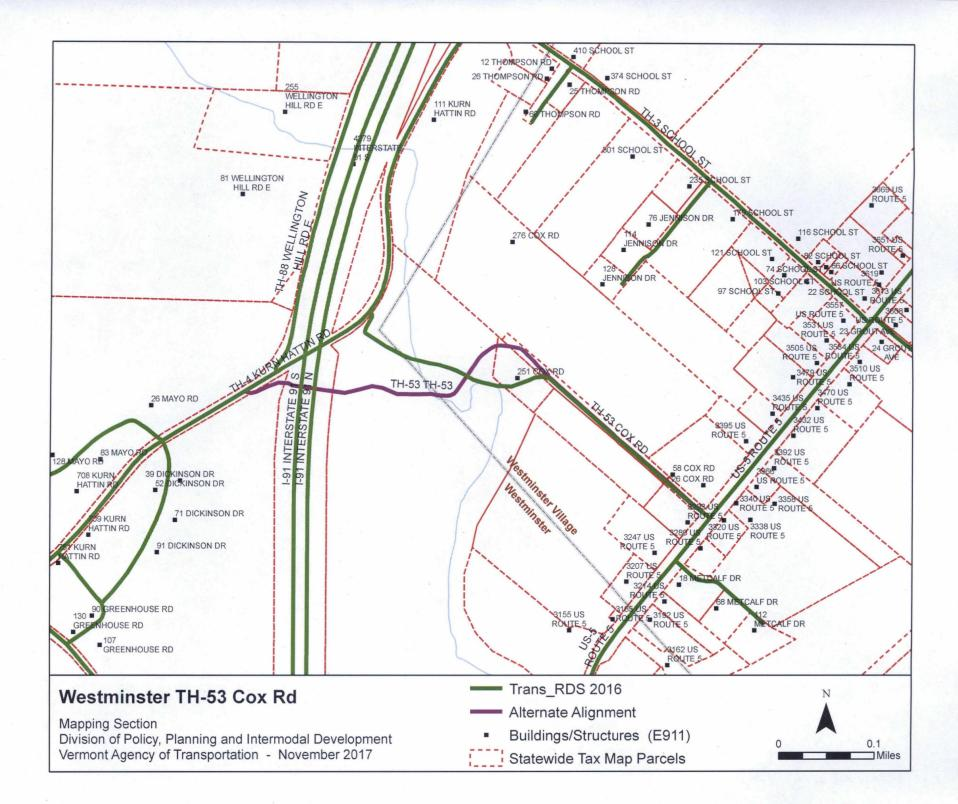
Moulton, Sara

From: Sent: To: Subject: Attachments: Moulton, Sara Tuesday, November 14, 2017 2:35 PM 'Jeff Nugent' Westminster TH-53 Cox Rd Westminster_TH53.pdf

Do you have information about the alignment of the Class 4 portion of TH-53 Cox Road in Westminster? We have an AOTMILES of 0.59 miles. The southeastern 0.20 miles is easy to see on the orthophoto, but I am not sure where the remainder should go. The old maps indicate that it used to tie in with Class 2 TH-4, but I'm a little confused about what I'm seeing on the ortho and lidar there. We've mapped it in various ways over the years and I'd like to get a better alignment for it in our data.

1


Sara Moulton, GISP | GIS Professional III Vermont Agency of Transportation 1 National Life Dr | Montpelier, VT 05633 802-828-2109 | sara.moulton@vermont.gov http://vtrans.vermont.gov/planning/maps





Westminster TH-53 Cox Rd

Mapping Section Division of Policy, Planning and Intermodal Development Vermont Agency of Transportation - November 2017 Pin : 63i315 Project Name : Westminster Project Number : I 91-1(17)(23) Year : 1963



http://vtransmap01.aot.state.vt.us/rp/dpr/DIwebstore/Interstate_Projects_/documenttoc.asp?AID=Interstate%5FProjects%5F&PID=42430

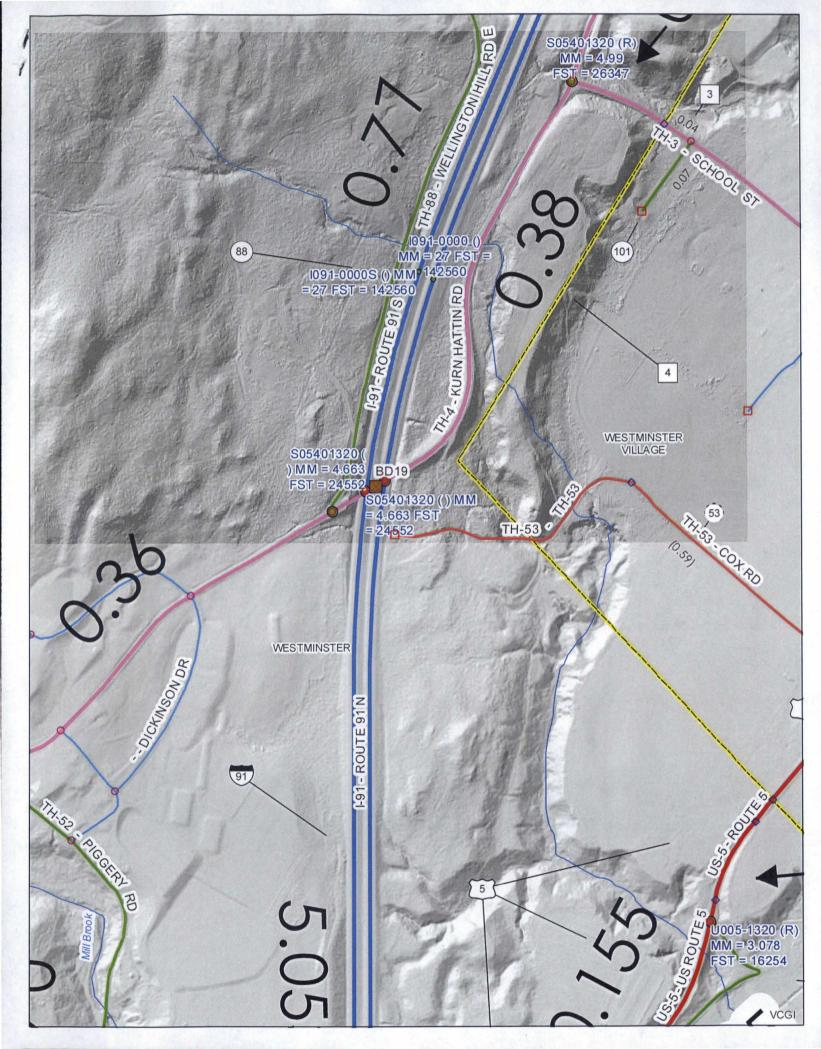


Westminster TH-53 Cox Rd

Mapping Section Division of Policy, Planning and Intermodal Development Vermont Agency of Transportation - November 2017 Pin : 63i315 Project Name : Westminster Project Number : I 91-1(17)(23) Year : 1963



http://vtransmap01.aot.state.vt.us/rp/dpr/DIwebstore/Interstate_Projects_/documenttoc.asp?AID=Interstate%5FProjects%5F&PID=42430



Moulton, Sara

From:Trunzo, MichaelSent:Tuesday, July 18, 2017 9:14 AMTo:Moulton, SaraSubject:TH-53_Westminster_VillageAttachments:TH-53_Westminster_Village.pdf

Here's a link to the project plans showing the original alignment on sheet 001.

http://vtransmap01.aot.state.vt.us/rp/dpr/Dlwebstore/Interstate_Projects_/documenttoc.asp?AID=Interstate%5FProje cts%5F&PID=42430

1

Michael Trunzo Vermont Agency of Transportation Mapping Section 802-828-3974 Michael.Trunzo@vermont.gov

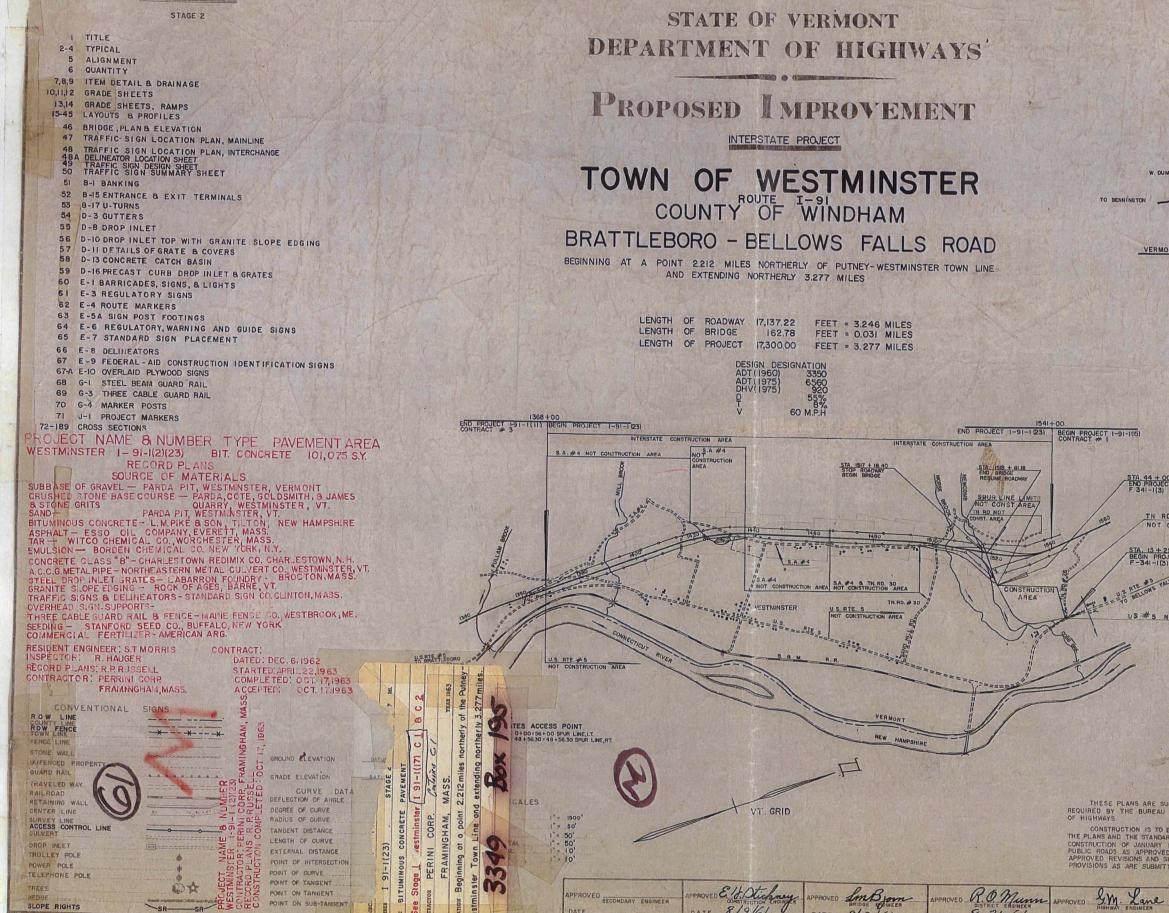


POINT ON SUB-TANGENT

E SUEU

0

SLOPE RIGHTS



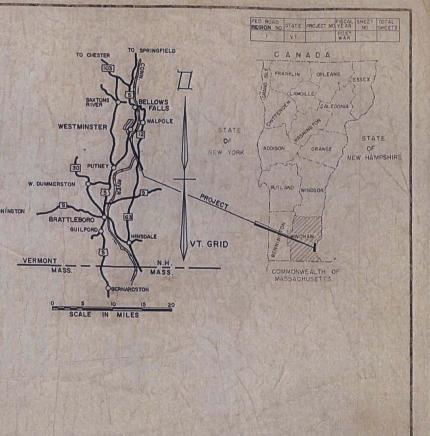
DATE .

DATE 8/9/61

DATE 8/8/61

DATE 8-31-61

DATE 8-8-61



STA. 44 + 00 SPUR LINE END PROJECT F 341-1(3) TN RD 26 NOT CONST AREA STA. 13 + 25 SPUR LINE BEGIN PROJECT F-341-1(3)

MULE STOR BELOWS FALLS US #5 NOT CONSTRUCTION AREA

	FILE.			
	STAGE 2 CONSTRUCTION			
NS AS MAY BE	COMPOSITE			
	DEPARTMENT OF COMMERCE	and the second		

DIVISION ENGINEER

ROJECT | NO. 91-1(2)(23)

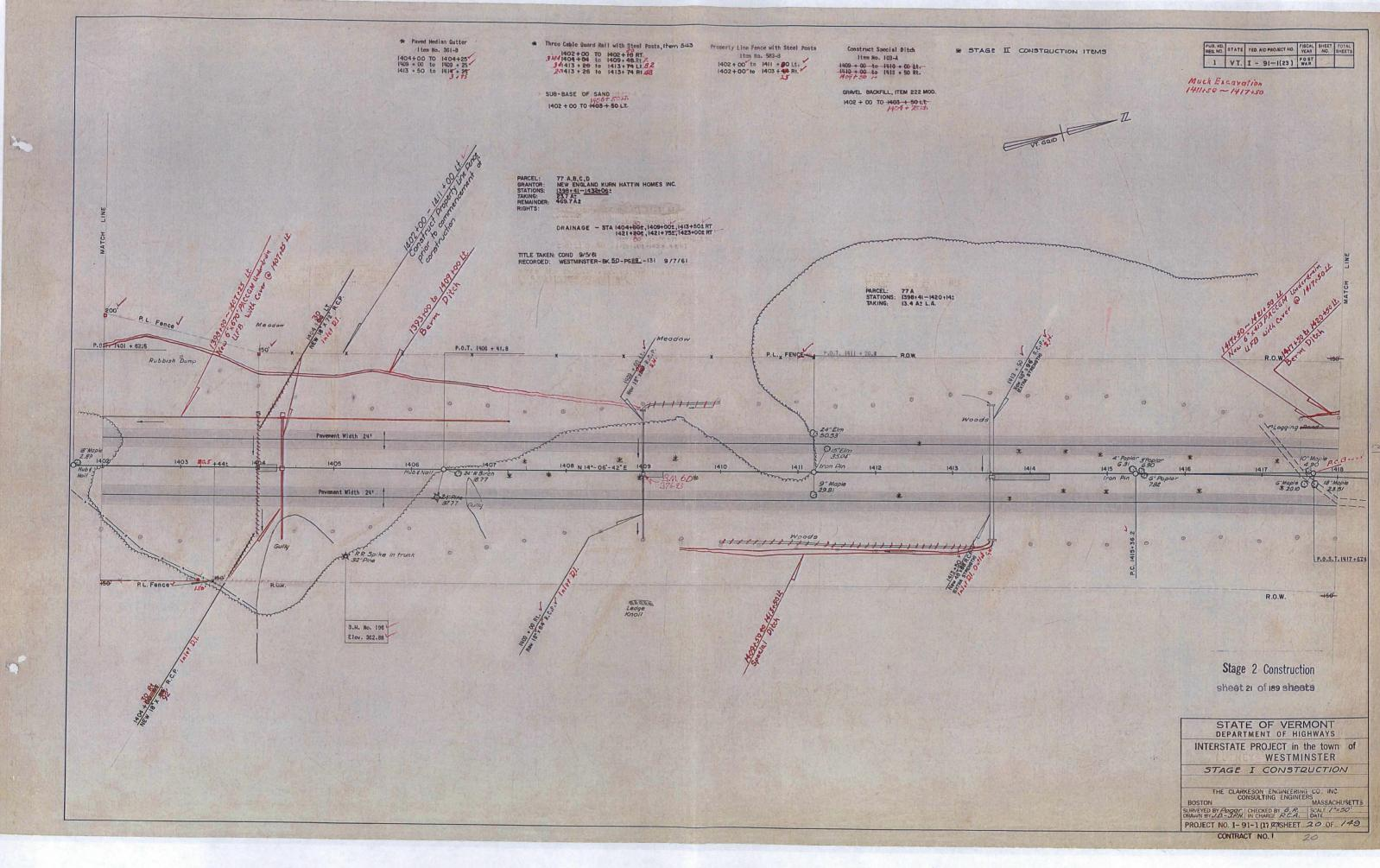
SHEET 1 . OF 189 SHEETS

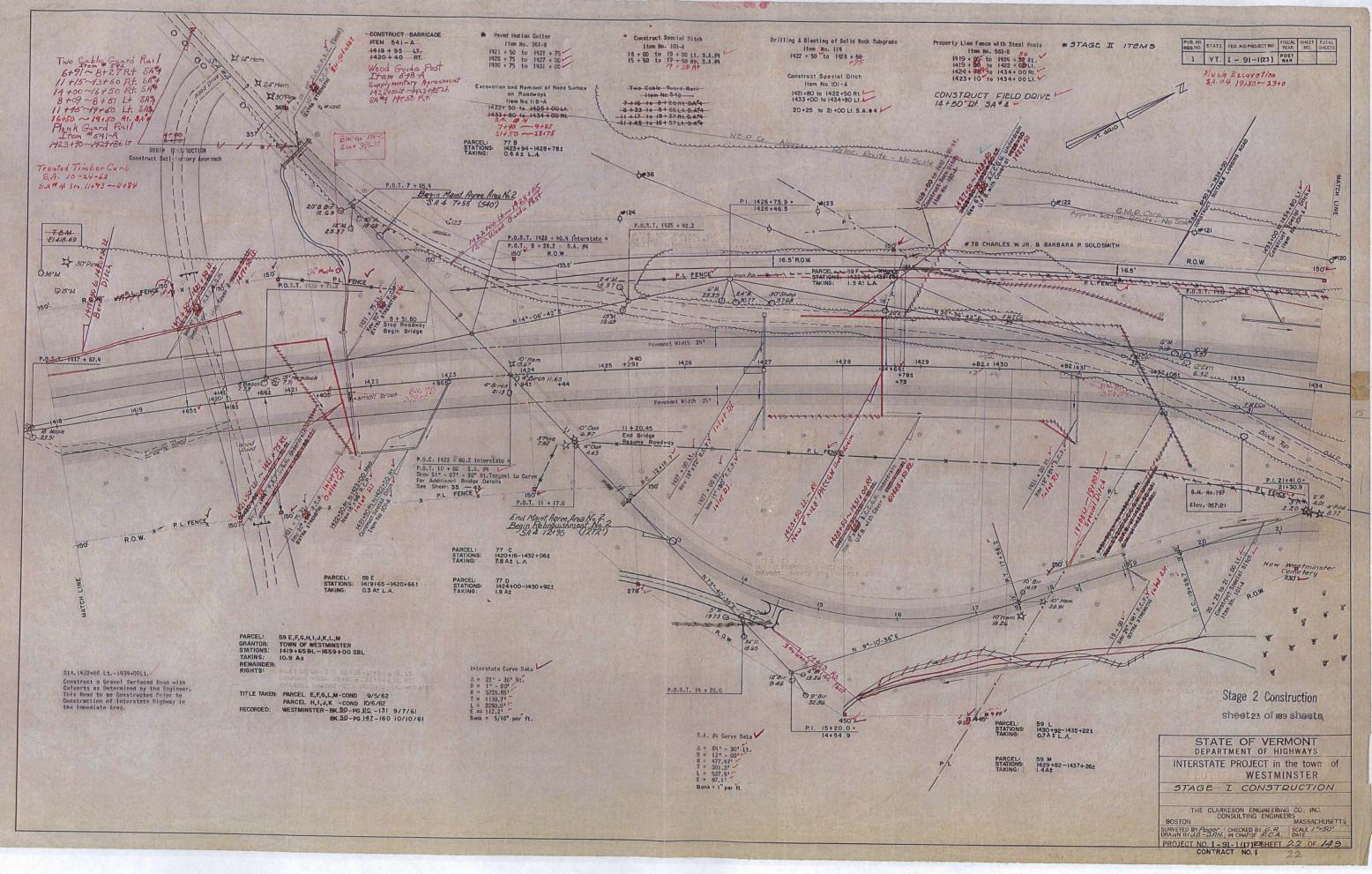
THESE PLANS ARE SUBJECT TO SUCH REVISIO REQUIRED BY THE BUREAU OF PUBLIC ROADS OR T OF HIGHWAYS.

CONSTRUCTION IS TO BE GARRIED ON IN AGCORDANCE WITH THE PLANS AND THE STANDARD SPECIFICATIONS FOR HIGHWAY AND BRIDGE CONSTRUCTION OF JANUARY 1955 SUBMITTED TO THE BUREAU OF FUBLIC ROADS AS APPROVED JULY 5, 1955, INCLUDING ALL SUBSEQUENT APPROVED REVISIONS AND SUCH REVISED SPECIFICATIONS AND SPECIAL PROVISIONS AS ARE SUBMITTED WITH THE PLANS...

DATE 8-8-61

APPROVED anoBiskop





LA.