CERTIFICATE OF HIGHWAY MILEAGE YEAR ENDING FEBRUARY 10, 2013

Fill out form, make and file copy with the Town Clerk, and mail ORIGINAL, before February 20, 2013 to: Vermont Agency of Transportation, Division of Policy, Planning and Intermodal Development, One National Life Drive, Montpelier, VT 05633.

We, the members of the legislative body of WESTMINSTER in WINDHAM County on an oath state that the mileage of highways, according to Vermont Statutes Annotated, Title 19, Section 305, added 1985, is as follows:

PARTIC	HANGES	TOTALS-	Plonco fill in	and calculate tot	tale
		10//10-	FIGURE IIII III	ини синенине ил	ans.

Town Highways	Prevlous Mileage	Added Milenge	Subtracted Mileage	Total	Scenic Highways
Class 1	0.000		1	1	0.000
Class 2	20.650		1	1	0.000
Class 3	48.12	.87		48.99	0.000
State Highway	18.586	-, 0-/	1		0.000
Total	87.356			88.226	0.000
* Class I Lane	0.000		·	<u>k</u>	0.000
* Class 4	6.79			1	1
* Legal Trail	2.91			1	! .
* Unidentified Corridor	0.00				1

^{*} Mileage for Class 1 Lane, Class 4, Legal Trail, and Unidentified Corridor classifications are NOT included in total.

PART II - INFORMATION AND DESCRIPTION OF CHANGES SHOWN ABOVE. Totals by

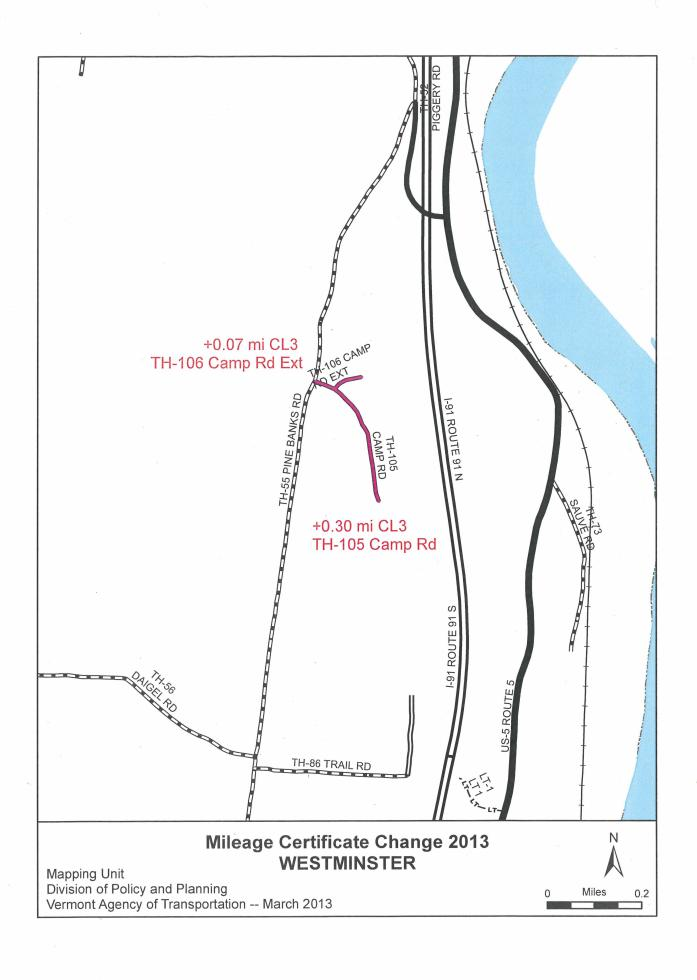
- 1. NEW HIGHWAYS: Please attach Selectmen's "Certificate of Completion and Opening". S. Moulton 3/27/2013
- 2. DISCONTINUED: Please attach SIGNED copy of proceedings (minutes of meeting).
- 3. RECLASSIFIED/REMEASURED: Please attach SIGNED copy of proceedings (minutes of meeting).
- 4. SCENIC HIGHWAYS: Please attach a copy of order designating/discontinuing Scenic Highways.

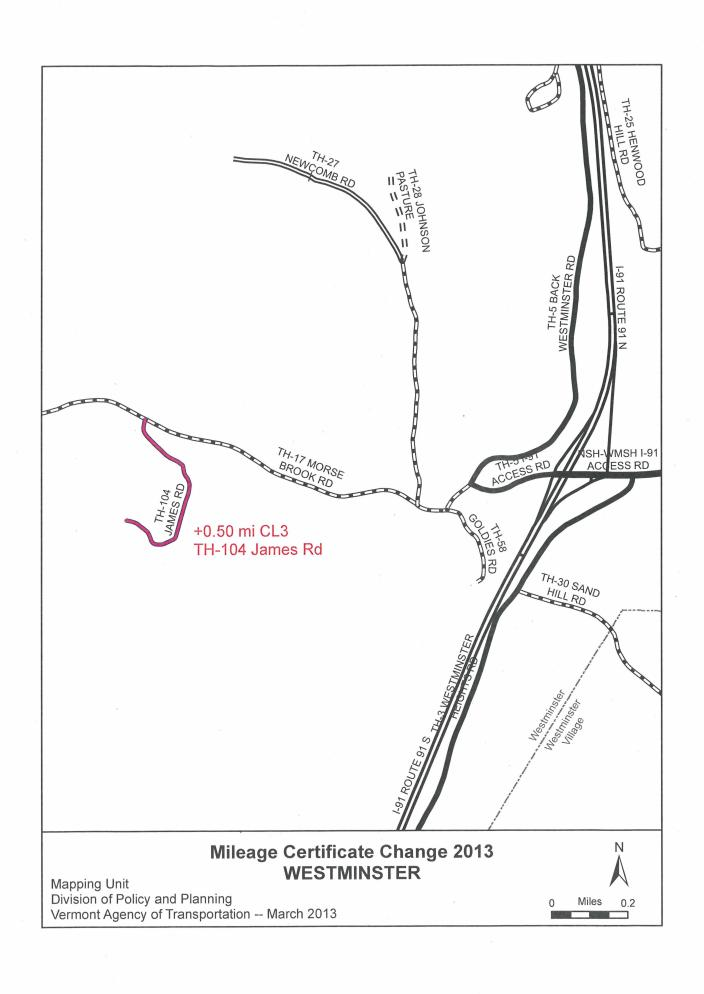
IF THERE ARE NO	HANGES IN MILEAGE: Check box and sign below. []	
	URES - PLEASE SIGN. Poul M. Well Sille	
•	Mana Maria Come	
T/C/V Clerk Signature Please sign ORIGINAL	: Dull INOCCUULUT \ Date Filed: FUD 19, 20 Land return it for Transportation signature.	
	SPORTATION APPROVAL: Signed copy will be returned to T/C/V Clerk.	DESCRIPTION
APPROVED:	Representative, Agency of Transportation DATE: Color Color	5

Received

FEB 2 1 2013

Policy, Planning & Intermodal Development Division





Moulton, Sara

From:

Moulton, Sara

Sent:

Wednesday, March 27, 2013 8:43 AM

To: Subject: 'mdaskal@westminstervt.org' Westminster Mileage Certificate

Attachments:

Westminster_JamesRd.pdf

I am processing Westminster's 2013 Certificate of Highway Mileage and have a question about the length of James Rd that is to be classified as Class 3. The cover letter for the Certificate states "James Road: .5 Miles", but our GIS system is calculating a different distance.

Please see the attached sketch map. The road shown in pink is the portion of James Road that is incorporated in the survey that was included with the Certificate. Our GIS system is calculating a distance of 0.82 miles for that road.

Have I interpreted the documentation correctly? Or does the reclassified portion of James Road only go from Morse Brook Rd until its intersection with Crosley Way? That distance is 0.53 miles.

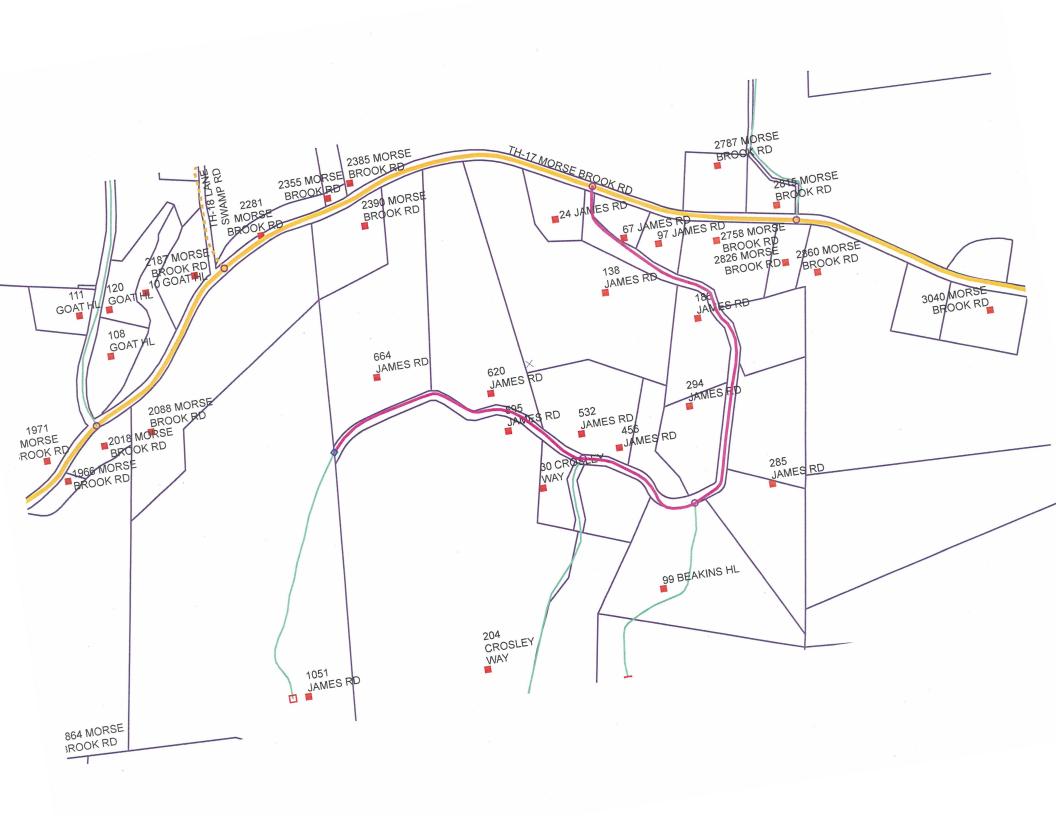
Thank you for any clarification you can provide.

Sara Moulton, GISP Mapping & GIS Specialist, Mapping Unit Division of Policy and Planning Vermont Agency of Transportation (VTrans)

Tel: 802-828-2109

I received a telephone call from Town Manager Matthew Daskal in response to this email. He confirmed that the class 3 portion of the road covered the portion of James Rd from its intersection with Morse Brook Rd to its intersection with Crosley Rd.

Sara Moulton 27 March 2013



Received

FEB 2 1 2013

Policy, Planning & Intermodal Development Division

February 19, 2013

To Whom it May Concern:

Please find enclosed this year's Westminster Certificate of Highway Mileage. This year the Selectboard adopted three roads Class 3 roads: Camp Road Extension: .07mi, Camp Road .3mi, and James Road: 5 Miles. I have included surveys of each of these roads, as well as Public Hearing Notices, and Board guidance on required improvements that were to be completed to bring these roads up to expected standards.

The Selectborad at its respective December 11, and 18, 2012 meetings voted to accept these roads as Town Highways subject to improvements being completed and an Order of Public Good. The Order of Public Good is pending and will be provided as soon as it is available. Given pending deadlines we wished to submit all information available; information which clearly demonstrates Town adoption.

Please let me know if you need anything further.

Thank you.

Matthew Daskal

September 25, 2012 Dear Camp Road and Camp Road Extension Resident:

The Westminster Selectboard at its September 11, 2012 voted to proceed with adoption proceedings for Camp Road and Camp Road Extension, pending improvements to road. In conjunction with Camp Road and Camp Road Extension residents, the Town identified the concerns and areas of required improvement. These improvements will need to be completed by the residents of Camp Road and Camp Road Extension before proceeding further. Below is listing of the areas discussed:

Camp Road:

- From Pine Banks Road down Camp Road: The right side ditch needs ditching and cleaning. The upper most portion (aprox. 30') of this ditch will be cleaned by the Town, as result of last year's Spring Storm
- Culvert #1: This culvert requires replacement with an 18"x30' plastic culvert with headers.
- Culvert #2: This culvert requires minor work to remove a dent from the outlet end, and requires proper headers to be built on both inlet and outlet ends.
- Culvert #3: This culvert is currently a failing 24" steel corrugated metal pipe culvert. The culvert should be replaced with a 24"x40" culvert. Concurrent with the replacement of this culvert, the road should be widened, straightened, and ditches installed. This will require tree removal around Culvert #3, including stumps.
- From Culvert #3 up Camp Road: widening and ditch installation should continue the rest of the length of camp road.
- Culvert #4: This culvert needs proper headers installed on both inlet and outlet ends.
- Culvert #5: This culvert requires replacement with an 18"x40' plastic culvert with headers.
- From Culvert #5 up: The widening and straightening of the road that began at Culvert #3 should continue to the terminus of the road. A proper turnaround should be installed for vehicles and equipment.
- Road Conditions Overall: much of the road is 16' wide. The road should be widened to at least 18' or greater where conditions permit. Above Culvert #3 the left side of the road should be grubbed and suitable material placed to widened and stabilize the shoulder. Large protruding rocks should be removed from the road surface and top dressing gravel installed and graded to promote drainage.

Camp Road Extension:

This road requires the addition of gravel and grading of the road to promote drainage. The turnaround at the end of Camp Road Extension needs to be expanded to as large as possible for vehicle and equipment turn around.

Thank you.

Paul Harlow

Chair- Westminster Selectboard

and M. Garly

October 12, 2012

Dear James Road Resident

The Westminster Selectboard at its September 25, 2012 meeting decided to proceed with adoption of James Road pending improvements to road. In conjunction with James Road residents, the Town identified the following concerns and areas of required improvement. These improvements will need to be completed before proceeding further.

- Road width: The road is approximately 16' wide in its current condition. The road should be widened to 18'-20' wide. It appears that this was the original constructed width of the road, and that a lack of maintenance has caused brush and vegetation to recapture the margins of the road.
- Culvert #1 (at approximately 97 James Road): This culvert needs to be replaced with an 18"x30' plastic culvert with proper headers.
- Between Culvert #1 and Culvert #2: A private driveway needs to be re-graded and improved to prevent water from running into the road.
- Culvert #2: This culvert is currently a 10" culvert, and should be replaced with an 18"x30' plastic with proper headers.
- From Culvert #2 proceeding up the road: remove trees, brush, and vegetation on both sides to widen and straighten the road. Proper ditches should also be installed in this area. Large rocks protruding from the road surface should be removed.
- Culvert #3: Currently a 2' plastic culvert, this culvert needs extending approximately 2-4' on both ends to take the ends out of the traveled roadway. Proper headers are also needed.
- In the area of Culvert #3: The road should be widened and straightened. There are approximately 5 larger pine trees on the left side of the road, and brush and vegetation on the right, that should be removed. Ditches should also be maintained or installed as needed.
- Culvert #4: This culvert requires replacement with an 18"x30' plastic culvert with proper ditches and headers.
- The James Residence Driveway: this driveway needs material added, and proper grading and ditching to prevent water runoff into the road.
- Culvert #5 up the roadway: road should be widened and the ditch on the right should be shifted as
 far over as possible. Proper ditch work to complete in this area. Evergreen trees in this area
 should be trimmed.
- Culvert #6: This culvert once existed but is no longer visible and likely buried. A new culvert just below Beakins Hill should be installed to replace this one. The curve in the road in this area should be widened to match the rest of the road at 18-20' wide. Trees on the left, just up from this area, should be removed.
- Continuing up from Culvert #6: As one proceeds up the road and next hill tress on the left need removal, the road requires widening and proper grading and cutouts should be installed.
- Turnaround: There currently does not exist a turnaround at the end of James Road. One should be installed to facilitate vehicle and equipment turning around.

• Overall road conditions: As discussed during site visits, overtime the road has eroded. In the area of Culvert #1 it appears that approximately 3-4" of material is required. From this point on the road likely needs 6" or more inches of material added. All of this top dressing and road surface work should correspond with proper grading, ditch cleaning and establishment, and roadside vegetation control.

Thank you. Paul W. Harle

Paul Harlow- Chairman Westminster Selectboard

WESTMINSTER SELECTBOARD

NOTICE OF SITE VISIT AND HEARING ON LAYING OUT A HIGHWAY

The Selectboard of the Town of Westminster hereby gives notice of a site visit and hearing to lay out and accept as a Class 3 town highway the private roads known as James Road. The Board and any members of the public will meet at James Road at 5:30pm on December 18, 2012, for a site inspection of the roadway proposed to be laid out, and then meet at the town offices at 6:30pm on December 18, 2012 to conduct a hearing on the question of laying out this private roadway as a town highway.

As required by law, notice of this site inspection and hearing is being provided by certified mail to each person owning or interested in lands through which the roadway passes, as well as the municipal Planning Commission. A copy is to be posted in the office of the Town Clerk, and published in the Brattleboro Reformer, a local newspaper of general circulation in the area, not less than ten days before the time set for the hearing.

Information relating to the proposed highway and a list of persons owning or interested in lands that may be affected by the decision of the Selectboard is available for public inspection and copying in the office of the Town Clerk of the Town of Westminster during business hours.

Westminster Selectboard

matter Dal

November 13, 2012

Matthew Daskal, Town Manager

WESTMINSTER SELECTBOARD

NOTICE OF SITE VISIT AND HEARING ON LAYING OUT A HIGHWAY

The Selectboard of the Town of Westminster hereby gives notice of a site visit and hearing to lay out and accept as a Class 3 town highway the private roads known as Camp Road and Camp Road Extension. The Board and any members of the public will meet at Camp Road/Camp Road Extension at 5:30pm on December 11, 2012, for a site inspection of the roadway proposed to be laid out, and then meet at the town offices at 6:30pm on December 11, 2012 to conduct a hearing on the question of laying out this private roadway as a town highway.

As required by law, notice of this site inspection and hearing is being provided by certified mail to each person owning or interested in lands through which the roadway passes, as well as the municipal Planning Commission. A copy is to be posted in the office of the Town Clerk, and published in the Brattleboro Reformer, a local newspaper of general circulation in the area, not less than ten days before the time set for the hearing.

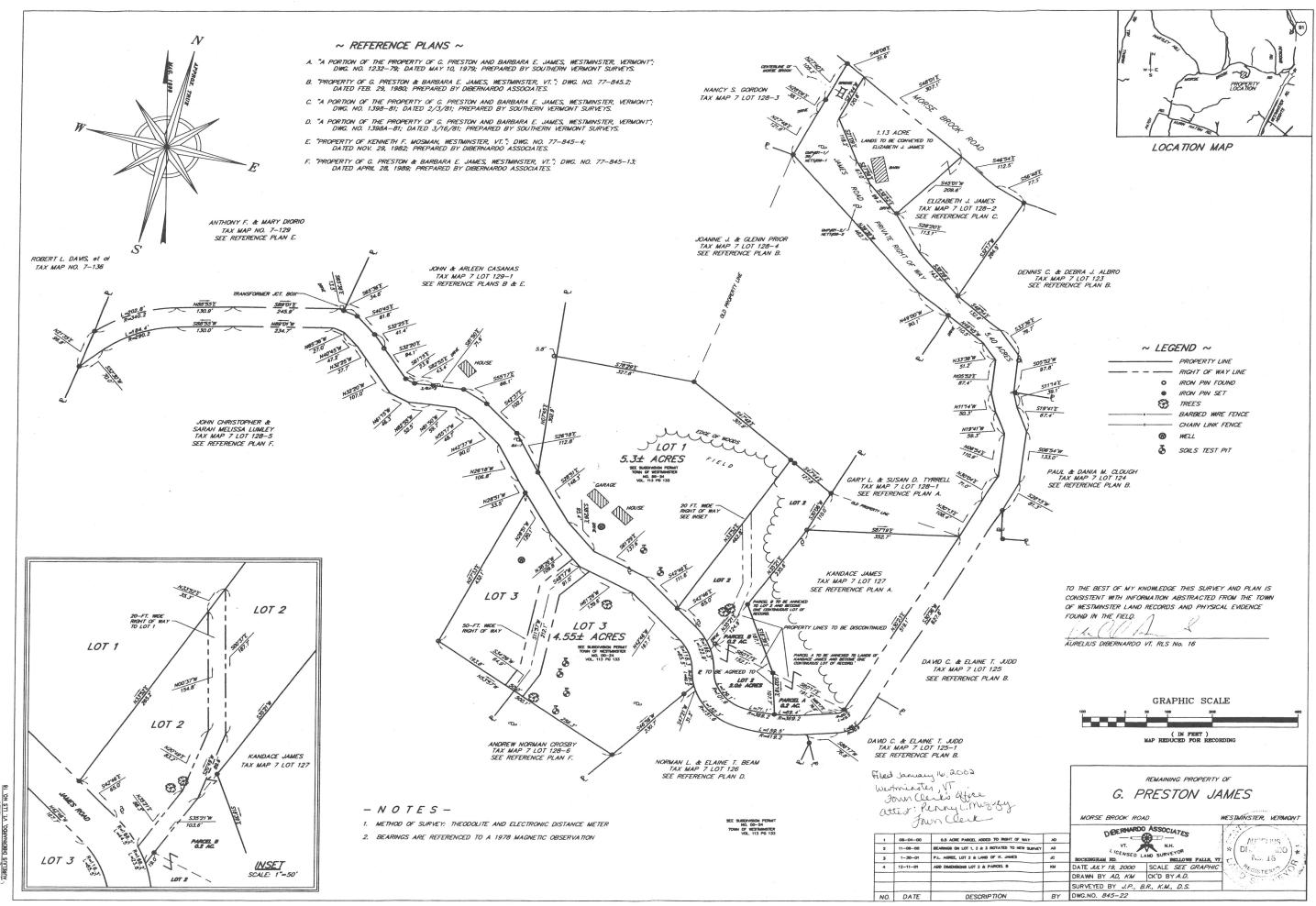
Information relating to the proposed highway and a list of persons owning or interested in lands that may be affected by the decision of the Selectboard is available for public inspection and copying in the office of the Town Clerk of the Town of Westminster during business hours.

Westminster Selectboard

Matte Q-C

November 2, 2012

Matthew Daskal, Town Manager



BINAL INK ON POLYESTER FILM.
PARED BY DIBERNARDO ASSOCIATES.
5 PLAT WEETS THE REQUIREMENTS OF 27 VSA 1403