CERTIFICATE OF HIGHWAY MILEAGE YEAR ENDING FEBRUARY 10, 2006

FEB 1 7 2006

Fill out form, make and file copy with the Town Clerk, and mail ORIGINAL, before February 20, 2006 to: VT Agency of Transportation, Program Development Division, Drawer 33, Montpelier, VT 05633.

We, the Selectmen or Aldermen or Trustees of GRAFTON

in WINDHAM

PROGRAM DEVELOPMENT

on an oath state that the mileage of highways, according to Title 19, V.S.A, Sec #305, added 1985, is as follows:

	Town Highways	Previous Mileage	Added Mileage	Subtracted Mileage	Total	Scenic Highways
	Class 1	0.000				0.000
*	Class 1 Lane	0.000		1	1	l
	Class 2	18.300				0.000
	Class 3	30.760			1	1 0.000
	State Highway	0.000			I .	0.000
*	Class 4	8.910			 	0.000
	Total	49.060			1	0.000
	* Class 1 Lane M	lileage and Class 4	is NOT includ	led in total.		
2. DI	SCONTINUED: 1	Please attach SIGN	ED copy of pr	oceedings (minutes	of meeting).	
3. RE	ECLASSIFIED/RE pproximately to a trail.	MEASURED: Plea one mile from	ase attach SIC Eastman I	GNED copy of proce	eedings (minu son Road r	eclassified
3. REA	ECLASSIFIED/RE pproximately to a trail. EENIC HIGHWAY	MEASURED: Pleasone mile from	E: Check box	GNED copy of proce Road to Anders designating/discont	eedings (minuson Road re	eclassified
3. RE A A A A THER	ECLASSIFIED/RE pproximately to a trail. EENIC HIGHWAY RE ARE NO CHAN II - SIGNATURE men/ Aldermen/ Tr	MEASURED: Please one mile from S: Please attach a construction of the second of the s	E: Check box	GNED copy of proce Road to Anders designating/discont	eedings (minuson Road re	eclassified
3. RE A A A A THER ART II Selector	ECLASSIFIED/RE pproximately to a trail. EENIC HIGHWAY THE ARE NO CHAN THE SIGNATURE men/Aldermen/Tr	MEASURED: Plead one mile from Sc. Please attach a de Sc. Please attach a de Sc. PLEASE SIGNATURES: Cypithia A.	E: Check box	designating/discont	eedings (minuson Road re	eclassified
3. RE A A SC THER ART II Selecti Clerk ease sig	ECLASSIFIED/RE pproximately to a trail. EENIC HIGHWAY THE ARE NO CHAN THE SIGNATURE THE MEN Aldermen To	MEASURED: Please one mile from S: Please attach a continue of the second of the secon	E: Check box N. Solution sign	designating/discontant and sign below. [Date nature.	eedings (minuson Road resinuing Scenic	eclassified c Highways. Jeb. 13, 2004
3. RE A A SC THER ART II Selecti Clerk ease sig	ECLASSIFIED/RE pproximately to a trail. EENIC HIGHWAY THE ARE NO CHAN THE SIGNATURE THE MEN Aldermen To	MEASURED: Plead one mile from Sc. Please attach a de Sc. Please attach a de Sc. PLEASE SIGNATURES: Cypithia A.	E: Check box N. Solution sign	designating/discont	eedings (minuson Road resinuing Scenic	eclassified c Highways. Jeb. 13, 2004

PUBLIC HEARING – RECLASSIFICATION OF A PORTION OF BELL ROAD

DATE: January 30, 2006

CONVENDED: 10:00 AM ADJOURNED: 11:45

SELECTMEN PRESENT: Bob Crawford, Anna Vesely, Harold Igoe

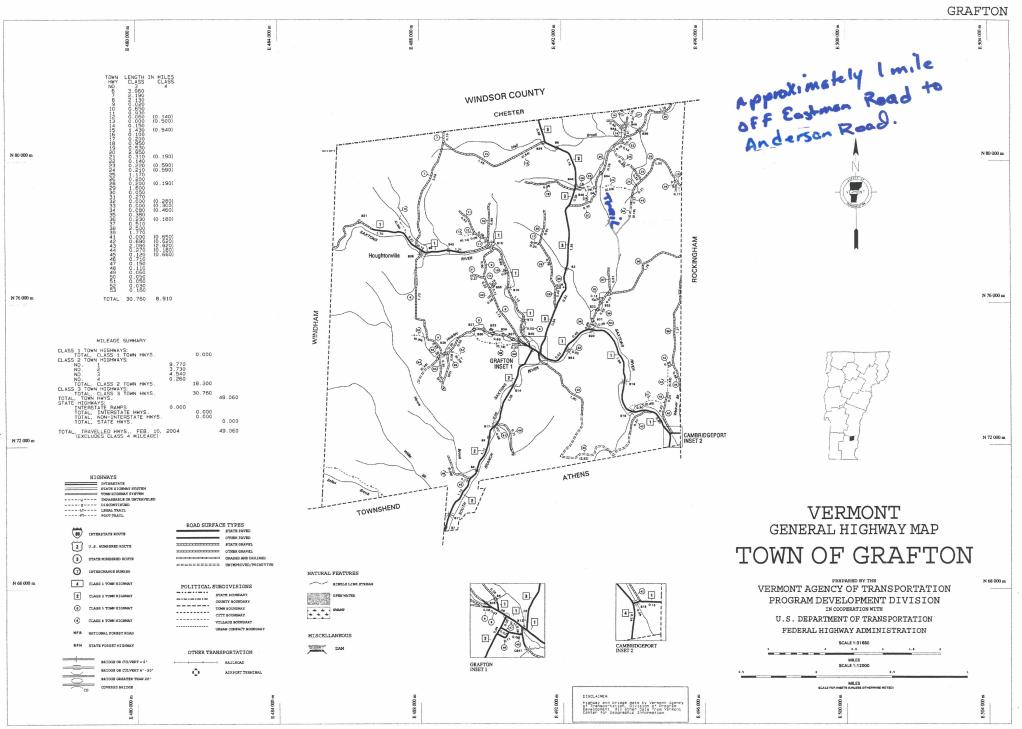
SELECTMEN ABSENT: Skip Lisle, David Rogers

ALSO PRESENT: Peggy Blumenthal, Doug Murray, Kevin Neathawk, Shane Neathawk, Arol Ward, Steve Fisher, Kent Armstrong, Chuck Dickison

Lengthy discussion about what the meaning of a "trail" is. Cannot find evidence as to what a portion of Bell Road classification is. Peggy Blumenthal and Doug Murray expressed their opinion that the portion of the road under discussion was a Class 4 Road. The Selectmen responded with the judgment that in the absent of adequately documented proof the board will follow its Ancient Road Policy. Representatives of The Grafton Outing Club, Arol Ward, Kevin Neathawk and Shane Neathawk, abutting owners, expressed support of the trail designation. Those present unanimously agreed that the onsite portion of the hearing was unnecessary.

Will vote on reclassification at next board meeting, February 13, 2006

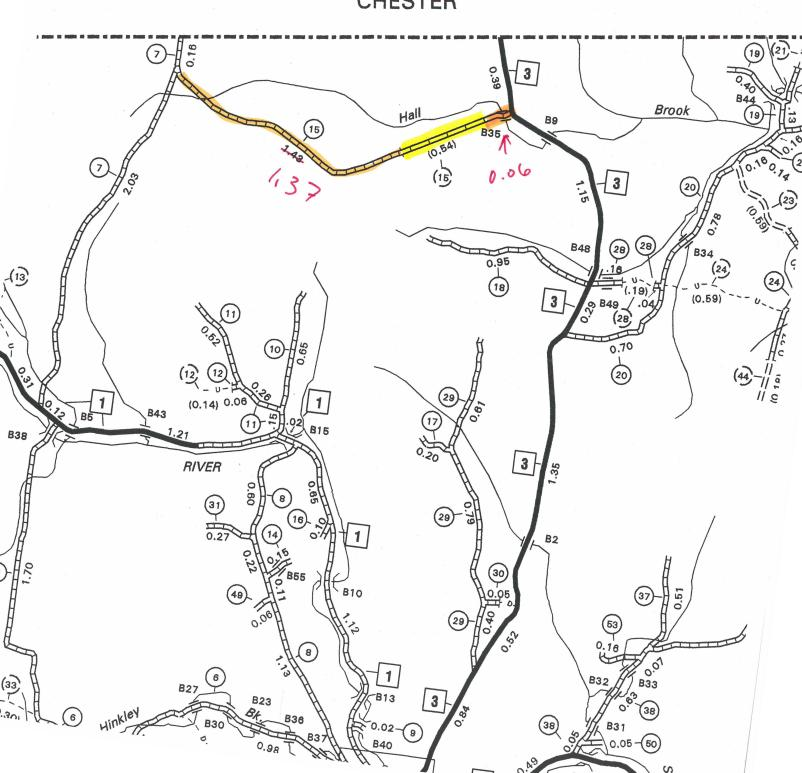
Motion by Vesely to approve reclassification of approximately one mile from Eastman Road to Anderson Road to a trail. MOTION PASSED UNANIMOUSLY

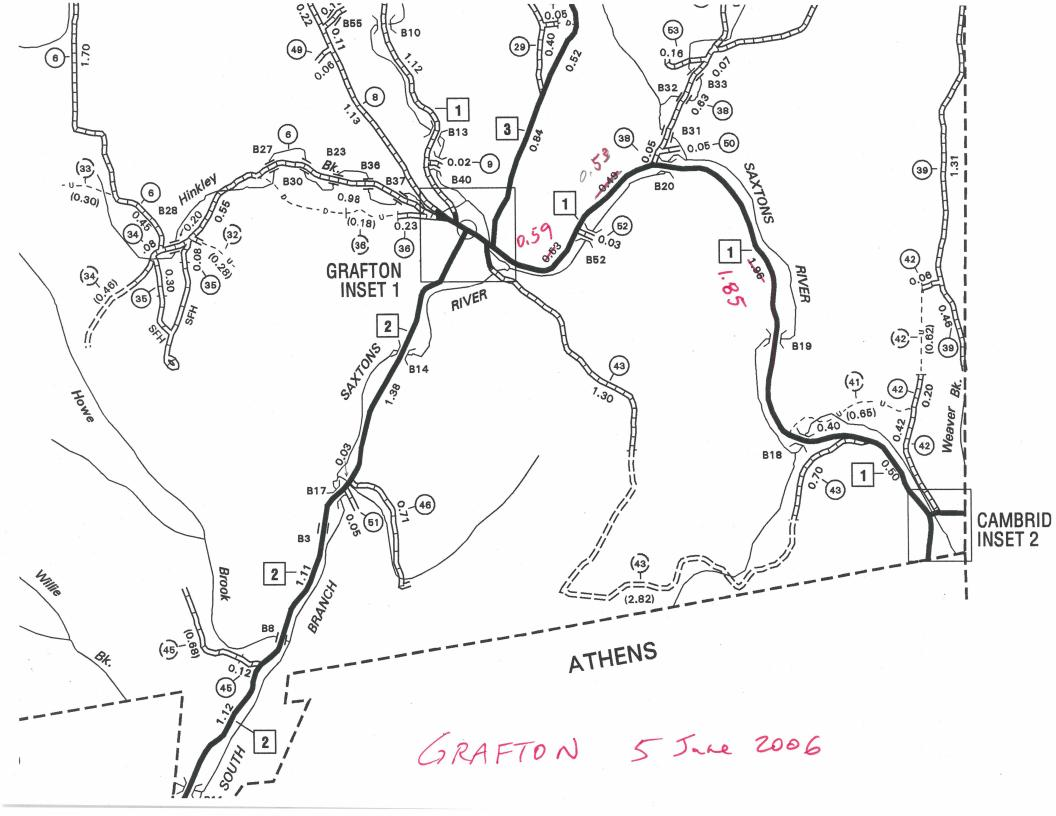


GRAFTON

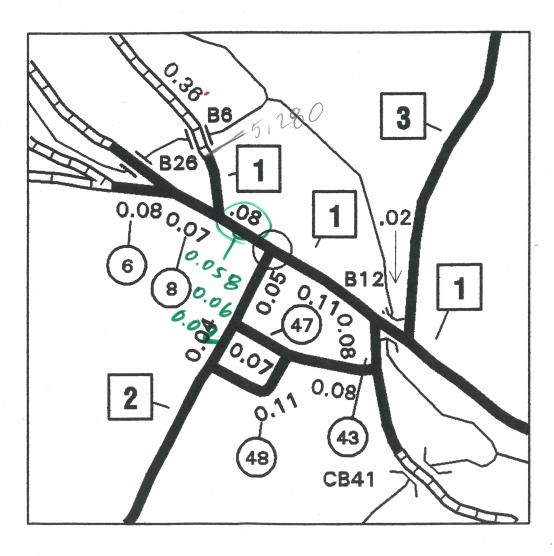
WINDSOR COUNTY

CHESTER









GRAFTON INSET 1



P.O. Box 180

TOWN OF GRAFTON (802)843-2552

Main Street

June 9, 2006

State of Vermont Policy & Planning Division-Mapping Unit 1 National Life drive, Drawer 33 Montpelier, VT 05633

Dear Sara,

I'm sorry my map was so misleading, and I did indeed use a stream. I guess I shrunk my map to small.

I have redone the map and highlighted the area on the map you sent me and hopefully it will be clear.

Sorry for the confusion.

Sincerely,

Jackie LeBlanc Town Administrator



State of Vermont
Policy & Planning Division-Mapping Unit
1 National Life Drive, Drawer 33

Montpelier, VT 05633-5001 http://www.aot.state.vt.us

Agency of Transportation

Telephone: 802-828-2109 Fax: 802-828-2334

Email: sara.moulton@state.vt.us

June 7, 2006

Town Clerk, Town of Grafton PO Box 180 Grafton, VT 05146

Dear Town Clerk:

In trying to map the change prompted by your 2006 Certificate of Highway Mileage, we have encountered several questions.

According to the certificate, Grafton wants to reclassify "Approximately one mile from Eastman Road to Anderson Road reclassified to a trail". The map that was included with the certificate was somewhat misleading in that it seemed to tie into a stream instead of TH-20 Eastman Road.

I have enclosed several maps to try to illustrate my questions. I am assuming you want to reclassify a road we currently have classified as Private which travels for 1.324 miles between Eastman and Anderson Roads.

The map submitted with the certificate also seemed to try to tie the new Legal Trail into TH-37 Bell Road, although on the map this leg also ended up connecting to a stream. Does Grafton want the new Legal Trail to tie into Bell Road? This will add 0.45 miles for a total of about 1.778.

According to the information we have (see the enclosed map containing an orthophoto) there is a private road near the end of TH-37 Bell Rd, but it does not actually connect to TH-37. If Grafton wants the new Legal Trail to extend to TH-37, should the trail connect directly to it?

We would appreciate any clarification you can provide so we can continue to process the town highway map. Feel free to mark up any of the enclosed maps.

Please let me know if you have any questions.

Sincerely,

Sara Moulton

Mapping & GIS Specialist

Sara Moulton





