APPROVED:

CERTIFICATE OF HIGHWAY MILEAGE YEAR ENDING FEBRUARY 10, 2011

Fill out form, make and file copy with the Town Clerk, and mail ORIGINAL, before February 20, 2011 to: Vermont Agency of Transportation, Division of Planning, Outreach and Community Affairs, One National Life Drive, Montpelier, VT 05633.

We, the members of the legislative body of MORETOWN in WASHINGTON County on an oath state that the mileage of highways, according to Vermont Statutes Annotated, Title 19, Section 305, added 1985, is as follows:

Town Highways	Previous Mileage	Added Mileage	Subtracted Mileage	Total	Scenic Highways
Class 1	0.000	•			0.000
Class 2	10.730			10.730	0.000
Class 3	24.76	0.97		25,73	0.000
State Highway	12.307		0.020	12.287	0.000
Total	47.797 48.747			48.747	0.000
* Class 1 Lane	0.000		1		0.000
* Class 4	14.27		0.92	13.35	
* Legal Trail	0.00		1	1	
* Unidentified Corridor	0.00				

* Mileage for Class 1 Lane, Class 4, Legal Trail, and Unidentified Corridor classifications are NOT included in total.

PART II - INFORMATION AND DESCRIPTION OF CHANGES SHOWN ABOVE.

- 1. NEW HIGHWAYS: Please attach Selectmen's "Certificate of Completion and Opening".
- 2. DISCONTINUED: Please attach SIGNED copy of proceedings (minutes of meeting).
- 3. RECLASSIFIED/REMEASURED: Please attach SIGNED copy of proceedings (minutes of meeting). 0.92 mi TH-30 (Herring Brook Rd) reclassified from CL4 to CL3 Replacement of bridge B50 over Winooski River and realignment of US-2 and TH-9: -0.020 mi US-2, +0.05 mi CL3 TH-9 (Lovers Ln)
- 4. SCENIC HIGHWAYS: Please attach a copy of order designating/discontinuing Scenic Highways.

IF THERE ARE NO CHANGES IN MILEAG	E: Check box and sign below	. []	
PART III - SIGNATURES - PLEASE SIG	N.	,	
Selectmen/ Aldermen/ Trustees Signatures:	Servine Von	ama	
T/C/V Clerk Signature: Donne Ca A Please sign ORIGINAL and return it for Trans	Two links	Date Filed:	Jan. 18, 2011
AGENCY OF TRANSPORTATION APPR		be returned t	o T/C/V Clerk. 6/30/25 4

gency of Transportation

Representative,

Received
VT Agency of Transportation

JAN 20 2011

Planning Outreach and Community Affairs Division

Vermont Statutes Annotated

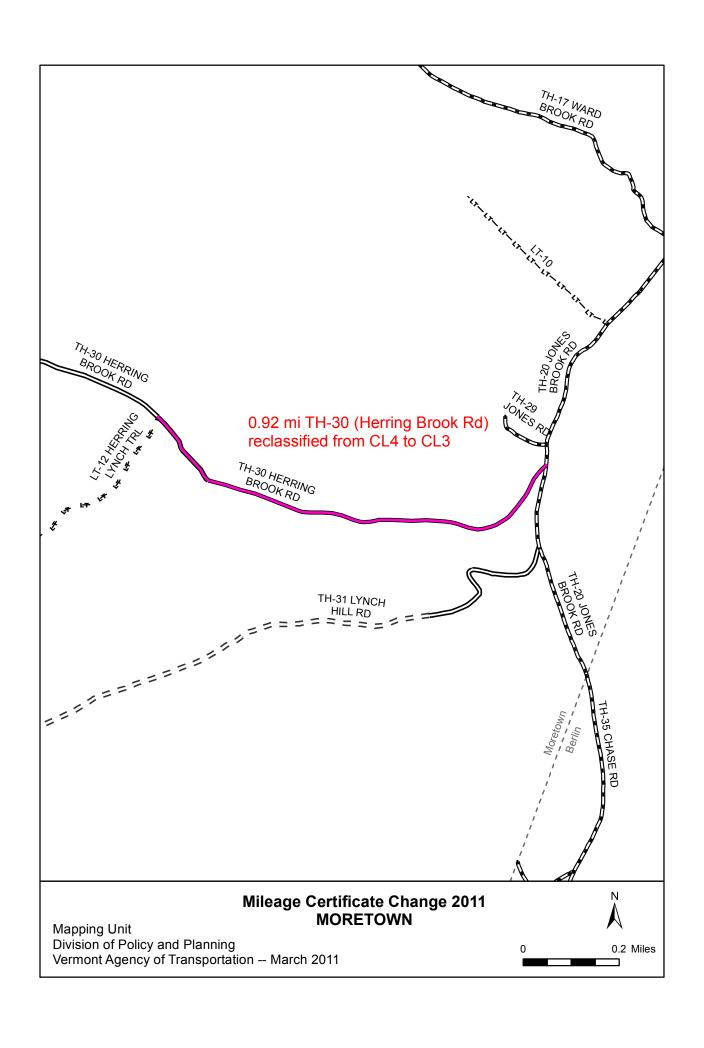
19 V.S.A. § 305. Measurement and inspection

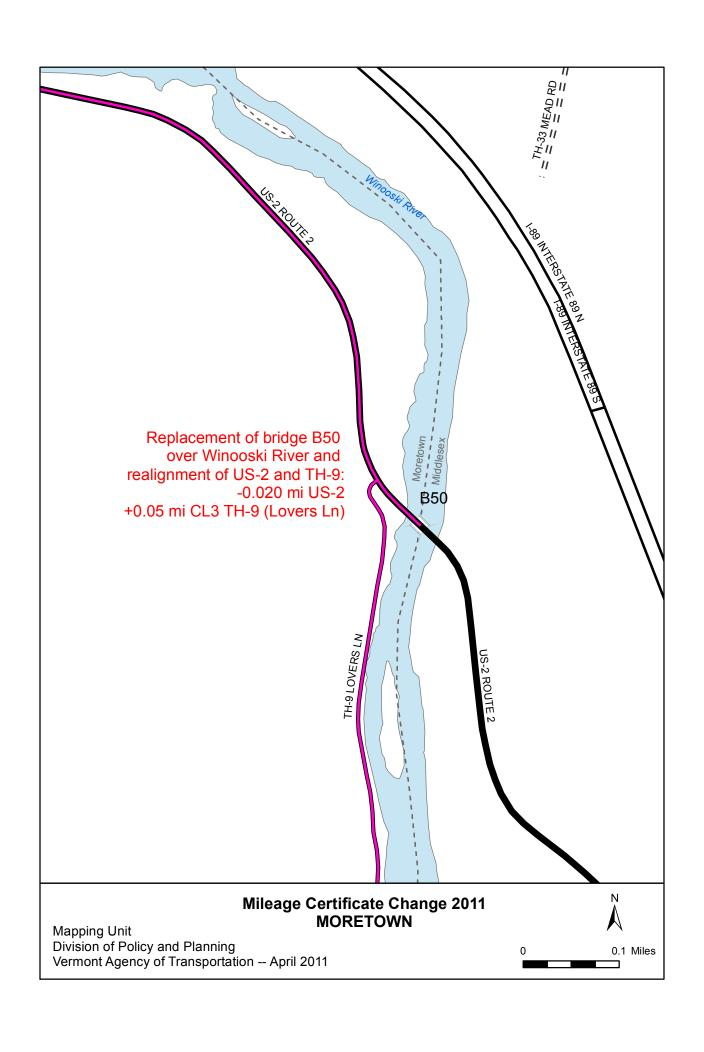
§ 305. Measurement and inspection

- (a) After reasonable notice to the selectboard, a representative of the agency may measure and inspect the class 1, 2, and 3 town highways in each town to verify the accuracy of the records on file with the agency. Upon request, the selectboard or their designee shall be permitted to accompany the representative of the agency during the measurement and inspection. The agency shall notify the town when any highway, or portion of a highway, does not meet the standards for its assigned class. If the town fails, within one year, to restore the highway or portion of the highway to the accepted standard, or to reclassify, or to discontinue, or develop an acceptable schedule for restoring to the accepted standards, the agency for purposes of apportionment under section 306 of this title shall deduct the affected mileage from that assigned to the town for the particular class of the road in question.
- (b) Annually, on or before February 10, the selectboard shall file with the town clerk a sworn statement of the description and measurements of all class 1, 2, 3, and 4 town highways and trails then in existence, including any special designation such as a throughway or scenic highway. When class 1, 2, 3, or 4 town highways, trails, or unidentified corridors are accepted, discontinued, or reclassified, a copy of the proceedings shall be filed in the town clerk's office and a copy shall be forwarded to the agency.
- (c) All class 1, 2, 3, and 4 town highways and trails shall appear on the town highway maps by July 1, 2015.
- (d) At least 45 days prior to first including a town highway or trail that is not clearly observable by physical evidence of its use as a highway or trail and that is legally established prior to February 10, 2006 in the sworn statement required under subsection (b) of this section, the legislative body of the municipality shall provide written notice and an opportunity to be heard at a duly warned meeting of the legislative body to persons owning lands through which a highway or trail passes or abuts.
- (e) The agency shall not accept any change in mileage until the records required to be filed in the town clerk's office by this section are received by the agency. A request by a municipality to the agency for a change in mileage shall include a description of the affected highway or trail, a copy of any surveys of the affected highway or trail, minutes of meetings at which the legislative body took action with respect to the changes, and a current town highway map with the requested deletions and additions sketched on it. A survey shall not be required for class 4 town highways that are legally established prior to February 10, 2006. All records filed with the agency are subject to verification in accordance with subsection (a) of this section.
- (f) The selectboard of any town who are aggrieved by a finding of the agency concerning the measurement, description or classification of a town highway may appeal to the transportation board by filing a notice of appeal with the executive secretary of the transportation board.
- (g) The agency shall provide each town with a map of all of the highways in that town together with the mileage of each class 1, 2, 3, and 4 highway, as well as each trail, and such other information as the agency deems appropriate.

Excerpt of 19 V.S.A. § 305 - Measurement and inspection from Vermont Statutes Online located at – http://www.leg.state.vt.us/statutes/fullsection.cfm?Title=19&Chapter=003&Section=00305

12/20/2010





Town of Moretown
Office of the SELECTBOARD
P. O. Box 666
Moretown, Vt. 05660
802-496-3645 ext. 3
802-329-2222 fax
mselectboard@yahoo.com

Decision on reclassification of a portion of town highway #30 - Herring Brook Road

Having followed Title 19, Section 7 procedures as follows:

Doug Newton of District 6 Agency of Transportation inspected the road with Selectboard Chairman Rae Washburn and Road Commissioner Craig Elwell on July 6, 2009, and found the section of road being considered for reclassification meets class III standards as specified in Title 19, Section 302 (B).

On July 6, 2009, the Moretown Selectboard made a motion to moved forward with the process to reclassify a portion of town highway #30 Herring Brook Road, from class 4 to class 3.

There was a site visit on November 16, 2009, at the portion of the road being considered for reclassification, followed by and a public hearing on the evening of November 16th, which was published in the Times Argus on 11/5/09, a daily distributed newspaper and the town's newspaper of record;

There was a second site visit on February 15, 2010, at the portion of the road being considered for reclassification, followed by a public hearing on the evening of February 15th, which was published in the Times Argus on 2/2/10, a daily distributed newspaper and the town's newspaper of record;

Notice of the 2/15/10 site visit and public hearing was sent to all interested parties by certified mailing on January 26, 2010;

On January 26, 2010, the Moretown Selectboard made a motion to move forward with preparing a written decision to change the classification of a portion of Herring Brook Road from class 4 to class 3.

MORETOWN TOWN CLERK'S OFFICE
RECEIVED FOR RECORD

DATE MOUTCH 15201 TIME 11:00
RECORDED IN BOOK Val. 9 PAGE 1 - 2
ATTEST: Chully Parwy Town CLERK

Based on the information described above as having followed V.S.A. Title 19 for reclassifying a town highway, the Moretown Selectboard hereby move to change the classification of a 0.920 portion of town highway #30 Herring Brook Road, from the junction of Jones Brook Road from the Reed residence to the Sargent residence, from class 4 to class 3.

John Hoogenboom

David VanDeusen

Rae Washburn III

Stephanie Venema

Rob Roberts

March 1, 2010

7H-38 - Redoction of Julis et ion with

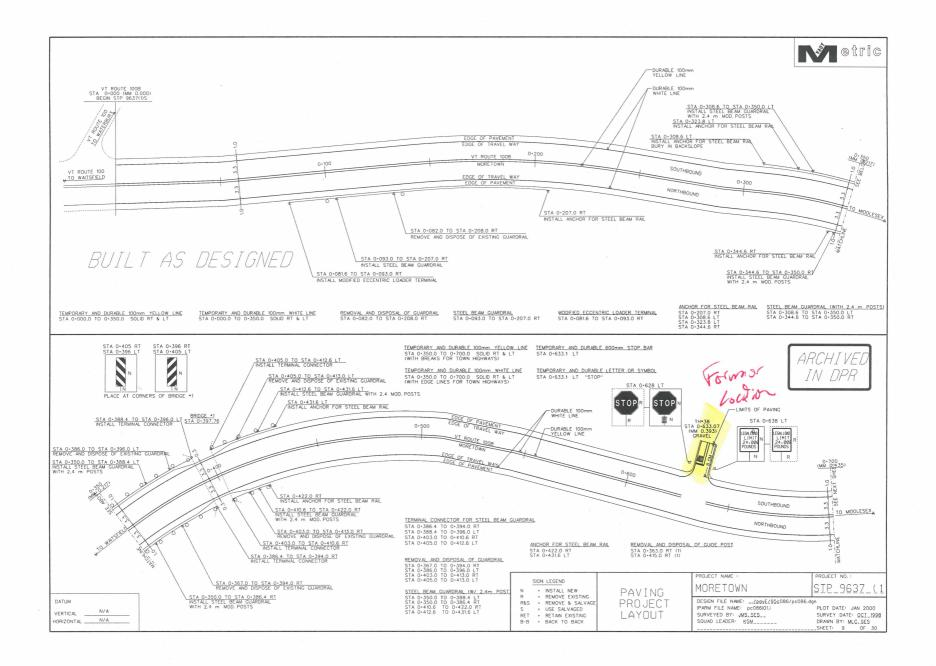
LRS Bust Reporting Sheet

Date	11/16/10	Filled Out	By MICH	AEL
LRS Code Route Town	V100B1212 V100B MORE-TOWN	LRS Version	on Used _	2069
Mileage Vo	alues		Which is	Correct?
LRS Milea RDS Milea MRDTable	ige		- - -	
☑ LRS ☑ RDS	n needed: way Research Da Needs Update Needs Update Table's Needs Up	eds Updati	ng	

Correction Description:

.024 MILEAGE ADJUSTMENT NEEDED DUE TO REALIGNMENT OF TH 38.
TH 38 NOW INTERSECTS 100B AT MM. 417. USED TO BE AT MM. 393





LRS Correction Checklist

De	ate	12/16/2010	Filled Out By	Januahn	
		ode 1002-12/2		US-Z	
T' T' T'	WN_FM/ WN_TM/ WN_FST WN_TST	1)002-12/2 M	ETE_FMM _ ETE_TMM _	0002 65,708 68.927 (as 3-239 mi	68,94
	Town MRD Calibrate LRS Chang Hight Paver	- LR-ETE Updates Highway Map Mileago Table Updates ration Point Updates Update Noted for VCO ge noted in master ch way Research notified nent Management not ibution of Change	GI ange listing I of the change		
N TH-9	lotes:	s Luny - + 0,0.	so miles	4266 Feet	

US-Z D-1051 or C-0,02 milus)

LRS Bust Reporting Sheet

Date	11/19/10		Filled Out	By MICHA	EL
LRS Code Route Town	0002-1212 RT 2 MORETOWN		LRS Version	on Used	
Mileage Vo	alues			Which is	Correct?
Highway Research Mileage LRS Mileage RDS Mileage MRDTable Mileage Printed Route Log Mileage				- -	
			,	Was	3,239
Correction	needed:				
☑ LRS	way Research Da [.] Needs Update Needs Update Table's Needs Ur			ng	

Correction Description:

MILEAGE CHANGE DUE TO BRIDGE PROJECT, TH-64 (NOYES RD) TO MORETOWN-MIDDLESEX TOWN UNE 1.476 mi - 7793'

ROAD INVENTORY FORM

VERMONT AGENCY OF TRANSPORTATION
PLANNING DIVISION
MAPPING AND ROAD INVENTORY SECTION

PARTY CHIEF								TOWN MIDDLESEX	MORETOWN				
RECORDER													
TOWN OFFICIAL									136.0				
TITLE									DATE 8/13/10				
IIILE								SHEET NOOT					
SURFACE TYPE & WIDTH		WIDTH			DITCHES	CONDITION	ROAD CLASS	REMARKS					
US 2								More for					
THY MORETOW	7							MORE TOWN THEY NOYES RD THEY LOVERS LN B50 1st PIER MIDDLESEX T.L. 11 13 13 13 150 2ND PIER C51 THY KNAPP RD (PARK AND RIDE) US 2 TH 11 DEMAS RD	0 7415 7642 7793 0 129 1484 4155				
		-	-			-							
TH 38 ELMORE NUTS				8h	R	GH	1	9652' S. OF MORRISTON 2489' S. OF GREAVES 1897, 1907 RT 12 ON	UN T.L. HILL RD TH-9 LEFT 320'S OF TH38				
		-	-					,					
		-	-			-	-						
	-	-					-						
		+	-	-			-						
	-	+	-			-	-						
	-	-	-		-	-	-						
	-	-			-	-	-						
1	1	1	1	1	1	I	1	1					

ROAD INVENTORY FORM

VERMONT AGENCY OF TRANSPORTATION
PLANNING DIVISION
MAPPING AND ROAD INVENTORY SECTION

PARTY CHIEF							TOW	TOWN MORE-POWN							
RECORDER	RECORDER										COUNTY HWY. DIST. NO				
TOWN OFFICIAL							ROA	D SY	STEM & NO	TH 9					
TITLE											DATE				
						1									
SURFACE TYPE & WIDTH	SHOULDER	WIDTH	F SIDEWALK TYPE	WIDTH	TCHES	CONDITION	AD CLASS	REMARKS	***************************************			_			
	LT.	RT.	LT.	RT.	ā		RO					_			
								US2			0				
								THIL DEM			4420				
	1														
								mosphine and heart reduces of the a confirm mosphine experience of the continuous particles and the confirmation of the confir							
	+	<u> </u>				 									
	+	\vdash										-			
	+														
	+-	\vdash	-	-			-								
	+-	-			-	-	-								
	+-	-	-	-	-	-	-	on the control of the conflict of the conflict on the conflict of the conflict of the conflict on the conflict							
	-	-					-								
	+	-		-	-	-	-								
	+	-	-		-	-	\vdash								
	+-	-	-	-	_	-	-								
	+-	-	-	_	-	-	-								
	+-	-	-	-	-	-	-					_			
	+	-	-	-	-	-	-								
	+-	-	-	-	-	-	-								
	-	-	-	-	-	-	-								
	+-	-	-	-	-	-	-								
	-	-	-	-	-	-	-								
	-	-	-	_	_	_	-								
	-	-	_	-	_	-	-								
	1	_	_	_		_									
			1		1	1	1								

