2/15/2023

VTrans Mapping Section

District 9
Certcode 1007-0

CERTIFICATE OF HIGHWAY MILEAGE YEAR ENDING FEBRUARY 10, 2023

Fill out form, make and file a copy with the Town Clerk, and submit the Mileage Certificate on or before February 20, 2023 to: Vermont Agency of Transportation, Division of Policy, Planning and Intermodal Development, Mapping Section via email to: aot.mileagecertificates@vermont.gov or if necessary via mail to: VTrans PPAID - Mapping Section, 219 North Main Street, Barre VT 05641.

We, the members of the legislative body of DERBY

in ORLEANS

DATE: 4/28/2023

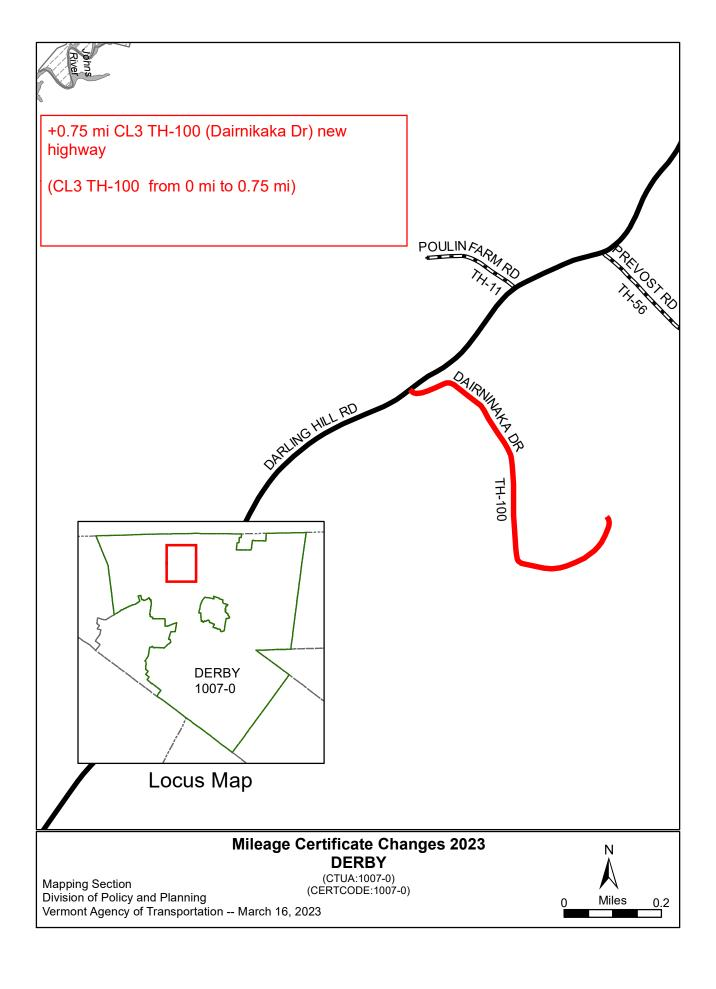
County

on an oath state that the mileage of highways, according to Vermont Statutes Annotated, Title 19, Section 305, added 1985, is as follows:

	Town Highways	Previous Mileage	Added Mileage	Subtracted Mileage	Total	Scenic Highways
	Class 1	0.000	-		0.00	0.000
	Class 2	22.980	-		22.980	0.000
	Class 3	54.37	0,75		55.12	0.000
	State Highway	25.477		_	25,477	0.000
	Total	102.827	0.75	Comme	103,577	0.000
妆	Class 1 Lane	0.000			0.00	
꺄	Class 4	2.66	_		2.66	0.000
*	Legal Trail	7.96			7.96	
EI Ai	W HIGHWAYS: H IRNINAKA DA	Rive 0.7	men's "Certificate S M1 &9	Class 3	d Opening". TH-100	
IEI DAI	W HIGHWAYS: P	lease attach Selecti	men's "Certificate S M1 & 9 D copy of proceed	e of Completion an	d Opening". TH-100 neeting).	veting).
DAN DISSELLE	W HIGHWAYS: PARTIE AND A SCONTINUED: PARTIE AND CHANGE OF THE ARE NO CHANGE OF THE ARE NOT	Please attach Selection RIVE O. 7 Please attach SIGNE MEASURED: Please Please attach a constant of the selection of the s	men's "Certificate My & g D copy of proceed se attach SIGNER opy of order design E: Place an X in	e of Completion an (ASS) dings (minutes of n copy of proceeding gnating/discontinuity	d Opening". TH-100 neeting). ngs (minutes of me	

Johnathan Croft
Representative, Agency of Transportation

APPROVED:

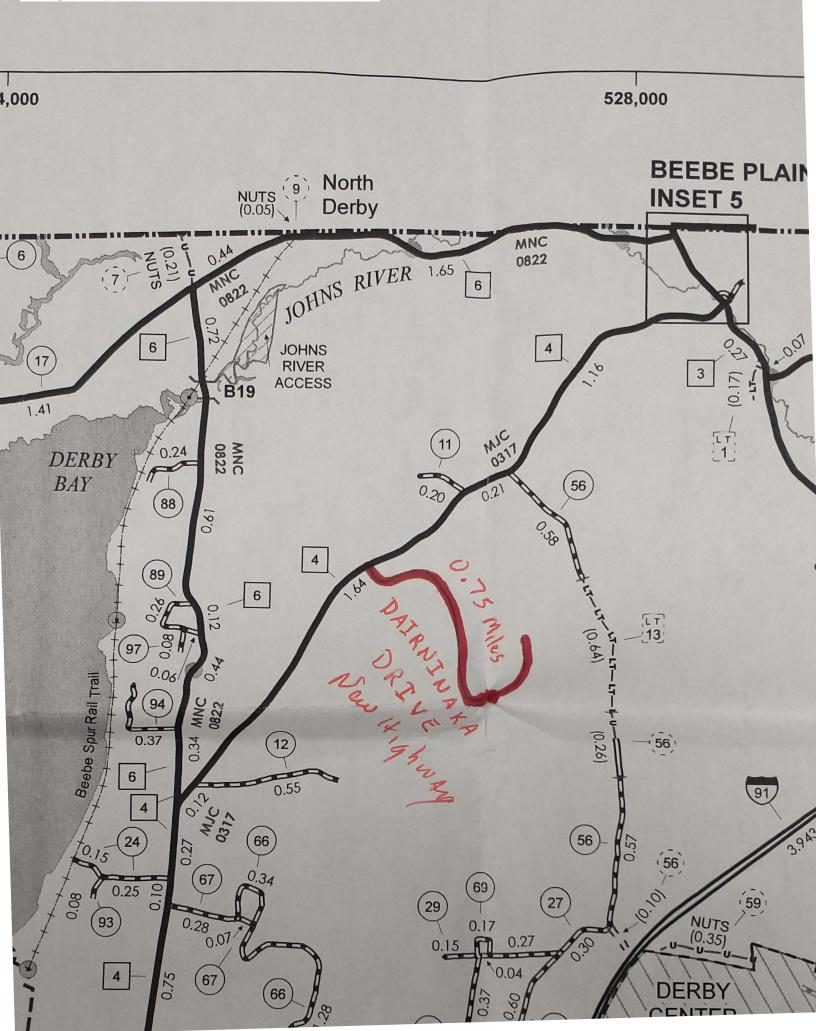


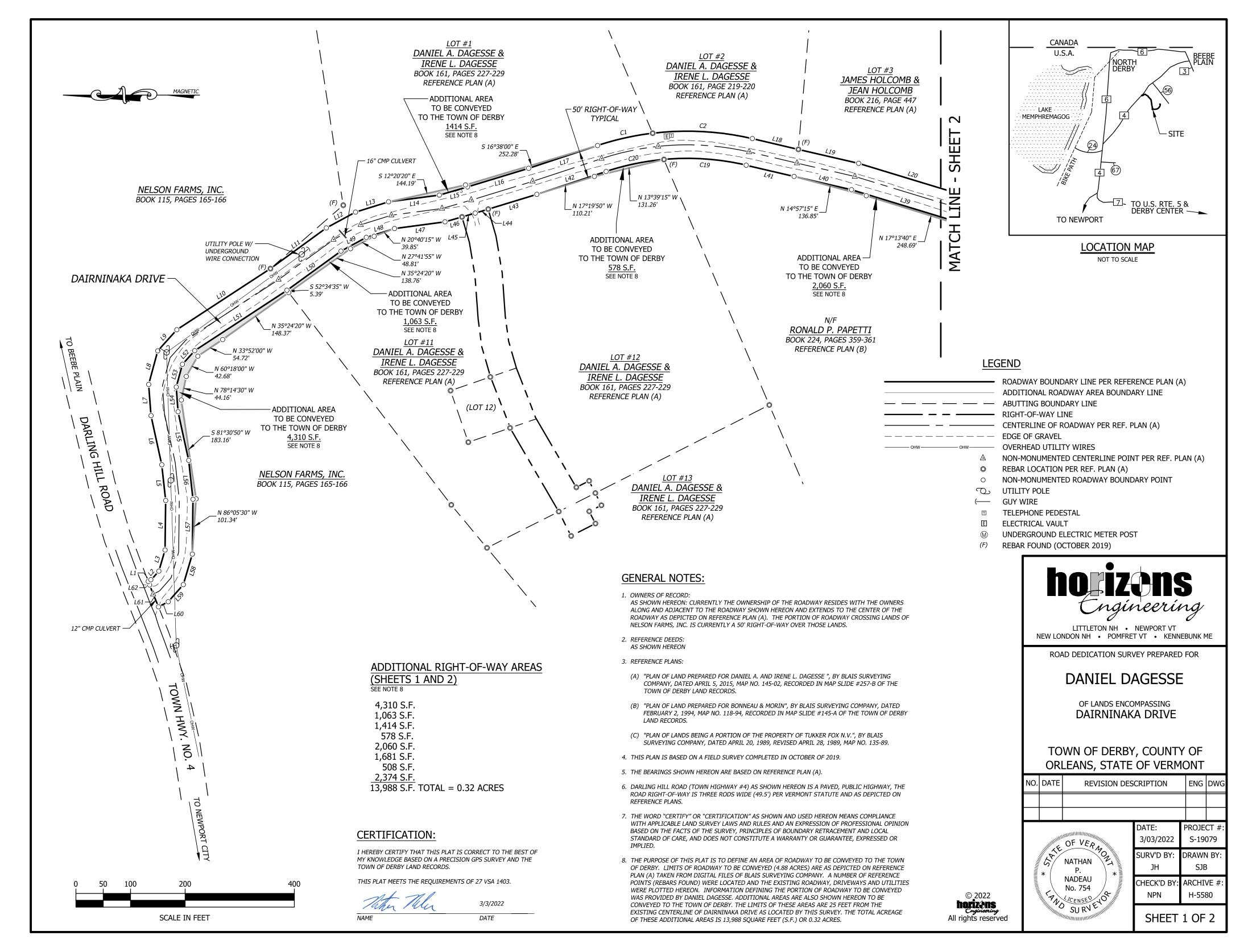
DERBY, VT TOWN CLERK'S OFFICE RECEIVED FOR RECORD FEBRUARY 9, 2023 AT 5:00 P.M. AND RECORDED IN BOOK

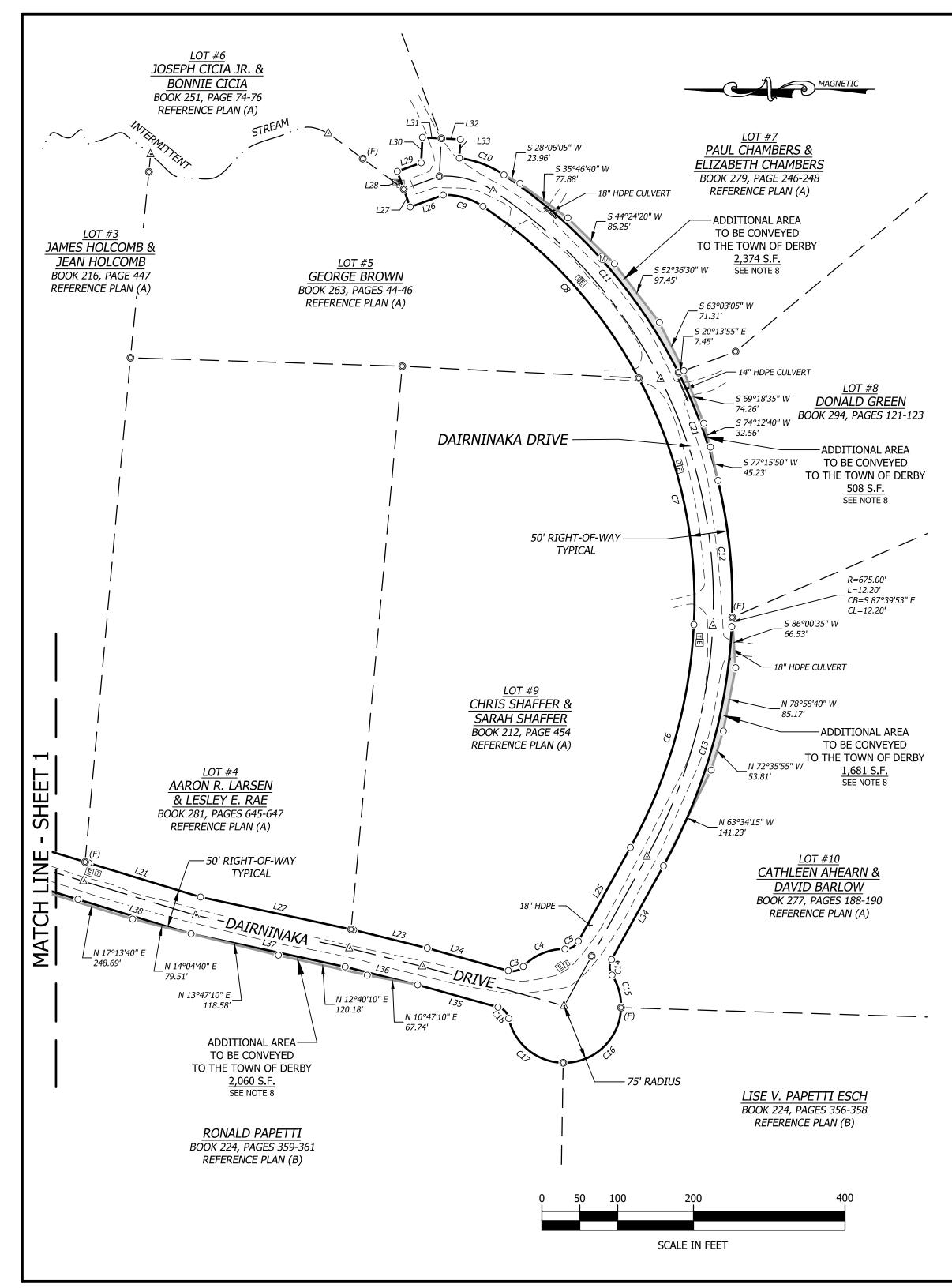
VTrans Use Only
Certificate Year: 2023

CERTIFICATE of COMPLETION and OPENING of a HIGHWAY for PUBLIC TRAVEL

Faye Morin		Clerk of the	Town		vay Class: 3 (ighway #: 100	
(Clerk's Name) Town (City/Town/Village Name) (City/Town/Village Name)	(City/Town/Village)		(City/Town/Village)		Mileage: _0.75	
(City/Town/Village Name)						
Pursuant to Title 19, V.S.A., Chapter	7, this is to certify the	hat the following	ng described sec	tion of Class	3 2,3 or 4)	
Highway in the of of	Derby (City/Town/Village Name	was C	OMPLETED A	ND OPENED		
FOR PUBLIC TRAVEL onFebru	uary 9 (Month - Day)	2023 (Year)				
DESCRIPTION OF RIGHT OF WAY (Include road name and intersecting town Starting at a point along Darling Hill) Poulin Farm Rd (TH 11); Dairninaka	highway numbers) Rd (TH 6) 0.3 miles				,	ATT ATT
and as shown on a Survey Map of	(Name of Road)	-	City/Town(Village)	City/Town\/illage Nam	e) ,	ATTEST:
dated March 3 , 2	2022 , and filed in	Book Slide	on page <u>4</u>	S48 4 455, (Page #) of the	Records of	MAGE
the Town of City/Town/Village)	Derby own/Village Name)	_ by the	Town Cler	rk of said	OWN Town/Village)	223
incorporated herein by reference and a	attested to on said m	ap by said	Town Clo	erk.	Ę	101
Dated at	, County of	Orle (Cour	ans nty Name)	_ and State of	Vermont,	-1
this 9th day of February (Date - Day) (Date - Month	, A.D.,	2023 (Date-Year)			BOARD OF	Uteau
(Selectman/Alegraphy Prestee Signature)	(Selectman/Ald	derman/Trustee Signatur	re)		SELECTME	17
(Selecturan/Alderman/Trustee Signature)	(Selectman/Ak	derman/Trustee Signatur	re)		ALDERMA or TRUSTE	N \
V)					or TRUSTE	IIS S
(Selectman/Alderman/Trustee Signature)						
Town (City/Town/Village Name)	, VERMONT	February 9 Month - Day)		_		
THE ABOVE IS A TRUE COPY OF T	HE DESCRIPTION	OF CLASS	3 ,2,3 or 4) HIGHWA	AY COMPLETI	ED AND OPEN	ED
FOR PUBLIC TRAVEL, RECORDED						RDS
OF THE Town (City/Town/Village) OF City/Town/Village)	Perby Town/Village Name)	ON THE	9th DAY (OF Febru	iary,	
OF THEOFOFOCity/Town/Village)	O'CLOCK, P.M.					
			Faye Morin (Clerk's Name)			
Revision 12/2020			LERK OF		,VERMO	T







LINE TABLE - REF. PLAN (A)			
LINE #	BEARING	DISTANCE	
L1	S 27°28'07" E	5.96'	
L2	S 48°45'51" E	21.37'	
L3	S 73°30'14" E	40.34'	
L4	S 89°16'04" E	90.60'	
L5	N 83°42'31" E	65.84'	
L6	N 77°38'33" E	92.22'	
L7	N 85°45'20" E	57.38'	
L8	S 74°46'03" E	63.70'	
L9	S 47°55'51" E	51.94'	
L10	S 33°10'13" E	206.01'	
L11	S 36°02'22" E	125.38'	
L12	S 28°32'41" E	60.88'	
L13	S 17°15'20" E	63.32'	
L14	S 07°34'19" E	93.88'	
L15	S 16°11'43" E	53.52'	
L16	S 16°56'11" E	117.03'	
L17	S 18°15'50" E	132.86'	
L18	S 13°10'12" W	90.10'	
L19	S 13°02'51" W	109.64'	
L20	S 16°55'08" W	202.73'	
L21	S 16°55'08" W	153.97'	

LINE #	BEARING	DISTANCE
L22	S 12°06'10" W	206.56'
L23	S 13°54'48" W	100.11'
L24	S 15°33'13" W	110.78'
L25	S 60°57'26" E	141.39'
L26	S 19°53'34" E	46.24'
L27	N 70°06'26" E	25.00'
L28	N 70°06'26" E	25.00'
L29	S 19°53'34" E	33.41'
L30	S 87°01'16" E	33.41'
L31	S 02°58'44" W	25.00'
L32	S 02°58'44" W	25.00'
L33	S 87°01'16" E	24.67'
L34	S 60°57'26" E	141.28'
L35	S 15°33'13" W	110.07'
L36	S 13°54'48" W	98.61'
L37	S 12°06'10" W	207.87'
L38	S 16°55'08" W	156.07'
L39	S 16°55'08" W	201.04'
L40	S 13°02'51" W	108.01'
L41	S 13°10'12" W	90.12'
L42	S 18°15'50" E	133.44'

LINE TABLE - REF. PLAN (A)				
LINE #	BEARING	DISTANCE		
L43	S 16°56'11" E	93.11'		
L44	S 16°56'11" E	24.83'		
L45	S 16°11'43" E	25.17'		
L46	S 16°11'43" E	32.44'		
L47	S 07°34'19" E	93.41'		
L48	S 17°15'20" E	54.14'		
L49	S 28°32'41" E	52.66'		
L50	S 36°02'22" E	123.35'		
L51	S 33°10'13" E	200.78'		
L52	S 47°55'51" E	33.54'		
L53	S 74°46'03" E	43.19'		
L54	N 85°45'20" E	45.26'		
L55	N 77°38'33" E	91.32'		
L56	N 83°42'31" E	71.56'		
L57	S 89°16'04" E	100.60'		
L58	S 73°30'14" E	58.22'		
L59	S 48°45'51" E	41.74'		
L60	S 27°28'07" E	20.24'		
L61	N 67°52'25" E	43.29'		

CERTIFICATION:

I HEREBY CERTIFY THAT THIS PLAT IS CORRECT TO THE BEST OF MY KNOWLEDGE BASED ON A PRECISION GPS SURVEY AND THE TOWN OF DERBY LAND RECORDS.

N 69°35'13" E

THIS PLAT MEETS THE REQUIREMENTS OF 27 VSA 1403.

3/3/2022

DATE

6.96'

horizons ngineering

LITTLETON NH • NEWPORT VT
NEW LONDON NH • POMFRET VT • KENNEBUNK ME


ROAD DEDICATION SURVEY PREPARED FOR

DANIEL DAGESSE

OF LANDS ENCOMPASSING DAIRNINAKA DRIVE

TOWN OF DERBY, COUNTY OF ORLEANS, STATE OF VERMONT

NO.	DATE	REVISION DES	CRIPTION	ENG	DWG
	OF VER		DATE: 3/03/2022	PROJE S-19	



DATE:	PROJECT #:
3/03/2022	S-19079
SURV'D BY:	DRAWN BY:
JH	SJB
CHECK'D BY:	ARCHIVE #:
NPN	H-5580

SHEET 2 OF 2

C1	525.00'	103.74'	N 12°36'11" W	103.57'
C2	525.00'	183.69'	N 03°04'52" E	182.75'
C3	20.00'	21.55'	S 15°18'34" E	20.52'
C4	75.00'	61.35'	N 22°44'15" W	59.66'
C5	20.00'	21.52'	S 30°07'47" E	20.50'
C6	674.98'	308.22'	S 74°03'57" E	305.54'
C7	625.00'	337.54'	N 77°22'54" E	333.45'
C8	625.00'	308.90'	N 47°45'04" E	305.77'
C9	90.00'	55.37'	N 15°58'01" E	54.50'
C10	140.00'	63.32'	N 20°38'09" E	62.78'
C11	675.00'	351.94'	N 48°31'45" E	347.97'
C12	675.00'	182.13'	N 84°05'14" E	181.58'
C13	725.02'	331.07'	S 74°03'54" E	328.20'
C14	20.00'	21.57'	S 88°08'38" W	20.54'
C15	75.00'	45.15'	N 74°29'34" E	44.48'
C16	75.00'	116.82'	S 43°38'12" E	105.36'
C17	75.00'	99.87'	S 39°07'58" W	92.65'
C18	20.00'	21.55'	N 46°25'00" E	20.52'
C19	475.00'	151.50'	N 03°57'51" E	150.86'
C20	475.00'	108.53'	N 11°43'06" W	108.29'
C21	675.00'	151.87'	N 69°54'42" E	151.55'

CURVE TABLE - REFERENCE PLAN (A)

CURVE # | RADIUS | ARC LENGTH | CHORD BEARING | CHORD LENGTH

© 2022 **horizens** Englisering All rights reserved

WARRANTY DEED

KNOW ALL PERSONS BY THESE PRESENTS

That we, NORTH EAST AGRICULTURAL TRUST, LLC, a Vermont Limited Liability Company, having a place of business at the Town of Derby in the County of Orleans and State of Vermont; DANIEL A. DAGESSE and IRENE L. DAGESSE of Derby in the County of Orleans and State of Vermont; RONALD P. PAPETTI of Fairfax in the County of Fairfax and State of Virginia; LISE V. PAPETTI ESCH of Folly Beach in the County of Charleston and State of South Carolina; ALBERT WESLEY MCKEE, III and ADRIANA ELIZABETH BAUDRY; AARON R. LARSEN and LESLEY E. RAE LARSEN; CHRIS SHAFFER and SARAH SHAFFER; KATHLEEN AHEARN and DAVID BARLOW; DONALD GREEN and PAMELA J. GREEN; DWIGHT ABBOTT and SONYA ABBOTT; PAUL CHAMBERS and ELIZABETH CHAMBERS and JOSEPH CICIA, JR., and BONNIE CICIA and DAVID MARC RIENDEAU all of Derby in the County of Orleans and State of Vermont, GRANTORS, in the consideration of One Dollar and other valuable consideration paid to our full satisfaction by the Town of Derby a Vermont municipality having its situs in the Town of Derby in the County of Orleans and State of Vermont, GRANTEE, by these presents do freely GIVE, GRANT, SELL, CONVEY AND CONFIRM unto the said GRANTEE, the Town of Derby and its successors and assigns forever, a certain piece of land in the Town of Derby, in the County of Orleans and State of Vermont, described as follows, viz:

Being a certain 50' wide parcel of land in the Town of Derby, County of Orleans, and State of Vermont, as depicted on a Survey entitled "Road Dedication Survey Prepared for Daniel Dagesse of Lands Encompassing Dairninaka Drive", by Horizons Engineering, dated March 3, 2022, project #S-19079, sheets 1 and 2 of 2, to be recorded in the Town of Derby Map records, and on said Survey, the land and premises herein conveyed are depicted as follows:

Beginning at a non-monumented roadway boundary point at the northwest corner of the herein described parcel in the existing westerly edge of Dairninaka Drive and the existing southerly edge of Darling Hill Road;

Thence proceeding on a bearing of N 67° 52' 25" E a distance of forty three and twenty nine hundredths feet (43.29') along the southerly edge of Darling Hill Road to a non-monumented roadway boundary point;

Thence proceeding on a bearing of N 69° 35' 13" E a distance of six and ninety six hundredths feet (6.96') along the southerly edge of Darling Hill Road to a non-monumented roadway boundary point in the easterly edge of Dairninaka Drive;

Thence turning and proceeding on a bearing of S 27° 28° 07° E a distance of five and ninety six hundredths feet (5.96') to a non-monumented roadway boundary point;

Thence proceeding on a bearing of S 48° 45° 51° E a distance of twenty one and thirty seven hundredths feet (21.37') to a non-monumented roadway boundary point;

DAVIES LAW, PLC.

PO. BOX 303

3ARTON, VERMONT 05822

802-525-3766

Thence proceeding on a bearing of S 73° 30' 14" E a distance of forty and thirty four hundredths feet (40.34') to a non-monumented roadway boundary point;

Thence proceeding on a bearing of S 89° 16' 04" E a distance of ninety and sixty hundredths feet (90.60') to a non-monumented roadway boundary point;

Thence proceeding on a bearing of N 83° 42' 31" E a distance of sixty five and eighty four hundredths feet (65.84') to a non-monumented roadway boundary point;

Thence proceeding on a bearing of N 77° 38' 33" E a distance of ninety two and twenty two hundredths feet (92.22') to a non-monumented roadway boundary point;

Thence proceeding on a bearing of N 85° 45° 20° E a distance of fifty seven and thirty eight hundredths feet (57.38') to a non-monumented roadway boundary point;

Thence proceeding on a bearing of S 74° 46' 03" E a distance of sixty three and seventy hundredths feet (63.70') to a non-monumented roadway boundary point;

Thence proceeding on a bearing of S 47° 55' 51" E a distance of fifty one and ninety four hundredths feet (51.94') to a non-monumented roadway boundary point;

Thence proceeding on a bearing of S 33° 10' 13" E a distance of two hundred six and one hundredths feet (206.01') to a non-monumented rōadway boundary point;

Thence proceeding on a bearing of S 36° 02' 22" E a distance of one hundred twenty five and thirty eight hundredths feet (125.38') to a non-monumented roadway boundary point;

Thence proceeding on a bearing of S 28° 32' 41" E a distance of sixty and eighty eight hundredths feet (60.88') to a non-monumented roadway boundary point;

Thence proceeding on a bearing of S 17 $^{\circ}$ 15' 20" E a distance of sixty three and thirty two hundredths feet (63.32') to a non-monumented roadway boundary point;

Thence proceeding on a bearing of S 12° 20' 20" E a distance of one hundred forty four and nineteen hundredths feet (144.19') to a non-monumented roadway boundary point;

Thence proceeding on a bearing of S 16° 38' 00" E a distance of two hundred fifty two and twenty eight hundredths feet (252.28') to a non-monumented roadway boundary point;

Thence proceeding through a curve to the right having a radius of five hundred twenty five and zero hundredths feet (525.00') and a length of one hundred three and seventy four hundredths feet (103.74') whose chord bears S 12° 36' 11'' E a distance of one hundred three and fifty seven hundredths feet (103.57') to a non-monumented roadway boundary point;

Thence proceeding through a curve to the right having a radius of five hundred twenty five and zero hundredths feet (525.00°) and a length of one hundred eighty three and sixty nine hundredths feet (183.69°) whose chord bears S 03° 04' 52" W a distance of one hundred eighty two and seventy five hundredths feet (182.75°) to a non-monumented roadway boundary point;

Thence proceeding on a bearing of S 13° 10° 12° W a distance of ninety and ten hundredths feet (90.10') to a point marked by a rebar found;

DAVIES LAW, PLC.
RO, BOX 303

JARTON, VERMONT 05822
802-525-3766

Thence proceeding on a bearing of S 13° 02' 51" W a distance of one hundred nine and sixty four hundredths feet (109.64') to a non-monumented roadway boundary point;

Thence proceeding on a bearing of S 16° 55' 08" W a distance of three hundred fifty six and seventy hundredths feet (356.70') to a non-monumented roadway boundary point;

Thence proceeding on a bearing of S 12° 06' 10" W a distance of two hundred six and fifty six hundredths feet (206.56') to a non-monumented roadway boundary point;

Thence proceeding on a bearing of S 13° 54' 48" W a distance of one hundred and eleven hundredths feet (100.11') to a non-monumented roadway boundary point;

Thence proceeding on a bearing of S 15° 33' 13" W a distance of one hundred ten and seventy eight hundredths feet (110.78') to a non-monumented roadway boundary point;

Thence proceeding through a curve to the left having a radius of twenty and zero hundredths feet (20.00') and a length of twenty one and fifty five hundredths feet (21.55') whose chord bears S 15° 18' 34" E a distance of twenty and fifty two hundredths feet (20.52') to a non-monumented roadway boundary point;

Thence proceeding through a curve to the right having a radius of seventy five and zero hundredths feet (75.00') and a length of sixty one and thirty five hundredths feet (61.35') whose chord bears S 22° 44' 15" E a distance of fifty nine and sixty six hundredths feet (59.66') to a non-monumented roadway boundary point;

Thence proceeding through a curve to the left having a radius of twenty and zero hundredths feet (20.00') and a length of twenty one and fifty two hundredths feet (21.52') whose chord bears S 30° 07' 47" E a distance of twenty and fifty hundredths feet (20.50') to a non-monumented roadway boundary point;

Thence proceeding on a bearing of S 60° 57' 26" E a distance of one hundred forty one and thirty nine hundredths feet (141.39') to a non-monumented roadway boundary point;

Thence proceeding through a curve to the left having a radius of six hundred seventy four and ninety eight hundredths feet (674.98') and a length of three hundred eight and twenty two hundredths feet (308.22') whose chord bears S 74° 03' 57'' E a distance of three hundred five and fifty four hundredths feet (305.54') to a non-monumented roadway boundary point;

Thence proceeding through a curve to the left having a radius of six hundred twenty five and zero hundredths feet (625.00') and a length of three hundred thirty seven and fifty four hundredths feet (337.54') whose chord bears N 77 $^{\circ}$ 22' 54" E a distance of three hundred thirty three and forty five hundredths feet (333.45') to a non-monumented roadway boundary point;

Thence proceeding through a curve to the left having a radius of six hundred twenty five and zero hundredths feet (625.00') and a length of three hundred eight and ninety hundredths feet (308.90') whose chord bears N 47° 45° 04° E a distance of three hundred five and seventy seven hundredths feet (305.77') to a non-monumented roadway boundary point;

Thence proceeding through a curve to the left having a radius of ninety and zero hundredths feet (90.00') and a length of fifty five and thirty seven hundredths feet (55.37') whose chord bears N 15° 58' 01" E a distance of fifty four and fifty hundredths feet (54.50') to a non-monumented roadway boundary point;

DAVIES LAW, PLC-RO, BOX 303 IARTON, VERMONT 05822 802-525-3766 Thence proceeding on a bearing of N 19° 53' 34" W a distance of forty six and twenty four hundredths feet (46.24') to a non-monumented roadway boundary point;

Thence turning and proceeding on a bearing of N 70° 06' 26" E a distance of fifty and zero hundredths feet (50.00') to a non-monumented roadway boundary point;

Thence turning and proceeding on a bearing of S 19° 53' 34" E a distance of thirty three and forty one hundredths feet (33.41') to a non-monumented roadway boundary point;

Thence turning and proceeding on a bearing of S 87° 01' 16" E a distance of thirty three and forty one hundredths feet (33.41') to a non-monumented roadway boundary point;

Thence turning and proceeding on a bearing of S 02° 58' 44" W a distance of fifty and zero hundredths feet (50.00') to a non-monumented roadway boundary point;

Thence turning and proceeding on a bearing of N 87° 01' 16" W a distance of twenty four and sixty seven hundredths feet (24.67') to a non-monumented roadway boundary point;

Thence turning and proceeding through a curve to the right having a radius of one hundred forty and zero hundredths feet (140.00') and a length of sixty three and thirty two hundredths feet (63.32') whose chord bears S 20° 38' 09" W a distance of sixty two and seventy eight hundredths feet (62.78') to a non-monumented roadway boundary point;

Thence proceeding on a bearing of S 28° 06' 05" W a distance of twenty three and ninety six hundredths feet (23.96') to a non-monumented roadway boundary point;

Thence proceeding on a bearing of S 35° 46' 40" W a distance of seventy seven and eighty eight hundredths feet (77.88') to a non-monumented roadway boundary point;

Thence proceeding on a bearing of S 44° 24' 20" W a distance of eighty six and twenty five hundredths feet (86.25') to a non-monumented roadway boundary point;

Thence proceeding on a bearing of S 52° 36' 30" W a distance of ninety seven and forty five hundredths feet (97.45') to a non-monumented roadway boundary point;

Thence proceeding on a bearing of S 63° 03' 05" W a distance of seventy one and thirty one hundredths feet (71.31') to a non-monumented roadway boundary point;

Thence proceeding on a bearing of S 69° 18' 35" W a distance of seventy four and twenty six hundredths feet (74.26') to a non-monumented roadway boundary point;

Thence proceeding on a bearing of S 74° 12' 40" W a distance of thirty two and fifty six hundredths feet (32.56') to a non-monumented roadway boundary point;

Thence proceeding on a bearing of S 77° 15' 50" W a distance of forty five and twenty three hundredths feet (45.23') to a non-monumented roadway boundary point;

Thence proceeding through a curve to the right having a radius of six hundred seventy five and zero hundredths feet (675.00') and a length of one hundred eighty two and thirteen hundredths feet (182.13') whose chord bears S 84° 05' 14" W a distance of one hundred eighty one and fifty eight hundredths feet (181.58') to a non-monumented roadway boundary point;

Thence proceeding on a bearing of S 86° 00' 35" W a distance of sixty six and fifty three hundredths feet (66.53') to a non-monumented roadway boundary point;

Thence proceeding on a bearing of N 78° 58' 40" W a distance of eighty five and seventeen one hundredths feet (85.17') to a non-monumented roadway boundary point;

Thence proceeding on a bearing of N 72° 35' 55" W a distance of fifty three and eighty one hundredths feet (53.81') to a non-monumented roadway boundary point;

Thence proceeding on a bearing of N 63° 34' 15" W a distance of one hundred forty one and twenty three hundredths feet (141.23') to a non-monumented roadway boundary point;

Thence proceeding on a bearing of N 60° 57' 26" W a distance of one hundred forty one and twenty eight hundredths feet (141.28') to a non-monumented roadway boundary point;

Thence proceeding through a curve to the left having a radius of twenty and zero hundredths feet (20.00') and a length of twenty one and fifty seven hundredths feet (21.57') whose chord bears S 88° 08' 38" W a distance of twenty and fifty four hundredths feet (20.54') to a non-monumented roadway boundary point;

Thence proceeding through a curve to the right having a radius of seventy five and zero hundredths feet (75.00') and a length of forty five and fifteen hundredths feet (45.15') whose chord bears S 74° 29' 34" W a distance of forty four and forty eight hundredths feet (44.48') to a non-monumented roadway boundary point;

Thence proceeding through a curve to the right having a radius of seventy five and zero hundredths feet (75.00') and a length of one hundred sixteen and eighty two hundredths feet (116.82') whose chord bears N 43° 38' 12" W a distance of one hundred five and thirty six hundredths feet (105.36') to a non-monumented roadway boundary point;

Thence proceeding through a curve to the right having a radius of seventy five and zero hundredths feet (75.00') and a length of ninety nine and eighty seven hundredths feet (99.87') whose chord bears N 39° 07' 58" E a distance of ninety two and sixty five hundredths feet (92.65') to a non-monumented roadway boundary point;

Thence proceeding through a curve to the left having a radius of twenty and zero hundredths feet (20.00') and a length of twenty one and fifty five hundredths feet (21.55') whose chord bears N 46° 25' 00" E a distance of twenty and fifty two hundredths feet (20.52') to a non-monumented roadway boundary point;

Thence proceeding on a bearing of N 15° 33' 13'' E a distance of one hundred ten and seven hundredths feet (110.07') to a non-monumented roadway boundary point;

Thence proceeding on a bearing of N 10° 47' 10'' E a distance of sixty seven and seventy four hundredths feet (67.74') to a non-monumented roadway boundary point;

Thence proceeding on a bearing of N 12° 40' 10" E a distance of one hundred twenty and eighteen hundredths feet (120.18') to a non-monumented roadway boundary point;

Thence proceeding on a bearing of N 13° 47' 10" E a distance of one hundred eighteen and fifty eight hundredths feet (118.58') to a non-monumented roadway boundary point;

Thence proceeding on a bearing of N $14\,^{\circ}$ 04' 40" E a distance of seventy nine and fifty one hundredths feet (79.51') to a non-monumented roadway boundary point;

DAVIES LAW, PLC.

RO. BOX 303

3ARTON, VERMONT 05822

802-525-3766

Thence proceeding on a bearing of N 17° 13' 40" E a distance of two hundred forty eight and sixty nine hundredths feet (248.69') to a non-monumented roadway boundary point;

Thence proceeding on a bearing of N 14° 57' 15" E a distance of one hundred thirty six and eighty five hundredths feet (136.85') to a non-monumented roadway boundary point;

Thence proceeding on a bearing of N $13\,^\circ$ 10' 12'' E a distance of ninety and twelve hundredths feet (90.12') to a non-monumented roadway boundary point;

Thence proceeding through a curve to the left having a radius of four hundred seventy five and zero hundredths feet (475.00') and a length of one hundred fifty one and fifty hundredths feet (151.50') whose chord bears N 03° 57' 51" E a distance of one hundred fifty and eighty six hundredths feet (150.86') to a non-monumented roadway boundary point;

Thence proceeding on a bearing of N 13° 39' 15" W a distance of one hundred thirty one and twenty six hundredths feet (131.26') to a non-monumented roadway boundary point;

Thence proceeding on a bearing of N 17° 19' 50" W a distance of one hundred ten and twenty one hundredths feet (110.21') to a non-monumented roadway boundary point;

Thence proceeding on a bearing of N 16° 56' 11" W a distance of one hundred seventeen and ninety four hundredths feet (117.94') to a non-monumented roadway boundary point;

Thence proceeding on a bearing of N 16° 11' 43" W a distance of fifty seven and sixty one hundredths feet (57.61') to a non-monumented roadway boundary point;

Thence proceeding on a bearing of N 07° 34' 19" W a distance of ninety three and forty one hundredths feet (93.41') to a non-monumented roadway boundary point;

Thence proceeding on a bearing of N 20° 40' 15" W a distance of thirty nine and eighty five one hundredths feet (39.85') to a non-monumented roadway boundary point;

Thence proceeding on a bearing of N 27° 41' 55" W a distance of forty eight and eighty one hundredths feet (48.81') to a non-monumented roadway boundary point;

Thence proceeding on a bearing of N 35° 24' 20" W a distance of one hundred thirty eight and seventy six one hundredths feet (138.76') to a non-monumented roadway boundary point;

Thence proceeding on a bearing of N 35° 24' 20" W a distance of one hundred forty eight and thirty seven one hundredths feet (148.37') to a non-monumented roadway boundary point;

Thence proceeding on a bearing of N 33 $^{\circ}$ 52' 00" W a distance of fifty four and seventy two hundredths feet (54.72') to a non-monumented roadway boundary point;

Thence proceeding on a bearing of N 60° 18' 00" W a distance of forty two and sixty eight one hundredths feet (42.68') to a non-monumented roadway boundary point;

Thence proceeding on a bearing of N $78\,^{\circ}$ 14' 30" W a distance of forty four and sixteen one hundredths feet (44.16') to a non-monumented roadway boundary point;

Thence proceeding on a bearing of S 81° 30' 50" W a distance of one hundred eighty three and sixteen one hundredths feet (183.16') to a non-monumented roadway boundary point;

DAVIES LAW, PLC.
RO, BOX 303

BARTON, VERMONT 05822
802-525-3766

Thence proceeding on a bearing of N 86° 05' 30" W a distance of one hundred one and thirty four one hundredths feet (101.34') to a non-monumented roadway boundary point;

Thence proceeding on a bearing of N 73° 30' 14" W a distance of fifty eight and twenty two hundredths feet (58.22') to a non-monumented roadway boundary point;

Thence proceeding on a bearing of N 48° 45' 51'' W a distance of forty one and seventy four hundredths feet (41.74') to a non-monumented roadway boundary point;

Thence proceeding on a bearing of N 27° 28' 07" W a distance of twenty and twenty four hundredths feet (20.24') to the point of beginning.

The land and premises herein conveyed containe 5.20 acres, more or less, and it is the intent of all of the parties hereto that the land and premises herein conveyed shall be utilized Town of Derby for roadway purposes.

Reference is hereby made to a certain Warranty Deed dated April 9, 2022 and recorded in Book 306, Pages 222-230 of the Town of Derby Land Records from Nelson Farms, Inc., to NORTH EAST AGRICULTURAL TRUST, LLC.

Reference is hereby made to a certain Warranty Deeds dated June 1, 1999 and recorded in Book 161, Pages 219-229 of the Town of Derby Land Records from Bonneau & Morin, to DANIEL A. DAGESSE and IRENE L. DAGESSE.

Reference is hereby made to a certain Warranty Deed dated August 13, 2007 and recorded in Book 224, Pages 359-361 of the Town of Derby Land Records from Gail J. Papetti to Gail J. Papetti, now deceased and RONALD P. PAPETTI.

Reference is hereby made to a certain Warranty Deed dated August 13, 2007 and recorded in Book 224, Pages 356-358 of the Town of Derby Land Records from Gail J. Papetti to Gail J. Papetti, now deceased and LISE V. PAPETTI ESCH.

Reference is hereby made to a certain Warranty Deed dated November 16, 2021 and recorded in Book 216, Pages 447-449 of the Town of Derby Land Records from James Holcomb and Jean Holcomb to ALBERT WESLEY MCKEE, III and ADRIANA ELIZABETH BAUDRY.

Reference is hereby made to a certain Warranty Deed dated April 6, 2018 and recorded in Book 281, Pages 645-647 of the Town of Derby Land Records from Timothy P. Sevall and Lynn T. Sevall to AARON R. LARSEN and LESLEY E. RAE LARSEN.

Reference is hereby made to a certain Warranty Deed dated January 25, 2006 and recorded in Book 212, Pages 454-456 of the Town of Derby Land Records from Daniel A. Dagesse and Irene L. Dagesse to CHRIS SHAFFER and SARAH SHAFFER.

Reference is hereby made to a certain Warranty Deed dated May 16, 2017 and recorded in Book 277, Pages 188-190 of the Town of Derby Land Records from Richard L. Isabelle to KATHLEEN AHEARN and DAVID BARLOW.

Reference is hereby made to a certain Warranty Deed dated July 16, 2020 and recorded in Book 294, Pages 121-123 of the Town of Derby Land Records from Ben James Bruce and Alexandria Francis Bruce to DONALD GREEN.

Reference is hereby made to a certain Warranty Deed dated October 20, 2022 and recorded in Book 309, Pages 343-346 of the Town of Derby Land Records from George A. Brown and Charlotte V. Lewis to DWIGHT ABBOTT and SONYA ABBOTT.

DAVIES LAW, PLC.

RO. BOX 303

IARTON, VERMONT 05822

802-525-3766

Reference is hereby made to a certain Warranty Deed dated September 15, 2017 and recorded in Book 279, Pages 246-248 of the Town of Derby Land Records from Daniel A. Dagesse and Irene L. Dagesse to PAUL CHAMBERS and ELIZABETH CHAMBERS.

Reference is hereby made to a certain Warranty Deed dated June 20, 2012 and recorded in Book 251, Pages 74-76 of the Town of Derby Land Records from Daniel A. Dagesse and Irene L. Dagesse to JOSEPH CICIA, JR., and BONNIE CICIA.

Reference is hereby made to a certain Warranty Deed dated November 3, 2022 and recorded in Book 309, Pages 547-549 of the Town of Derby Land Records from Daniel A. Dagesse and Irene L. Dagesse to **DAVID MARC RIENDEAU**.

Reference is hereby made to the above mentioned deeds, to the references and descriptions therein contained and to the Derby Land Records for further and more complete description of the land and premises hereby conveyed.

TO HAVE AND TO HOLD said granted premises, with all the privileges and appurtenances thereof, to the said GRANTEE, the Town of Derby, and its heirs and assigns, to their own use and behoof forever:

And we, the said GRANTORS, NORTH EAST AGRICULTURAL TRUST, LLC; DANIEL A. DAGESSE and IRENE L. DAGESSE; RONALD P. PAPETTI; LISE V. PAPETTI ESCH; ALBERT WESLEY MCKEE, III, and ADRIANA ELIZABETH BAUDRY; AARON R. LARSEN and LESLEY E. RAE LARSEN; CHRIS SHAFFER and SARAH SHAFFER; KATHLEEN AHEARN and DAVID BARLOW; DONALD GREEN and PAMELA J. GREEN; DWIGHT ABBOTT and SONYA ABBOTT; PAUL CHAMBERS and ELIZABETH CHAMBERS; and JOSEPH CICIA, JR., and BONNIE CICIA, and DAVID MARC RIENDEAU for ourselves and our heirs, executors and administrators, do covenant with the said GRANTEE, the Town of Derby and its successors and assigns, that until the ensealing of these presents we are the sole owners of the premises, and have good right and title to convey the same in manner aforesaid, that they are FREE FROM EVERY ENCUMBRANCE; and we hereby engage to WARRANT AND DEFEND the same against all lawful claims whatever,

IN WITNESS WHEREOF, I hereunto set my hand and seal this and day of February , A.D. 2023.

Them Belley, NORTH EAST AGRICULTURAL TRUST, LLC

STATE OF VERMONT
ORLEANS COUNTY SS. At 57 Allows this 2 day of
Franklin Fohruary, A.D. 2023, Thomas J. Bellavance,
authorized agent of NORTH EAST AGRICULTURAL TRUST, LLC, personally
appeared, and acknowledged this instrument, by his sealed and
subscribed, to be his free act and deed and the free act and
Deed of NORTH EAST AGRICULTURAL TRUST, LLC

Before Me:

Notary Public

My Commission Expires 1-31-2025

157.0006.327

IN WITNESS WHEREOF, we hereunto set our hands and seals this day of Ochuan, A.D. 2023.
IRENE L. DAGESSE DANIEL A. DAGESSE
STATE OF VERMONT ORLEANS COUNTY SS. At DOVIDO this 1940 day of the county of the count
Before Ma: Malyna Streamt Notaty Public My Commission Expires 1-31-2023 #157.0004844
IN WITNESS WHEREOF, I hereunto set my hand and seal this day of January, A.D. 2023.
RONALD P. PAPETTI STATE OF VERMONT ORLEANS COUNTY SS. At W. Store this day of appeared, and he acknowledged this instrument, by him sealed and subscribed to be his free act and deed. MY O Before Me: NOTE THIS DAY OF THE PROPERTY PUBLIC NOTES OF THE
STATE OF VERMONT Welston (F) ORLEANS COUNTY SS. At The UPS Store this 03 day of A.D. 2023 LISE V. PAPETTI ESCH personally appeared, and she each acknowledged this instrument, by her sealed and subscribed, to be her free act and deed. My Comm. Exp. Of My Commission Expires 66-21-231 IN WITNESS WHEREOF, we hereunto set our hands and seals this day of Three 444, A.D. 2023.

DAVIES LAW, PLC. RO. BOX 303 BARTON, VERMONT 05822 802-525-3766

	Abriana Elizabeth Baudry Albert Wesley MCKEE, III
Мдх	STATE OF VERMONTS: STATE OF VERMONTS: STATE OF VERMONTS: ORLEANSS! COUNTY SS. At ALBERT WESLEY MCKEE, III and ADRIANS ELIZABETH BAUDRY personally appeared, and they each acknowledged this instrument, by them sealed and subscribed, to be their free act and deed.
	JHON PAUL RIOS-GILL: MOTADY DIDLIC OF NEW 1505CV Notary Public
	JHON PAUL RIOS-GILLS NOTARY PUBLIC OF NEW JERSEY Commission # 50094003 My Commission Expires 11/14/2023 My Commission Expires 11/14/2023
	IN WITNESS WHEREOF, we hereunto set our hands and seals this day of Agavery , A.D. 2023.
	ARON D. LARSEN LESLEY E. RAE LARSEN
	STATE OF VERMONT ORLEANS COUNTY SS. At One this day of A.D. 2023, AARON R. LARSEN and LESLEY E. RAE LARSEN personally appeared, and they each acknowledged this instrument, by them sealed and subscribed, to be their free act and deed.
	Before Me: Cencer Stone Notary Public My Commission Expires 1-31-2023 H 157.000+708
	IN WITNESS WHEREOF, we hereunto set our hands and seals this day of January, A.D. 2023.
	CHRIS SHAFFER SARAH SHAFFER SARAH SHAFFER
	STATE OF VERMONT ORLEANS COUNTY SS. At 10164 this 13 day of January A.D. 2023 CHRIS SHAFFER and SARAH SHAFFER personally appeared, and they each acknowledged this instrument, by them sealed and subscribed, to be their free act and deed.
	Before Me: Dancy Stone Notary Public My Commission Expires /- 3/- 2023
	# 157,0004708

DAVIES LAW, PLC. RO. BOX 303 JARTON, VERMONT 05822 802-525-3766

THE PARTITION OF THE PA
5th IN WITNESS WHEREOF, we hereunto set our hands and seals this day of January, A.D. 2023.
Hathleen Ahoakn all Ballow KATHLEEN AHEARN DAVID BARLOW
STATE OF VERMONT ORLEANS COUNTY SS. At Derby this 5 day of January, A.D. 2023, KATHLEEN AHEARN and DAVID BARLOW personally appeared, and they each acknowledged this instrument, by them sealed and subscribed, to be their free act and deed.
Before Me: Fore Mous Notary Public My Commission Expires _ 1/31/23
157.0004809
IN WITNESS WHEREOF, we hereunto set our hands and seals this it day of January, A.D. 2023.
Monald GREEN PAMELA J. GREEN
,
ORLEANS COUNTY SS. At Orlow this day of ONOCO A.D. 202 , DONALD GREEN and PAMELA J. GREEN personally appeared, and they each acknowledged this instrument, by them sealed and subscribed, to be their free act and deed.
Before Me: Maly Julic My Commission Expires 1-31-3033 # 157.0004844
IN WITNESS WHEREOF, we hereunto set our hands and seals this 5th day of, A.D. 2023.
In the Samuelt
DWIGHT ABBOTT SONYA ABBOTT
STATE OF VERMONT ORLEANS COUNTY SS. At Derby this 5 day of January A.D. 2023, DWIGHT ABBOTT and SONYA ABBOTT personally appeared, and they each acknowledged this instrument, by them sealed and subscribed, to be their free act and deed.
Before Me: fayenbrus
My Commission Expires 131 2023
157 000 48779

DAVIES LAW, PLC. PO. BOX 303 SARTON, VERMONT 05822 802-525-3766

	IN WITNESS WHEREOF, we hereunto set our hands and seals this 5th day of January , A.D. 2023 .
	Sull a gran
	PAUL CHAMBERS ELIZABETH CHAMBERS
	STATE OF VERMONT OBLEANS COUNTY SS. At Derby this day of January A.D. 2023, PAUL CHAMBERS and ELIZABETH CHAMBERS personally appeared, and they each acknowledged this instrument, by them sealed and subscribed, to be their free act and deed.
	Before Me: Levenom
	Before Me: Notally Public Notally Not
	#187.0004809
	IN WITNESS WHEREOF, we hereunto set our hands and seals this day of, A.D. 202_3
	JOSEPH CICIA, JR. BONNIE CICIA
	STATE OF VERMONT ORLEANS COUNTY SS. At Derby this 3rd day of Tangary, A.D. 2023, JOSEPH CICIA, JR., and ECNNIE CICIA personally appeared, and they each acknowledged this instrument, by them sealed and subscribed, to be their free act and deed.
	Before Me: day 1) Cours
	My Commission Expires 131 2023 世 157.0004809
	IN WITNESS WHEREOF, I hereunto set my hand and seal this 4th day of January, A.D. 2023. DAVID MARC RIENDEAU
Vormont Pror	STATE OF VERMONT ORLEANS COUNTY SS. At Derby this 4th day of erly Transfer Tanquay, A.D. 2023, DAVID MARC RIENDEAU personally
32 V.S.A -ACKNOW	Chappagared, and he acknowledged this instrument, by him sealed and
	Board of Health Cert. Rec.'d.
Vt. Land Use & Develop Return No 2023-2	ment Plans Act Cert. Rec'd. Before Me: Joyellary Public 3
Signed Maulah	My Commission Expires 131 2003
DateFEBRUARY	9, 2023 ≠ 157-000 4809
	DERLY, VT TOWN CLERK'S OFFICE
F 19	FEBRUARY 9 RECEIVED FOR RECORD 2023
PO. BOX 303	at 10 Gick 15 minutes A M
ARTON, VERMONT 05822 802-525-3766	and recorded in Book 310 Page 542-553
VVI363-3130	Maura Strange
	ASSISTANT Town Clark