District Certcode 1002-0

CERTIFICATE OF HIGHWAY MILEAGE YEAR ENDING FEBRUARY 10, 2020

Fill out form, make and file copy with the Town Clerk, and mail ORIGINAL, before February 20, 2020 to: Vermont Agency of Transportation, Division of Policy, Planning and Intermodal Development, Mapping Section 219 N. Main Street, Barre, VT 05641.

We, the members of the legislative body of BARTON

in ORLEANS

County

on an oath state that the mileage of highways, according to Vermont Statutes Annotated, Title 19, Section 305, added 1985, is as follows:

PART I - CHANGES TOTALS - Please fill in and calculate totals.

•
S.M.

^{*} Mileage for Class 1 Lane, Class 4, and Legal Trail classifications are NOT included in total,

PART II - INFORMATION AND DESCRIPTION OF CHANGES SHOWN ABOVE.

1. NEW HIGHWAYS: Please attach Selectmen's "Certificate of Completion and Opening

Received

FEB 11 2020

2. DISCONTINUED: Please attach SIGNED copy of proceedings (minutes of meeting).

Policy, Planning & Intermodel Development Division

3. RECLASSIFIED/REMEASURED: Please attach SIGNED copy of proceedings (minutes of meeting). 0.017 mi VT-16, now in Village (as CLI Town Huy) due to charter changing Village/Town Boundary

4. SCENIC HIGHWAYS: Please attach a copy of order designating/discontinuing Scenic Highways.

IF THERE ARE NO CHANGES IN MILEAGE: Check box and sign below.

PART III - SIGNATURES - PLEASE SIGN.

Selectmen/ Aldermen/ Trustees Signatures:

Date Filed: 2/5/2020

Please sign ORIGINAL and return it for Transportation signature.

AGENCY OF TRANSPORTATION APPROVAL:

Signed copy will be returned to T/C/V Clerk,

APPROVED:

E-SIGNED by Johnathan Croft on 2020-08-10 08:27:48 EDT Representative, Agency of Transportation

August 10, 2020 DATE:

Vermont Statutes Annotated

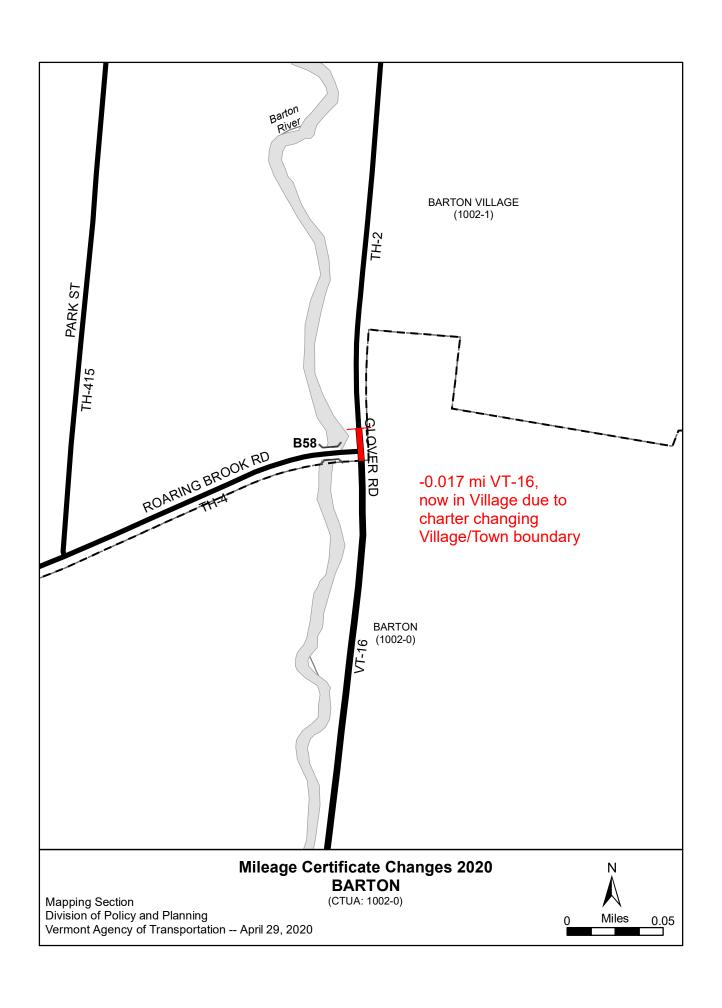
19 V.S.A. § 305. Measurement and inspection

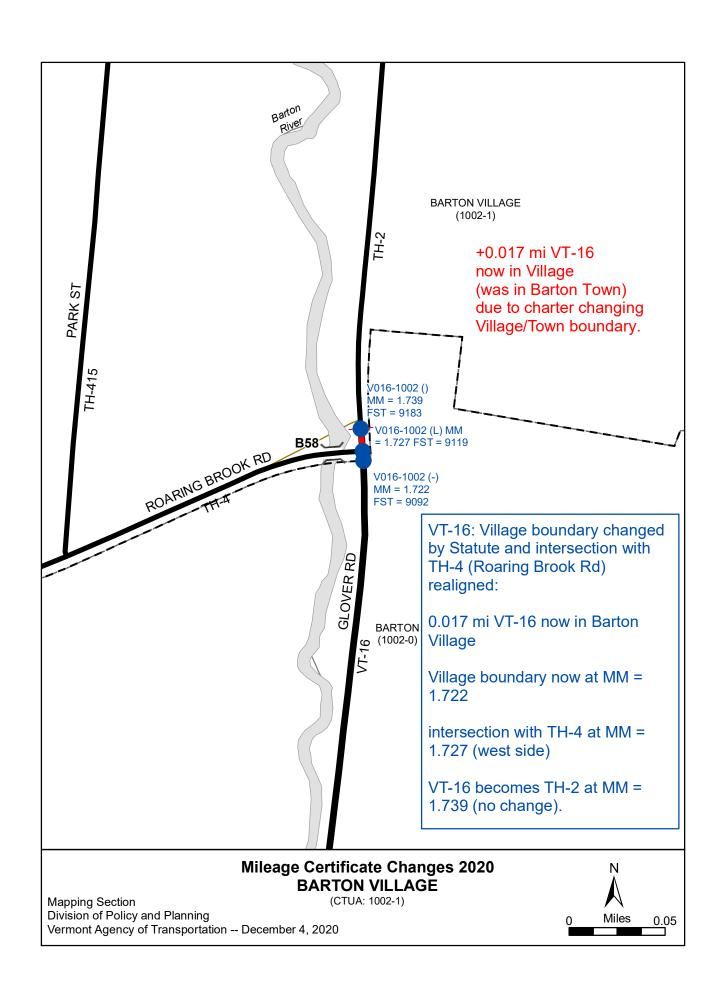
§ 305. Measurement and inspection

- (a) After reasonable notice to the selectboard, a representative of the agency may measure and inspect the class 1, 2, and 3 town highways in each town to verify the accuracy of the records on file with the agency. Upon request, the selectboard or their designee shall be permitted to accompany the representative of the agency during the measurement and inspection. The agency shall notify the town when any highway, or portion of a highway, does not meet the standards for its assigned class. If the town fails, within one year, to restore the highway or portion of the highway to the accepted standard, or to reclassify, or to discontinue, or develop an acceptable schedule for restoring to the accepted standards, the agency for purposes of apportionment under section 306 of this title shall deduct the affected mileage from that assigned to the town for the particular class of the road in question.
- (b) Annually, on or before February 10, the selectboard shall file with the town clerk a sworn statement of the description and measurements of all class 1, 2, 3, and 4 town highways and trails then in existence, including any special designation such as a throughway or scenic highway. When class 1, 2, 3, or 4 town highways, trails, or unidentified corridors are accepted, discontinued, or reclassified, a copy of the proceedings shall be filed in the town clerk's office and a copy shall be forwarded to the agency.
- (c) All class 1, 2, 3, and 4 town highways and trails shall appear on the town highway maps by July 1, 2015.
- (d) At least 45 days prior to first including a town highway or trail that is not clearly observable by physical evidence of its use as a highway or trail and that is legally established prior to February 10, 2006 in the sworn statement required under subsection (b) of this section, the legislative body of the municipality shall provide written notice and an opportunity to be heard at a duly warned meeting of the legislative body to persons owning lands through which a highway or trail passes or abuts.
- (e) The agency shall not accept any change in mileage until the records required to be filed in the town clerk's office by this section are received by the agency. A request by a municipality to the agency for a change in mileage shall include a description of the affected highway or trail, a copy of any surveys of the affected highway or trail, minutes of meetings at which the legislative body took action with respect to the changes, and a current town highway map with the requested deletions and additions sketched on it. A survey shall not be required for class 4 town highways that are legally established prior to February 10, 2006. All records filed with the agency are subject to verification in accordance with subsection (a) of this section.
- (f) The selectboard of any town who are aggrieved by a finding of the agency concerning the measurement, description, or classification of a town highway may appeal to the transportation board by filing a notice of appeal with the executive secretary of the transportation board.
- (g) The agency shall provide each town with a map of all of the highways in that town together with the mileage of each class 1, 2, 3, and 4 highway, as well as each trail, and such other information as the agency deems appropriate.

Excerpt of 19 V.S.A. § 305 - Measurement and inspection from Vermont Statutes Online located at - https://legislature.vermont.gov/statutes/section/19/003/00305

December 2019





Moulton, Sara

From:

Moulton, Sara

Sent:

Thursday, January 2, 2020 9:54 AM

To:

bartontown@comcast.net; skbmartin@hotmail.com

Subject:

Barton B58 Follow Up Question

Attachments:

Page_54_BartonVillageBO144933BartonVillageBHF02865Plans.pdf;

Barton_BoundaryQuestion.pdf

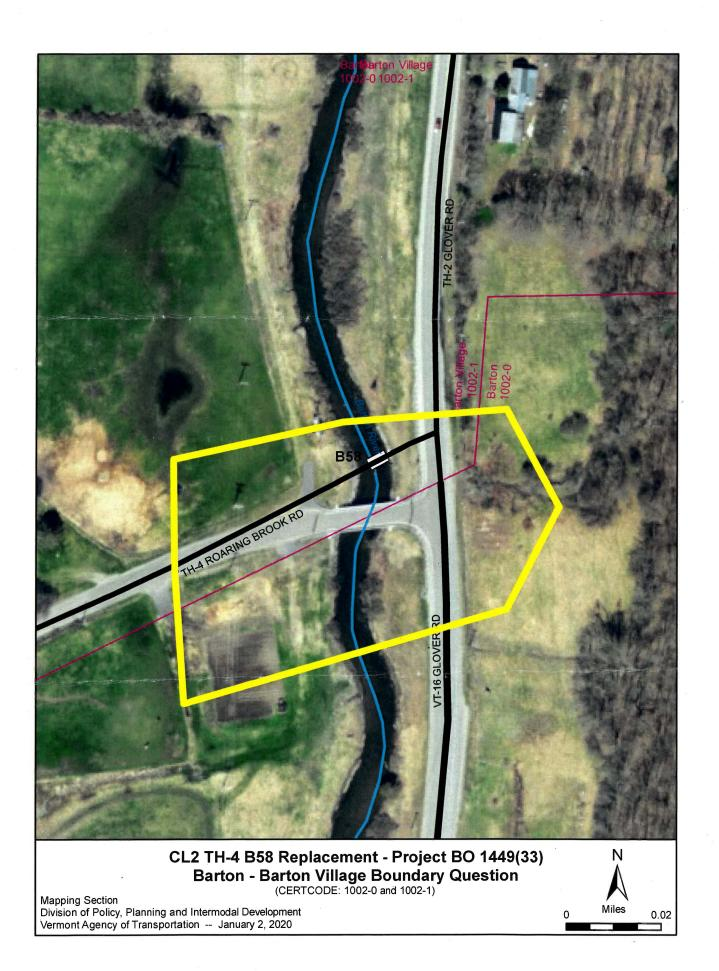
ATTN: Kristin Atwood, Barton Town Clerk and Sheila Martin, Barton Village Clerk,

We are preparing to mail the 2020 Mileage Certificates and are following up on the replacement and relocation of Bridge 58 on Class 2 TH-4 (Roaring Brook Rd). Did the Village and Town Boundary get moved as proposed on Page 54 of the project plans (attached)?

If the boundary did not get moved, should a portion of Class 2 TH-4 be allocated to the Town instead of the Village? I don't have to have the answer before I mail out the Certificates, but wanted to put the question to you in case it needs to be addressed and recorded on the Mileage Certificates for the Town and Village before they are returned to the VTrans Mapping Office.

Please let me know if you have any questions.

Sara Moulton, GISP | AOT GIS Professional III Vermont Agency of Transportation 219 N. Main St | Barre, VT 05641 sara.moulton@vermont.gov http://vtrans.vermont.gov/planning/maps



Moulton, Sara

From:

Croft, Johnathan

Sent:

Wednesday, December 11, 2019 2:36 PM

To:

Moulton, Sara; Trunzo, Michael

Subject:

RE: BARTON VILLAGE BO 1449(33) 13J078 ROARING BROOK RD.

Good afternoon Sara and Michael,

This is very interesting, as the boundary might have changed for the Village and would this also alter the point of the class 1 town highway and state highway. We need to reach out to the project manager and Right of Way to see what changes have truly been made here. The boundary could have changed and the class 1 – state highway break stays the same, or boundary updated and the break is moved, or possibly not changes were made. More investigation with the project manager and ROW is needed.

Johnathan

Johnathan Croft | Mapping Section Chief Vermont Agency of Transportation 219 North Main Street | Barre, VT 05641 802-828-2600 | johnathan.croft@vermont.gov



From: Moulton, Sara <Sara.Moulton@vermont.gov> Sent: Wednesday, December 11, 2019 2:21 PM

To: Croft, Johnathan < Johnathan.Croft@vermont.gov> **Cc:** Trunzo, Michael < Michael.Trunzo@vermont.gov>

Subject: FW: BARTON VILLAGE BO 1449(33) 13J078 ROARING BROOK RD.

I'm following up on Michael's note about the realignment of TH-4. Attached page 54 of the project plans is interesting. It notes a proposed realignment of the village/town boundary adjacent to the bridge.

Sara Moulton, GISP | AOT GIS Professional III Vermont Agency of Transportation 219 N. Main St | Barre, VT 05641 sara.moulton@vermont.gov http://vtrans.vermont.gov/planning/maps

From: Trunzo, Michael < Michael. Trunzo@vermont.gov >

Sent: Monday, December 9, 2019 10:19 AM

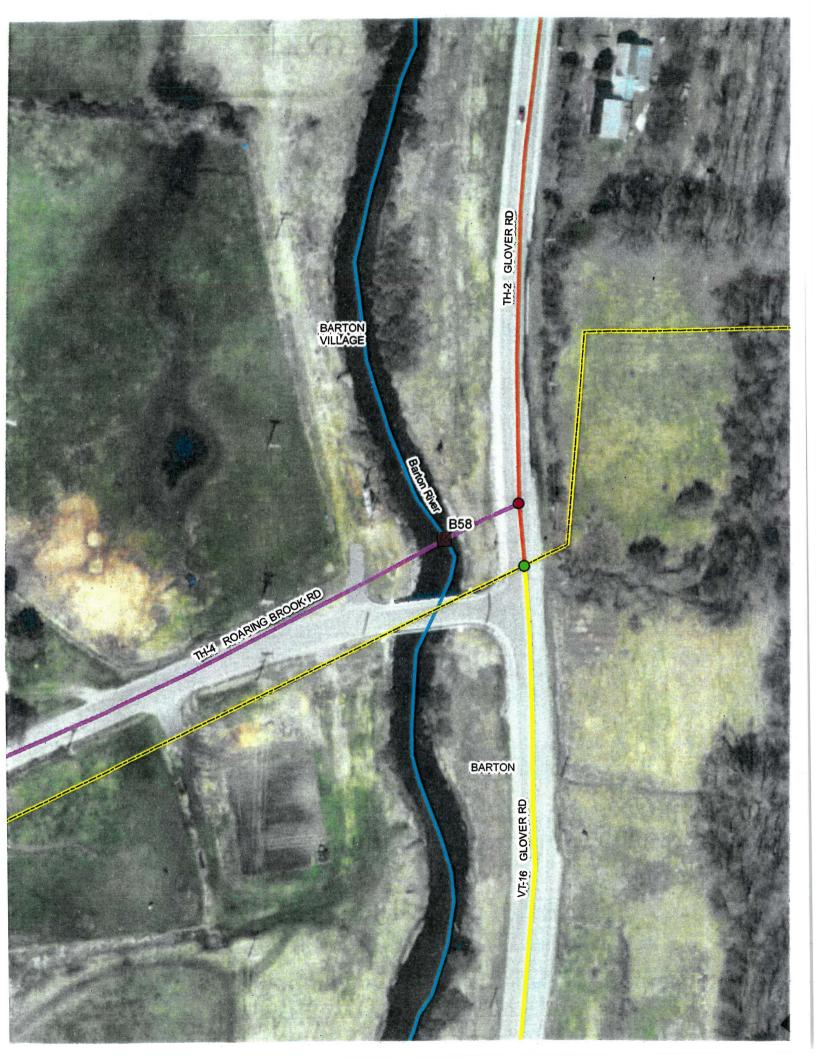
To: Moulton, Sara < Sara. Moulton@vermont.gov >

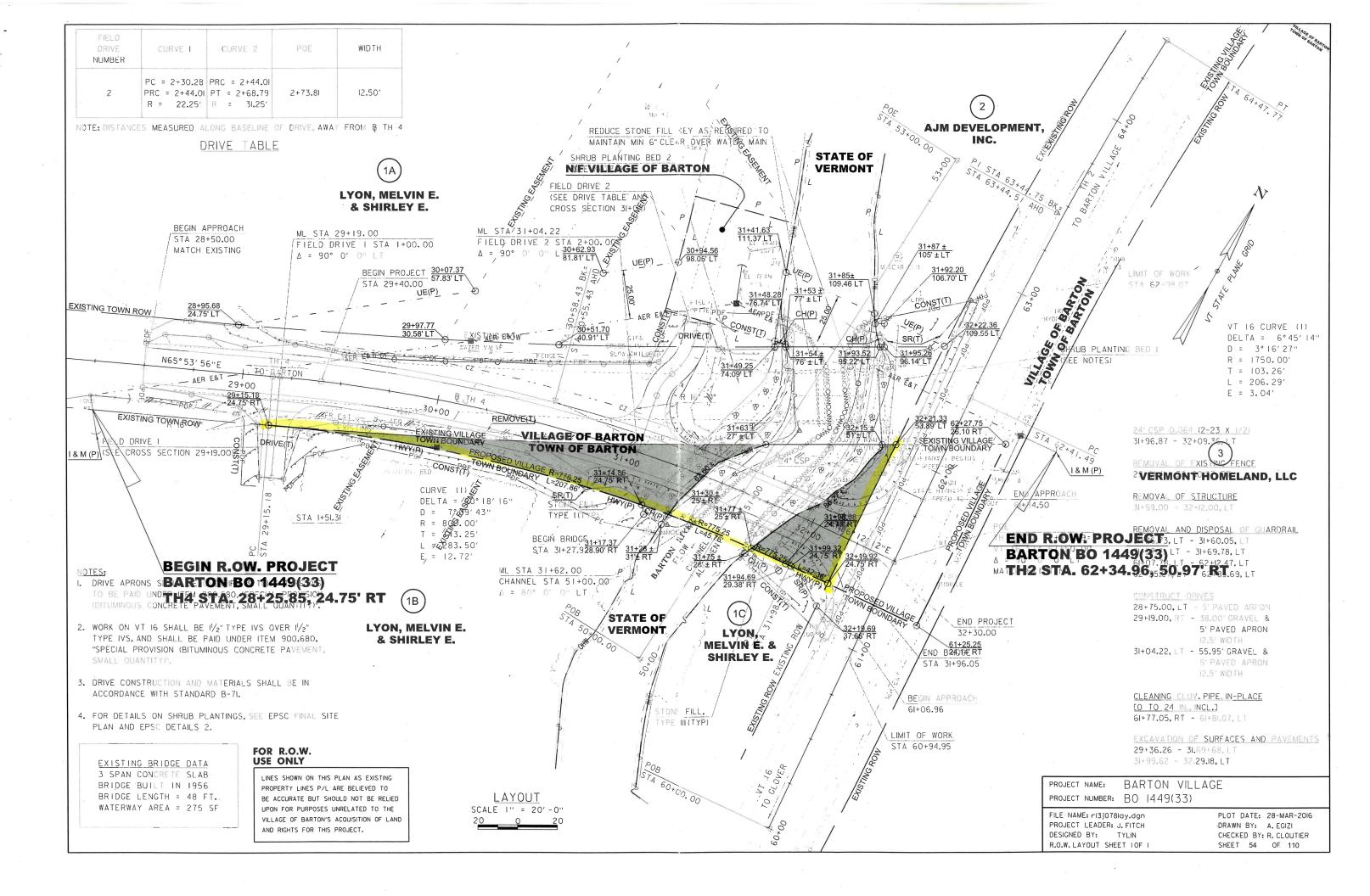
Subject: BARTON VILLAGE BO 1449(33) 13J078 ROARING BROOK RD.

Hi Sara,

B58 on TH-4 has been replaced on a new alignment.

Michael Trunzo - Mapping Section Vermont Agency of Transportaion 219 N Main St, Barre, VT 05641





SUMMARY OF SHEETS PROJECT COMPOSITE SHEETS: 1 - 6 BO 1449 (33) SHEETS: 7 - 54 BHF 0286 (5) SHEETS: 55 - 110

STATE OF VERMONT AGENCY OF TRANSPORTATION



PROPOSED IMPROVEMENT BRIDGE PROJECT

VILLAGE OF BARTON COUNTY OF ORLEANS

BARTON VILLAGE BO 1449 (33)

ROUTE NO : TH 4 (ROARING BROOK RD), RURAL MINOR COLLECTOR, CLASS 2 TOWN HIGHWAY

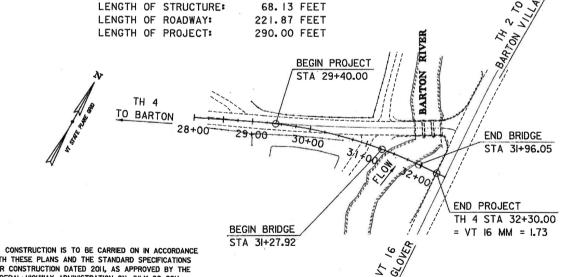
BRIDGE NO : 58

PROJECT LOCATION:

AT THE INTERSECTION OF TH-4 AND VT ROUTE 16

PROJECT DESCRIPTION: REMOVAL OF EXISTING STRUCTURE AND REPLACEMENT WITH A NEW STRUCTURE.

LENGTH OF STRUCTURE:



WITH THESE PLANS AND THE STANDARD SPECIFICATIONS FOR CONSTRUCTION DATED 2011, AS APPROVED BY THE FEDERAL HIGHWAY ADMINISTRATION ON JULY 20, 2011 FOR USE ON THIS PROJECT, INCLUDING ALL SUBSEQUENT REVISIONS AND SUCH REVISED SPECIFICATIONS AND SPECIAL PROVISIONS AS ARE INCORPORATED IN THESE

QUALITY ASSURANCE PROGRAM : LEVEL 2

SURVEYED BY : R. GILMAN

SURVEYED DATE : 06/12; 04/13; 04/14

DATUM

VERTICAL

NAVDRR

HORIZONTAL NAD 83 (2011)

BARTON VILLAGE BHF 0286 (5)

ROUTE NO: TH 2 (GLOVER ROAD), RURAL MAJOR COLLECTOR, CLASS I TOWN HIGHWAY

BRIDGE NO: 20

PROJECT LOCATION:

0.2 MILES SOUTH OF JUNCTION WITH US ROUTE 5

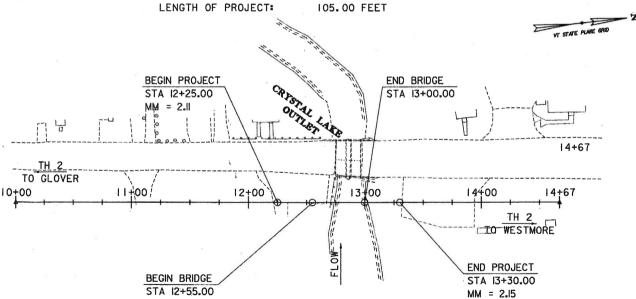
PROJECT DESCRIPTION: REMOVAL OF EXISTING STRUCTURE AND REPLACEMENT

WITH A NEW STRUCTURE ON EXISTING ALIGNMENT.

LENGTH OF STRUCTURE: LENGTH OF ROADWAY:

45.00 FEET 60.00 FEET

105.00 FEET





DIRECTOR OF PROJECT DELIVERY 16. NO DATE B/1/2016

PROJECT MANAGER :

DOUG BONNEAU, P.E.

CANADA

Commonwealth of

MASSACHUSETTS

VILLAGE

State of NEW HAMPSHIRE

State of

NEW YORK

BARTON VILLAGE BHF 0286 (5) BARTON VILLAGE

BO 1449 (33)

PROJECT NAME : PROJECT NUMBER :

BARTON VILLAGE BO 1449 (33) & BHF 0286 (5)

TYLININTERNATIONAL

SHEET I OF 110 SHEETS