District 8
Certcode 0615-1

#### CERTIFICATE OF HIGHWAY MILEAGE YEAR ENDING FEBRUARY 10, 2018

Fill out form, make and file copy with the Town Clerk, and mail ORIGINAL, before February 20, 2018 to: Vermont Agency of Transportation, Division of Policy, Planning and Intermodal Development, Mapping Section One National Life Drive, Montpelier, VT 05633.

We, the members of the legislative body of SWANTON VILLAGE in FRANKLIN County on an oath state that the mileage of highways, according to Vermont Statutes Annotated, Title 19, Section 305, added 1985, is as follows:

PART I - CHANGES TOTALS - Please fill in and calculate totals.

Town Highways	Previous Mileage	Added Mileage	Subtracted Mileage	Total	Scenic Highways
Class 1	2.639	0.017		2.656	0.000
Class 2	1.530			1.530	0.000
Class 3	7.18		0.02	7.16	0.000
State Highway	0.000			· -	0.000
Total	11.349		· · · · · · · · · · · · · · · · · · ·	11.346	0.000
Class 1 Lane	0.000	**************************************		-	
Class 4	0.00			-	0.000
Legal Trail	0.00	-		_	

<sup>\*</sup> Mileage for Class 1 Lane, Class 4, and Legal Trail classifications are NOT included in total.

PART II - INFORMATION AND DESCRIPTION OF CHANGES SHOWN ABOVE. Mileage totals by K. Alley
3/27/2018

- 1. NEW HIGHWAYS: Please attach Selectmen's "Certificate of Completion and Opening".
- 2. DISCONTINUED: Please attach SIGNED copy of proceedings (minutes of meeting).
- 3. RECLASSIFIED/REMEASURED: Please attach SIGNED copy of proceedings (minutes of meeting).

  0.02 mi CL3 TH-107 (Canada Rd) Reclassified as 0.017 mi CL1 TH-1. Correcting Northbound US-7 continuity
- 4. SCENIC HIGHWAYS: Please attach a copy of order designating/discontinuing Scenic Highways.

IF THERE ARE NO CHANGES IN MILEAGE: Check box and sign below. [ ]
PART III - SIGNATURES - PLEASE SIGN.  Selectmen/ Aldermen/ Trustees Signatures:
T/C/V Clerk Signature: Date Filed: 123-2018 Please sign ORIGINAL and return it for Transportation signature.
AGENCY OF TRANSPORTATION APPROVAL: Signed copy will be returned to T/C/V Clerk.  APPROVED:  Representative. Agency of Transportation  DATE:

#### Vermont Statutes Annotated

# Received

JAN 25 2018

Policy, Planning & Intermodal Development Division

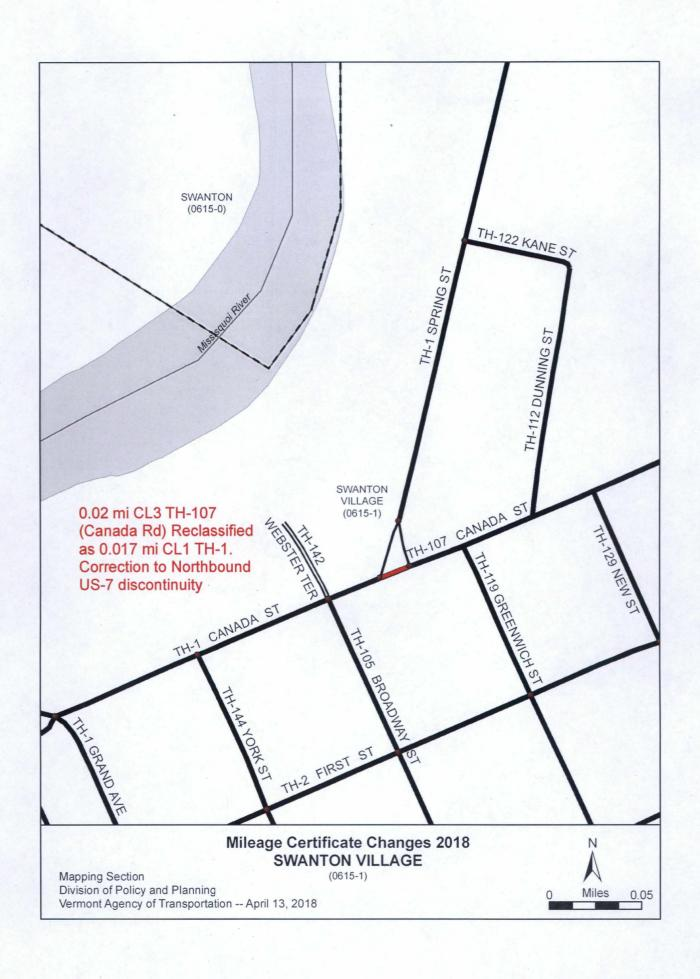
## 19 V.S.A. § 305. Measurement and inspection

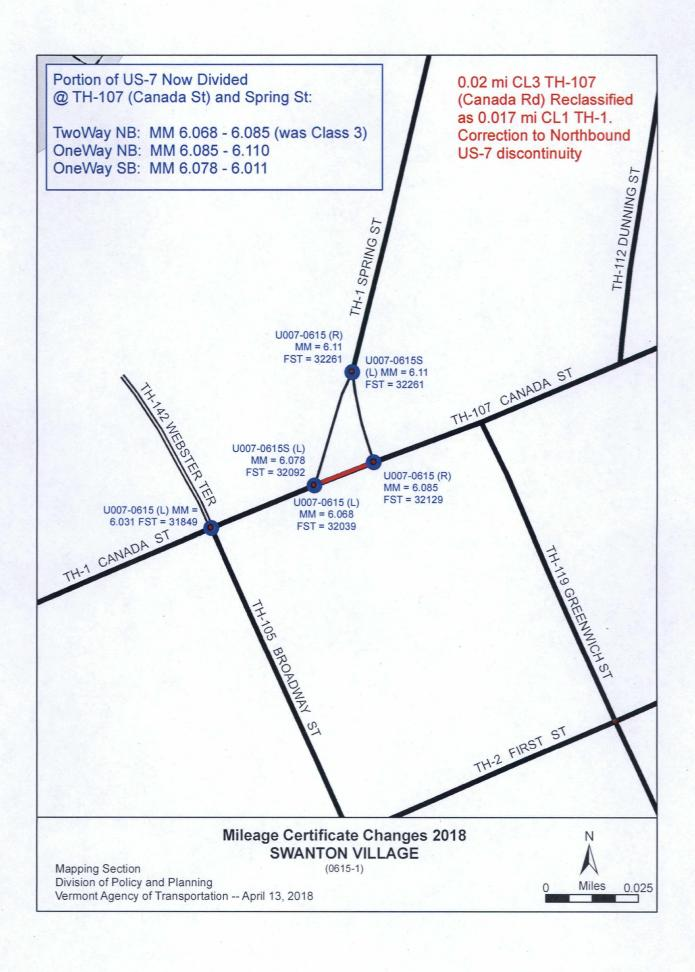
### § 305. Measurement and inspection

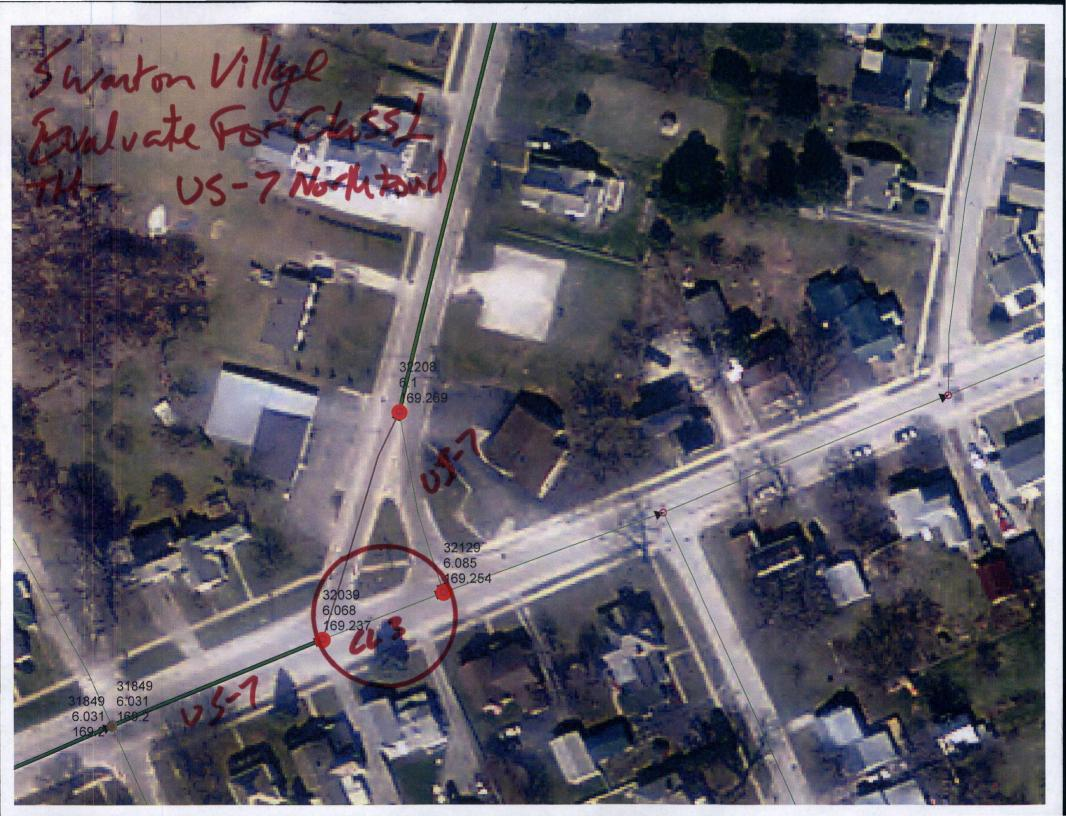
- (a) After reasonable notice to the selectboard, a representative of the agency may measure and inspect the class 1, 2, and 3 town highways in each town to verify the accuracy of the records on file with the agency. Upon request, the selectboard or their designee shall be permitted to accompany the representative of the agency during the measurement and inspection. The agency shall notify the town when any highway, or portion of a highway, does not meet the standards for its assigned class. If the town fails, within one year, to restore the highway or portion of the highway to the accepted standard, or to reclassify, or to discontinue, or develop an acceptable schedule for restoring to the accepted standards, the agency for purposes of apportionment under section 306 of this title shall deduct the affected mileage from that assigned to the town for the particular class of the road in question.
- (b) Annually, on or before February 10, the selectboard shall file with the town clerk a sworn statement of the description and measurements of all class 1, 2, 3, and 4 town highways and trails then in existence, including any special designation such as a throughway or scenic highway. When class 1, 2, 3, or 4 town highways, trails, or unidentified corridors are accepted, discontinued, or reclassified, a copy of the proceedings shall be filed in the town clerk's office and a copy shall be forwarded to the agency.
- (c) All class 1, 2, 3, and 4 town highways and trails shall appear on the town highway maps by July 1, 2015.
- (d) At least 45 days prior to first including a town highway or trail that is not clearly observable by physical evidence of its use as a highway or trail and that is legally established prior to February 10, 2006 in the sworn statement required under subsection (b) of this section, the legislative body of the municipality shall provide written notice and an opportunity to be heard at a duly warned meeting of the legislative body to persons owning lands through which a highway or trail passes or abuts.
- (e) The agency shall not accept any change in mileage until the records required to be filed in the town clerk's office by this section are received by the agency. A request by a municipality to the agency for a change in mileage shall include a description of the affected highway or trail, a copy of any surveys of the affected highway or trail, minutes of meetings at which the legislative body took action with respect to the changes, and a current town highway map with the requested deletions and additions sketched on it. A survey shall not be required for class 4 town highways that are legally established prior to February 10, 2006. All records filed with the agency are subject to verification in accordance with subsection (a) of this section.
- (f) The selectboard of any town who are aggrieved by a finding of the agency concerning the measurement, description, or classification of a town highway may appeal to the transportation board by filing a notice of appeal with the executive secretary of the transportation board.
- (g) The agency shall provide each town with a map of all of the highways in that town together with the mileage of each class 1, 2, 3, and 4 highway, as well as each trail, and such other information as the agency deems appropriate.

Excerpt of 19 V.S.A. § 305 - Measurement and inspection from Vermont Statutes Online located at – https://legislature.vermont.gov/statutes/section/19/003/00305

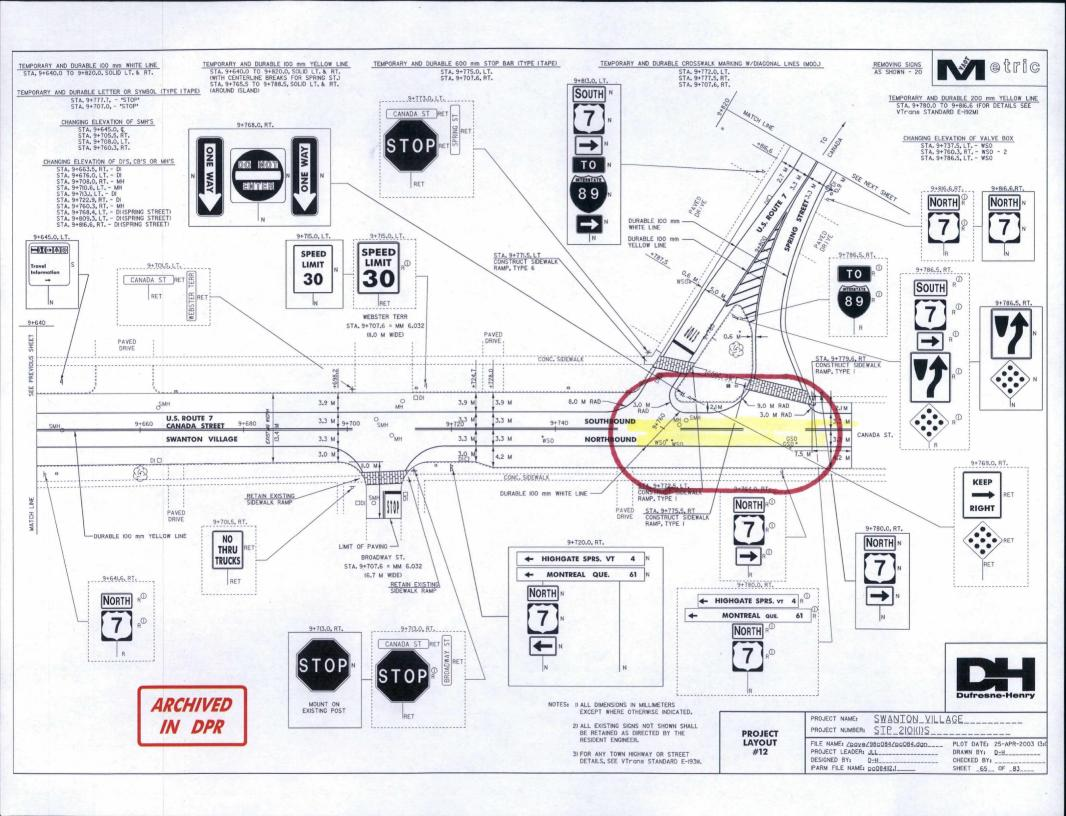
December 2017













#### ROAD INVENTORY FORM

VERMONT DEPARTMENT OF HIGHWAYS
HIGHWAY PLANNING DIVISION
MAPPING AND ROAD INVENTORY SECTION

P	ARTY CHIEF &	EC	he	60	+				TOWN SWANTON
R	ECORDER		1211						COUNTY Franklin HWY. DIST. NO. 8
т	OWN OFFICIAL	M	12.0	20	ft				ROAD SYSTEM & NO. C2-/-/
TI	TLE	-	1/1	1	on-				SHEET NO. 2 OF 3 DATE 9/8/16
	SURFACE TYPE	SHOULDER	& WIDTH	DEWALK	8 VIDTH	ES	CONDITION	CLASS	REMARKS
	& WIDTH	H		SIIS		DITCHES	ONDI	ROAD	· · · · · · · · · · · · · · · · · · ·
L		LT.	RT.	LT.	RT.	D	U	Œ.	
1	ndI198	52							1351 -> Thibautt PKu
11	- Per 1987	D	5/	E	79	-			
Z	-Map 2	4	8	37	9				1276 -> Linda Ave 1-6 CL#2 198
-		-							Bosworth St. < 1029
-									1005W0177 57 1029
-									1090 - Kope Ave
-									1010 Trans Ave
-									1932 31 R
-									109 301
-									appr
									↑ Canada St.
T							1		
1	1 28'30'	E,	E,						454 0907 Spring St.
									1 way Coution 17
									0891
-	H 48								0 869
-	CC								404
-								_	Webster Ter - 0 866 - Broadway St.
-	11-115								170-
-	H-45	-							0 785 - YOIK St.
	( )			-				_	
-	H-Endt Th	GAD	_				-	-	CL-1-3 N
	11 140	180	2			28		-	0707 908 canado St.
1	CC					120			UIUI 7UN CANODO ST.
7	- Per 198	1/	14	7	京	P	r.		0624 ->CL-1-2
+	Mah S	17	18	20	9				0004 -766-1-2

TOWN/CITY OF SWANTON VILLAGE
State of Vermont

VERMONT DEPT. OF HIGHWAYS
PLANNING DIVISION
MAPPING & ROAD INVENTORY SECTION
Form HPM- 02.11.69

# ROAD MEASUREMENT, 1974

Pursuant to the provisions of Title 19 V.S.A. Section 15, the Class 1, 2, and 3 highways of this Town/City were measured by:


FOR THE TOWN

Full Name, Print	ted: Signatu	re:  UECoff S	tle:	Date:	Day	76 Year
			<u> </u>			
	FOR THE	STATE HIGHWAY	BOARD			
Full Name, Print	60 01	Signature:	- स्प	Title:		
Full Name, Print	60 01	Signature:	TH		nventorv	Supervi

## SELECTMAN'S STATEMENT OF DISCUSSION AND APPROVAL

This is to certify that on this date I have discussed with Mr. Chabot
all of the mileage changes in this town as measured between the dates
of 9/8/7/ and . I concur in these changes and in
the designation of roads as traveled, untraveled, pent, private, trail or
discontinued. It is understood that if changes in status should occur
between now and the time of the next Annual Mileage Report, the selectmen
will notify the Department of Highways, Planning Division, Montpelier.

7	Signed:	Full Name, Printed:	Signature:	Title:	Date
			_ Chomen & Craft		9-8-76 o. Day Year



Google Maps



Re-Inventory TH-1 TH-107

MILEAGE SUMMARY

CLASS 1
11-2
171-2
171-2
171-2
171-3
1707ALCLASS 1
171-4
171-5
171-6
171-6
171-6
171-6
171-6
171-6
171-6
171-6
171-6
171-6
171-6
171-6
171-6
171-6
171-6
171-6
171-7
171-7
171-7
171-7
171-7
171-7
171-7
171-7
171-7
171-7
171-7
171-7
171-7
171-7
171-7
171-7
171-7
171-7
171-7
171-7
171-7
171-7
171-7
171-7
171-7
171-7
171-7
171-7
171-7
171-7
171-7
171-7
171-7
171-7
171-7
171-7
171-7
171-7
171-7
171-7
171-7
171-7
171-7
171-7
171-7
171-7
171-7
171-7
171-7
171-7
171-7
171-7
171-7
171-7
171-7
171-7
171-7
171-7
171-7
171-7
171-7
171-7
171-7
171-7
171-7
171-7
171-7
171-7
171-7
171-7
171-7
171-7
171-7
171-7
171-7
171-7
171-7
171-7
171-7
171-7
171-7
171-7
171-7
171-7
171-7
171-7
171-7
171-7
171-7
171-7
171-7
171-7
171-7
171-7
171-7
171-7
171-7
171-7
171-7
171-7
171-7
171-7
171-7
171-7
171-7
171-7
171-7
171-7
171-7
171-7
171-7
171-7
171-7
171-7
171-7
171-7
171-7
171-7
171-7
171-7
171-7
171-7
171-7
171-7
171-7
171-7
171-7
171-7
171-7
171-7
171-7
171-7
171-7
171-7
171-7
171-7
171-7
171-7
171-7
171-7
171-7
171-7
171-7
171-7
171-7
171-7
171-7
171-7
171-7
171-7
171-7
171-7
171-7
171-7
171-7
171-7
171-7
171-7
171-7
171-7
171-7
171-7
171-7
171-7
171-7
171-7
171-7
171-7
171-7
171-7
171-7
171-7
171-7
171-7
171-7
171-7
171-7
171-7
171-7
171-7
171-7
171-7
171-7
171-7
171-7
171-7
171-7
171-7
171-7
171-7
171-7
171-7
171-7
171-7
171-7
171-7
171-7
171-7
171-7
171-7
171-7
171-7
171-7
171-7
171-7
171-7
171-7
171-7
171-7
171-7
171-7
171-7
171-7
171-7
171-7
171-7
171-7
171-7
171-7
171-7
171-7
171-7
171-7
171-7
171-7
171-7
171-7
171-7
171-7
171-7
171-7
171-7
171-7
171-7
171-7
171-7
171-7
171-7
171-7
171-7
171-7
171-7
171-7
171-7
171-7
171-7
171-7
171-7
171-7
171-7
171-7
171-7
171-7
171-7
171-7
171-7
171-7
171-7
171-7
171-7
171-7
171-7
171-7
171-7
171-7
171-7
171-7
171-7
171-7
171-7
171-7
171-7
171-7
171-7
171-7
171-7
171-7
171-7
171-7
171-7
171-7
171-7
171-7
171-7
171-7
171-7
171-7
171-7
171-7
171-7
171-7
171-7
171-7
171-7
171-7
171-7
171-7
171-7
171-7
171-7
171-7
171-7
171-7
171-7
171-7
171-7
171-7
171-7
171-7
171-7
171-7
171-

TOTAL, TRAVELED HIGHWAYS, FEB. 10, 2015: 11.349

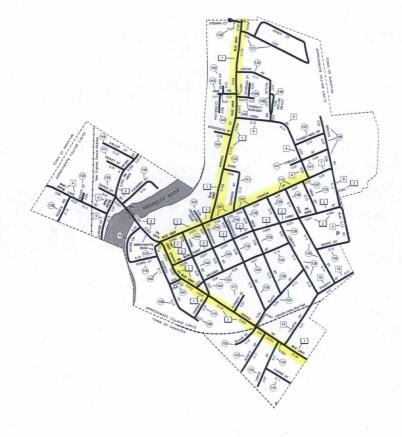
270,012

TOWN HWY.	LENGTH CLASS	IN MILES CLASS	TOWN ROAD NAME	
No.		4		
101	0.05		ACADEMY ST	
102	0.03		ALJON ST	
103	0.10		BLAKE ST	
104	0.08		BOSWORTH ST	
105	0.18		BROADWAY ST	
106	0.19		BROWN AV	
107	0.37		CANADA ST	
108	0.04		CHARLES ST	
109	0.27		CHURCH ST	
110	0.07		DEPOT ST	
111	0.09		DEWEY.ST	
112	0.13		DUNNING ST	
113	0.09		FARRAR ST	
114	0.11		FERRIS ST	
115	0.10		FERRY ST	
116	0.16		FOUNDRY ST	
117	0.07		FURMAN PL	
118	0.14		GALLUP CT	
119	0.36		GREENWICH ST	
120	0.17		JEWETT ST	
121	0.57		JONES CT	
122	0.06		KANE	
123	0.12		KING ST	
124	0.18		LARGE ST	
125	0.11		LAVOIE AV	
126	0.38		LIBERTY ST	
127	0.10		MERCHANTS ROW	
128	0.13		MIDDLERD	
129	0.32		NEW ST	
130	0.37		PINE ST	
131	0.26		PLATEST	,
132	0.18		RIVERIN	
133	0.04		SCOTT ST	
134	0.36		SECOND ST	
135	0.12		SHORT ST	
136	0.07		STEARNS CT	
137	0.10		TANNER MEMORIAL DR	
138	0.16		TAYLOR DR	
139	0.08		TAYLOR DR EXT	
140	0.06		THIBAULT PKWY	
141	0.16		THIBAULT ST	
142	0.06		WEBSTER TERR	
143	D 14		WINTERS CT	
144	0.25		YORK ST	
TOTAL	7.18	0.00		
IVIAL	7.10	0.00		

DISCLAIMER: The untravelled highways (laid-out town highways), discontinuing ways, and legal trails hereon are those of which the Agencial Transportation has record; others may exist.

Highway and bridge data by the Agency of Transportation. Tow short structures are drawn from the Vermont Online Bridge & Culvert Inventory Tool (VOBCIT) database. All other data from the Vermont Center for Geographic Information. Only named streams are shown.

Vermont State Plane Coordinate System North American Datum of 1983 SPCS\_Zone\_Identifier: 4400 Geodetic Reference System 80 2,000-meter grid, Easting - Northing





VERMONT GENERAL HIGHWAY MAP

# Village of Swanton

FRANKLIN COUNTY

Transportation District #8

Prepared by the
Vermont Agency of Transportation
Division of Policy, Planning and Intermodal Development
in cooperation with

U.S. Department of Transportation Federal Highway Administration

Milesge as of February 10, 2015
Map prepared June 17, 2015
SCALE 1:6,336
0 0.1 0.2 0.3
Miles



funded in part through grants from the Federal Highway Administration, U.S. Department of Transportation. The representation of the authors expressed herein do not necessarily state or reflect those of the U.S. Departmen