CERTIFICATE OF HIGHWAY MILEAGE YEAR ENDING FEBRUARY 10, 2016

Fill out form, make and file copy with the Town Clerk, and mail ORIGINAL, before February 20, 2016 to: Vermont Agency of Transportation, Division of Policy, Planning and Intermodal Development, Mapping Section One National Life Drive, Montpelier, VT 05633.

We, the members of the legislative body of SWANTON

in FRANKLIN

County

on an oath state that the mileage of highways, according to Vermont Statutes Annotated, Title 19, Section 305, added 1985, is as follows:

PART I - CHANGES TOTALS	· Please fill	l in and ca	lculate totals.
-------------------------	---------------	-------------	-----------------

Previous Mileage	Added Mileage	Subtracted Mileage	Total	Scenic Highways
0.067	***************************************		7.00.0	0.000
18.520			18.520	0.000
39.09	0.130,23		39.22	0.000
27.786			27.786	0.000
85.463			85.693	0.000
0.000				
2.26	8:		2.26	0.000
0.85			0.85	
	Mileage 0.067 18.520 39.09 27.786 85.463 0.000 2.26	Mileage 0.067 18.520 39.09 27.786 85.463 0.000 2.26	Mileage Mileage Mileage 0.067 18.520 39.09 0.13 27.786 85.463 0.000 2.26	Mileage Mileage Mileage Total 0.067 0.067 0.067 18.520 18.520 18.520 39.09 0.13 ^{0,23} 39.22 ^{39,32} 27.786 27.786 27.786 85.463 85.693 0.000 - 2.26 2.26

^{*} Mileage for Class 1 Lane, Class 4, and Legal Trail classifications are NOT included in total.

PART II - INFORMATION AND DESCRIPTION OF CHANGES SHOWN ABOVE.

Note, adjustment, + totals by K. Alley

1. NEW HIGHWAYS: Please attach Selectmen's "Certificate of Completion and Opening". 2/18/2016

See attachment

1. NEW HIGHWAYS: Please attach Selectmen's "Certificate of Completion and Opening". 2/18/2016

See attachment

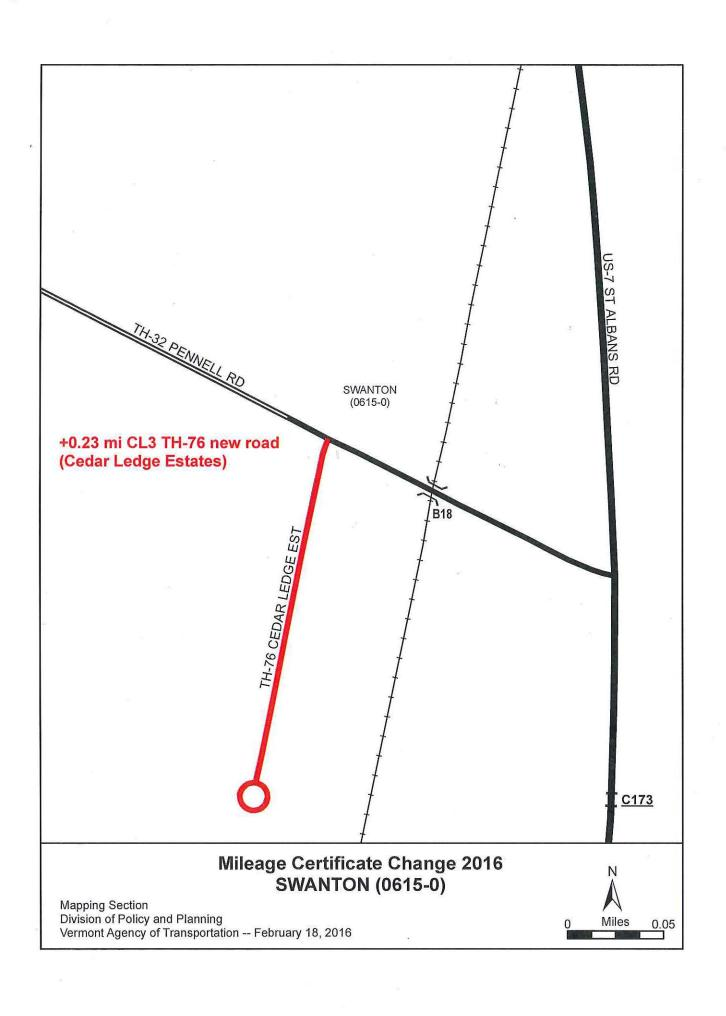
- 2. DISCONTINUED: Please attach SIGNED copy of proceedings (minutes of meeting).
- 3. RECLASSIFIED/REMEASURED: Please attach SIGNED copy of proceedings (minutes of meeting).
- 4. SCENIC HIGHWAYS: Please attach a copy of order designating/discontinuing Scenic Highways.

IF THERE ARE NO CHANGES IN MILEAGE: Check box and sign below. []	J=0.700 A
PART III - SIGNATURES - PLEASE SIGN. Selectmen/ Aldermen/ Trustees Signatures: Date Filed: February 2, 20 Please sign ORIGINAL and return it for Transportation signature.)16
AGENCY OF TRANSPORTATION APPROVAL: Signed copy will be returned to T/C/V Clerk. APPROVED: Representative, Agency of Transportation	2

Received

FEB 11 2016

Policy, Planning & Intermodal Development Division



Alley, Kerry

From:

Swanton Town Administrator <townadmin@swantonvermont.org>

Sent:

Thursday, February 18, 2016 12:38 PM

To:

Alley, Kerry

Subject:

RE: Swanton - Cedar Ledge Estates

Hi Kerry, Yes, the cul-de-sac was approved as part of the road for Cedar Ledge Estates. Thank you for correcting the measurement. The corrected 0.23 mi. is acceptable to me. Please make the adjustment on the Mileage Certificate. Thank you & have a nice day.

David J. Jescavage

Town Administrator P.O. Box 711 1 Academy Street Swanton, VT 05488 Tel. 802-868-7418 Fax 802-868-4957

Email: townadmin@swantonvermont.org

Website: http://www.townofswantonvermont.weebly.com

From: Alley, Kerry [mailto:Kerry.Alley@vermont.gov]

Sent: Thursday, February 18, 2016 11:32 AM

To: 'townadmin@swantonvermont.org' **Subject:** Swanton - Cedar Ledge Estates

Hello David,

Thank you for sending in the 2016 Certificate of Highway Mileage. I am currently processing the addition of the new town highway Cedar Ledge Estates, and am hoping you could answer a few questions for me so that I can map it correctly.

Does Cedar Ledge Estates include the cul-de-sac at the end? The description on the Certificate of Completion and Opening mentioned it terminating at the edge of the cul-de-sac, but I wanted to make sure I use the correct edge. If Cedar Ledge Estates does include the cul-de-sac, then the new highway measures 0.183 mi from the center of Pennell Rd (TH-32), plus 0.045 mi around the cul-de-sac (a loop, accommodating E911 data conventions), for a total of 0.23 mi (rounded to nearest 1/100 of a mile). Could you confirm whether 0.23 mi is an acceptable/appropriate measure for this new town highway? If so, I will make the adjustment to the Mileage Certificate.

Thanks for your help making our data as accurate as possible,

Kerry

Kerry Alley AOT Mapping & GIS Specialist Vermont Agency of Transportation (VTrans)

No yirus found in this message. Checked by AVG - www.avg.com Version: 2015.0.6189 / Virus Database: 4530/11650 - Release Date: 02/18/16

Town of Swanton

TOWN ADMINISTRATOR

David J. Jescavage

P.O. Box 711, 1 Academy Street Swanton, VT 05488 (802) 868-7418

February 8, 2016

Kerry Alley
Mileage Certificate Specialist
Vermont Agency of Transportation
Division of P, P, & ID – Mapping Section
1 National Life Drive
Montpelier, VT 05633-5001

Dear MCS Alley:

Enclosed are the Town of Swanton's Certificate of Highway Mileage for the Year Ending February 10, 2016 and a Certificate of Completion and Opening of a Highway for Public Travel for a town highway named Cedar Ledge Estates. Supporting documentation is included consisting of the public notice, agendas and minutes of relevant Selectboard meetings, a reduced copy of the Vermont General Highway Map for the Town of Swanton illustrating the location of Cedar Ledge Estates, and a reduced copy of the approved subdivision plat illustrating a surveyed drawing of the Cedar Ledge Estates road with metes and bounds. A photo of Cedar Ledge Estates is also included.

The abutting property owners do not own the road. Their property lines end at the edge of the road's right-of-way. It was at the request of all the abutting property owners that the Selectboard approved the acceptance of the road. The subdivision's surveyed plat was approved by the Planning Commission on January 19, 2005 with the right-of-way dedicated as a surveyed road on the plat.

Please let me know if you have any questions.

Sincerely,

David Jescavage

Town Administrator



CERTIFICATE of COMPLETION and OPENING of a HIGHWAY for PUBLIC TRAVEL

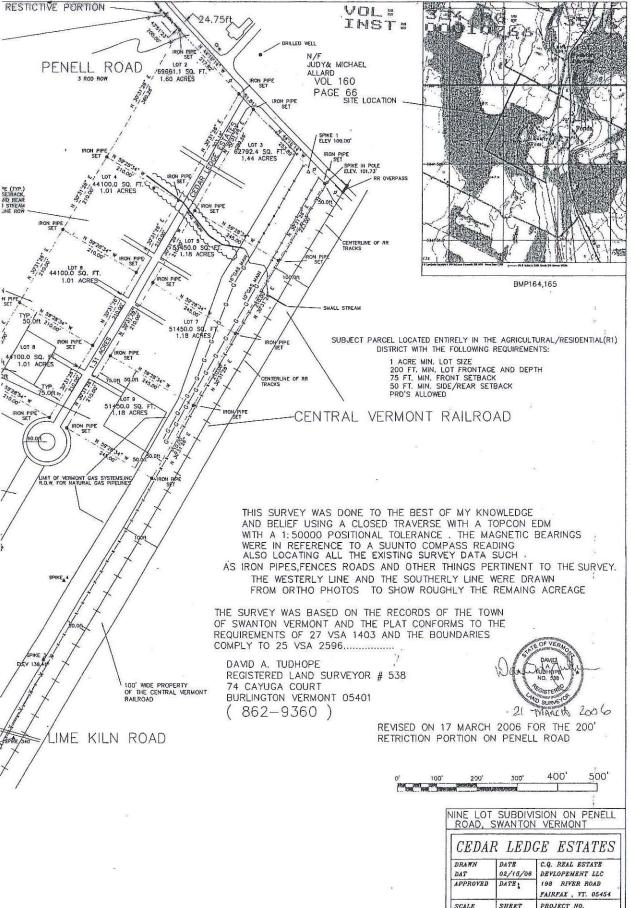
1	Trans Use Only	7
Cer	tificate Year:	ISPN 6
Hig	ghway Class:	
Town	Highway #:	
•	Mileage:	

Cathy Fournier	Town	Clerk of the	Town	f	
(Clerk's Name) Swanton	(City/Town/Village) , Vermont.		(City/Town/Village)		
(City/Town/Vilage Name)	, , , , , , , , , , , , , , , , , , , ,		8		*
Pursuant to Title 19, V.S.A., Chapter 7	, this is to certify	that the following	ng described sectio	n of Class 3 (1,2,3 or 4	
Highway in the Town of of			was COMPLETED		St. Control of the Co
(City/Town/Village) FOR PUBLIC TRAVEL onMay (M)	(City/Town/Village N 5 onth - Day)	, <u>2015</u> (Year)			
DESCRIPTION OF RIGHT OF WAY (Include road name and intersecting town					y) (F)
The Cedar Ledge Estates right southern end at the edge of 0.15 miles west of the inte plat shoing metes, bounds,	f a cul-de-sa ersection of	c. The road US Route 7.	intersects Pe A copy of the	nell Road (TH	(32) at a point
and as shown on a Highway Map of th	e Town (City/Town/Village)	of St	Vanton (City/Town/Village Name)		
dated June 18 , 2	2015 , and filed	in Book 334	on page _34	of the Re	cords of
the Town of Swant		by the To	· ·	of said Swanto	
incorporated herein by reference and a		map by said _ T	Clerk		-
Dated at	, County o	of Franklin		_ and State of Ve	rmont,
(City/Town/Village Name) this2 day of February	, A.D.,	(County Name) 2016			BOARD
(Date - Day) (Date - Month)		(Date - Year)		in .	OF
(Seletimen/Alderman/Trustee Signature)		(Selectman/Alderman/Tr	rustee Signature)	S	ELECTMEN,
Selectman/Arderman/Trustee Signature		(Selectman/Alderman/Tr	rustee Signature) .	A	ALDERMAN,
Sejectman/Alderman/Trustee Signature)		(Selectman/Alderman/Tr	rustee Signature)	0	r TRUSTEES
David Descarage					
(Manager/Melyor Signalure) and the Manager/Mayor of the City/To	own/Village of	Swanton		5\$) 	
	. (Cit	y/Town/Village Name)			
********	*****	*****	**************	******	****
Swanton (City/Town/Village Name)	, VERMONT	Jar (Month - D	nuary 26	,	
THE ABOVE IS A TRUE COPY OF T	HE DESCRIPTIO	N OF CLASS _	3 HIGHWAY	COMPLETED A	AND OPENED
FOR PUBLIC TRAVEL, RECORDED		ON PAGE	2,3 or 4) 34 OF THI	E_ Land	_RECORDS.
OF THE Town OF Swanto			26 DAY OF _	January	
2016 (City/Town/Village), AT 1:39 (City/Town/Village	O'CLOCK, P .	M. *	Date Day)	(Date - Month)	
(Date – Year) (Time)	(A or P	. /	101	7	٠, ٠
	* :		's Name)	onne	
Revision 12/2014		Town (City/Town/Village)	LERK OF Swa		VERMONT

INST: 00010766



L.



DRAWN DAT	DATE 02/15/06	C.Q. REAL ESTATE DEVLOPEMENT LLC
APPROVED	DATE	198 RIVER ROAD PAIRFAX, VT. 05454
SCALE 1" = 100'	SHEET	PROJECT NO.

TOWN OF SWANTON SELECTBOARD SITE VISIT & PUBLIC HEARING Swanton Town Office Building

1 Academy Street, Swanton, VT 05488

Notice is hereby given that the Town of Swanton Selectboard, after conducting a site visit to Cedar Ledge Estates at 6 p.m. on Tuesday, May 5, 2015, will conduct a public hearing on Tuesday, May 5, 2015 at 7:05 p.m. for the purpose of taking testimony on a request to have the Town accept a previously approved subdivision road. The public hearing will be conducted in the Town Office Meeting Room at 1 Academy Street in Swanton, Vermont. The Board will discuss and act on accepting in fee simple the Cedar Ledge Estates subdivision road that is located on the southerly side of *Penell Road* opposite the entrance to Harvest Lane. The road must conform to the Vermont Agency of Transportation (VTAOT) standards found in 19 V.S.A. Section 305 et. al. as well as the *Town of Swanton Bridge & Road Standards* in order to be accepted as a Town Road.

At the conclusion of the public hearing, the Selectboard will consider making the Cedar Ledge Estates subdivision road a permanent, official, Class 3 Town road. If the Selectboard accepts the Cedar Ledge Estates subdivision road, additional measures will be taken to certify it as a Class 3 Town road with the VT Agency of Transportation.

The public hearing is being conducted pursuant to 19 V.S.A. Section 305 et. al. Members of the public, petitioners, and owners of property abutting the road are welcome to attend the public hearing and offer testimony and input. A surveyed map of the Cedar Ledge Estates subdivision is available for viewing at the Town Administrator's Office at 1 Academy Street, Swanton, VT. Questions or comments may be directed to Town Administrator David Jescavage at 868-7418.

AGENDA TOWN OF SWANTON SELECTBOARD SPECIAL MEETING SITE VISIT TO CEDAR LEDGE ESTATES Swanton, VT 05488 Tuesday, May 5, 2015 @ 6:00 p.m.

- A. Examine Cedar Ledge Estates Road
- B. Adjournment

TOWN OF SWANTON AGENDA

SELECTBOARD MEETING


Swanton Town Office Building

1 Academy Street, Swanton, VT 05488 Tuesday, May 5, 2015 @ 7:00 p.m.

- A. Call to Order
- B. Pledge of Allegiance
- C. Agenda Review
- D. Meeting Topics:
 - 1. Minutes
 - a) March 21, 2015 SLB Regular Meeting
 - 2. Public Comments
 - 3. Economic Development
 - a) Architectural RFP Openings
 - b) Engineering RFP Openings
 - c) Garage Fence Bid Openings
 - d) Paving Bid Openings
 - 6. Old Business
- a) Public Hearing for Cedar Estates Road Acceptance
 - b) Set Special Work Session for Personnel Policy Review
 - c) Request for Lister Position Ad
 - d) Rt. 78/First Street Sign Update
 - 4. Community Development
 - a) Swanton Library Presentation by Rebecca Rupp
 - 5. Law Enforcement
 - a) SW Village Police Chief Report
 - 7. Highway Department
 - a) New Truck Update
 - b) General Updates
 - c) Road Updates
 - d Equipment Updates
 - e) Department Updates

f) Other Updates

- 8. Correspondence
- 9. Any Other Necessary Business
- 10. Public Comments (Reprise)
- 11. Upcoming Events
 - a) Sunday, May 10, 2015 Mothers' Day
 - b) Tuesday, May 12, 2015 PC Meeting @ 7 p.m. Town Offices
 - c) Thursday, May 14, 2015 DRB Meeting @ 7 p.m. Town Offices
 - d) Tuesday, May 19, 2015 Next SLB Meeting @ 7 p.m. Town Offices
 - e) Monday, May 25, 2015 Memorial Day Holiday/Town Offices Closed
 - f) Tuesday, May 26, 2015 PC Meeting @ 7 p.m.
- 12. Executive Session (if needed)
- E. Adjournment



TOWN OF SWANTON SELECTBOARD SITE VISIT MINUTES

Cedar Ledge Estates, Swanton, VT 05488 Tuesday, May 5, 2015 @ 6:00 p.m.

Town Officials Present: Dan Billado, Selectboard Chair; William "Turk" Thompson, John Lavoie, and James Guilmette, Selectmen; David Jescavage, Town Administrator

Public Members Present: Jennifer Bailey, Phil Lux, Scott & Janice Valley, and Lynn Morten

1. Call to Order

Chair Billado called the meeting to order at 6:06 p.m. and explained that the purpose of the site visit was to observe the condition of the road to determine if it was suitable for acceptance as a Town road. The Selectmen introduced themselves to the abutters who attended the site visit.

Chair Billado noted that the Selectboard had received copies of core sample studies of the asphalt as well as a description of the construction of the road from the abutters. He noted the observations that Road Commissioner Joel Clark and Road Foreman Harold Garrett made after their previous examination of the road. The Selectmen discussed drainage issues and the size of culverts under the road. Some driveway culverts may need to be enlarged – this would be the responsibility of the respective property owner. Also, some shrubs that are growing in the right-of-way may need to be removed by the owner. The Town will be responsible for maintaining the road within the right-of-way in the future if the Selectboard votes to accept the road as a Class 3 road later at the public hearing.

2. Adjournment

After the site visit was concluded, John Lavoie moved to adjourn, seconded by James Guilmette. The motion passed unanimously. The site visit adjourned at 6:48 p.m. The Board then left the site to attend the regular Selectboard meeting at the Town Office Building.

Typed on May 12, 2015 by David Jescavage, Town Administrator Received and filed by:

Cathy Fournier, Swanton Town Clerk

TOWN OF SWANTON SELECTBOARD REGULAR MEETING MINUTES

Swanton Town Office Building 1 Academy Street, Swanton, VT 05488

Tuesday, May 5, 2015 @ 7:00 p.m.

Present: Dan Billado, Selectboard Chair; William "Turk" Thompson, John Lavoie, and James Guilmette, Selectmen; David Jescavage, Town Administrator; Cathy Fournier, Town Clerk; Yaasha Wheeler, Secretary; Chief Leonard "Joey" Stell, Swanton Village Police Department; Chris Jarvis and Bob Lafont, Pike Industries; Michell Beaulieau, Swanton Library Director; Rebecca Rupp, Swanton Library Board Chairwoman; Mark & Jennifer Bailey; Scott & Janice Valley; Phil Lux; Linn Morten; Jay Meunier; Edward Hemond; Ann Sargent; Matt Preedom, St. Albans Messenger.

A. Call to Order

Mr. Billado called the meeting to order at 7:00 p.m.

B. Pledge of Allegiance

Mr. Billado led those present in the pledge of allegiance.

C. Agenda Review

Mr. Lavoie added (d) Phone Call under Highway Department. Mr. Thompson reminded the Selectboard and Mr. Jescavage that the Selectboard had agreed previously to include the Highway Department in the agenda only for the second meetings of the month. Because Mr. Clark (Road Commissioner) was absent, Mr. Billado suggested removing items (a), (b), (d), and (e) from the Highway Department item. Mr. Guilmette added that he would like to discuss Sholan Road in executive session.

D. Meeting Topics

1. Minutes

a) April 21, 2015 Selectboard Regular Meeting

Mr. Thompson made a motion, seconded by Mr. Lavoie, to accept the minutes as printed. Motion carried.

2. Public Comment - None.

3. Economic Development

a) Architectural RFP Openings

Mr. Billado explained that the Town had requested bids to do a renovation of the Town Office, and to convert the second story to usable space. The Selectboard opened the bids and announced them, as follows:

• Arnold & Scangas Architects: \$59,130

- Centerline Architects & Planners: \$77,800
- Black River Design, Architects: \$27,500

b) Engineering RFP Openings

The Selectboard opened the bids and announced them, as follows:

- Dubois & King, Inc: \$23,767
- Cross Consulting Engineers, PC: \$4932
- Lamoureux & Dickinson Consulting Engineers: \$10,703.96

c) Fencing Bids

The Selectboard opened the bids and announced them, as follows:

• A. H. Fence Co.: \$32,078.36

• Round Hill Fence & Security, Inc.: \$37,014

d) Paving Bids

The Selectboard opened the bids and announced them, as follows:

- Frank W. Whitcomb Construction Corp: \$509,096.28
- S. T. Paving, Inc: \$375,578
- Engineers Construction, Inc: \$496,604
- Pike Industries: \$429,994.43

The Selectboard agreed to reserve making a decision until Mr. Clark could be present.

Chris Jarvis and Bob Lafont were present to represent Pike Industries. Mr. Jarvis noted that, although Pike Industries might not always represent the lowest bid, the company had always had a very positive relationship with the Town and been responsive to the Town's needs. Mr. Lafont added that the bid took into account the need to seal the longitudinal joint on one of the roads.

The Selectboard agreed to have a special meeting to go over the bids and make a decision.

4. Old Business

a) Public Hearing for Cedar Ledge Estates Road Acceptance

Mr. Billado stated that Mr. Clark and Mr. Garrett (Road Commissioner and Road Foreman) had visited the site together and given a recommendation to the Selectboard. The Selectboard had just completed a site visit of Cedar Ledge Estates prior to this meeting.

Each Selectman affirmed that, aside from minor concerns, the development and road was in great shape and met Town standards, and commended Mr. Jay Meunier for his excellent work. Mr. Thompson made a motion, seconded by Mr. Lavoie, to accept Cedar Ledge Estates as a Class 3 Town road. Motion carried unanimously. Mr. Jescavage informed the Cedar Ledge Estates residents that the paperwork with the state would take a few months to complete.

b) Set Special Work Session for Personnel Policy Review

Mr. Jescavage was instructed to set up a schedule for the necessary meetings.

c) Request for Lister Position Ad

Mr. Billado read the following advertisement:

The Swanton Town Selectboard is seeking applicants for the position of Town Lister for the Town of Swanton. This is a part-time, paid, elected position. Required hours vary subject to workload. The successful candidate will be appointed to the position by the Selectboard for term to expire on March 1, 2016 at which time the person will be required to be elected to the position.

Town Listers are responsible for performing town property assessments, updating and maintaining files relative to property subdivisions, property transfers, homestead and house site declarations, multi-property use, agricultural current use value, hearing property assessment appeals, assessing personal property, correct identification of property ownership and the data entry of such information.

If you are interested in becoming involved in your local government by serving as a Swanton Town Lister, please send a letter of interest to:

David Jescavage Tow Administrator PO Box 711 Swanton, VT 05488

d) Route 78/First Street Sign Update

Mr. Jescavage stated that he had emailed pictures of the improper signs to the appropriate state official two weeks ago and, having not heard back from him, would follow up.

5. Community Development

a) Swanton Library Presentation by Rebecca Rupp

Rebecca Rupp and Michelle Beaulieu came forward. Mrs. Rupp explained that she was now the chairperson of the library, and updated the board on some changes: the removal of the pillars out front, the saving of the bee colony in the pillars, and the hiring of a new library director (Ms. Beaulieau). Both women explained that they wanted to make the library a community-centric place, with a range of active programming for all ages. Ms. Beaulieu especially wished to engage seniors, and encourage cross-generational socialization. Mr. Billado suggested working with the Swanton Enhancement Project toward some of their goals. Mrs. Rupp agreed, adding that the library was already connected with the Swanton Arts Council.

The Selectboard informed Mrs. Rupp and Ms. Beaulieu to feel free to come to the Selectboard with any requests or needs; the Selectboard wished to work with them to ensure an active library community and a well-maintained facility. Mr. Jescavage mentioned an upcoming preservation trust workshop that dealt with historic libraries.

The Selectboard thanked Mrs. Rupp and Ms. Beaulieu for their work.

6. Law Enforcement

a) Swanton Village Police Chief Report

Chief Stell reported 49 incidents in the Town for the month of April, with 7 traffic tickets and a fine amount of \$1290. He said that he would be curious to know what amount of that \$1290 actually came back to the Town, as it seemed that local municipalities appeared to receive only about 2.5% of the fine total.

Mr. Billado asked about the Emergency Management binders, and Chief Stell replied that he was working with Mr. Jescavage to compile those. His goal was to create a comprehensive emergency action plan for every emergency responder and for the town clerk. This information would be excluded from public information, and would be updated once a year.

b) Road Weight Limit Ordinance Update

Chief Stell said that he had forgotten about it, but would resurrect it. He anticipated completing it by June or July, adding that most road limits were enforceable now, and many would stay at the same or similar limits.

- 7. Highway Department
 - a) New Truck Update Tabled.
 - b) General Updates- Tabled.

c) Road Updates

Mr. Lavoie said that he had received a phone call from Wesley Decker, requesting that the highway crew working on the Hazard Road smooth out the Decker Trail while the grader was in the area. He added that someone else had inquired about smoothing out the Penell Road as well, which was in the same area. The Selectboard agreed unanimously to do so.

The time invested would be minimal and it was a "neighborly thing to do." Mrs. Fournier reported that the signs commemorating a fatality on Woods Hill Road, in the Hungerford Brook area, had been received and would be installed tomorrow.

- d) Equipment Updates Tabled.
- e) Department Updates Tabled.
- f) Other Updates Tabled.

8. Correspondence

Mr. Jescavage said that he had received a phone call from a woman on Route 7, who wished for the town to re-install a recently removed street light on the property across from her. Mr. Thompson made a motion, seconded by Mr. Guilmette, to deny the request. Motion carried.

Mr. Jescavage read a thank you card from the 2015 MVU Substance-Free Graduation Committee, thanking the Town for its donation. Mr. Jescavage read a thank you card from the Franklin Grand Isle Bookmobile Team, thanking the Town for participating in Big Rig Day.

Mr. Jescavage introduced Mr. Matt Preedom from the St. Albans Messenger. Mr. Billado said that he appreciated the fact that Mr. Preedom came to watch a normal Town meeting, rather than only the meetings centered on controversial topics. The Selectboard thanked Mr. Preedom for his interest and presence.

- 9. Any Other Necessary Business None.
- 10. Public Comment None.

11. Upcoming Events

a) Sunday, May 10, 2015 Mothers' Day

- b) Tuesday, May 12, 2015 PC Meeting @ 7 p.m. Town Offices
- c) Thursday, May 14, 2015 DRB Meeting @ 7 p.m. Town Offices
- d) Tuesday, May 19, 2015 Next SLB Meeting @ 7 p.m. Town Offices
- e) Monday, May 25, 2015 Memorial Day Holiday/Town Offices Closed
- f) Tuesday, May 26, 2015 PC Meeting @ 7 p.m.

12. Executive Session

Mr. Guilmette made a motion, seconded by Mr. Lavoie, to discuss Sholan Road in executive session, since a public discussion would put an individual and/or the Town at disadvantage. Motion carried. The Selectboard entered executive session at 8:15 p.m.

Mr. Lavoie made a motion, seconded by Mr. Guilmette, to come out of executive session at 9:15 p.m. Motion carried. Action taken: None.

13. Adjournment

Mr. Lavoie made a motion, seconded by Mr. Guilmette, to adjourn at 9:16 p.m. Motion carried.

Received and filed by:

Cathy Fournier, Swanton Town Clerk

May 20, 2015

Date 1

Alley, Kerry

From:

Swanton Town Administrator <townadmin@swantonvermont.org>

Sent:

Tuesday, March 17, 2015 8:50 AM

To:

Alley, Kerry

Subject:

RE: CEDAR LEDGE SURVEY PLATS

Hi Kerry,

Thank you very much for acting on this so promptly. That's good news. The Selectmen will be discussing the acceptance process with the petitioners at their meeting tonight. As soon as the acceptance process is complete, I will send all of the appropriate documentation to you.

David J. Jescavage

Town Administrator P.O. Box 711 1 Academy Street Swanton, VT 05488 Tel. 802-868-7418 Fax 802-868-4957

Email: townadmin@swantonvermont.org

Website: http://www.townofswantonvermont.org

From: Alley, Kerry [mailto:Kerry.Alley@state.vt.us]

Sent: Monday, March 16, 2015 4:47 PM

To: 'Swanton Town Administrator'

Subject: RE: CEDAR LEDGE SURVEY PLATS

Hi David,

The plans for Cedar Ledge Estates you sent me are adequate survey for the Mapping Section. I will keep a copy of the pdf you sent me, and make a note that there may be an addition on your 2016 Certificate of Highway Mileage. If you send in the documentation of dedication and acceptance this fall (e.g. deed, meeting minutes, and optionally the Certificate of Completion and Opening), we can review the material and pre-load any accepted changes onto your 2016 Certificate.

Kerry

Kerry Alley
AOT Mapping & GIS Specialist
Vermont Agency of Transportation (VTrans)
Kerry Alley@state.vt.us
(802) 828-3666

From: Swanton Town Administrator [mailto:townadmin@swantonvermont.org]

Sent: Monday, March 16, 2015 4:26 PM

To: Alley, Kerry

Subject: CEDAR LEDGE SURVEY PLATS

Hi Kerry,

Attached are 2 versions of the Cedar Ledge subdivision plat that I spoke with you about earlier. Please review the survey data along the road & let me know if this is adequate to meet the survey requirement for Town acceptance of a private road. Thank you for your assistance.

David J. Jescavage

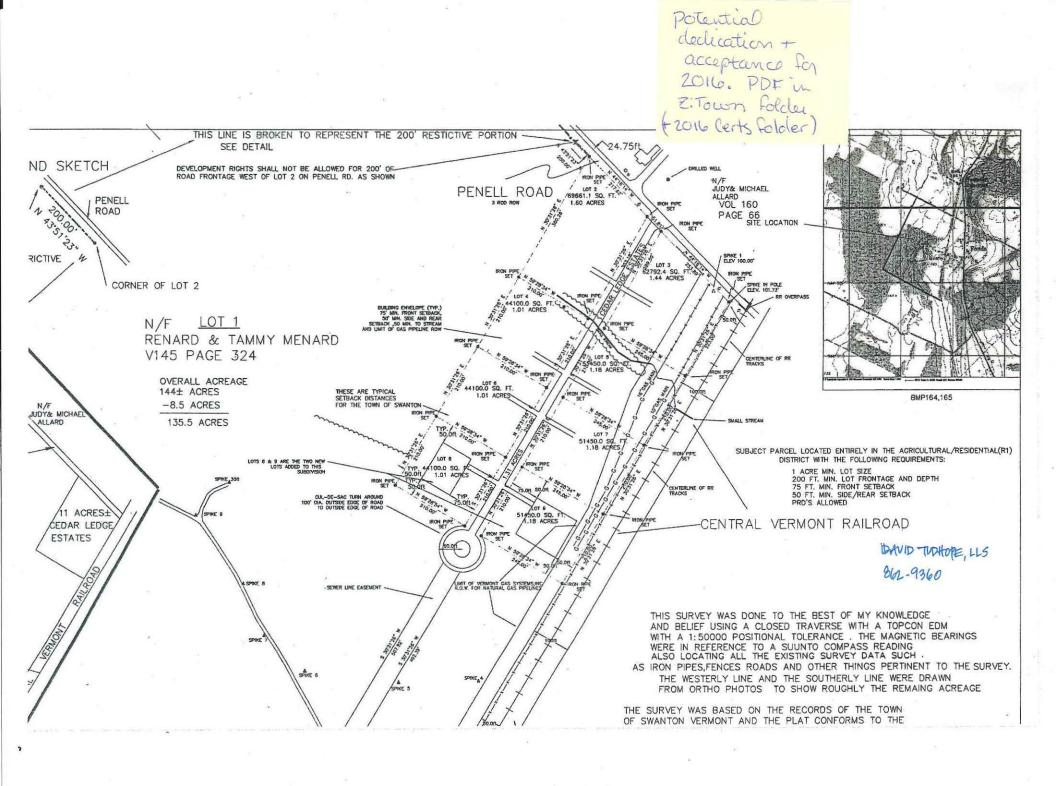
Town Administrator P.O. Box 711 1 Academy Street Swanton, VT 05488 Tel. 802-868-7418 Fax 802-868-4957

Email: townadmin@swantonvermont.org

Website: http://www.townofswantonvermont.org

No virus found in this message. Checked by AVG - www.avg.com

Version: 2015.0.5751 / Virus Database: 4306/9315 - Release Date: 03/16/15



received on second 4/29/05 at 9 AM attest: Daris H Releigh 24.75ft PENELL ROAD LOCATED TO THIS POINT 3 800 ROW SITE LOCATION JUDY& MICHAEL LOT 2 ALLARD VOL 160 PAGE 66 N/F LOT 1 RENARD & TAMMY MENARD V145 PAGE 324 SPIKE 1 ELEV 100.00' OVERALL ACREAGE SPIKE IN POLE 144± ACRES BUILDING ENVELOPE (TYP.)
75 MIN. FRONT SETBACK,
50 MIN. SIDE AND REAR
SETBACK ,50 MIN. TO STREAM
AND LIMIT OF GAS PIPELINE ROW -8.5 ACRES N/F JUDY& MICHAEL 135.5 ACRES ALLARD BMP164,165 CENTERUNE OF RR THESE ARE TYPICAL SETBACK DISTANCES FOR THE TOWN OF SWANTON SUBJECT PARCEL LOCATED ENTIRELY IN THE AGRICULTURAL/RESIDENTIAL(R1) DISTRICT WITH THE FOLLOWING REQUIREMENTS: 8.5ACRES± 1 ACRE MIN. LOT SIZE EDAR LEDGE 200 FT. MIN. LOT FRONTAGE AND DEPTH 75 FT. MIN. FRONT SETBACK **ESTATES** 50 FT. MIN. SIDE/REAR SETBACK PRD'S ALLOWED CENTERLINE OF RR -CENTRAL VERMONT RAILROAD THIS SURVEY WAS DONE TO THE BEST OF MY KNOWLEDGE AND BELIEF USING A CLOSED TRAVERSE WITH A TOPCON EDM WITH A 1:50000 POSITIONAL TOLERANCE . THE MAGNETIC BEARINGS WERE IN REFERENCE TO A SUUNTO COMPASS READING ALSO LOCATING ALL THE EXISTING SURVEY DATA SUCH AS IRON PIPES, FENCES ROADS AND OTHER THINGS PERTINENT TO THE SURVEY. THE WESTERLY LINE AND THE SOUTHERLY LINE WERE DRAWN FROM ORTHO PHOTOS TO SHOW ROUGHLY THE REMAING ACREAGE