District 8
Certcode 0609-0

CERTIFICATE OF HIGHWAY MILEAGE YEAR ENDING FEBRUARY 10, 2021

Fill out form, make and file a copy with the Town Clerk, and submit the Mileage Certificate on or before February 20, 2021 to: Vermont Agency of Transportation, Division of Policy, Planning and Intermodal Development, Mapping Section through upload to the secure FTP site or if necessary via mail to: VTrans PPAID - Mapping Section, 2178 Airport Rd, Unit B, Berlin, VT 05641.

We, the members of the legislative body of HIGHGATE

in FRANKLIN

County

on an oath state that the mileage of highways, according to Vermont Statutes Annotated, Title 19, Section 305, added 1985, is as follows:

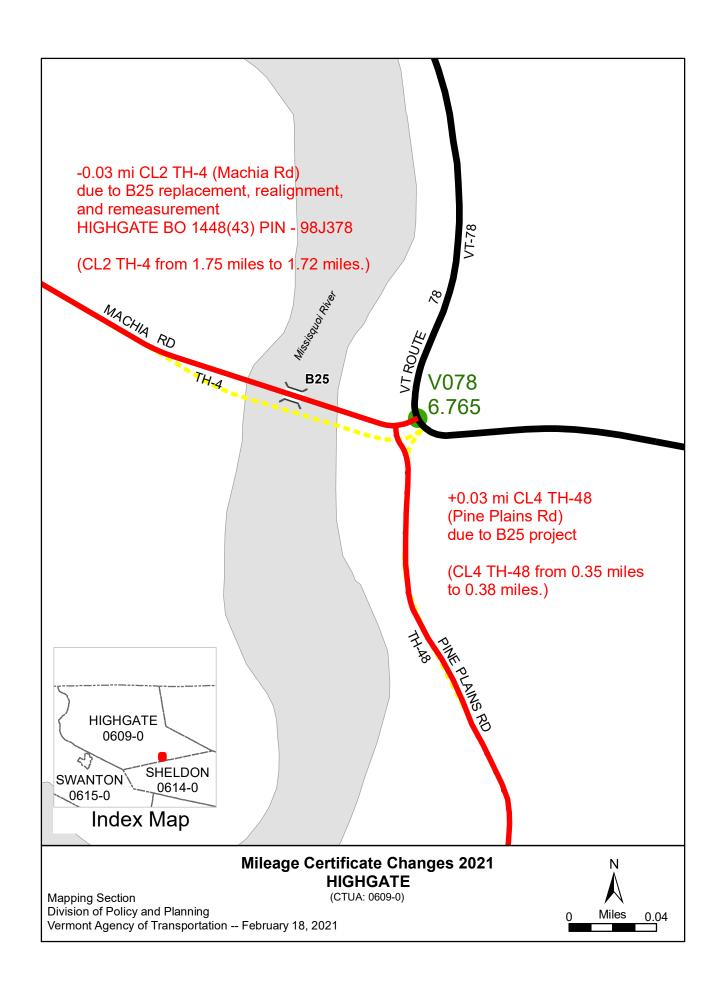
Town Highways	Previous Mileage	Added Mileage	Subtracted Mileage	Total	Scenic Highways
Class 1	0.000			0	0.000
Class 2	20,970		-0.03	20.97 20.94	0.000
Class 3	42.43			42.43	0.000
State Highway	22.695			22.695	0.000
Total	86.095			86.095	0.000
* Class 1 Lane	0.000			0	
Class 4	3.98	+0.03		3.98 4.01	0.000
Legal Trail	4.29			4.29	
Mileage for Class 1	Lane, Class 4, and Leg	gal Trail classificat	ions are NOT included		e adjustments by s to reflect change
W HIGHWAYS: 1	ON AND DESCRI Please attach Select Please attach SIGNE	men's "Certificat	e of Completion an	V ABOVE. Certific d Opening".	bed in Part II of thi cate 2021-02-05
EW HIGHWAYS: 1 SCONTINUED: P ECLASSIFIED/RE	Please attach Selecti dease attach SIGNE MEASURED: Pleas Rd) due to B25 replac	men's "Certificate ED copy of procee se attach SIGNE cement, realignmen	te of Completion an edings (minutes of n D copy of proceedin	ABOVE. Certification of the control of the certification of the certific	cate 2021-02-05
EW HIGHWAYS: I SCONTINUED: P CCLASSIFIED/REI ni CL2 TH-4 (Machia I ni CL4 TH-48 (Pine P	Please attach Selecti lease attach SIGNE MEASURED: Pleas	men's "Certificat ED copy of procee se attach SIGNE cement, realignmen project	te of Completion and edings (minutes of notes of notes of proceeding). The copy of proceeding the and remeasurement.	ABOVE. Certification of the control of the certification of the certific	eeting).
SCONTINUED: P CLASSIFIED/REI ni CL2 TH-4 (Machia I	Please attach Selection Please attach SIGNE MEASURED: Please Rd) due to B25 replace Plains Rd) due to B25	men's "Certificat ED copy of procee se attach SIGNE cement, realignmen project	te of Completion and edings (minutes of notes of notes of proceeding). The copy of proceeding the and remeasurement.	ABOVE. Certification of the control of the certification of the certific	eeting).
SCONTINUED: P SCLASSIFIED/REI ni CL2 TH-4 (Machia I ni CL4 TH-48 (Pine P	Please attach Selection Please attach SIGNE MEASURED: Please Rd) due to B25 replace Plains Rd) due to B25	men's "Certificated Description of order designments of order designments on the control of the	te of Completion and edings (minutes of note of note of proceeding) and remeasurement, and remeasurement of the continuity of the continui	ABOVE. Certification of the control of the certification of the certific	eeting).
EW HIGHWAYS: I	Please attach Selective Se	men's "Certificate ED copy of procee se attach SIGNE cement, realignment project copy of order designment E: Place an X in	te of Completion and edings (minutes of not not, and remeasurement of the discontinuing the box and sign between the box and sign between the continuing the continuing the continuing the box and sign between the continuing the cont	ABOVE. Certificated Opening". The second of	eeting).
EW HIGHWAYS: I	Please attach Selective Blease attach SIGNE MEASURED: Please Rd) due to B25 replace lains Rd) due to B25 S: Please attach a constant of the B25 GES IN MILEAGE RS - PLEASE SIGNE	men's "Certificate ED copy of procee se attach SIGNE cement, realignment project copy of order designment E: Place an X in	te of Completion and edings (minutes of matter of proceeding) and remeasurement at the box and sign by Vote of the Complete of the box and sign by Vote of the box and sig	ABOVE. Certificated Opening". The second of	eeting).

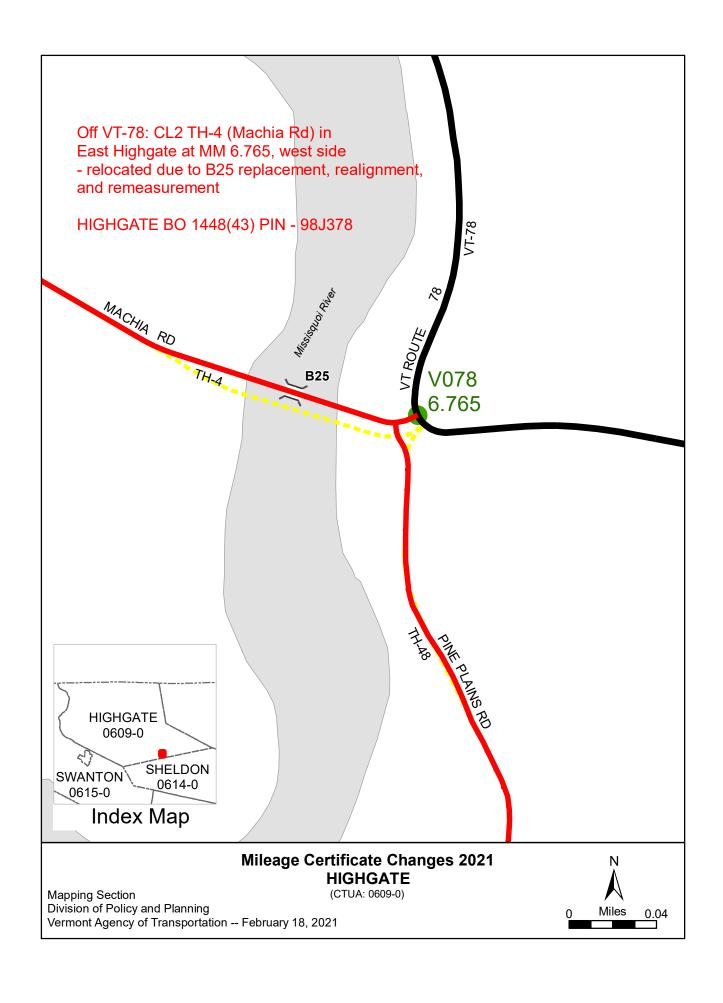
AGENCY OF TRANSPORTATION APPROVAL:

Signed copy will be returned to T/C/V Clerk.

APPROVED:

DATE:





Alley, Kerry

From: Croft, Johnathan

Sent: Monday, December 14, 2020 4:53 PM

To: Alley, Kerry; Moulton, Sara **Subject:** Mileage updates - Highgate

Categories: Z_Pending_Change, Z_CertYear_2021

Please find the mileage update info for Highgate based on bridge replacement project that have been completed this year and needs to be reflected on the 2021 Mileage Certificates.

Highgate – TH-4 and TH-48 miles needs update

Update mileage for class 2 TH-4 (Machia Road) due to the replacement of B25 over the Missisquoi River and relocation of the intersection of TH-4 with VT-78. The alignment of class 4 TH-48 (Pine Plains Road) is also changed, as it no longer directly intersects VT-78, but intersections TH-4. I have not made the mileage updates to the RDS for TH-4 or TH48 and will let you work through these mileage changes.

<u>TH-4</u> — overall mileage needs to be updated because ARCMILES does not match AOTMILES well for all the arcs of the highway and making mileage adjustments for just the last arc would not improve the overall highway mileage. This needs to be reviewed and updated for the entire highway, as the ARCMILES 1.713891 now and AOTMILES is 1.750 miles (prior to change). This highway is fairly flat and terrain displacement should not add much additional mileage to the highway. Potentially the overall mileage should be more like 1.72 miles, which would be a reduction of 0.03 miles or 158 feet. I will leave with you two on whether to make this update or not.

 $\underline{\text{TH-48}}$ mileage should be updates from 0.350 miles to 0.38 miles due to moving the intersection from VT-78 to TH-4 and moving it north by the 0.03 miles.

<u>VT-78</u> – the overall mileage has not changed for VT-78, but the intersection of TH-4 was moved 0.008 miles (46 feet) to the west and I have moved this mileage for the eastern segment to the western segment. The route log point has been updated to this new mileage. The mileage anno will need to be updated to reflect this change.

The project is BO 1448(43) - 98j378 and the DGN can be accessed at - V:\Projects\Shared\Mapping\RouteLogData_Master\LRS_Update_2020_Q4\Highgate - s98j378nu1.dgn.lyr



Johnathan

Johnathan Croft | Mapping Section Chief Vermont Agency of Transportation 219 North Main Street | Barre, VT 05641 - Physical Address 2178 Airport Rd, Unit B | Berlin, VT 05641 - Mailing Address 802-828-2600 | johnathan.croft@vermont.gov



R. O. W. PLANS

INDEX OF SHEETS

TITLE LEGEND DETAIL

4-6 LAYOUTS

PRELIMINARY INFORMATION TYPICAL SECTIONS

TIE SHEET

QUALITY ASSURANCE PROGRAM : LEVEL 2

L. ORVIS

05/29/2013

NAD 83 (2007)

NAVD88

SURVEYED BY :

DATUM

SURVEYED DATE :

VERTICAL

HORIZONTAL

10-11 ALIGNMENT LAYOUTS PROFILE SHEET 12 UTILITY LAYOUTS 13-15 16 PLAN & ELEVATION

17-18 EPSC CONSTRUCTION

STATE OF VERMONT AGENCY OF TRANSPORTATION

CANADA

MASSACHUSETTS

SHEET I OF IB SHEETS

NEW HAMPSHIRE

State of NEW YORK

HIGHGATE

BO 1448 (43)

HIGHGATE



PROPOSED IMPROVEMENT BRIDGE PROJECT

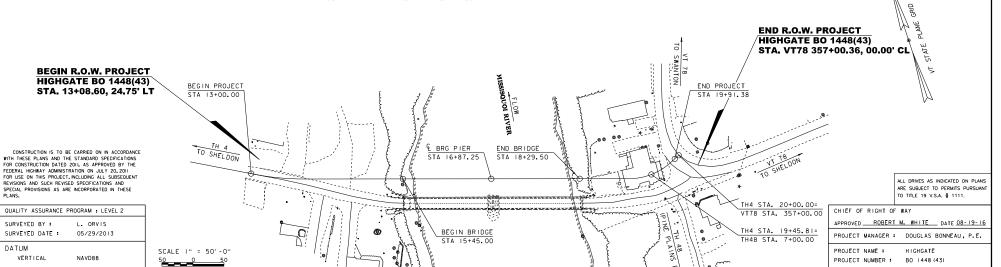
VILLAGE OF HIGHGATE COUNTY OF FRANKLIN

ROUTE NO : TOWN HIGHWAY 4. CLASS 2 LOCAL TOWN ROAD BRIDGE NO : 25

PROJECT LOCATION: 200 FEET WEST OF THE INTERSECTION OF TH 4 (MACHIA ROAD) AND VT ROUTE 78

PROJECT DESCRIPTION: REMOVAL OF EXISTING STRUCTURE AND REPLACEMENT WITH A NEW STRUCTURE. INCLUDING APPROACH WORK ON TOWN HIGHWAY 4

LENGTH OF STRUCTURE: 284.50 FEET LENGTH OF ROADWAY: 406.88 FEET LENGTH OF PROJECT: 691.38 FEET LENGTH OF ROW PROJECT: 702.10 FEET



TEMPORARY 4 INCH WHITE LINE, PAINT DURABLE 4 INCH WHITE LINE (OPTION BID ITEM) TEMPORARY 4 INCH YELLOW LINE, PAINT DURABLE 4 INCH YELLOW LINE (OPTION BID ITEM) TEMPORARY 24 INCH STOP BAR, PAINT DURABLE 24 INCH STOP BAR (OPTION BID ITEM) REMOVING SIGNS AS SHOWN - 10 REHAB. DIS, CBs OR MHS, CLASS | OR || SEE SHEET 13 (ALL LINES WILL INCLUDE EDGE LINE BREAKS AND RADII FOR SIDE ROADS) STA. 355+00 TO 360+00, SOLID LT & RT STA. 357+18, SOLID RT (EDGELINES, MACHIA ROAD, TH-4) (ALL LINES WILL INCLUDE & BREAKS FOR SIDE ROADS) STA. 355+00 TO 360+00, SOLID LT & RT STA. 357+18, DOUBLE SOLID RT (MACHIA ROAD, TH-4) STA. 357+18, (MACHIA ROAD, TH-4) ERECTING SALVAGED SIGNS AS SHOWN - I TEMPORARY TEMPORARY LETTER OR SYMBOL, PAINT DURABLE LETTER OR SYMBOL (OPTION BID ITEM) STA. 357+18, (MACHIA ROAD, TH-4) GRAVEL DRIVE DRIVE GRAVEL DRIVE STA, 356+55, RT STA. 356+76, RT DRIVE STA. 359+50, LT GRAVEL DRIVE WEIGHT R=115'-0" LIMIT GRAVEL∞ DRIVE 5 ST A. 356+37 EX.WIDTH = 33'-6" TONS Machia Rd 宣 XX -REMOVAL OF EXISTING PAVEMENT AREAS, SEE NOTE #3 M.P.H. STA. 356+76, RT STA.358+39, LT WEIGHT R=37'-0" LIMIT 0780 (SEE NOTE 4) R 0609 0680 5 TONS PAVED DRIVE Př. PAVED DRIVE 35>×/0/1984 **WESTBOUND** VT ROUTE 78 MACHIA ROAD TH-4 MM 6.765 = STA. 357+18 PAVED 359+00 **EASTBOUND** HIGHGATE LIMIT OF PAVING -30" RCP STA. 357+12, RT GUTTER STA. 356+90, RT STA. 359+04, RT STA. 357+00, RT ST A. 357+90 EX.WIDTH = 24 N 0780 0609 0680 N NOTES: R&S TH 48 PINE PLAINS I.FOR LEGENDS, SEE SHEET 19. 2. ALL EXISTING SIGNS NOT SHOWN SHALL BE RETAINED. VT Rte 78 3. REMOVE 4 INCHES OF EXISTING PAVEMENT AS SHOWN.
PAYMENT TO BE MADE UNDER ITEM 203.15 - COMMON
EXCAVATION. IF LESS THAN 4 INCHES OF PAVEMENT IS
ENCOUNTERED, REMOVAL OF SUBBASE SHALL BE PAID UNDER
ITEM 203.15 - COMMON EXCAVATION.
REPLACE WITH 4 INCHES OF ITEM 651.35 - TOPSOIL,
651.15 - SEED, 651.18 - FERTILIZER, 651.20 AGRICULTURAL LIMESTONE AND 653.20 - TEMPORARY EROSION
MATTING. ESTIMATED QUANTITIES OF THE INDICATED ITEMS
HAVE BEEN INCLUDED FOR USE AS DIRECTED BY THE ENGINEER. STOP PINE PLAINS ROAD TH-48 MM 6.76I = STA. 356+96 GRAVEL (CLASS 4) ∾[STOP] B-B 6780 357+00 . R S TH 48 PINE PLAINS 4. THE ADVISORY SPEED SHALL BE DETERMINED AS DIRECTED BY THE ENGINEER USING AN ESTABLISHED ENGINEERING PRACTICE AS LISTED IN SECTION 2C.O8 OF THE MUTCD. STA. 356+98, RT STA. 356+95, RT DEAD DEAD NOT TO SCALE END END SWANTON-SHELDON PROJECT NAME: **PROJECT** PROJECT NUMBER: STP 2715(1) **LAYOUT** FILE NAME: p07cl86.dgn PLOT DATE: 4/24/2014 PROJECT LEADER: G. EDWARDS DRAWN BY: G. BARRETT **Stantec SHEET #49** DESIGNED BY: G. BARRETT CHECKED BY: M. FOISY SHEET 67 OF 121