## CERTIFICATE OF HIGHWAY MILEAGE YEAR ENDING FEBRUARY 10, 2016

Fill out form, make and file copy with the Town Clerk, and mail ORIGINAL, before February 20, 2016 to: Vermont Agency of Transportation, Division of Policy, Planning and Intermodal Development, Mapping Section One National Life Drive, Montpelier, VT 05633.

We, the members of the legislative body of ST. GEORGE

in CHITTENDEN

County

on an oath state that the mileage of highways, according to Vermont Statutes Annotated, Title 19, Section 305, added 1985, is as follows:

## PART I - CHANGES\_TOTALS - Please fill in and calculate totals.

Town Highways	Previous Mileage	Added Mileage	Subtracted Mileage	Total	Scenic Highways
Class 1	0.000		111111111111111111111111111111111111111	-	0.000
Class 2	0.370		-0.217	0.370	0.000
Class 3	<i>Plass 3</i> 1.42		-0.03	1.18	0.000
State Highway	3.693			3.693	0.000
Total	5.483	4. 7. 40 S. 3. 40 S. 2.	*	5.243	0.000
Class 1 Lane	0.000			-	
Class 4	0.69	+0.03	3	0.72	0.000
Legal Trail	0.00				5

<sup>\*</sup> Mileage for Class 1 Lane, Class 4, and Legal Trail classifications are NOT included in total.

## PART II - INFORMATION AND DESCRIPTION OF CHANGES SHOWN ABOVE.

- 1. NEW HIGHWAYS: Please attach Selectmen's "Certificate of Completion and Opening".
- 2. DISCONTINUED: Please attach SIGNED copy of proceedings (minutes of meeting).
  -0.21 mi CL3 TH-3 (Goose Creek Rd) discontinued
- 3. RECLASSIFIED/REMEASURED: Please attach SIGNED copy of proceedings (minutes of meeting).

  0.03 mi CL3 TH-8 reclassified as as CL4 Not Up To Standards (NUTS) pursuant to 19 V.S.A. 305(a)
- 4. SCENIC HIGHWAYS: Please attach a copy of order designating/discontinuing Scenic Highways.

IF THERE ARE NO CHANGES IN MILEAGE: Check box and sign below. [ ]
PART III - SIGNATURES - PLEASE SIGN.  Selectmen/ Aldermen/ Trustees Signatures:
T/C/V Clerk Signature: 0. Publing Date Filed: 2-18-16  Please sign ORIGINAL and return it for Transportation signature.
AGENCY OF TRANSPORTATION APPROVAL: Signed copy will be returned to T/C/V Clerk.  APPROVED:  Representative, Agency of Transportation  DATE: 5/12/2016

## **Vermont Statutes Annotated**

## 19 V.S.A. § 305. Measurement and inspection

# Received

FFB 22 2016

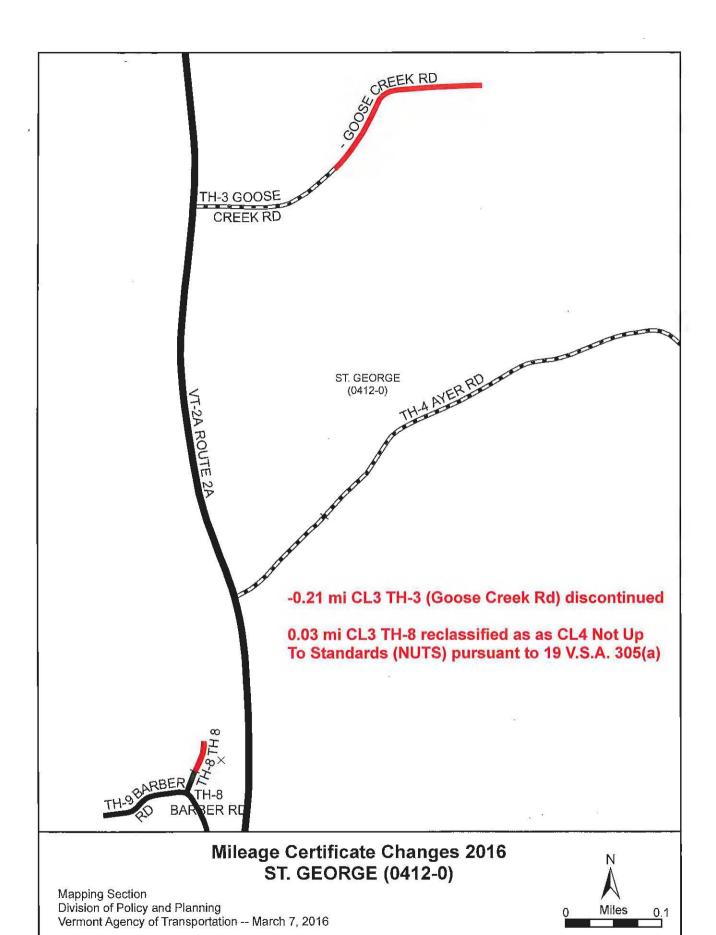
Policy, Planning & Intermodal Development Division

## § 305. Measurement and inspection

- (a) After reasonable notice to the selectboard, a representative of the agency may measure and inspect the class 1, 2, and 3 town highways in each town to verify the accuracy of the records on file with the agency. Upon request, the selectboard or their designee shall be permitted to accompany the representative of the agency during the measurement and inspection. The agency shall notify the town when any highway, or portion of a highway, does not meet the standards for its assigned class. If the town fails, within one year, to restore the highway or portion of the highway to the accepted standard, or to reclassify, or to discontinue, or develop an acceptable schedule for restoring to the accepted standards, the agency for purposes of apportionment under section 306 of this title shall deduct the affected mileage from that assigned to the town for the particular class of the road in question.
- (b) Annually, on or before February 10, the selectboard shall file with the town clerk a sworn statement of the description and measurements of all class 1, 2, 3, and 4 town highways and trails then in existence, including any special designation such as a throughway or scenic highway. When class 1, 2, 3, or 4 town highways, trails, or unidentified corridors are accepted, discontinued, or reclassified, a copy of the proceedings shall be filed in the town clerk's office and a copy shall be forwarded to the agency.
- (c) All class 1, 2, 3, and 4 town highways and trails shall appear on the town highway maps by July 1, 2015.
- (d) At least 45 days prior to first including a town highway or trail that is not clearly observable by physical evidence of its use as a highway or trail and that is legally established prior to February 10, 2006 in the sworn statement required under subsection (b) of this section, the legislative body of the municipality shall provide written notice and an opportunity to be heard at a duly warned meeting of the legislative body to persons owning lands through which a highway or trail passes or abuts.
- (e) The agency shall not accept any change in mileage until the records required to be filed in the town clerk's office by this section are received by the agency. A request by a municipality to the agency for a change in mileage shall include a description of the affected highway or trail, a copy of any surveys of the affected highway or trail, minutes of meetings at which the legislative body took action with respect to the changes, and a current town highway map with the requested deletions and additions sketched on it. A survey shall not be required for class 4 town highways that are legally established prior to February 10, 2006. All records filed with the agency are subject to verification in accordance with subsection (a) of this section.
- (f) The selectboard of any town who are aggrieved by a finding of the agency concerning the measurement, description, or classification of a town highway may appeal to the transportation board by filing a notice of appeal with the executive secretary of the transportation board.
- (g) The agency shall provide each town with a map of all of the highways in that town together with the mileage of each class 1, 2, 3, and 4 highway, as well as each trail, and such other information as the agency deems appropriate

Excerpt of 19 V.S.A. § 305 - Measurement and inspection from Vermont Statutes Online located at – http://legislature.vermont.gov/statutes/section/19/003/00305

December 2015



## TOWN OF ST. GEORGE NOTICE OF EXAMINATION OF PREMISES AND PUBLIC HEARING FOR DISCONTINUANCE OF A 0.21-MILE PORTION OF THE RIGHT-OF-WAY FOR GOOSE CREEK ROAD (TOWN HIGHWAY #3)

Pursuant to the requirements of Title 19, Chapter 7 of the Vermont Statutes Annotated, the Town of St. George Selectboard will conduct an examination of the premises and public hearing on Thursday, December 17, 2015, to consider the discontinuance of a 0.21-mile portion of the right-of-way for Goose Creek Road (Town Highay # 3), which is a Town Class 3 highway. All interested parties shall meet for the following:

1. An **inspection of the premises at 3:00 PM** on December 17, 2015, on Goose Creek Road, to be held about 0.08 miles easterly of Vermont Route 2A, just past the driveway for the lands and premises of Philip Beliveau, and briefly described as follows:

The town highway right-of-way for Goose Creek Road (Town Highway No. 3) extends easterly 0.37 miles from the right-of-way for Vermont Route 2A. The Town of St. George proposes to discontinue the easterly 0.21 miles of said town highway right-of-way, beginning 0.16 miles easterly of Vermont Route 2A proximate to the easterly property line of the lands and premises of Philip Beliveau and continuing easterly for 0.21 miles to the town highway right-of-way's terminus on the lands and premises of the Lisa Dillon Beliveau Revocable Trust.

2. A public hearing following the site inspection at 7:00 PM at the St. George Town Office, 21 Barber Road, St. George, VT 05495, to receive testimony from all persons abutting, owning or interested in the matter of discontinuing a 0.21-mile portion of the right-of-way for Goose Creek Road (Town Highway #3).

Persons wishing to comment, provide testimony or give evidence regarding the proposal may do so in person during the hearing, or by filing their comments, in writing, prior to the hearing.

If, after examining the premises and hearing from any and all interested persons, the Selectboard judges that the public good, necessity and convenience of the inhabitants of the Town of St. George warrants discontinuing the 0.21-mile portion of the right-of-way for Goose Creek Road (Town Highway No. 3), it will be so ordered.

Dated at St. George, Vermont, this 12th day of November, 2015.

Selectboard Chair /s/ Charles Scott



State of Vermont

Agency of Transportation

Division of Policy, Planning and Intermodal Development - Mapping Section

1 National Life Drive

Montpelier, VT 05633-5001

http://vtrans.vermont.gov/

Telephone: 802-828-2600 Fax: 802-828-2334

Email: johnathan.croft@vermont.gov

October 16, 2015

Charles Scott Town of St. George Selectboard PO Box 874 Williston, VT 05495

Dear Mr. Scott,

It has been brought to the attention of the VTrans Mapping Section that the end of TH-8 (0.03 miles) in the Town of St. George is not being maintained to class 3 town highway standards and seems to have a basketball court built on the highway alignment. I seek clarification from the Selectboard regarding this highway's classification and if the 0.03 miles remaining section is being maintained all year round. TH-8 is currently included in the class 3 town highway mileage and shown on the 2015 St. George Town Highway Map as class 3 by the Mapping Section, as can be seen on the attached maps.

On October 15, 2015, Michael Trunzo of Mapping performed a review of this highway and found that it is not fully being maintained to the class 3 standard defined in 19 V.S.A. § 302

19 V.S.A. St. George 14-8 (3) Not5 - 0.03 miles

determine

2 highway Lett sont to Town 10/16/15

under non This woul

and suffic considerat on highways other than class 1 or resentative of the Agency shall

tys are a highway negotiable ndard manufactured pleasure car. ce and base, adequate drainage, nce, except that based on safety aployees, the selectboard shall, by

rule adopted under 24 v.S.A. cnapter 59, and after following the process for providing notice and hearing in section 709 of this title, have authority to determine whether a class 3 highway, or section of highway, should be plowed and made negotiable during the winter. However, a property owner aggrieved by a decision of the selectboard may appeal to the transportation board pursuant to subdivision 5(d)(9) of this title.



State of Vermont

Agency of Transportation

Division of Policy, Planning and Intermodal Development - Mapping Section

1 National Life Drive

Montpelier, VT 05633-5001

http://vtrans.vermont.gov/

Telephone: 802-828-2600 Fax: 802-828-2334

Email: johnathan.croft@vermont.gov

October 16, 2015

Charles Scott Town of St. George Selectboard PO Box 874 Williston, VT 05495

Dear Mr. Scott,

It has been brought to the attention of the VTrans Mapping Section that the end of TH-8 (0.03 miles) in the Town of St. George is not being maintained to class 3 town highway standards and seems to have a basketball court built on the highway alignment. I seek clarification from the Selectboard regarding this highway's classification and if the 0.03 miles remaining section is being maintained all year round. TH-8 is currently included in the class 3 town highway mileage and shown on the 2015 St. George Town Highway Map as class 3 by the Mapping Section, as can be seen on the attached maps.

On October 15, 2015, Michael Trunzo of Mapping performed a review of this highway and found that it is not fully being maintained to the class 3 standard defined in 19 V.S.A. § 302.

## 19 V.S.A. § 302. Classification of town highways

- (3) Class 3 town highways:
- (A) Class 3 town highways are all traveled town highways other than class 1 or 2 highways. The selectmen, after conference with a representative of the Agency shall determine which highways are class 3 town highways.
- (B) The minimum standards for class 3 highways are a highway negotiable under normal conditions all seasons of the year by a standard manufactured pleasure car. This would include but not be limited to sufficient surface and base, adequate drainage, and sufficient width capable to provide winter maintenance, except that based on safety considerations for the traveling public and municipal employees, the selectboard shall, by rule adopted under 24 V.S.A. chapter 59, and after following the process for providing notice and hearing in section 709 of this title, have authority to determine whether a class 3 highway, or section of highway, should be plowed and made negotiable during the winter. However, a property owner aggrieved by a decision of the selectboard may appeal to the transportation board pursuant to subdivision 5(d)(9) of this title.

(C) A highway not meeting these standards may be reclassified as a provisional class 3 highway if within five years of the determination, it will meet all class 3 highway standards.

http://legislature.vermont.gov/statutes/section/19/003/00302

I seek clarification from the St. George Selectboard regarding the classification of TH-8 and whether it has been reclassified to trail or class 4, or if it has been discontinued. If neither has occurred and the Town does not plan to bring this highway back to class 3 town highway standards, I recommend that we deem this highway as "Not Up To Standard" and remove the stated aid funding in the upcoming 2016 Mileage Certificate.

Thank you in advance for any information regarding the status and classification of TH-8. Please feel free to contact me with any questions or comments regarding this request, or mapping in general.

Sincerely,

Johnathan Croft

AOT GIS Database Administrator

VTrans Mapping Section

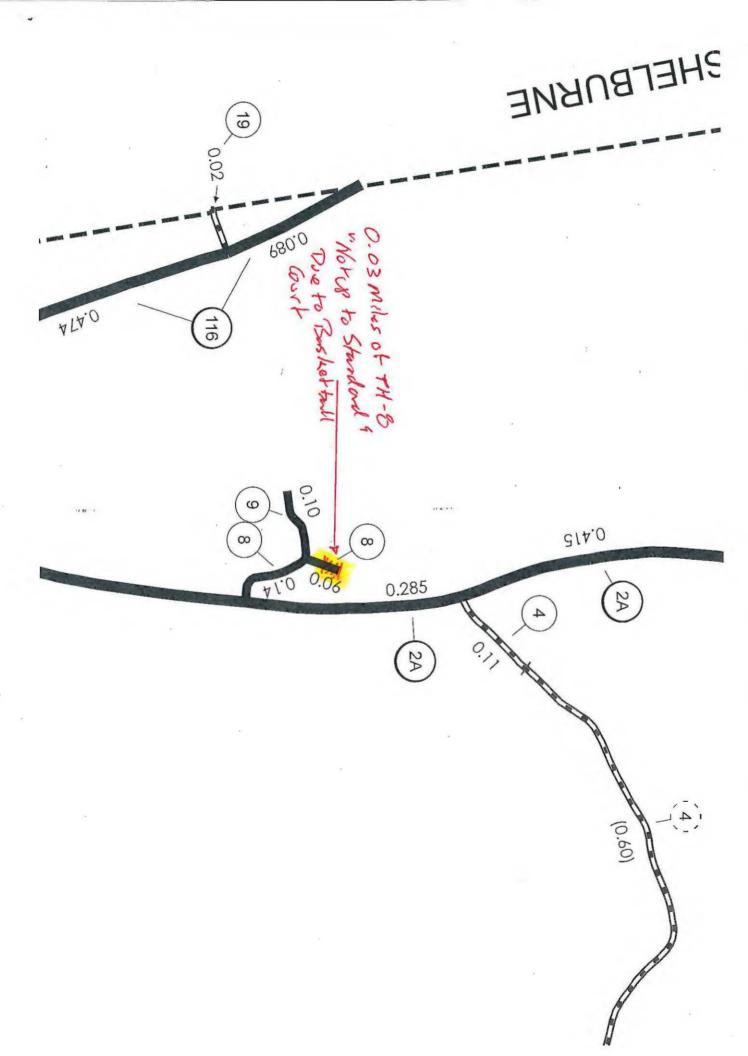
JFC/ifc

Enclosures


cc: Barbara Young – St. George Town Administrator
David Blackmore – District Transportation Administrator – District 5
Dick Hosking – District Project Manager – District 5

This map was funded to part invooply grants from the Federal Highway Administration, U.S. Department of Transportation. This representation of the authors expressed herein do not recessarily state or reflect these of the U.S. Department of Transportation

Est more information contact: Vursion Agency of Transportation, Division of Policy, Planning & Intermode) Sevelopment - Mapping Section, 1 National Life Drive, Manipeller, VT 05033-5001 Talephone: 802-828-2600.







## Alley, Kerry

From:

Town Administrator <stgeorgevtta@gmail.com>

Sent:

Friday, February 26, 2016 12:05 PM

To:

Alley, Kerry

Subject:

RE: St. George TH-3 (Goose Creek Rd) partial discontinuance

Attachments:

20160226130106755.pdf

Kerry,

The road commissioner drew a dark line across the road. Hope this helps.

Barbara

From: Alley, Kerry [mailto:Kerry.Alley@vermont.gov]

Sent: Thursday, February 25, 2016 3:21 PM

To: Town Administrator

Subject: RE: St. George TH-3 (Goose Creek Rd) partial discontinuance

Hi Barbara,

Thanks for sending along copies the documentation for TH-3. I think I figured out the new location of the terminus of Goose Creek Rd (due south of the SE corner of the parcel of #89 Goose Creek Rd). However, it would be helpful if you or your Road Commissioner could confirm my interpretation of the description or indicate the correct location on the map.

You may have noticed that the Mileage Certificate contained a pre-loaded 0.03 mi adjustment for TH-8 because of the basketball court. Before I process that adjustment, can you confirm whether any portion of TH-8 is plowed in the winter?

Thanks again for your help!

Kerry

From: Town Administrator [mailto:stgeorgevtta@gmail.com]

**Sent:** Thursday, February 25, 2016 2:07 PM **To:** Alley, Kerry < <u>Kerry.Alley@vermont.gov</u>>

Subject: RE: St. George TH-3 (Goose Creek Rd) partial discontinuance

Hi Kerry,

Attached are the recorded documents in the Town's land records related to the discontinuance of a portion of Goose Creek Road.

The town attorney did not find a survey map. I will talk to the Road Commissioner about marking the map you sent.

Barbara

Barbara Young

St. George Town Administrator E911 Coordinator 21 Barber Road, St. George VT 05495 PH 802-482-5272 FX 802-482-5548

Hours: By appointment www.stgeorgevermont.com

Under Vermont's Open Records law, all e-mail and e-mail attachments received by Town of St. George officials are likely to be regarded as public records which may be inspected by any person upon request, unless otherwise made confidential by law.

From: Alley, Kerry [mailto:Kerry.Alley@vermont.gov]
Sent: Wednesday, February 24, 2016 12:15 PM

To: stgeorgevtta@gmail.com

Subject: St. George TH-3 (Goose Creek Rd) partial discontinuance

Attached: StGeorgeTH3 NewTerminus.pdf;

Hello Barbara,

Thank you for sending in the 2016 Certificate of Highway Mileage Certificate for St. George. Could you also provide me with copies of additional documentation regarding the discontinuance of the end of TH-3 (Goose Creek Rd)? I already have a copy of the Notice of Examination and Hearing. I also need the minutes from the examination/hearing, and the minutes (or order) indicating that the Selectboard took action, in order to process this change. Any additional documentation demonstrating that the statutory process was followed in the discontinuance would also be helpful.

Also, it is unclear to me exactly where the new terminus of TH-3 should be mapped. I am assuming the measures provided in the description are approximate, and I am unsure of the accuracy of the parcel data I have access to. If you have a survey map that clearly indicates where the class 3 highway now ends, that would be most helpful. Otherwise, I've attached a map of Goose Creek Ln with imagery so that someone could indicate the new terminus more precisely. Please let me know if you have any questions.

Thank you in advance for your help making our data as accurate as possible,

Kerry

Kerry Alley
AOT Mapping & GIS Specialist
Vermont Agency of Transportation (VTrans)
Kerry.Alley@vermont.gov — Please note new email address
(802) 828-3666



## Alley, Kerry

From:

Town Administrator <stgeorgevtta@gmail.com>

Sent:

Thursday, February 25, 2016 2:07 PM

To:

Alley, Kerry

Subject:

RE: St. George TH-3 (Goose Creek Rd) partial discontinuance

Attachments:

20160225145825855.pdf

Hi Kerry,

Attached are the recorded documents in the Town's land records related to the discontinuance of a portion of Goose Creek Road.

The town attorney did not find a survey map. I will talk to the Road Commissioner about marking the map you sent.

### Barbara

Barbara Young
St. George Town Administrator
E911 Coordinator
21 Barber Road, St. George VT 05495
PH 802-482-5272
FX 802-482-5548
Hours: By appointment
www.stgeorgevermont.com

Under Vermont's Open Records law, all e-mail and e-mail attachments received by Town of St. George officials are likely to be regarded as public records which may be inspected by any person upon request, unless otherwise made confidential by law.

**From:** Alley, Kerry [mailto:Kerry.Alley@vermont.gov] **Sent:** Wednesday, February 24, 2016 12:15 PM

To: stgeorgevtta@gmail.com

Subject: St. George TH-3 (Goose Creek Rd) partial discontinuance

Attached: StGeorgeTH3\_NewTerminus.pdf;

### Hello Barbara,

Thank you for sending in the 2016 Certificate of Highway Mileage Certificate for St. George. Could you also provide me with copies of additional documentation regarding the discontinuance of the end of TH-3 (Goose Creek Rd)? I already have a copy of the Notice of Examination and Hearing. I also need the minutes from the examination/hearing, and the minutes (or order) indicating that the Selectboard took action, in order to process this change. Any additional documentation demonstrating that the statutory process was followed in the discontinuance would also be helpful.

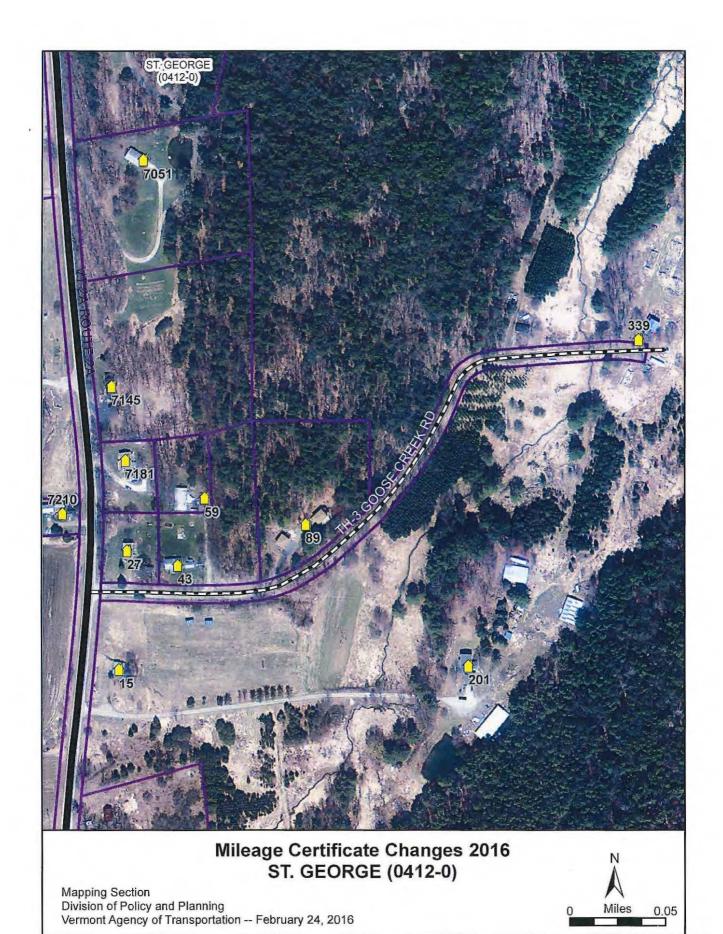
Also, it is unclear to me exactly where the new terminus of TH-3 should be mapped. I am assuming the measures provided in the description are approximate, and I am unsure of the accuracy of the parcel data I have access to. If you have a survey map that clearly indicates where the class 3 highway now ends, that would be most helpful. Otherwise,

I've attached a map of Goose Creek Ln with imagery so that someone could indicate the new terminus more precisely. Please let me know if you have any questions.

Thank you in advance for your help making our data as accurate as possible,

Kerry

Kerry Alley
AOT Mapping & GIS Specialist
Vermont Agency of Transportation (VTrans)
Kerry.Alley@vermont.gov — Please note new email address
(802) 828-3666



January 22 AD 2016

SELECTBOARD'S RETURN 64 6 o'clock 41
TOWN OF ST. GEORGE, VERMONT

ORDER DISCONTINUING TOWN HIGHWAY RIGHT OF WAY

Re: Discontinuance of a 0.21-Mile Portion of the Goose Creek Road (Town Highway No. 3) Right of Way

The Town of St. George Selectboard held a duly warned public hearing on December 17, 2015, pursuant to 19 V.S.A. § 708, et seq., for the purpose of receiving testimony and hearing all persons interested in the matter of whether the Town of St. George should discontinue the easterly 0.21 mile portion of the right of way for Goose Creek Road (Town Highway No. 3). Goose Creek Road is presently designated and classified as a Class 3 Town Highway that has a width of forty nine and a half feet (3 rods) for its entire length and runs roughly 0.37 miles easterly from the right of way for Vermont Route 2A. The existing right of way for Goose Creek Road (Town Highway No. 3) was laid out decedes ago and is shown and depicted as running easterly from Vermont 2A to the lands and premises now or formerly owned by Raymond Williams on a survey entitled, "Portion of Property, Armand and Harriet Beliveau, East of Route 2A," prepared by Harris G. Abbott, dated January 17, 1972 and recorded in Map Slide 76-85 of the Town of St. George Land Records. The lands and premises of Raymond Williams are now owned by the Lisa Dillon Beliveau Revocable Trust ut/ta October 20, 2009 which also owns the land on both sides of the easterly 0 21-mile portion of Goose Creek Road (Town Highway No. 3) that is to be discontinued.

The Notice of Examination of Premises and Public Hearing for Discontinuance of a 0.21-Mile Portion of the Right of Way for Goose Creek Road (Town Highway No. 3) was posted in the Town of St. George Clerk's Office on November 16, 2015, and mailed to the Town of St. George Planning Commission on November 12, 2015. A Certificate of Posting and Delivery is attached hereto as Exhibit 1. The Notice was published in the Williston Observer, a local newspaper of general circulation, on December 3, 2015. A copy of the Notice, as it appeared in the December 3, 2015 issue of the Williston Observer is attached as Exhibit 2. On November 12, 2015, notice was sent by certified mail, return receipt requested to interested parties and thereafter additional reasonable steps were taken to give notice to all interested parties. A Certificate of Service is attached hereto as Exhibit 3. Copies of the certified mail returned receipts and other evidence that interested parties were provided with notice are attached hereto as Exhibit 4.

The Town of St. George Selectboard held a public examination of the premises and a public hearing on December 17, 2015. Minutes of the hearing are attached hereto as Exhibit 5. At the hearing the Town of St. George Selectboard received testimony that the discontinuance of the 0.21-mile portion of the Goose Creek Road (Town

20160225145825855 pdf

Highway No. 3) right of way would be for the public good, necessity and convenience from Neil Boyden, St. George Road Commissioner, who testified as to the costs and expenses of the Town of St. George's maintenance of the roadway, the cost savings to the Town's taxpayers in discontinuing the road, and the Town's costs to upgrade the road to Class 3 standards, including replacing culverts, obtaining wetlands and related permits, ditching, gravel and tree work. At the hearing, the Selectboard also, received testimony from Lisa Dillon Beliveau, Trustee and the landowner owning the property abutting both sides of the right of way, who raised safety concerns with the continued public status of the road, including cars driving on it thinking it was a "through road" to Oak Hill Road, and that trash was often deposited on the sides of the road. Phill Gingrow also testified that it was in the public good, necessity and convenience for the Town to do what it can to reduce road maintenance costs, including discontinuing this 0.21 mile portion of Goose Creek Road (Town Highway No. 3). The Selectboard also received documentation relating to the roadway, including two surveys, recorded at Slide 76-89 and Slide 118 of the Town of St. George Land Records; showing the extent of the road's right of way.

Having conducted the public hearing and the examination of the premises, the Town of St. George Selectboard hereby determines, based on testimony and evidence submitted at the public hearing, that the easterly 0.21 mile portion of the right of way for Goose Creek Road (Town Highway No. 3) be discontinued. This action was taken for the public good, convenience and necessity of the inhabitants of the Town of St. George.

WHEREFORE, it being determined that the public good, necessity and convenience of the inhabitants of the Town of St. George support discontinuance, the Selectboard hereby orders that the easterly 0.21 mile portion of the right of way for Goose Creek Road (Town Highway No. 3) is discontinued immediately and the right of way automatically reverts to the landowner, that owns the underlying land, being the Lass Dillon Beliveau Revocable Trust u/t/a October 20, 2009, pursuant to 19 V.S.A. § 775.

The Selectboard further finds that said discontinued right of way for the easterly 0.21 mile portion of the right of way for Goose Creek Road (Town Highway No. 3) may be more particularly bounded and described as shown on a survey entitled, "Portion of Property, Armand and Harriet Beliveau, East of Route 2A," prepared by Harris G. Abbott, dated January 17, 1972, and recorded in Map Slide 76-89 of the Town of St. George Land Records (the "Survey"), as follows:

Being a three rod wide right of way, depicted as "Goose Creek Road 49.5' R/W" on the Survey, and the northerly boundary of said right of way may be described as follows: beginning at a point in the northerly right of way boundary line for Goose Creek Road (Town Highway No. 3) that is 575 feet, more or less, westerly of the easterly terminus of said right of way as shown

on the Survey, which point is also the southeasterly corner of the lands and premises of Philip Beliveau and Caroline Jalbert, conveyed to them by Warranty Deed of Philip Beliveau and Gregory Beliveau, Co Trustees of the Harriet G. Beliveau Revocable Trust wha dated October 3, 1983, and Co-Trustees of the Armand J.P. Beliveau Revocable Trust wha dated October 3, 1983, dated May 18, 2007, and recorded in Book 31, Page 318 of the Town of St. George Land Records, which point is also shown on a survey plat entitled "Survey of a Portion of the Lands of the Harriet G. Beliveau Revocable Trust, Goose Creek Road, St. George, Vermont," prepared by McCain Consulting, Inc., dated January 18, 2007, last revised March 27, 2007, and recorded in Slide 118 of the Town of St. George Land Records, thence N5157E a distance of 224 feet, more or less; thence N41345E a distance of 182 feet, more or less; thence N5454E a distance of 103 feet, more or less to the leasterly terminus of the northerly boundary of said right of way, all as shown on the Survey.

. 10	distanc	e of 103	leet, more (	r less t	o the ea	sterly t	erminus	of the	iorthoriz
	bounda	ry of said	l right-of w	av. all	ag ahna	m on the	Summer		отецену
.: 4	1.0	THE STATE OF			3.10		S Dur vey		
		1, 5, 11, 13	man in the	1			2000		
Y.	B 15 1	l.	36. I II		[		820 3	1	- 1
	12 10 60	3	338 7 6 1	die a		for the	S. 13% -	11/2	
	DATEL	at St. G	eorge, Veri	mont. th	nia 2 13	day of	lonnoru	9010	
	1	free 1	24 m. 1. 1. 1. 1. 1. 1. 1. 1. 1. 1. 1. 1. 1.	× 1			ацииту,	2010.	
SEL	ECTROA	RD OF	HE TOWN					2 115	
TT			ALC: YUVEN	OFST	GEOR	CE		7.11-15	\$[
-				100	17.20	11 13 3		1	S. 110
A tree 3	/////	-	1	A real	1			1 299 S 2	Jan 19
By/	100	11/	120	D.	<u> </u>	anna	1 00	nam	<b>~</b>
·	harles S	ALV COLO	1	L Dy	1 7 7 1 1	- 0 V V	1 111	00.0	4
		CONTRACTOR	出經沙沙	A. 15. 10.	Nina	Pascia,	Vice Cha	ir .	2602/34110-
1		沙兰 教徒	114673.002:11	1.17	ALT MEST	1	12 1 1 1 1 1 1 1 1 1 1 1 1 1 1 1 1 1 1	W. 18. 11.	Sec. 11 3.
115 . 115	A to Kes alde	2 10.	11/		15-110-5	1//	10		est description
By:	21501	· rung	(	D.,	////	27			
T. Y	Verma Ri	1 1	Z	_ ъу	6	vary.	100	-	2 1 3 1 1 1 1 1 1 1 1 1 1 1 1 1 1 1 1 1
14		ь.	翻译 到		Harr	y Bowen	(WX) 17 (A)	Comparts	
	V Street	W. Frank	1 10 10 1	100	115	1/211	W	1.1	*
. i.	11.00	1.10	17	- 7 1	1 1			2 E	· 17.
By:	0.108	Mologo	4			8	8		
	eff Pillst	direct.	(1)	— · · i	li l.,	J. V	NA access		1.1.
· V	THE SHEET	1		: King of	( - · · ·	N. 11:2	Jest IV	38 M ( )	
	型 强烈	机工厂设置	<b>K</b> alan	·安良.	1	1. 11.	3 1/11.	4.49	
	1.0		n ser tone i		1	12 To		4-11:11	
8	2000			2				a to An	and the
		11	1 1 1 1 1 1 1 1 1 1 1 1 1 1 1 1 1 1 1		Hillia		100		
100	1.0	F	1 2 to 1 to 1 to 2	1	11	12., H **		1. Dec. 3.5	B 100 300 W
	- 10	0 8	1 1 1		i. *:	11	5 6.65	F 14	25.0
		J	1 11 11	- J. M.	4.0 mm				2 2 22
- 139	N 192		1	e a e		4 g 2	1	Sec. 200	58
500					11- 11		* Fr. 1	10 E	plant a
5 R 2	18 S. C.	1 m			Co s	(A. 5)	0	100	
E 520	9,4	to 1975.	F + . F	· 1.4	11 11 1	g a Marie			F1
	100	1 31				-1	Togeth enc		n a *
Ž.		por Care			1.			100	
57016-001	Selectioned Retu	n Goose Creek P	d Discontinuence Fine	d res		e and t		1 2	
10.00			1 1	7.	:			Si manif	8
			- S - S	. ; .	-			4 8 2	
				er la	3	•			is in these
es			3 W W	· 1	1.	746	s		
table HE	I	' ' '			8	10	9830	9 4	
5.7	.i. ii			. ]	100	1.	285	5 6	-
	<del> </del>				E 2 10 10 10 10 10 10 10 10 10 10 10 10 10		100	1. je	
a. a. s		4.5		1.	transmit and	lata, Ega a	- Was in	17	a sa <sup>a co</sup> a - a
	[]		i	$\cdots i \perp$		en seut e	-	ig., is.	as fix or see
		10	1 4	il	la .	11	10 p		4
S. S. S. S.	130 30		1 1	- 1	,	7	8 6		U 8 8
A CHA	daniel SA			10 14	Dig of W	1. /		Mai i	,

## EXHIBIT 1

## TOWN OF ST. GEORGE

RE: DISCONTINUANCE OF A 0.21-MILE PORTION OF THE GOOSE CREEK ROAD (TOWN HIGHWAY No. 3) RIGHT OF WAY

## CERTIFICATE OF POSTING AND DELIVERY

I. Barbara Young Town Administrator for the Town of St. George, do hereby certify that on November 16, 2015. I. did post the attached Notice of Examination of Premises and Public Hearing for Discontinuance of a 0.21 Mile Portion of the Rights of Way for Goose Creek Road (Town Highway No. 3), for the hearing and site examination to be held on Discender 17, 2015, in the Town of St. George Clerks, office. A copy of the posted Notice is attached hereto. I also gave notice to the Town of St. George Planning Commission on November 12, 2015. A copy of the notice delivered to the Town of St. George Planning Commission is attached hereto.

Dated at St. George, Vermont, this 2 day of January, 2016.

Barbara Young Town Administrator

## UPERVISORY UNION MANAGER

a (LNSU) in Hyde Park, Vermont, name Business Manager to proerations of the supervisory union; of high quality educational ser

or level experience providing adapplicable legal and regulatory rinclude budgeting, grant man an facilities and capital improve ing technology and food service.

s are negotiating skills, flexibility frankously, patience strong write including the ability to present adjences faceptonal collabora-kalls are essential.

ikurs are essentia. sess a Bachelor's Degres lit Busior related field, with a Master's i minimum oblive years experilevel accounting is desired.

an informive, proactive student ly serves the school communities de Park Johnson and Materille ille Union Middle School, Tainreer: Mountain Technology and a 11800 with 435 staff members.

y by January 4, 2016 through anc@LNSU.org. or mail-cove correference to

ie, FIR Director iger-Search tervisory Union 7T 05655

# ieds online: server.com

### LEGAL

Torre of Williston Development Review Board Agenda Tuesday, December 22, 2015, at 7:30 p.m. Public Forum/Public Hearing

Public Forum/Habile Moaring.

IP. 16 - 11: Vermont Electric Fower

Transce, LLC (VELCO), 366.

Financie Ridge RD; Rutland VT;

roducist Blackretionacy permit review

to construct an access road, olear 210:
acres of Inn and create a materials

storage area at Redmond Road in
the Agricultural Rural Residential

Zohing District (ARZD).

District (ARZD)
District (ARZD)
District (CSWD) 1021 Redmend
Road, Williston, VI, requests
disorctionary permit approval to
plat are existing subdivided lot off
Redmond Road in the Agricultural
Rural Residential Zoning District
(ARZD)
Minutes from Perember 87-2018
DRB meetings
Communication; First Plans and
Other, Business
Adournment
Agricultural Residential Soning Strict
Residential Residential Residential
Residential Residential Residential
Residential Residential
Residential Residential
Residential Residential
Residential Residential
Residential Residential
Residential Residential
Residential Residential
Residential Residential
Residential Residential
Residential Residential
Residential Residential
Residential Residential
Residential Residential
Residential
Residential Residential
Residential
Residential
Residential
Residential
Residential
Residential
Residential
Residential
Residential
Residential
Residential
Residential
Residential
Residential
Residential
Residential
Residential
Residential
Residential
Residential
Residential
Residential
Residential
Residential
Residential
Residential
Residential
Residential
Residential
Residential
Residential
Residential
Residential
Residential
Residential
Residential
Residential
Residential
Residential
Residential
Residential
Residential
Residential
Residential
Residential
Residential
Residential
Residential
Residential
Residential
Residential
Residential
Residential
Residential
Residential
Residential
Residential
Residential
Residential
Residential
Residential
Residential
Residential
Residential
Residential
Residential
Residential
Residential
Residential
Residential
Residential
Residential
Residential
Residential
Residential
Residential
Residential
Residential
Residential
Residential
Residential
Residential
Residential
Residential
Residential
Residential
Residential
Residential
Residential
Residential
Residential
Residential
Residential
Residential
Residential
Residential
Residential
Residential
Residential
Residential
Residential
Residential
Residential
Residential
Res

Annex at 7878 Williston Road, no.

### LEGAL

Promites George,
Notice of Examination of
Premises and Public Hearing to
Discoulinance of a 0.21 Mile.
Portion of the Right-Of-Way for
Goose Creek Road
(Covra Highway #3)

suant to the requirements of Title Pursuant to the requirements of Title 19, Chapter 7 of the Vermont Statutes Annotated the Vermont Statutes of the Vermont Statutes Annotated the Vermont Statutes of the V meet for the following:

An inspection of the primites at 3,00 PM on December 17,2015; on Goose Creek Road, to be held about 0.08 miles easierly of Vermont Route 2A,

## CLASSIFIEDS

just past the driveway for the lands and premises of Philip Beliveau, and briefly described as follows:

bit ofly described as follows:

The town highway right-of-way for Goose Creek Road Clown Highway No; 3) extends easterly 0.37 miles from the right-of-way for Vermont Route 2A. The Town of St. Goorgo proposes to discontinue the easterly 0.21 miles of said town highway right-of-way, beginning 0.16 miles easterly of Vermont Route 2A procimate to the easterly of Vermont Route 2A procimate to the easterly of Permont Route 2A procimate to the easterly propecty line of the liants and premises of Philip Belivekia and continuing easterly for 0.21 miles to the town highway right-of-way it grains on the Liants and promises of the Lias Dillon Beliveau. Revocable Trust

O.21 miles to the town highway rights of way's ferminus or the lands and prunises of the Las Dillion Bellysan Revocable Trust.

A public hearing following the site inspection at 700 PM at the St. George Town Office, 21 Barbert Read, St. George, V To 5495, to receive (estimeny, from all persons abutting, awaing or interested in the instituting awaing or interested in the institution of the right of yay, from the persons abutting, awaing or interested in the institution of the right of yay, from Goose-Creek Road (Town Highway 83).

Persons wishing to comment, provide testimenty of give evidence reparting the proposal may die of in person and the proposal may die of in person and the proposal may die of in person and the same of the proposal may die of in person and the same of the public good present, the Selections of United Selections of the inhebitation from any and all interested persons, the Selections of United Selections of the Convenience of the inhabitants of the Town of St. George warrants discontinuing the O.17 mile portion of the right-for way for Goose Creek Road (Town Highway No. 3), it will be so ordered.

Dated at St. George, Vermont, this 12th day of November, 2015. Selectboard Chair isl Charles Scott na

### LEGAL

Notice of Adoption
of Town Of St. George
Dog Control Ordinance The Selectboard of the Town of St. George does hereby ordain.

Pursuant to the provisions of Title 24 V.S.A. § 1971 and 24 V.S.A. § 2291(1); (3), (5), (13); (14) and (15), and other, such general coactments as may be material thereto; the Selectboard of the Town of St. George hereby amonds the St. George Dog Control Ordinance to amend the Dog License Fee Schedule Base Dog License TO. \$14.00 FROM \$12.00.

Adopted this 19st day of November 2015.

2015. ST. GEORGE SELECTBOARD /s/

Harry Bowen

Nina Friscia left Pillsbury

Wayne Ring

Charles Scott

Charles Scott

The ensembled TOWN OF ST.
GEORGE DOOF CONTROL.
ORDINANCE shall become
effective on January 18, 2016 a petition signed by not less than 26 of the qualified voters of the Town
requesting a town meeting vote on the question of disapproving the anneaded Town of St. George Dog George Town Clerk or Selective of the Town of St. George Dog Control Ordinance is filed with the Town of St. George Dog Control Ordinance may be viewed at the Town Clerk's office.

For more information, contact:

For more information, conta

Barbara Young, Town Administrator, St. George Town Hall, 21 Barber Rd., St. George, VJ 05495

(802) 482-5272; http://www.stgeorgeverment com/ 120

### LEGAL

Town of Williston
Development Review Boar
Agenda
Tuesday, December 8, 2015,
14 730 p.m.
Public Forum/Public Hearing

Public Rozum/Public Hearing
BLA 16-03: James & Mélisas
Covingtouy-21/Greenwood Langirequest discretionary permit review
to make a boundary line adjustment
by moving 74! acres from Lot 1
(Barkhand Subdivision) currently
10:45 acres, and adding the remainting 74! acres to 21! Greenwood
Lane for a total of 18! I nores in the
Agricultural Residential Zoning
District (ARZD).

DE 16-07. Michael Shoemaker, Northern Builders Inc., PO Box 1555, Williston, requests Pre-Application level review to demolish a dwelling.

## SERVICE DIRECTORY

LP GUY

SNOW PLOWING

Snowplowing Calling & Cand

### EXHIBIT 3


## TOWN OF ST. GEORGE

RE: DISCONTINUANCE OF A 0.21-MILE PORTION OF THE GOOSE CREEK ROAD TOWN HIGHWAY No. 3) RIGHT-OF WAY

## CERTIFICATE OF SERVICE

I, Barbara Young, Town Administrator of the Town of St. George, do hereby certify that on November 12: 2016; I sent notice of the premises examination and public hearing for the discontinuance of a 0.21 mile portion of the right of way for Goose Creek Road (Town Highway No. 8) by United States Certified Mail, Return Receipt Requested, to the persons interested or owning an interest in land which abuts the highway, which persons are listed on the attached

Dated at St. George, Vermont, this A day of January, 2016. Barbara Young Town Administrator






Exhibit 5

MINUTES
St. George Selectionard
December 17, 2015
3:00 pim. Goose Creek Road
7:00 pim. St. George Town Office

# INSPECTION OF THE PREMISES FOR DISCONTINUANCE OF A 0.21-MILE PORTION OF THE RIGHT OF-WAY FOR GOOSE CREEK ROAD (TOWN BIGHWAY#3)

Selectboard members present: Nina Priscia, Jeff Pillsbury, Wayne Ring, Charles Scott

Other town officials present: Neil Boyden (Road Commissioner), Barbara Young (Town Administrator)

Others present: Lisa Beliveau, Philip Beliveau, Steve Faust, David Rugh

David Rugh, reviews the history and outlines the procedure to be followed. Those present walk the road Following the examination of the premises, the mosting is suspended at 3:40 pm, to be resumed at 7:00 pm at the town offices.

#### SELECTBOARD MEETING

Selectboard members present: Nina Priscia, Jeff Pillsbury, Charles Scott :

Other town officials present: Nell Boyden (Road Commissioner), April Pillsbury (Town Clerk/Treasurer), Barbura Young (Town Administrator)

Others present Jim Bonadio (by telephone); David Rugh

Scotty calls the meeting to order at 7:03 pm.

There are no open public comments or changes to the agenda. No conflicts of interest are disclosure by Selectboard members:

# Public Hearing for discontinuance of A 0.21-mile portion of the right-of-way for Goose Creek Road (Town Highway #3)

Members of the public present: Lisa Beliveau, Philip Gingrow, Mary Alice Favro, Steve Favro

David Rugh says that the legal standard for the discontinuance of a road is public good and necessity

Neil Boyden states that the public good is served by the discontinuance of this portion of Goose Creek Road. The Town has not maintained the road since July 2010 such that it is a Class 3 road effectively being maintained as a Class 4 road. Neil estimates the cost to upgrade this portion of Goose Creek Road to Class 3 standards is \$10,000 to \$20,000 that would include ditching, gravel, tree work, and a cultest replacement. Since the cultert is located in a wetlands area, federal and state permits would be needed for the replacement as well as an engineering plan. He

estimates summer maintenance costs at \$1,000 a year and winter maintenance at \$2,500 to \$3,000 annually. The road goes to a vacant house owned by the Lisa Beliveau Trust. Lisa will retain a private right of way because the road is the only access to the house.

Steve Faust thanks Lisa for giving permission for him and his family members to continue to walk on the road.

Lisa Beliveau cites safety concerns with the current road classification that include: cars driving down that road thinking it connects to Oak Hill Road and people dropping trash.

Phil Beliveau has asked the Town to install a dead end sign at the beginning of the road.

Phil Gingrow states that this is not the first time that the discontinuance of this portion of Goose Creek Road has come up; it has been the wish of the Beliveau family for a long time. Road maintenance is a large expense for the Town and whatever it can do to reduce costs, he encourages the Selectboard to do it.

Charles Scott states that the discontinuance of this portion of Goose Creek Road sets up the Town to look at all Class 3 roads in Town and for the Selectboard to understand the discontinuance process. The Selectboard is looking at the fairness issue of town maintainedroads that serve two to three houses versus roads that are privately maintained and serve 10 to 15 houses.

End of testimony.

MOTION by Charles Scott, SECOND by Jeff Pillsbury for the Town of Saint George to discontinue a 0.21-mile portion of the right-of-way for Goose Creek Road (Town Highway #3) beginning at the south easterly corner of Philip Beliveau's property and continuing easterly to the road's terminus on the lands and premises of the Lisa Dillon Beliveau Revocable Trust. VOTING: unanimous;

APPROVE NOVEMBER 19, 2015 MINUTES
MOTION by Charles Scott, SECOND by Jeff Pillsbury to approve the November 19, 2015 minutes.
VOTING; unanimous, inotion carries.

### VLCT CLASS 4 MODEL POLICY

Neil recommends that the Town wait for the decision of the Town of Underhill's appeal to the Vermont Supreme Court concerning the maintenance of Class 4 roads.

#### TOWN CLERK ITEMS

The Selectboard approves the monthly order and monthly financials. The tax sale from December 16, 2015 had one potential bidder.

April discusses yoult security with the Selectionard. She will post a sign that no cell phones and no cameras are allowed in the yault.

Effective immediately, the Road commissioner will sign the truck permits:

Jim Bonadio of Hosting Vermont reports to the Selectboard about his review of the security of the Saint George website. Jim states that the exposure of the Town's email accounts on the website creates spam. Also, emailing an open form, like the Business Personal Property form, is a security issue. He recommends that the Town has a secure certificate for the website and for

A secure certificate will not protect the website and small from embedded content from sources like Front Porch Forum and Facebook.

Jim said there are broken links on the site, e.g., the resources link. The Zoning Administrator link to the resources link is broken. Jim recommends keeping everything on a secure server.

Barbara will talk to Kris Crown about website security.

HAPPENINGS AROUND ST. GEORGE
The CCRPC sight line study of Winterpottom Road has been forwarded to VTrans to implement the brush clearance and sign upgrade recommendations

Vermont Gas has begun its pipeline work in St George. The Town extends its easement agreement for one year.

The Hinesburg PD issued 10 tickets in October.

The Selectboard will be studying zoning fees and impact fees.

The Selectboard reviews the FY2016 2017 budget. The generator in the capital plan is moved from 2016 to 2017. A sinking fund will be created in June to carry forward under spend in the Planning Commission's current year budget to offset town plan update expenses. Highway state aid is adjusted for the discontinuance of a portion of Goose Creek Road and the reclassification of a portion of Barber Road mandated by VTrans.

MOTION by Charles Scott, SECOND by Nina Friscia to adjourn. VOTING: unanimous; motion