Received 2/20/2024

Certcode 0310-0

VTrans Mapping Section

Fill out form, make and file a copy with the Town Clerk, and submit the Mileage Certificate on or before February 20, 2024 to: Vermont Agency of Transportation, Division of Policy, Planning and Intermodal Development, Mapping Section via email to: aot.mileagecertificates@vermont.gov or if necessary via mail to: VTrans PPAID -Mapping Section, 219 North Main Street, Barre VT 05641.

We, the members of the legislative body of RYEGATE

in CALEDONIA

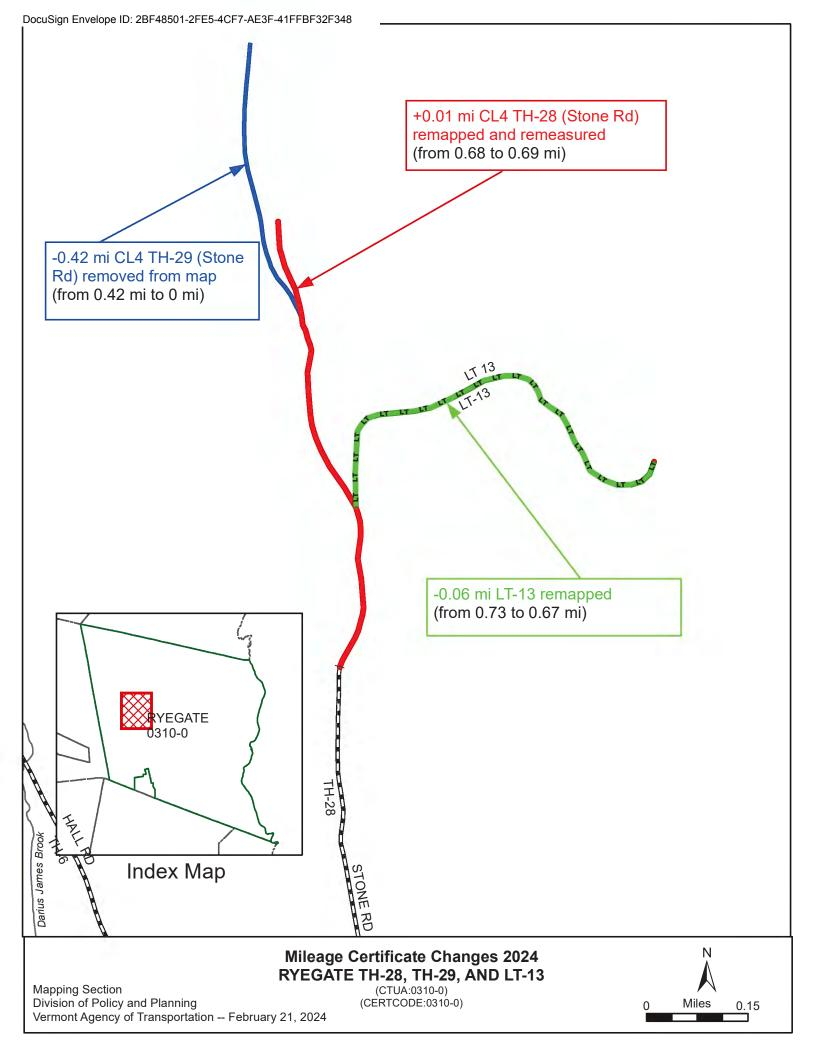
County

on an oath state that the mileage of highways, according to Vermont Statutes Annotated, Title 19, Section 305, added 1985, is as follows:

Town Highways	Previous Mileage	Added Mileage	Subtracted Mileage	Total	Scenic Highway
Class 1	0.000	and	Authority (1986 Shannaha) 466 X and	franche de bases de ser en en e s'e	0.000
Class 2	13.960		,		0.000
Class 3	43.24				0.000
State Highway	17.325	lanur sur ex es essent aproxim			0.000
Total	74.525				0.000
* Class I Lane	0.000		Secretary of the Bayes of the Bayes	grape securiore and solitane and solitane	
* Class 4	6.95	- The control	4	6.54	0.000
* Legal Trail	9.02	,	06	8.96	
II - INFORMATIONEW HIGHWAYS: 1	Please attach Selecti	men's "Certificat	e of Completion ar	nd Opening".	
EECLASSIFIED/RE	Please attach Select lease attach SIGNE MEASURED: Plea	men's "Certificat ED copy of procee se attach SIGNE	e of Completion and dings (minutes of a copy of proceedi	nd Opening". meeting).	neeting).
DISCONTINUED: PORCECLASSIFIED/RED	Please attach Selective selection of the	men's "Certificate ED copy of procee se attach SIGNE	e of Completion and dings (minutes of a copy of proceedi	nd Opening". meeting). ngs (minut. s of n	neeting).
DISCONTINUED: PORCECLASSIFIED/REM	Please attach Selective lease attach SIGNE MEASURED: Please Surveyors: Rd) remapped and reports and r	men's "Certificate ED copy of procee se attach SIGNE moasured; tone Rd) removed	e of Completion and dings (minutes of a copy of proceedi	nd Opening". meeting). ngs (minut. s of n	
DISCONTINUED: PORECLASSIFIED/RED RECLASSIFIED/RED research by Chase & C t mi CL4 TH-28 (Stone in it T-13 remapped;	Please attach Selective lease attach SIGNE MEASURED: Please Surveyors: Rd) remapped and reports and r	men's "Certificate ED copy of procee se attach SIGNE moasured; tone Rd) removed	e of Completion and dings (minutes of a copy of proceedi	nd Opening". meeting). ngs (minut. s of n	
DISCONTINUED: PORCECLASSIFIED/RED RECLASSIFIED/RED RECLASSIFIED/	Please attach Selective Please attach SIGNE MEASURED: Please Chase Surveyors: Rd) remapped and re CLATH-29 (S) S: Please attach a common selection of the common selecti	men's "Certificate ED copy of procee se attach SIGNE. moasured; copy of order design	e of Completion and dings (minutes of a copy of proceeding managementing/discontinu	nd Opening". meeting). ngs (minut s of n ing Scenic Highw	
DISCONTINUED: PORCECLASSIFIED/RED RECLASSIFIED/RED RECLASSIFIED/	Please attach Selective Se	men's "Certificate ED copy of procee se attach SIGNE tone Rd) removed copy of order designers E: Place an X in	e of Completion and dings (minutes of a copy of proceeding managementing/discontinu	nd Opening". meeting). ngs (minut s of n ing Scenic Highw	
DISCONTINUED: PORCECLASSIFIED/RED RECLASSIFIED/RED RECLASSIFIED/	Please attach Selective Please attach SIGNE MEASURED: Please hase Surveyors: Rd) remapped and re 0.42 mi CL4 TH-29 (Si S: Please attach a control of the pl	men's "Certificate ED copy of procee se attach SIGNE tone Rd) removed copy of order designers E: Place an X in	e of Completion and dings (minutes of a copy of proceeding managementing/discontinu	nd Opening". meeting). ngs (minut s of n ing Scenic Highw	

APPROVED:

Johnathan Croft Representative, Agency of Transportation DATE: 2/23/2024



From: DeAndrea, Pam

To: <u>"andrew.smith@ryegatevt.org"</u>

Cc: Kris Jurentkuff; Croft, Johnathan; AOT - Mileage Certificates; Alley, Kerry

Subject: Remeasure of TH-28, TH-29 and LT-13

Date: Thursday, November 2, 2023 4:37:00 PM

Attachments: <u>image002.png</u>

image001.png

Good afternoon Andy,

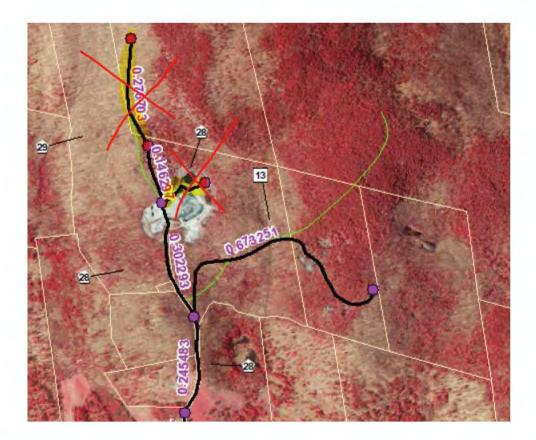
In order to clear up discrepancies over the years of TH-28, TH-29 and LT-13 on the Town Highway maps in Ryegate and to more accurately map the original alignment of these roads, we have used the survey data (and included the 30 rods of TH-28 that was inadvertently left off) to update the road centerline data. Since there is more research needed to define the layout of TH-29, we would suggest dropping this road off the Town Highway map for now until we can get more information on its location.

Based on the findings in the research by Chase & Chase Surveyors, please see the image below for our proposed changes. I have marked in red Xs and highlighted in yellow where we suggest to remove the road centerlines and to assign the piece of road north of the quarry to TH-28 and not TH-29. The numbers in pink are the new length in miles. The change in AOT Miles for the roads would be as follows according to these new measurements. If the Town agrees to these changes, we can preload the change in mileage on the 2024 Mileage Certificate when we send it to you in the new year and update the map in our next map update cycle in summer 2024.

LT-13: -0.06 Legal Trail miles: from 0.73 miles to 0.67 miles

TH-28: +0.01 CL4 miles: from 0.68 miles to **0.69 miles TH-29**: -0.42 CL4 miles: from 0.42 miles to **0 miles**

Thank you so much and let us know if you agree with our proposed changes or if you have any questions.



Best,

Pam

Pamela DeAndrea (she/her) | AOT GIS Professional III Policy, Planning & Research Bureau – Mapping Section Policy, Planning & Intermodal Development Division Vermont Agency of Transportation 219 N. Main Street | Barre, VT 05641 802-793-7555 phone | pam.deandrea@vermont.gov http://ytrans.vermont.gov



Help raise money for Vermonters impacted by flood damage and show your Vermont pride with *Vermont Strong* and *Tough Too* license plates and socks. <u>Click here to purchase your Vermont Strong gear</u> or visit <u>DMV.Vermont.gov/VermontStrong23</u>.

Impacted Vermonters can find resources and referrals by visiting Vermont.Gov/Flood.

Alley, Kerry

From: Andrew Smith <andrew.smith@ryegatevt.org>

Sent: Monday, January 9, 2023 8:11 AM

To: 'Darryl Perkins'; 'Steven Crandall'; Alley, Kerry

Subject:FW: Stone RoadAttachments:Stone Road report.zip

EXTERNAL SENDER: Do not open attachments or click on links unless you recognize and trust the sender.

Andrew Smith
Town of Ryegate
Selectboard Member
andrew.smith@ryegatevt.org
www.ryegatevt.org

From: Kris Jurentkuff <kjurentkuff@chasesurveyors.com>

Sent: Thursday, January 5, 2023 3:55 PM

To: Andrew Smith <andrew.smith@ryegatevt.org> **Cc:** Elizabeth Page <ryegateclerk@yahoo.com>

Subject: Stone Road

Hi Andy,

Attached is a .zip file with our report and relevant supporting documents and maps. I've got one hardcopy put together, which I can either put in the mail or drop off to Liz on my way home one day next week. Shall I put hardcopy in the mail to Peter Musty or will email suffice? I will need a mailing address.

Kris

From: Kris Jurentkuff
To: DeAndrea, Pam

Subject: RE: Early Ryegate Highway maps
Date: Thursday, January 5, 2023 7:53:39 AM

Attachments: image002 png

image003 png image004 png image005 png image006 png

EXTERNAL SENDER: Do not open attachments or click on links unless you recognize and trust the sender.

Different quarries. The big quarry now owned by Mccullough Crushing was the Carter quarry when Stone Rd (TH 28) was laid out in 1881. The Darling-Zastrow quarry was northwest of the Carter quarry on land now owned by Robert Wernecke. Its workings aren't very visible even on the LIDAR hillshade data, but they are there. Carter owned the big quarry until 1895, well after date the two surveys I have found for the Darling-Zastrow Road (1883 & 1885) were made.

From: DeAndrea, Pam <Pam.DeAndrea@vermont.gov>

Sent: Thursday, January 5, 2023 7:41 AM

To: Kris Jurentkuff <kjurentkuff@chasesurveyors.com>

Subject: RE: Early Ryegate Highway maps

Good morning Kris,

Thank you for the documentation on the discontinuance. What is confusing is how the Zastrow Rd in the discontinuance is explained as going to the Quarry, but the location of the Quarry now does not match up with what you explained earlier to be the Zastrow Rd. Let me know what other history and evidence you find for the original layout and I would be happy to work with the Town to make this update.

Best,

Pam

Pamela DeAndrea (she/her) | AOT GIS Professional III, Mapping Section

Vermont Agency of Transportation 219 North Main Street | Barre, VT 05641 802-793-7555 | pam.deandrea@vermont.gov



From: Kris Jurentkuff <kjurentkuff@chasesurveyors.com>

Sent: Wednesday, January 4, 2023 11:54 AM

To: DeAndrea, Pam <Pam.DeAndrea@vermont.gov>

Subject: RE: Early Ryegate Highway maps

EXTERNAL SENDER: Do not open attachments or click on links unless you recognize and trust the sender.

Thanks Pam. That's great.

Attached is the 1953 discontinuance of the road the Darling Zastrow quarry. It includes 9/11/53 as the date of the first discontinuance notice.

I've only found the surveys for what appears to be the two northerly portions of the road. May not have yet looked far enough back. The copies of those two surveys are both poor and aren't scanning well.

My task is to determine the location of the end of Stone Road, so the research into DZ road has kinda been tangential...just to explain the existence of TH 29. With the '53 discontinuance in hand, I'd need the Selectboard's approval to do more research to find the original layout.

But I think the info you just sent sews it up: in 1975, the Town Clerk believed TH 29 to be the DZ road. Her reference to being at the end of TH 28 is because the map said that's where it was.

I'm working on a final report to the Selectman about what I've found about these two roads. With their approval, I'll send it along when complete. Thanks for the help.

Kris

From: DeAndrea. Pam <Pam.DeAndrea@vermont.gov>

Sent: Wednesday, January 4, 2023 10:49 AM

To: Kris Jurentkuff < kjurentkuff@chasesurveyors.com >

Subject: RE: Early Ryegate Highway maps

Good morning Kris,

I have looked through our paper records here at our offices. The only additional thing I found was a listing dated 1975 that came from the Town, which I have attached. I think this is probably in regards to Act 63 and making some legal trails Class 4. The Town document indicates that TH-29 is "near the end of TH-28", which contradicts with the information you have on the road by the Nelson house. If you could please send me the documentation for discontinuance you mentioned and the original surveying information that would be great.

Thank you and Happy New Year!

Pam

Policy, Planning & Research Bureau – Mapping Section Policy, Planning & Intermodal Development Division Vermont Agency of Transportation 219 North Main Street | Barre, VT 05641 802-793-7555 phone | pam.deandrea@vermont.gov http://ytrans.vermont.gov



From: DeAndrea, Pam

Sent: Thursday, December 29, 2022 5:57 PM

To: Kris Jurentkuff < kjurentkuff@chasesurveyors.com >

Subject: RE: Early Ryegate Highway maps

Hi Kris,

Thank you so much for all this information. It is so helpful! What I think would be great if you could scan and send us the book references from the Town files that have the laying out information. We need that for our legal documentation for the laying out of the original roads and the discontinuance that you mentioned. Whatever you have would be great.

Once I have that documentation, I can match that with what you have mapped. I will try and figure this all out next week when Johnathan is back in the office as well.

Thank you!

Pam

Pamela DeAndrea (she/her) | AOT GIS Professional III, Mapping Section Vermont Agency of Transportation 219 North Main Street | Barre, VT 05641 802-793-7555 | pam.deandrea@vermont.gov



From: Kris Jurentkuff < kjurentkuff@chasesurveyors.com >

Sent: Thursday, December 22, 2022 10:54 AM

To: DeAndrea, Pam <Pam.DeAndrea@vermont.gov>

Subject: RE: Early Ryegate Highway maps

EXTERNAL SENDER: Do not open attachments or click on links unless you recognize and trust the

sender.

Hi Pam,

You got it.

The road you've highlighted is what I believe to be the actual Darling-Zastrow Quarry Road, the north portion of which was relocated by a survey recorded in Town Records Volume 10, pages 468-469 (11/17/1885). This section was 120 rods in total length (0.38 mi) and ended at "...Zastrow's house...". This road, in its entirety, was discontinued to Trail status by the Town in 1953 (unnumbered Town Record book – rough brown cover – page 514, 10/31/53). The discontinuance begins "at a gate northwesterly of the house formerly occupied by Martha Gray" and is one mile long. George Gray, then his son George and wife Martha, owned the house at 2355 Stone Road from 1885 to 1956, and it is still in the Gray family. One mile from the house along the visible road puts us within a couple hundred feet of where I think the 1885 layout puts us. Note that a road beginning where shown on the 1946 map (i.e 0.15 mile north of the Trail 13 intersection) would be just about 0.42 miles to reach the end of this 1885 layout. But I find no record of such a road and none is remotely visible on the photo or the hillshade layer. Note that on a list prepared by the Town in 1996 in anticipation of 911 addresses, TH 29 is noted as Zastrow Rd.

The Gray house was owned by Alex & John B. Nelson in 1881 when TH 28 – Quarry Rd.now Stone Rd – was laid out and opened (Town Records Vol. 10, page 399) in 1881. This layout is tied to the Nelson house and ends just north of the physical quarry, almost exactly 1.2 miles from the intersection with TH 5 (that I mis-identified as TH 6 in my email)...just as shown on the 1931 map. I've found only one alteration to this layout being an apparent re-alignment of the road from just north of the Nelson barn extending 68 rods north. But no extension north beyond the original 1881 layout.

There is a physical road from the end of TH 28 extending north into land now owned by Peter Musty, being the original Lot 5/Range 5 lot. But the existence of that road is easily explained: the owners of the quarry, beginning in 1877, owned the quarrying rights on the entire 100 ac. L5/R5 lot...and as far as I can tell, still do. It follows that they would have constructed a road to access their operations on that parcel. The problem that we've been hired to resolve is that Peter Musty, based on the current maps and the existence of the physical road, insists that the TH extends well up into his property.

It's my belief that TH 29 was mapped incorrectly from the beginning, 1946 at the latest. So when the 1988 inventory was done, it appears that the road foreman simply assumed that the visible continuation of the road was TH 29. I don't think the 1974 Act 63 call of 0.42 miles is at all meaningful, as that length had been on the map since '46: the Selectboard simply didn't change something that didn't need changing...even though it obviously did. At this point I've done all the research there is to be done, and the only conclusion I can come to is that this is a problem created by the original mis-mapping of TH 29 sometime between '31 and '46, subsequent reliance on that mapping as correct, and ultimately, changes to the map based on what can now been seen in the photo using current technology.

I've attached a plan I've put together to depict everything I know about the layout of the roads in

this vicinity. I'm sure the Selecboard will wish to correct this as soon as practical. Please let me know how that process would work. Thanks for the help.

Kris Jurentkuff
Project Manager
Chase & Chase Surveyors
301 N. Main St, Suite 1, Barre, VT 05641
(p) 802-479-9636
kjurentkuff@chasesurveyors.com

From: DeAndrea, Pam < Pam. DeAndrea@vermont.gov>

Sent: Tuesday, December 20, 2022 3:53 PM

To: Kris Jurentkuff < <u>kjurentkuff@chasesurveyors.com</u>> **Cc:** Croft, Johnathan < <u>Johnathan.Croft@vermont.gov</u>>

Subject: RE: Early Ryegate Highway maps

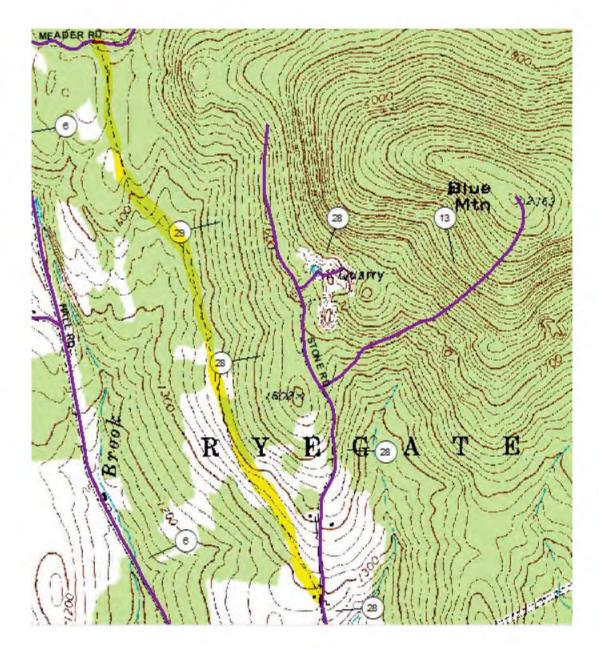
Good afternoon Kris,

Johnathan Croft asked me to respond to you regarding TH-29 in Ryegate. Yeah this looks a little confusing and thank you so much for reaching out to us!

I did look into the history of both TH-28 and TH-29 but unfortunately could not find anything on original laying out or survey documents. I will be at our offices tomorrow and can look through our paper files to see if I can find anything there.

I am not sure I fully understand the highlighted part of your description of the Darling-Zastrow Quarry Rd but will give it a try. "That road ended at a house that would have been located in about the location of the building shown on the maps from '46 till '63, but left TH 28 only 0.4 miles north of TH 6 and stayed west of TH 28 the whole way. The road was created in at least three segments, the last of which was 0.38 miles at the north end." The image below shows a road highlighted in yellow that starts about 0.4 miles north of TH-6 and trends to the northwest of TH-28. Is this the road you are referring to? I do not have any definitive information that that is where TH-29 should really be located. From all of our maps, it looks like it began much further north off of TH-28 (about 1 mile from the intersection of TH-6). From what I see from the USGS topo map, this road did not necessarily have a building at the end of it but continue all the way to Meander Rd. (see 2nd image below).






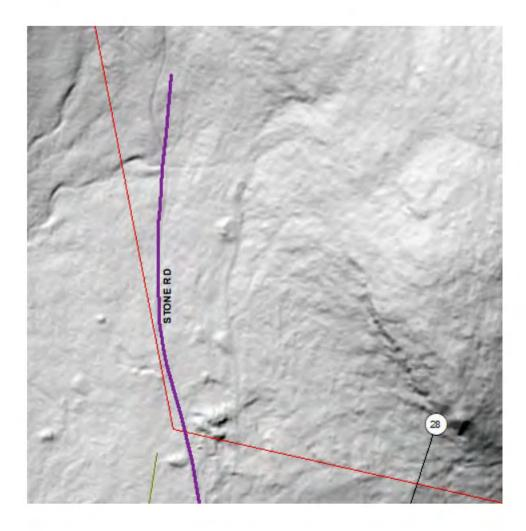
As part of Act 63 (1974), TH-29 was designated from untraveled to 0.42 miles (see attached documentation) that was based on what was sent to VTrans from the Town. I also have attached the inventory from 1988 that measures the intersection of TH-28 and TH-29 as 1.13 mi from TH-5, which is consistent with mapped mileage between TH-5 and this intersection (0.62+0.29+0.26 = 1.17 mi).

The mapping of TH-29 did not change much over time since 1999 but it's intersection with TH-28 has changed (see 3rd image below). The intersection of TH-28 with TH-29 was much further north until 2008 where it was rerouted through where the quarry is located and then more accurately mapped after that to what we have on today's map. The road on today's map follows LiDAR elevation data very closely (except for perhaps the most northern 0.05 mi) so I would have confidence that what we currently have a road mapped accurately (see 4th image).

Historically (1986 and earlier), TH-29 did look more east-west trending than south-north trending (see 3^{rd} image), but mileage was still listed as 0.42 mi. I think the mileage was correct but the

locations of the last part of TH-28 after their intersection was perhaps inaccurate in the past as you can see based on the 2006 location where it actually did not go to the quarry. I hope this helps and please feel free to contact me with any other questions. I will let you know if I find anything else in our files.





Best,

Pam

Pamela DeAndrea (she/her) | AOT GIS Professional III, Mapping Section Vermont Agency of Transportation 219 North Main Street | Barre, VT 05641 802-793-7555 | pam.deandrea@vermont.gov



Good afternoon erry and am

Can either of you take a look at our information and piece together a history of H 2 in yegate for ris I have limited time this week and have opened andoras bo on one of my edits.

ohnathan

Johnathan Croft | Mapping Section Chief
Policy, Planning & Research Bureau – Mapping Section
Policy, Planning & Intermodal Development Division
Vermont Agency of Transportation
219 North Main Street | Barre, VT 05641
802-828-2600 phone | johnathan.croft@vermont.gov
http://vtrans.vermont.gov



It's time to "button up" your homes for winter and the State of Vermont and the Button Up Vermont campaign have many resources available. To help prepare for and get through the home heating season, you can find information, financial resources, tips and more at wermont.gov/ButtonUpVT.

Updated (bivalent) COVID boosters and flu shots are now available! Stay up to date on your vaccines by contacting your pharmacy, doctor's office or visiting healthvermont.gov/MyVaccine for walk-in opportunities.

From: Kris Jurentkuff < <u>kjurentkuff@chasesurveyors.com</u>>

Sent: Monday, December 19, 2022 7:58 AM

To: Croft, Johnathan < <u>Johnathan.Croft@vermont.gov</u>>

Subject: Early Ryegate Highway maps

EXTERNAL SENDER: Do not open attachments or click on links unless you recognize and trust the sender.

Hi Jonathan,

Lloyd MacCormack tells me you're the guy to talk to about the history of the Town Highway Maps. I know the chance of you having this is remote, but I've got to ask.

I'm working for the Town and trying to track down the origin of the addition of TH 29 to the Ryegate map sometime between the creation of the first map in 1931 and 1946 when the road first appears. Over time, it appears that the mapping of this road has morphed into something that looks like an extension of TH 28. I haven't found any mention of the addition of this road in the Town records, but the Town now has a landowner north of the Blue Mountain quarry that is asserting the TH extends onto his property (through the active quarry) based on the total length as measured from the intersection with TH 6 to the south to the terminus of TH 29 to the north. A chronilogical compliation of the maps is attached.

It is my suspicion that TH 29 is what was called the Darling-Zastrow Quarry Road. That road ended at a house that would have been located in about the location of the building shown on the maps from '46 till '63, but left TH 28 only 0.4 miles north of TH 6 and stayed west of TH 28 the whole way. The

road was created in at least three segments, the last of which was 0.38 miles at the north end. Is that the 0.42 shown for TH 29? Dunno.

If you have anything that might shed some light on the addition of TH 29, it would be much appreciated. Thank you and have a Merry Christmas.

Kris Jurentkuff
Project Manager
Chase & Chase Surveyors
301 N. Main St, Suite 1, Barre, VT 05641
(p) 802-479-9636
kjurentkuff@chasesurveyors.com

From: Andrew Smith

To: "Kris Jurentkuff"; Croft, Johnathan

Subject: RE: Stone Road

Date: Tuesday, September 5, 2023 9:14:42 AM

EXTERNAL SENDER: Do not open attachments or click on links unless you recognize and trust the sender.

It does seem odd that if the length of Stone Rd was a simple matter of looking at the original layout there would have been so much confusion over so many years. Even to the point of creating TH 29! My position all along has been that we have to follow the historic record and that is just what we are all trying to do. We'll follow the trail no matter where it goes.

McCollough has just applied for a renewal of their land use permit so I hope we can light a fire under finishing our research so that we can present the road issue as part of their renewal process. I would be very happy if someone else had to make the decision about a town road crossing an active granite quarry. This issue with the road should have been settled 30 years ago when he got his first land use permit but it wasn't so now it's our turn.

Thanks for all your help and we'll be in touch.

Andy

Andrew Smith
Town of Ryegate
Selectboard Member
andrew.smith@ryegatevt.org
www.ryegatevt.org

From: Kris Jurentkuff < kjurentkuff@chasesurveyors.com>

Sent: Friday, September 1, 2023 11:59 AM

To: Andrew Smith <andrew.smith@ryegatevt.org>

Subject: Stone Road

Hi Andy,

It has been brought to my attention by Jonathan Crofts at VTrans that I've made a mistake. I missed a course in the 1881 layout of Stone Road. With that course added to the length it appears that the road may indeed reach Peter Musty's property. Just reach, it if it does.

Based on the length and direction of the missing course, it would appear that it wouldn't "line up" with the road Peter believes is a TH through his property, but go more to the east to an apparent old quarry hole seen in the aerial photo and Hillshade data. The last call of the 1881 layout is "...to the stone quarry of Robert Carter" which I've interpreted to mean the McCullough Quarry formerly owned by Carter. Carter didn't own either the McCullough property or the Musty property in 1881,

but did own the quarry rights on Musty's by 1877. Not sure when he acquired the McCullough piece or rights to it, but it was prior to 1885 when he conveyed to Ryegate Granite Works. The mapping we currently have shows that old quarry right on the line but predominantly on Musty's. With this information, the only way to determine the true end of the road and whether it actually reaches the Musty property is an actual field survey. Its going be close and its possible that the call to the quarry will trump the mete's.

My sincerest apologies for difficulties my error may have caused. I know Fred McCullough will not be very pleased about this information; Peter Musty will be enthused even though it doesn't extend way up into his lot. I do note that the road was laid out and opened as a pent road, with at least one of the gates to be placed at what is now McCullough's south line. But the gates are limited to April 15 to November 15. That doesn't appear to solve the access problem though the quarry.

I will be informing Peter Musty and amending our report accordingly. Again, my sincerest apologies to you and the Board for this error. Please let me know if there are any further corrective actions you'd like me to take.

Kris Jurentkuff
Project Manager
Chase & Chase Surveyors
301 N. Main St, Suite 1, Barre, VT 05641
(p) 802-479-9636
kjurentkuff@chasesurveyors.com

From: <u>A ey, Kerry</u>
To: <u>Croft, Johnathan</u>

Subject: : Mi ea e Map Stone Road Rye ate
Date: riday, May 12, 2023 10:50:5 AM
ttac me t : MustyStoneRoadMi ea eMap pdf

Hi Johnathan,

I just realized that I had this email relevant to Peter Musty and Ryegate in my junk mail folder.

Kerry

From: Pioneer Land Surveying, LLC <pioneersurveying@gmail.com>

Sent: Thursday, April 20, 2023 7:59 AM **To:** Alley, Kerry < Kerry. Alley@vermont.gov> **Subject:** Mileage Map - Stone Road Ryegate

EXTERNAL SENDER: Do not open attachments or click on links unless you recognize and trust the sender.

Kerry,

Attached is the mileage map we did for Peter Musty. Please let me know if you need anything else from us. Thanks

Jacob

--

Pioneer Land Surveying, LLC 192 Hibbard Road Bath, NH 03740 603-838-5260

c: 603-991-8332

pioneersurveying.wixsite.com/surveying

From: A ey, Kerry
To: Croft, Johnathan
Subject: Che kin in

Date: riday, Apri 21, 2023 10:25:4 AM

Good morning Johnathan,

I forgot to bring up Peter Musty yesterday during the check-in.

His phone number is 802-584-3324.

He said that someone from Pioneer Survey (Harry Burgess or his son Jerry) would be emailing me a copy of a survey he had done on Stone Rd, I was going to call them to check on it, as I haven't received it yet 603-838-5260. I have some images his ex-wife texted me, that I will forward to you (one is an Act 250 permit).

I told him either you or I would call him this morning.

Kerry

Kerry Alley | GIS Professional III
Policy, Planning & Research Bureau – Mapping Section
Policy, Planning & Intermodal Development Division
Vermont Agency of Transportation
219 North Main Street | Barre, VT 05641
802-917-2621 (cell) | Kerry.Alley@vermont.gov
http://vtrans.vermont.gov/planning/maps

From: Kris Jurentkuff

To: andrew smith; Croft, Johnathan

Subject: RE: Stone Rd

Date: Tuesday, September 12, 2023 2:09:5 M

EXTERNAL SENDER: Do not open attachments or click on links unless you recognize and trust the sender.

Hi Andy,

Its my opinion that finding the survey of Stone Rd. from the Nelson/Gray house south to Witherspoon Rd. is NOT necessary to recreate the north part, since the 1881 survey is tied to the house. It should be pretty simple to survey the centerline of the obvious road and some of the other evidence of old roads – between the quarry and Musty's line – where the 1881 layout appears to stay east into what looks like an old quarry on the aerial and hillshade. So if that is secondary, I won't bother with it for now.

I'll do my best to get the additional research started this week. If not this, next for sure.

The good news is that we've just taken delivery of some higher end GPS equipment that should allow us to do the work much more efficiently than our older GPS or conventional survey methods. I'll let you know when we can get there.

Kris

From: Andrew Smith <andrew.smith@ryegatevt.org>

Sent: Tuesday, September 12, 2023 7:57 AM

To: Kris Jurentkuff < kjurentkuff@chasesurveyors.com>; 'Croft, Johnathan'

<Johnathan.Croft@vermont.gov>

Subject: RE: Stone Rd

Thanks, Kris. The meeting went OK, all things considered. Please let me know when you have a firm date for the field survey. I would enjoy being there to watch and it sounds like it might help if Peter was there as well. Once we have a date I'll contact Ian McCollough and let him know what we are up to.

I agree that we should try and nail down the D-Z trail but let's not let it slow down the Stone Rd project. I plan to contact the St J Act 250 office to let them know that we are working on the road issue as fast as we can and hope that they will agree that the road issue should be settled as part of the permitting process.

Andy

Andrew Smith
Town of Ryegate
Selectboard Member
andrew.smith@ryegatevt.org

www.ryegatevt.org

From: Kris Jurentkuff < kjurentkuff@chasesurveyors.com >

Sent: Monday, September 11, 2023 3:43 PM

To: Andrew Smith <andrew.smith@ryegatevt.org>; 'Croft, Johnathan'

<Johnathan.Croft@vermont.gov>

Subject: RE: Stone Rd

Hi Andy,

I agree on all points.

My suspicion is that additional research into the origins of the south part of Stone Road will help answer questions about the missing segment of the D-Z Quarry Rd. and very possibly about any connectivity to the north side of the mountain and Meader Rd. – the old road from Wm. Nelson's to the north side of the mountain.

Since D-Z Rd. is a legal trail, I assume the intent would be get it onto the map when the research is done?

We'll get the field work on the schedule. It will be late fall.

Kris

From: Andrew Smith <<u>andrew.smith@ryegatevt.org</u>>

Sent: Monday, September 11, 2023 8:11 AM

To: Kris Jurentkuff < <u>kjurentkuff@chasesurveyors.com</u>>; 'Croft, Johnathan'

<Johnathan.Croft@vermont.gov>

Subject: Stone Rd

Peter Musty is on the agenda for tonight's SB meeting so I just wanted to touch base on a few issues:

As far as we know at this time the 1881 layout for Stone Rd has never been changed by the SB so it remains in effect, despite all the changes in length and location that have appeared over the years.

TH 29 does not exist and will disappear from the map and road inventory.

Ryegate will pay to have Chase and Chase do any further research needed into Stone Rd and have the location of the road marked by a field survey to be done this fall.

This issue needs to be settled as part of the Act 250 renewal process that is underway.

That's what I can think of for now,	let me know if	either of you	think of anythir	ng I should bear	in
mind at tonight's meeting.					

Thanks,

Andy

Andrew Smith
Town of Ryegate
Selectboard Member
andrew.smith@ryegatevt.org
www.ryegatevt.org

From: <u>Croft, Johnathan</u>
To: <u>Kris, Jurentkuff</u>

 c:
 A ey, Kerry; eAndrea, am

 Subject:
 RE: Ear y Rye ate i hway maps

 Date:
 Thursday, Au ust 31, 2023 3:3 :00 M

ttac me t : ima e001 pn

<u>ima e002 pn</u> TR o 10 pa e 399 pdf

Stone Road o er ay 010523 11 1 pdf

Tra erse Rye ate s

Good afternoon ris

I am working through the report that you put together for yegate and have ust transcribed the lay out of the Stone oad from . . Volume age 3 and run the traverse in rcGIS. I am seeing a difference in the length of your plot and the traverse that I ran. It looks like there is a missing segment in your plot that is a north 3 rods and near the end of the layout. Here is the highlighted section in the layout that references this segment

Theree morth of each fifteen reds theree north 22° west sixtleter reds and fire hicks, theree north 15° mest sixtleter reds. Theree north eighteen reds and sixteen hinks, theree, north 7'2° east eighteen reds. Theree north 20° east nine reds and eighten links, theree morth thirty one reds, theree north 20° east thirteen roots, theree north 20° east thirteen rods to stone quarry of to I bearter and said sould read to stone quarry of to I bearter and said sould read read is Mand tout there rocks nide said survey indicating the center line of said

his segment is near the end of the laying and in the uarry area. I have attached the spreadsheet that I have transcribed the bearings and distances into and calculated feet and meters.

Can you take a look at your plot ad transcription of the layout and see if I might be misinterpreting this

I have gotten a re uest from ndy Smith in yegate for V rans to weigh in on the report and what the ne t steps for updates of the mileage certificate and the town highway map are. our report provides a lot of clarity on when H 2 was laid out and the e tent of 3. here are still open uestions on H 2 but I agree that this is most likely the Darling astrow uarry oad so it is something that can be dropped off the map for now and then when the Selectboard has more details it can be added back on.

hanks for looking into this and feel free to give me a call with any uestions or comments regarding this.

ohnathan

Johnathan Croft | Mapping Section Chief
Policy, Planning & Research Bureau – Mapping Section
Policy, Planning & Intermodal Development Division
Vermont Agency of Transportation
219 North Main Street | Barre, VT 05641
802-828-2600 phone | johnathan.croft@vermont.gov

http://vtrans.vermont.gov



It's time to "button up" your homes for winter and the State of Vermont and the Button Up Vermont campaign have many resources available. To help prepare for and get through the home heating season, you can find information, financial resources, tips and more at wermont.gov/ButtonUpVT.

Updated (bivalent) COVID boosters and flu shots are now available! Stay up to date on your vaccines by contacting your pharmacy, doctor's office or visiting healthvermont.gov/My/vaccine for walk-in opportunities.

From: Kris Jurentkuff <kjurentkuff@chasesurveyors.com>

Sent: Monday, December 19, 2022 3:05 PM

To: Croft, Johnathan < Johnathan. Croft@vermont.gov>

Subject: RE: Early Ryegate Highway maps

EXTERNAL SENDER: Do not open attachments or click on links unless you recognize and trust the sender.

Thank you. I appreciate it.

Kris

From: Croft, Johnathan < Johnathan.Croft@vermont.gov>

Sent: Monday, December 19, 2022 3:04 PM

To: Kris Jurentkuff < kjurentkuff@chasesurveyors.com >

Cc: Alley, Kerry < Kerry.Alley@vermont.gov >; DeAndrea, Pam < Pam.DeAndrea@vermont.gov >

Subject: RE: Early Ryegate Highway maps

Good afternoon ris

e will take a look at this and let you know what we find out about H 2 in yegate. I am unsure what info we might have as our files prior to the s are a bit limited.

ohnathan

Johnathan Croft | Mapping Section Chief
Policy, Planning & Research Bureau – Mapping Section
Policy, Planning & Intermodal Development Division
Vermont Agency of Transportation
219 North Main Street | Barre, VT 05641
802-828-2600 phone | johnathan.croft@vermont.gov
http://vtrans.vermont.gov



It's time to "button up" your homes for winter and the State of Vermont and the Button Up Vermont campaign have many resources available. To help prepare for and get through the home heating season, you can find information, financial resources, tips and more at wermont.gov/ButtonUpVT.

Updated (bivalent) COVID boosters and flu shots are now available! Stay up to date on your vaccines by contacting your pharmacy, doctor's office or visiting healthvermont.gov/My/vaccine for walk-in opportunities.

From: Kris Jurentkuff < kjurentkuff@chasesurveyors.com >

Sent: Monday, December 19, 2022 7:58 AM

To: Croft, Johnathan < Johnathan. Croft@vermont.gov>

Subject: Early Ryegate Highway maps

EXTERNAL SENDER: Do not open attachments or click on links unless you recognize and trust the sender.

Hi Jonathan,

Lloyd MacCormack tells me you're the guy to talk to about the history of the Town Highway Maps. I know the chance of you having this is remote, but I've got to ask.

I'm working for the Town and trying to track down the origin of the addition of TH 29 to the Ryegate map sometime between the creation of the first map in 1931 and 1946 when the road first appears. Over time, it appears that the mapping of this road has morphed into something that looks like an extension of TH 28. I haven't found any mention of the addition of this road in the Town records, but the Town now has a landowner north of the Blue Mountain quarry that is asserting the TH extends onto his property (through the active quarry) based on the total length as measured from the intersection with TH 6 to the south to the terminus of TH 29 to the north. A chronilogical compliation of the maps is attached.

It is my suspicion that TH 29 is what was called the Darling-Zastrow Quarry Road. That road ended at a house that would have been located in about the location of the building shown on the maps from '46 till '63, but left TH 28 only 0.4 miles north of TH 6 and stayed west of TH 28 the whole way. The road was created in at least three segments, the last of which was 0.38 miles at the north end. Is that the 0.42 shown for TH 29? Dunno.

If you have anything that might shed some light on the addition of TH 29, it would be much appreciated. Thank you and have a Merry Christmas.

Kris Jurentkuff
Project Manager
Chase & Chase Surveyors
301 N. Main St, Suite 1, Barre, VT 05641
(p) 802-479-9636
kjurentkuff@chasesurveyors.com



Surveyors & Septic Designers, Inc

January 5, 2023

Town of Ryegate Selectboard Andrew Smith, Chair PO Box 332 East Ryegate, VT 05042 301 North Main Street, Suite 1
Barre, Vt. 05641
Phone 802-479-9636
Fax 802-479-4017
email: cdchase@chasesurveyors.com
billchase@chasesurveyors.com
kjurentkuff@chasesurveyors.com

RE: Records and Mapping Research, Stone Road

Dear Mr. Smith,

As requested by the Selectboard, we have completed thorough research into the establishment and limits of Stone Road.

Stone Road survey

The northerly portion of Stone Road was laid out by the Selectboard in 1881 under petition of Robert F. Carter and Alex Dumult (sp), the survey recorded in Town Records Volume 10, page 399 (8/27/1881). The Certificate of Opening of the road is recorded on page 400 of the same volume and is dated December 8, 1881.

The metes of the survey are tied to the southeast corner of the house of Alex & John B. Nelson. In 1881 the Nelson's owned the property that included the house now owned by Gray at 2355 Stone Road, and the "fit" of the survey to the location of Stone Road confirms the existing house as the Nelson house referred to in the survey. As can be seen on the attached orthophoto overlay, the metes of the 1881 survey place the end of Stone Road just north of the active McCullough quarry, being 1.2 miles north of Stone Road's intersection with Witherspoon Road.

Extensive research in the Town Records, both in the era following the 1881 survey and back as far as 1837 have uncovered nothing to indicated that the road was ever extended beyond its original terminus. In 1908, the road was altered from a point just north of the Gray barn and extending 68 rods (1122') north (Town Records Vol. 1887-1937, page 268, 2/15/1908). This alteration moves the road west from the 1881 survey over that 68-rod reach and explains the variance with the current road and the 1881 survey over that section. It does not in any way alter the location of the north end of the road.

Highway maps

The Town Highway inventory maps, prepared by VTrans with input from the Town, tell a different story than the historical record. Please see the attached chronological compilation of those maps for reference and note that only maps depicting changes to the roads in the vicinity are included.

The first Town Highway maps were put forth by the State in 1931. On that map, Stone Road (unnamed and unnumbered at that time) was noted at a total length of 1.2 miles as measured from the Witherspoon Road intersection, exactly as the historical record would make it. The road that is now Trail 13 to the Rosa Bros. and Goodine quarries is also depicted branching to the east.

That first map was subsequently altered, the next version now available being from 1946. On that map, the roads remain unnumbered, and a spur to the northwest of 0.42 miles has been added, intersecting Stone Road 0.15 mile north of current Trail 13. The spur runs westerly of the Blue Mtn. quarry, not through it. There seems to be no information available from that era as to what the spur was or why it was not included on the 1931 map. No record of the creation of a highway in this vicinity between '31 and '46 has been found. Also note the total length of Stone Road is now 1.15 miles – still close to 1.2 miles the 1881 survey would make it.

The mapping remained the same from 1946 until 1971. Stone Road is now TH 28 and the spur is TH 29. The total length of Stone Road is now 1.3 miles, seemingly having added almost 800' to the length that had stood for 25 years. Just as importantly, the distance between the intersections of Trail 13 (still unnumbered) and TH 29 have increased by 0.11 miles (580'). More about these changes below.

Moving forward to 1978, pursuant to Act 63 of 1974, the Town now had to classify their roads for funding purposes. The total length of Stone Road is unchanged, but the transition from Class 3 to Class 4 is noted. TH 29 still runs west of the Blue Mtn. quarry. The map remained this way until 1988.

On the 1988 map, the road length hasn't changed, but as can be readily seen, both the end of Stone Road and TH 29 are rotated to the east. But in 1988, we do have some information about the origin of the changes in the form of Inventory Sheets for TH 28 and 29. These sheets are difficult to interpret, but simply, the crew started at what they believed to be the intersection of Stone Road and TH 29 and measured along the road south to intersections with roads and driveways. The total length reported from the TH 28/TH 29 intersection to Witherspoon Road is 1.13 miles, placing the start point squarely in the middle of the quarry. The only intersection at that location is with the operational road into the quarry and the road running north to Peter Musty's property.

It's not clear if the '88 inventory changes would have made it onto the '88 map, but that mapping remained unchanged until 1999. Here can be seen the further evolution of Stone Road turning east and TH 29 looking more like a northerly extension. This configuration further evolves into the current mapping where Stone Road terminates at the easterly wall of the quarry and TH 29 runs 0.42 mile north from the quarry - which Peter Musty correctly points out would extend well up into his property - along a road that does physically exist.

So what is TH 29 and where is it located? On the '46 map when TH 29 first appears, the road begins 0.15 miles (792') north of the intersection with Trail 13, putting it approximately 375' south of the current gate into the McCullough quarry and some 1025' south of the end of Stone Road as laid out in 1881. The '46 map also notes TH 29 as a "graded and drained road" for some distance north of its intersection with Stone Rd., presumably a well-defined and developed road. As noted above, the 1971 map places the intersection in the middle of the operating quarry, which clearly is not as shown on the same map. But in neither location is there any evidence of a developed road running northwest for 0.42 miles: none is visible in the orthophoto, in the LIDAR hillshade data nor on the ground. The only explanation for these discrepancies is that the TH 29 was mis-mapped from the beginning.

Darling-Zastrow quarry road

It is our belief that the conflict between the maps and the historical record is explained by what is not shown on the map: the road to the Darling-Zastrow quarry. The DZ road was laid out to access the quarry owned by John Darling and Charles Zastrow that appears to lie on land now owned by Robert Wernecke, northwest of the McCullough quarry. The survey of the earliest segment we have found is from 1883 (Town Records Volume 10, page 423-424, 9/6/1883). The segment was 41-1/2 rods in length crossing the "Folger Lot" owned by George Park and is noted as connecting on either end to "...the old road leading from William Nelson's to the north side of Blue Mountain.

The second survey of a portion the DZ road is from 1885 (T.R. Volume 10, pages 468-469, 12/8/1885) This section begins on the existing "Darling-Zastrow stone road..." and proceeds north 120 rods (1980') onto land of William Caldwell, ending near Charles Zastrow's "Mountain House".

To perform a re-survey of these road segments, it would be necessary to develop a full understanding of the historic parcel fabric in the area and conduct an on-the-ground examination and field survey, which we have not done. But with the information contained in the descriptions and available mapping, we can get a good sense of where this road was located:

- The "Folger Lot" was the original Lot 3, Range 6 third Division Lot and is now divided between McCullough, Wernecke and Gray.
- Alex & J.B Nelson sold a portion of the original "Folger Lot" to Alex & James Park in 1865 (Book 10, Page 16). This parcel was south and east of the McCullough quarry; the 41-1/2 rods of the 1883 survey would be the approximate length necessary to cross this parcel.
- William Nelson, Jr. previously owned at least some of the properties later held by A. & J.B.
 Nelson at the dates of the surveys.
- Stone Road, as laid out in 1881, did not cross or enter any portion of the original Folger Lot, and therefore cannot be "the old road leading from William Nelson's to the north side of Blue Mountain" as noted in the 1883 survey.
- The USGS quad sheet shows an unimproved road from the house at 2355 Stone Road running north, to the west of the McCullough quarry, and connecting to Meader Road.
- The orthophoto shows a linear feature running in the vicinity of the road shown on the quad sheet; the VCGI LIDAR Hillshade layer clearly depicts evidence of a roadway in this location; and a road is visible on the ground leaving Stone Road. The metes of the two surveys fit the northerly end of this alignment.

These clues are further supported by the 1953 discontinuance of the road to trail status as recorded in the undated Town Record book (brown, rough leather cover), page 514. In that document, the discontinued road is referred to as "Highway leading to the Darling and Zastrow quarry" and is described as beginning "...at a gate located northwesterly of the house formerly occupied by Martha Gray...on or near the westerly line of Stone or Quarry Road, so-called...thence continuing northwesterly a distance of approximately one mile to the end of said highway at or near the Darling and Zastrow quarry". George Gray, then his son George and wife Martha, owned the house at 2355 Stone Road from 1885 to 1956, and it is still in the Gray family. One mile from the house along the visible road gets within a few hundred feet of where we believe the north end of the 1885 survey would place it.

Additionally, the VTrans Mapping Section has found in their records a letter dated April 1, 1975 from Ryegate Town Clerk Ruby Davidson regarding the establishment of trails in Ryegate. The letter includes trails established on September 11, 1953, the first listed being "Formerly T.H. 29 on the west side of T.H. 28 near the end of T.H. 28." The first notice for the DZ road discontinuance was posted on September 11, 1953. It seems clear from this letter that TH 29 was understood to be the DZ quarry road.

Unlike the locations of TH 29 depicted on the '46 and '71 highway maps, the road leading north from the Gray house is clearly visible on the orthophoto and the hillshade data as a well-developed corridor. We have not found, nor have we exhaustively searched for, a survey that would include the southerly portion of the road between Stone Road and the 1883 survey. But we believe the sum of the evidence is sufficient to say that the visible road leading north from 2355 Stone Road is the road referred to in the 1883 and 1885 surveys, the 1953 discontinuance and the 1975 letter, and that the addition of TH 29 in 1946 was intended to represent the DZ road.

Road to Peter Musty's

It seems clear that, at least for the 1988 inventory, the people involved believed the road leading north from the McCullough quarry to Peter Musty's property was TH 29. Why wouldn't they? The

road had been on the map for more than 40 years, the then-current map showed its intersection was 0.26 miles north of Trail 13 (interestingly, *exactly* as measured by the '88 inventory), and it is clearly visible and of sufficient prominence to be something other than a skid trail. But the existence of the of the road is explained by the parcel record: the owners of the quarry also owned the quarrying rights on the entirety of Mr. Musty's so-called "Mountain Lot" and would have needed a road to access those rights. Evidence of those quarrying activities are clearly visible on the hillshade data.

The "Mountain Lot" is Lot 5 of Range 5 of the Third Division of the Town of Ryegate. In 1877 Alex & J.B. Nelson sold to Robert F. Carter an undivided one-half of the quarrying rights on the parcel (Book 11, page 413) and sold the other half of the rights to R. F. Carter and Sumner Kimball (Book 11, page 414). Nelson's held a mortgage on the half solely owned by R. F. Carter. (Book 11, page 415). In 1878 Sumner Kimball conveyed his interests to Carter (Book 11, page 498). Carter immediately issued a second mortgage to Charles Zastrow (Book 11, page 499) The mortgage to Zastrow was duly discharged on November 11,1879 and the first mortgage to the Nelson's discharged on December 4, 1880. As of this last date, the quarrying rights on Lot 5/Range 5 were fully vested in Robert Carter. In 1895, J. B. Nelson (and others) conveyed the fee parcel to George Gray (Book 13, Page 67, 11/15/1895). No mention was made in this deed of the quarrying rights held by Carter. The underlying fee of this parcel subsequently moved through the Gray family into Mr. Musty's ownership.

In 1895, R.F. Carter conveyed all his interest in the quarrying operations to Ryegate Granite Works (Book 13, Page 307), including the rights on Lot 5/Range 5. Shortly thereafter, Ryegate Granite Works, under weight of tremendous debt, was placed in receivership. In 1889, Court appointed receiver Thomas B. Hall conveyed all Ryegate Granite Works holdings to Frank Demming (Book 13, Page 390) who subsequently conveyed them to Martin H. Gibson. Ultimately, Mr. Gibson and his company, Gibson Granite Co. would be subject to a 1944 Tax Sale by the Town of Ryegate for unpaid taxes in the late '30's and early '40's. The Town was the sole bidder at the sale, and ultimately sold the holdings forward into the McCullough chain-of-title. Every transaction in the McCullough chain we have examined includes, either directly or by reference to prior deeds, mention of those rights. Although current ownership of those quarrying rights isn't relevant to the discussion of where Stone Road ends, it does serve to explain the existing road running to Peter Musty's property.

Summary


Based on our research, examination of the available mapping, and overlays we have prepared, it is our opinion that Stone Road ends as specified in the 1881 survey, approximately 650' north of the existing quarry gate; that the Darling-Zastrow quarry road was mis-mapped in 1946; and that reliance on that error over time, has resulted in the evolution to today's map.

Sincerely

Kris Jurentkuff, Project Manager

Villant Charle

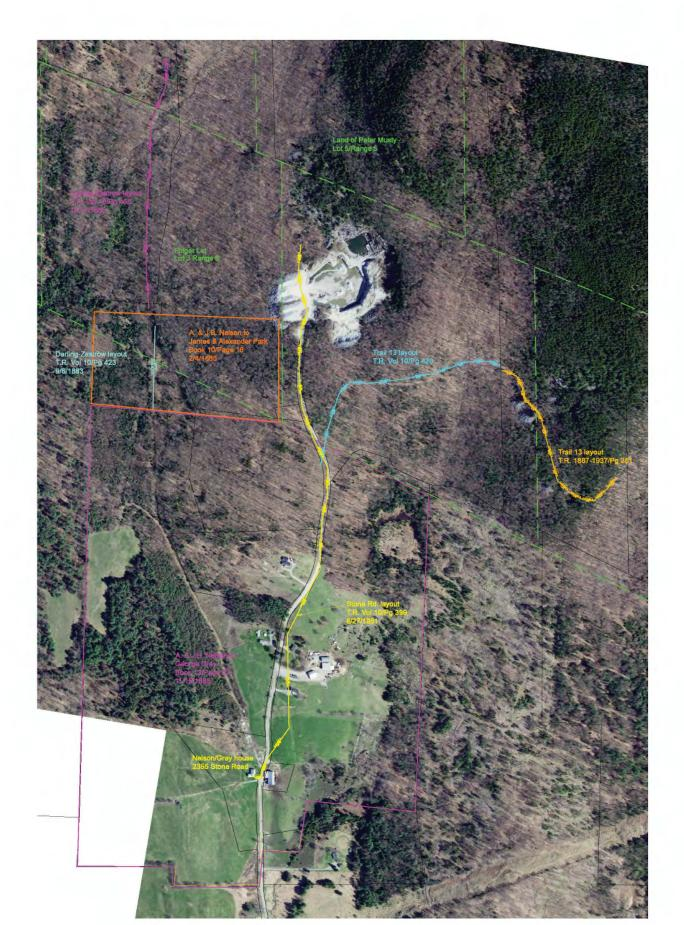


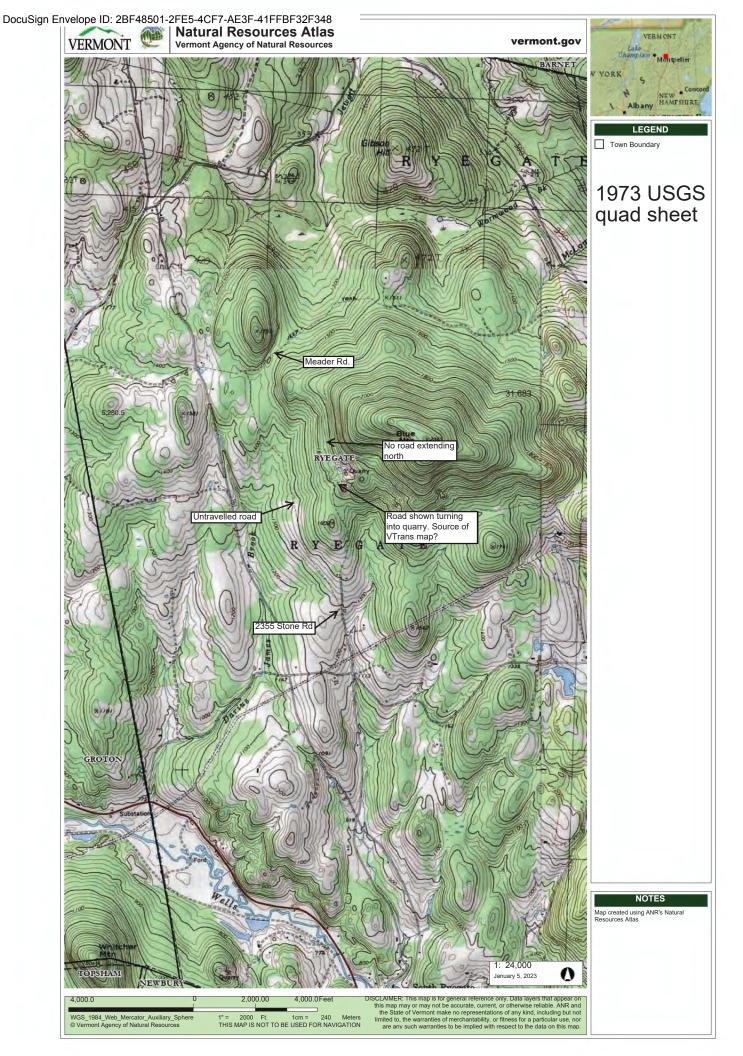


Photos rotated to match 1831 magnetic declination.

Road surveys are not rotated and are true to their 1880's bearing calls.

This document is scaled at 1" = 500' when printed on 11" x 17" (ledger) paper.





TOWN OF RYEGATE RYEGATE, VERMONT 05042

1 April 1975

Vermont State Highway Department Mapping Division Montpelier, Vermont

Gentlemen.

Re your request for date of establishment of trails within the Town of Ryegate.

Records indicate that trails were established on the 11th of September 1953 and on the 31st of December 1962.

On September 11, 19(5) 53?

- 1. Formerly T.H. 29 on the west side of T.H. 28 near the end of T.H. 28/
- 2. Fromerly T.H.. 27 leading from T.H. 7 to T.H. 6.
- 3. Formerly part of T.H. 37 from T.H. 6 near the Hall residence to the Groton line. Only part is shown on the map.

On December 31, 1962

			_		
1.	T.H.	33	8.	T.H.	23

6. m.H. 67

7. T.H. 35

13. Unnumbered - formerly part of T.H. 5 northerly near the junction of T. H. 34.

Very truly yours,

RUBM B. DAVIDSON Town Clerk

TOWN OF RYEGATE RYEGATE, VERMONT 05042

L April 1975

Vermont State Highway Department Mapping Division Montpelier, Vermont

Gentlemen:

Re your request for date of establishment of trails within the Town of Ryesate.

Records indicate that trails were established on the 11th of September 1953 and on the 31st of December 1962.

On September 11, 1975; 53?

(C-42)1. Formerly T.H. 29 on the west side of T.H. 28 near the end of T.H. 28/

1.68 2. Fromerly T.H. 27 leading from T.H. 7 to T.H. 6.

(6.5) 3. Formerly part of T.H. 37 from T.H. 6 near the Hall residence to the Groton line. Only part is shown on the map.

On December 31, 1962

0.69 1. T.H. 33

√8.T.H. 23 o-31

6.73 2. T.H. 230 *

∨9. T.H. 36 0-51

0.463. m.H. 45

V10. 7.4. 14 1.10

o 41 4. m.H. 62

V11. m.H. 17 0:41

Shows 6.29 cl3 0.39 cl4 0-76 x 100tshown

on Map.

? 5. т.н. 63

0/86. T.H. 67

035 7. T.H. 35

12. Unnumbered - off T.H. 5 southerly near the junction of T.H. 34.

13. Unnumbered - formerly part of T.H. 5 norther near the junction of T.H. 34.

* Per T/c 4/21/15 Exc

Very truly yours,

RUBY B. DAVIDSON Fown Clerk

PG 514

STATE OF VERMONT Caledonia County, ss.

IN re: Discontinuance of the HIGHWAY LEADING TO THE DARLING AND ZASTROW QUARRY

BEFORE THE SELECTMEN OF THE TOWN OF RYEGATE, VERMONT

RECORD AND REPORT

WHEREAS, the Selectmen of the Town of Ryegate did on the 11th day of Sep 1953, upon due consideration determine that the convenience of the inhab and the public good, required that consideration be given to the discont

of hereinafter described highway located in said Town of Ryegate, viz:

Being the highway known as the highway leading to the Darling and
Quarry, so-called commencing at a gate located northwesterly from the ho erly occupied by Martha Gray, which said gate is on or near the westerly the Stone or Quarry road, so-called, thence continuing northwesterly for of approximately 1 mile to the end of said highway at or near the Darli

Zastrow Quarry.

Whereupon, the said Selectmen did order and appoint that on the 26 September, 1953, at nine o'clock in the forenoon they would examine the p and hear the parties interested, and did give written notices thereof to sons owning or interested in land abutting said highway by mailing a co written notice attached hereto, to the last known address of each of the named therein by registered mail, which said notices were deposited in t States Post Office, at St. Johnsbury, Vermont, on the 11th day of September date was more than twelve days prior to the said day for said hearing; a Selectmen did give further notice of the time and place of said hearing ing notices theheof, a copy of which said notice is attached hereto, in t lic places in said Town of Ryegate namely: (1) on the bulletin board in office of the Town Clerk in said Ryegate, and (2) in the United States P in said Town of Ryegate, on the 12th day of September, 1953, which date wa than twelve days prior to the time of said hearing, all as fully appears certificate of the Town Clerk attached hereto.

And afterwards on the said 26th day of September, 1953 the Select the Town of Ryegate, Norman Lowe, Norman Bone, and Wendell G.Clark did examighway and premises according to said appointment and, after hearing the interested, were then and there of the opinion that the public good, the and the convenience of individuals requires that the said highway be di as a public highway and in place thereof that the same be, and it hereb

converted to, and established as a trail:

And the Selectmen upon a consideration thereof awarded no dama land owners interested in said highway.

Dated at Ryegate in said County of Caledonia this 31st day of

1953.

Norman Lowe Norman Bone Wendell G.Clark

Selectmen

BEFORE THE SELECTI TOWN OF RYEGATE, V

STATE OF VERMONT CALEDONIA COUNTY, ss. OF THE HIGHWAY LEADING

IN re: DISCONTINUANCE TO THE DARLING AND ZASTROW QUARRY.

Notice of Hearing

Notice of Hearing
TO: Wallace W. Gray, South Ryegate, Vermont, individually and for the Esta Martha Gray, Lee C. Frost, Groton, Vermont, Mary C. Frost, Groton, Vermont, Folland Bank of Springfield, Massachusetts, Springfield Massachusetts, and to other persons interested or desiring to be heard in the premises, GRHETII You are hereby notified that the undersigned Selectmen of the of Ryegate in the County of Caledonia and State of Vermont will meet at office of the Town Clerk in said Ryegate on the 26th day of September, I nine o'clock in the forenoon for the purpose of examining the premises, in the claims if any for damages and hearing all parties interested in the of discontinuing the following described highway in the said Town of Rye of discontinuing the following described highway in the said Town of Ry. Vermont, voz:

Being the highway known as the highway leading to the Darlin Zastrow Quarry, so-called commencing at a gate located northwesterly from house formerly occupied by Martha Gray, which said gate is on or near the ly line of the Stone or Quarry road, so-called, thence continuing northwe a distance of approximately 1 mile to the end of said highway at or near ling and Zastrow Quarry.

persons owning or interested in land abutting said highway wise interested or desiring to be heard in the premises are hereby not appear before the undersigned selectmen of the Town of Ryegate at the

SEE D.OD. OF THE (Continued on next page) ESTATE OF GEORGE GRAY TO MARTHA JANE GRAY BICZA PG 231 STATE OF VERMONT Caledonia County, ss.

IN re: Discontinuance of the HIGHWAY LEADING TO THE DARLING AND ZASTROW OUTBERY

BEFORE THE SELECTMEN OF THE TOWN OF RYEGATE, VERMONT

RECORD AND REPORT

WHEREAS, the Selectmen of the Town of Ryegate did on the 11th day of September, 1953, upon due consideration determine that the convenience of the inhabitants and the public good, required that consideration be given to the discontinuance of hereinefter described highway located in said Town of Ryegate viz:

of hereinafter described highway located in said Town of Ryegate, viz:

Being the highway known as the highway leading to the Darling and Zastrow
Quarry, so-called commencing at a gate located northwesterly from the house formerly occupied by Martha Gray, which said gate is on or near the westerly line of
the Stone or Quarry road, so-called, thence continuing northwesterly for a distance
of approximately 1 mile to the end of said highway at or near the Darling and

Zastrow Quarry.

Whereupon, the said Selectmen did order and appoint that on the 26th day of September, 1953, at nine o'clock in the forenoon they would examine the premises and hear the parties interested, and did give written notices thereof to all persons owning or interested in land abutting said highway by mailing a copy of the written notice attached hereto, to the last known address of each of the persons named therein by registered mail, which said notices were deposited in the United States Post Office, at St. Johnsbury, Vermont, on the 11th day of September, 1953, which date was more than twelve days prior to the said day for said hearing; and the Selectmen did give further notice of the time and place of said hearing by posting notices theheof, a copy of which said notice is attached hereto, in two public places in said Town of Ryegate namely: (1) on the bulletin board in the office of the Town Clerk in said Ryegate, and (2) in the United States Post Office in said Town of Ryegate, on the 12th day of September, 1953, which date was more than twelve days prior to the time of said hearing, all as fully appears from the certificate of the Town Clerk attached hereto.

And afterwards on the said 26th day of September, 1953 the Selectmen of the Town of Ryegate, Norman Lowe, Norman Bone, and Wendell G. Clark did examine said highway and premises according to said appointment and, after hearing the parties interested, were then and there of the opinion that the public good, the necessity and the convenience of individuals requires that the said highway be discontinued as a public highway and in place thereof that the same be, and it hereby is order

converted to, and established as a trail:

And the Selectmen upon a consideration thereof awarded no damages to the

land owners interested in said hoghway.

Dated at Ryegate in said County of Caledonia this 31st day of October,

1953.

Norman Lowe Norman Bone Wendell G.Clark

Selectmen

Wendell G.Clark

STATE OF VERMONT
CALEDONIA COUNTY, ss.
IN re: DISCONTINUANCE OF THE HIGHWAY LEADING

BEFORE THE SELECTMEN OF TOWN OF RYEGATE, VERMONT

TO THE DARLING AND ZASTROW QUARRY.

Notice of Hearing
TO: Wallace W.Gray, South Ryegate, Vermont, individually and for the Estate of
Martha Gray, Lee C.Frost, Groton, Vermont, Mary C.Frost, Groton, Vermont, Federal
Land Bank of Springfield, Massachusetts, Springfield Massachusetts, and to all
other persons interested or desiring to be heard in the premises, GREETING:

You are hereby notified that the undersigned Selectmen of the Tov of Ryegate in the County of Caledonia and State of Vermont will meet at the office of the Town Clerk in said Ryegate on the 26th day of September, 1953, nine o'clock in the forenoon for the purpose of examining the premises, coning claims if any for damages and hearing all parties interested in the me of discontinuing the following described highway in the said Town of Ryegate Vermont, who:

Being the highway known as the highway leading to the Darling Zastrow Quarry, so-called commencing at a gate located northwesterly from house formerly occupied by Martha Gray, which said gate is on or near the ly line of the Stone or Quarry road, so-called, thence continuing northwest a distance of approximately 1 mile to the end of said highway at or nealing and Zastrow Quarry.

All persons owning or interested in land abutting said highway wise interested or desiring to be heard in the premises are hereby not appear before the undersigned selectmen of the Town of Ryegate at the

(Continued on next page)

SQUARRY DocuSign Envelope ID: 2BF48501-2FE5-4CF7-AE3F-41FFBF32F348 EPORT

> WHEREAS, the Selectmen of the Town of Ryegate did on the 11th day of September 1953, upon due consideration determine that the convenience of the inhabitant and the public good, required that consideration be given to the discontinuan of hereinafter described highway located in said Town of Ryegate, viz:

> Being the highway known as the highway leading to the Darling and Zastro Quarry, so-called commencing at a gate located northwesterly from the house for erly occupied by Martha Gray, which said gate is on or near the westerly line the Stone or Quarry road, so-called, thence continuing northwesterly for a disof approximately 1 mile to the end of said highway at or near the Darling and

Zastrow Quarry.

Whereupon, the said Selectmen did order and appoint that on the 26th da: September, 1953, at nine o'clock in the forenoon they would examine the premise and hear the parties interested, and did give written notices thereof to all sons owning or interested in land abutting said highway by mailing a copy of written notice attached hereto, to the last known address of each of the personamed therein by registered mail, which said notices were deposited in the Un: States Post Office, at St. Johnsbury, Vermont, on the 11th day of September, 1953 date was more than twelve days prior to the said day for said hearing; and the Selectmen did give further notice of the time and place of said hearing by po ing notices theheof, a copy of which said notice is attached hereto, in two pullic places in said Town of Ryegate namely: (1) on the bulletin board in the office of the Town Clerk in said Ryegate, and (2) in the United States Post 0: in said Town of Ryegate, on the 12th day of September, 1953, which date was more than twelve days prior to the time of said hearing, all as fully appears from certificate of the Town Clerk attached hereto.

And afterwards on the said 26th day of September, 1953 the Selectmen of the Town of Ryegate, Norman Lowe, Norman Bone, and Wendell G. Clark did examine shighway and premises according to said appointment and, after hearing the part interested, were then and there of the opinion that the public good, the necess and the convenience of individuals requires that the said highway be disconti as a public highway and in place thereof that the same be, and it hereby is c

converted to, and established as a trail:

And the Selectmen upon a consideration thereof awarded no damages to

land owners interested in said hoghway.

Dated at Ryegate in said County of Caledonia this 31st day of Octobe 1953. Norman Lowe

Norman Bone

Selectmen

Wendell G.Clark

STATE OF VERMONT CALEDONIA COUNTY, ss. OF THE HICHWAY LEADING

IN re: DISCONTINUANCE TO THE DARLING AND ZASTROW QUARRY.
Notice of Hearing BEFORE THE SELECTMEN OF TOWN OF RYEGATE, VERMONI

TO: Wallace W. Gray, South Ryegate, Vermont, individually and for the Estate of Martha Gray, Lee G. Frost, Groton, Vermont, Mary C. Frost, Groton, Vermont, Federal Land Bank of Springfield, Massachusetts, Springfield Massachusetts, and to all

other persons interested or desiring to be heard in the premises, GREETING:
You are hereby notified that the undersigned Selectmen of the Tov
of Ryegate in the County of Caledonia and State of Vermont will meet at the
office of the Town Clerk in said Ryegate on the 26th day of September, 1953. nine o'clock in the forenoon for the purpose of examining the premises, coning claims if any for damages and hearing all parties interested in the ma of discontinuing the following described highway in the said Town of Ryeg; Vermont, whz:

Being the highway known as the highway leading to the Darling Zastrow Quarry, so-called commencing at a gate located northwesterly from house formerly occupied by Martha Gray, which said gate is on or near the ly line of the Stone or Quarry road, so-called, thence continuing northwe a distance of approximately 1 mile to the end of said highway at or near ling and Zastrow Quarry.

All persons owning or interested in land abutting said highway wise interested or desiring to be heard in the premises are hereby not appear before the undersigned selectmen of the Town of Ryegate at the (Continued on next page)

and place specified to show cause if any they may have why said highway should ment be discontinued.

Dated at Ryegate in the County of Caledonia this 11th day of September, 195

Norman Lowe Norman Bone Wendell G.Clark

Selectmen of the Town of Ryegate, Vermont

CERTIFICATE.

I, Clarence J.McLaM, the Town Clerk of the Town of Ryegate, Vermont, hereby certify that copies of the foregoing notice were duly posted by me on the 11th day of September, 1953, in two public places in the Town of Ryegate, Vermont, Namely:
(1) on the bulletin board in the office of the Town Clerk in said Ryegate, and (2 in the United States Post Office in said Town of Ryegate.

Attest:

Clarence J.McLaM
Town Clerk of the Town of Ryegate,
Vermont.

opy of the return of the registered receipt also enclosed.

Ayegate John Clerk's Office.
Clerence of Torrecord November 4, A.D. 1953 at 80 clock P. M.
Atteit: Clarence of mc Karn
Jornallub

DocuSign Envelope ID: 2BF48501-2FE5-4CF7-AE3F-41FFBF32F348 T.R. VOLIO 468-48 ny Expegate Vermont October 27th 1885 for. No the beliebum of Conjegate, Country of bold of us meloolders in the winds love of Rigigate de humber but time your hunrable bode to exercine here's long out a public heigher any the land now oriend by the 16 yegale Frank Works, where clube is Frideric Jones of Reg gate to release not is should be gire, The suid land is situated upon the meet side of the Blu Mountain so called, and the where the private way of Queling & Buchow or neurly an art is beat for the public benefit Commencing at the north good of historial lately made and brid out me the lot In outled, oured by A 26 Parts & Sorge A lune, and extende by as for as said Selection brung their Dedrois as you the soil for us to the said Darling and Bustrow Mountain house setuated refrom land ound by Im Caldwell or Charles Adams, ore not buly reste the highway to be buil out, surreyed and recorded, but Twe cash that it be worked and made a road capable of sur turning the frong searning the public are it for to the great wereasy of the soil Daily Now me water you Type I selon, Edward At eller and Storge . Selvon, The upononed Selectarion, to do be above asked at your very curlicat time spossible ander the low of Vermont, Dennis Chory John 13 Dailing John Caranford GAY Lewis Charles Cale O & Celay Let y ge Shirleff Det Willian James Hadden A. M. Haliner M I Sorgent William Trafe June Walnung

DocuSign Envelope ID: 2BF48501-2FE5-4CF7-AE3F-41FFBF32F348 Alix Renfrew, lo A Bastrow. Received for mora Dec 8, 1886, at 6 o'cluck PM. Attest. Alex. Cochran. Town Clark Source of Darling - Bactron rood Beginning on the Farlus Bushow store road not the center of the north yale on the Folger place theree North 120 mest Do weds, north 10 exist 20 rods, north 2/2° enol 20 mils, north bust 10 rocks, north due 20 rocks, north 21/2° east 20 mils, north to east 10 mils. to the line between the Caldwell land and the Carter land and 12 miles northing from Couldrello south was enner, and South 36° ust 3 ruds from the south east corner of Questrois house, total largette 120 ordes Edward Miller Surveyor. Regueste VI. Nov 17, 1885 Surreyed three roils mide and the survey is one rod from the west side, and nior The couler of the present build roud und Red formered Die En Mat & Con with cycel odock P.M. Attest, Alex Cochine We the andervigued, Selection of Riggete an housing personally given The interested paties 2 cu ong Thirting & Yashin and the line Colud -0 Co. Wirelve days notice hand more, re -c(...made an exterimation on the workasked for on. Nov. 17, 185, and decided to long road raccording to the curry made this and the other Selection, and me faither dieide that no unites, or burs, fences ox other obstructions are to be allowed on it between the north yale of the Folger field ound by A H. & How Mo Park and Caldred - Adaiis line, those rods from from Charles Partrois Noutain bourse.

DocuSign Envelope ID: 2BF48501-2FE5-4CF7-AE3F-41FFBF32F So Toggate V. May 16 1883. 423 We the undersigned selection open for the public travel the Carles or stone root so called from more the S Parks to South Regigate the days your obre multen James White Selection Solomon Chambeller Ryegate. Received for neard May 16th 1883. Alleste Alex. Cochran. Town Clark. Myugate It. June 16 th A. D. 1883. Selection for Jones of Mayingate in the County of al baledonne and State of Vermont; We the hunder petition and request that they lay out, build & brow open a Peut road through the Folger Lot so called, on the nest side of the Blue Mountain now ound by A Ho if Is Park, and continue the own southerly upon I to Nelson's land, if necessary to consider, with the old wad leading from the said Nelson's house to the said Folget Here and to commet on the North with the same old road lately referred by & B Darling & & 98 Gastrow report land latelly bought by A & barter of Mrs Susan Filfillan adid fruit mad to run Through said Folger lot just easterly of Bann whom same, & Barbing State of Vermont balidona bounty so) Ide it remembered that are the underigned Selection of Repequite in said County repor the receipts of the forgoing petition notified the petitioners and also these during lands and interested in lands on which said putition prays that a public or peut road may be laid.

DocuSign Envelope ID: 2BF48501-2FE5-4CF7-AE3F-41FFBF32F348 Their on the lands of and IN Park on the Adar lot as cared de in said petition on the 20th day of June 18 landrowners maying, any objection which these have to time specified by Caw for ligal notices notice me mut John BD arthry & Charles his of the Petioners (the land ormers not app on decided to lay out said wad as branch in said hilition and do hereby lay out a establish acid wood as being for al frent or the following mules and bounds as foll Commencing at the middle of the bars line between lands of A& J. B. Velson & Lurge of Park, thether worth 1/2° east for I one half weeks to center of bars on line lands between A H. & y & Back and R. being on the old original road, leading Word Nelsous to north and of Blue Mohile so called, and on the 24 th day of Augus one awarded to and dith settle with the A H. & I & Back by paying them mulied as land damage by theter sustained in signince of the laighing out of said was redul to be three rods mide with good & cuil gates at each and of said hoad. John 13 Darling & Charles Bastow or verying sand wad & to be elved at times which parsing through from April to Nov 15 th in each year James Mito (Setedam)
Codward Miller (Rydgale
Registrate
Sept. b. 1883, Attest Aley looch
John (

tate of Visional Prit remembered that me A yegate 88. Sthe undergigned selectinger a the lower of Engegate aroun the receipt of the within application and position appointed the second day of August A. D. 1881 for examining the premises and leaving the harties interested and ve care notice of said time of hearing, to be I Carter and Alex Durantt petitionels and also gave notice to all parties and persons owing or intereded in any lands through which south: higher mouth has of said day of hearing, and also yare all said persons ouring for interested in and lands through which still wad might pass notice that on the saine day me would hear and consider any claims for damages made by said last named persons, and said notices mere given to all of said hersons hursmally by said selectioner, and in view of the plumbies and whom said hearing one the said Silvelinus hereby diendo to grant the prayer of good application, and to lay the road asked for in said Surveyed as follows. Beginning at a point on the old highway distant from the south east corner of the diselling house of AY & B Nelson hus stds and midelen links south 87 east and running theree north 25 East Ten rods, thence north 20° east; eighteen rocks. Theree north 32" East forty fire rocks and hunty links, thence north 31° east think how rods and fire links, there worth to east north 18 east elever rods and eight links theree morth 5° east fifteen rock theree north 22° mest sixleter rods and fire links, there on orth 150 mest sixteen rods theree north eightein rods and sixteen links, theree north 7/2° east eighten rods. Theree north 20° east nine rods and eighten links, theree north thirty one rods, thence north 110 west thirteen boods, thenes north 2 nest eight rods, there north 10° east thirteen rods Iti stone quarry of to I barter and said road is Maid Tout there rocks mide said survey indicating the center line of said

its entire length, and DocuSign Envelope ID: 2BF48501-2FE5-4CF7-AE3F-41FFBF32F348 is laid out as a peut road, and the between, the lands of Liorge Nand Ala 76 Park and lands of the said A + I Nelson, one gate at the northerly end most northarly monefield of said of 4. Nelson, one gate at the lover end of the orchard filled of said A & J. B. Nelson, & road shall be subject to said gates from 15th to November 15th in each year and longeri Dated at Regigate It, August 4, 18 Received Aug. 27, 1881 at 8 velock, P.M. Altest. Alex Coches pening State of Vermonts of Rood Byegate 88 The undersigned selects Brelond the lower of Tongate in the Country to donce hereby certify that the peut road he artis laid out by their and established in lour of Byegate, extending from near lone Quarry, dwelling house of At J. B. Welson in soul Regigate to the stone quarry of the F land this day laid open for the rise of the for Rayigate Dec. 8. 1881 Janus Johnston Vienfrus Reed for neard Dec. 8, 1881 at 6, o'clock of the Attest, Alex Cochran Town blines

T.F. 1887-1937 P6 268 DocuSign Envelope ID: 2BF48501-2FE5-4CF7-AE3F-41FFBF32F348 School (Recommendation Ryegate U. Feb. 12. 1908 To the homosable board of Selectionen Ryegate. We the School Directors of Ryegate di hereby seconend an affroprieation of fifty, per & 9 the brand list (50%) for the entfort of the school for the quan 1908.9 X. M. Lam M. II. Silfillan Coffrond by Selectmen Selectmen Selectmen Peach. Thomas Read for record Freb. 15. 1908 attest John a. Milan Town Clerk. Hidening Road Being a strip of land Sixty Eight rodo long Leon Graje, and two rods wide Situated in the field north Byegate and on the westerly side of the new travelled Toward to the Stone Quarries and bounded or follows: Commencing at the westerly Sate post near seorge trayo dwelling house, and orine feel (9) Easterly of a maple tree thence running north 15'2 degrees to a stone post. There north 5 degree East- to a Stone post theme north 16 degrees East to another Stone post. Theres north 15 degree East to a stone wall at the northery side of the seonge Trygate Town Clerko Office Cecid for record theb. 15-1908. attest John a. M. Lam. Town Clark

ROAD INVENTORY FORM

VERMONT AGENCY OF TRANSPORTATION
PLANNING DIVISION
MAPPING AND ROAD INVENTORY SECTION

ARTY CHIEF	/	1		00	7	10	C. L. N.	TOWN Ryegate						
OWN OFFICIAL Llark Bogie								COUNTY	COUNTY Caledonia HWY, DIST. NO. 7					
TILE ROAD FORMUM				ou	ci Vi	ROAD SYSTEM & NO	7 - 6/30/5							
TFLE	710	-7 1		0.			. ,							
SURFACE TYPE & WIDTH	SHOULDER	WIDTH	SIDEWALK	& WIDTH	DITCHES	NOITION	ROAD CLASS	REMARKS Quarry	Sq					
	LT.	RT.	LT.	RT,	ρī	00	P.O							
								200	77					
£ 20									75 (FI)					
								C	7/ 200					
								H (59					
	-													
									Stari					
E-18					2	2		·	- Istari					
			_		_			= 70	5 5/					
									3 42 45°					
									30 20°					
								LT /	220 70.					
									1/6					
-									- W					
									0 4 4					
								De,	002					
E10	-	-	-		2	2	-	CL.M.= 2810	000 54428					

FORM 6 HPS REV. 1971

ROAD INVENTORY FORM

VERMONT AGENCY OF TRANSPORTATION
PLANNING DIVISION
MAPPING AND ROAD INVENTORY SECTION

PARTY CHIEF	Mo	ody				TOWN Rregat	le			
RECORDER	605	sel.	'n		COUNTY Caledor	rounty Cledonia HWY. DIST. NO. 7 ROAD SYSTEM & NO28 SHEET NO. 2 OF 2 DATE 6/30/89				
TOWN OFFICIAL	Ola	rk.	<u>Bà</u>	9	ROAD SYSTEM & NO.	1-28				
TITLE	oac	Fo	re	M	OI	SHEET NO. OF	Z DATE 6/30/8			
SURFACE TYPE & WIDTH	SHOULDER TYPE	SIDEWALK TYPE WIDTH	DITCHES	CONDITION	ROAD CLASS	REMARKS	(A PD)			
			_							
	++	++	\vdash	H						
	+	+-	+	H						
		++	+				76			
	++	++	-			51 /	76/-			
		++								
F-16							95			
							88 100			
						/	60 00			
						1	53 /4			
		\pm				100	39			
						T-5 (13 7.5			
I-14			1-7	2			1/			
							0.7 200			
	$\overline{\mathbf{H}}$		-				90			

ROAD INVENTORY FORM

VERMONT AGENCY OF TRANSPORTATION
PLANNING DIVISION
MAPPING AND ROAD INVENTORY SECTION

PARTY CHIEF) Mua.	det	COUNTY Coledonia HWY, DIST, NO. / ROAD SYSTEM & NO. CC 42 SHEET NO. OF DATE 107 8
RECORDER	who has	eli.	COUNTY Coledania HWY, DIST, NO. /
TOWN OFFICIAL	1		ROAD SYSTEM & NO. CC 4-29
TITLE		•	SHEET NO. OF DATE 10 8
SURFACE	SHOULDER TYPE 8 WIDTH SIDEWALK TYPE WIDTH	ON	REMARKS
TYPE & WIDTH	SHOU WIE	DITCHES CONDITION ROAD CLASS	
	LT. RT. LT. RT	7 5 9 9	
	$\overline{}$		
		+++	
		++-	
	-		
		+	
		+++	MILIONE
			T
			T-28 / 000 T-28

DocuSign Envelope ID: 2BF48501-2FE5-4CF7-AE3F-41FFBF32F348 JHK 1991

HPM 09.01.73 THE 1993

ACT 63 RECLASSIFICATION . (Preliminary Recommendations) List ajus with 1976

MILEAGES ON THIS LIST AGREES WITH FEB. 10, 1974 CERTIFICATE LFW

Officials Participating:

Town Ryegate Sheet 1 of #5

Reg White, Selectman

Steve Simpson, Assistant District Engineer

Field Work By S.T. Edwards Date 6/29/73

Compilation By M.A. Jennings

Town Hwy. No.	Present Mileage	Class 3	Provisional Class 3	Class 4	Remarks
5	4.47	4.47			-447 CLH3 TOCL#2 1795
6	4.64	4.64			
7	5.07	5.07			
8	1.86	1.86			
9	0.28	0.28			
10	0.22	0.22			
11	0.40	0.40			
12	0.18	0.18			
13	0.97			0.97	
14	NONE			110	+1.10 CL4 from L/T (1976) -1.10 CL4 -> L/T (1987)
15	0.04	0.04			
16	0.75	0.75			
17	0.79	0.71		0.08	12004)
18	3.60	3.60			
19	NONE				
20	0.16	0.16			
21	0.73	0.73			
22	0.07	0.07			
23	NONE			03	+0.31 CLY from L/T (1976) -0.31 CLY -> L/T (1987)
24	NONE				
25	0.80		0.80		
26	0.21	0.21			117 (1971)
27	NONE			263	+1.68 CL4 from 4T (1976) +0.75 CL4 Soom 4T error correction (1977) -2.63 CL4 + C/T (1987)
28	2.14	1.46		0.68	

HPM 09.01.73

Officials Participating:

ACT 63 RECLASSIFICATION (Preliminary Recommendations)

Town Ryegate Sheet 2 of 45 Field Work By Date

Compilation By____ Date

Town Hwy. No.	Present Mileage	Class 3	Provisional Class 3	Class 4	Remarks
29	UNT			0.42	
30	NONE			073	+0.73 CLY from 4T (1976) -0.73 CLY > L/T (1987)
31	0.80	0.80			
32	0.77	0.77			
33	NONE-			0.69	+0.69 CLY from 4/T (1976) -0.69 CLY + 1/T (1987)
34	0.23	0.23			
35	NONE			0-35	-0.35 CLY from 4T (1976)
36	NONE			0.51	+0.51 CLY from 47 (1976) -0.51 CLY >4/ (1982)
37	0.94	0.94		0.51	
38	0.07	0.07			
39	0.35		0.35		
40	0.35	0.35			
41	0.30	0.30			
42	0.34	0.34			
43	0.30	0.30			
44	1.94	1.94			
45	0.73	0.73		046	+0.46 CLY from 4/T (1976) -0.46 CLY, 0.73 CL3 > 6/T (1987)
46	0.38	0.38			
47	0.58	0.58			-0.14 CL3 Renumbered to TH 87 (1978) -0.28 CL3 due to I-91 Controllion (1978)
48	2.00	1.14		0.86	-0.05 CL3 due to remensurement, -0.29 CL3 due to renumbering to THFB, -0.61 CLY to CL4 THPB (1978)
49	0.15			0.21	
50	0.47	0.47			-0.47 CLM3 DISCONTINUED 1998
51	0.63	0.63			
52	0.16	0.16			

Hwy. Dist. 7 County Caledonia

RECORD OF MILEAGE CHANGES PLANNING DIVISION

					PLANNIN	NG DIVI	SION
Data	Road CI	ass	Cho	inge	Net	Change	Remarks
	System	No.	From	То	(Add)	(Deduct)	
FEB. 174 LFU	T	13	0.97	Class	_	0.97	Now Class 4
,	T	28.	2,14	1.46	_	0.68	
	T	29	unt.	Class	_	_	0.42 miles of unt. now Class 4
	+	37	No	ch	ang	0	0.51 miles of unt. now class 4
	T	48	2,00		_	0.86	Portion now Class 4
	+	49	0.15	Class	_	0.15	Portion now Class 4; Also 0.06 miles of untinow Class 4
	T	55	unti	Class		-	0.52 miles of unt, now Class 4
	T	60	0.60	0.31	, difference	0.29	Portion now Glass 4 1 Also 0,10 miles of unticlass 4
	T	63	0.65	0.26	_	0.39	Partion now Class 4
	T	68	1.57	Class	,	1.57	now Class 9
	T	69	unt.	C/955		-	0.05 miles of untinow Class4
	T	7:1	0.68	0.52	_	0.16	Partion now Class 4
		72	0.30	0.17		0113	Portion now Class 4
	0 1-0	Class	51.44	46.24	_	5.20	
	Total	Cl955	9,46	9.46	4		
	Total	A11 5451	72,265	67.065			Excludes Class4
	Total	Chiss	0,00	6.86			
Mar 75	T	80	000	Closs	//		O.11 Class 4 (Rd built to Long moone)
_		81	0.00	0.40	0.40		New Rd.
-	T	82	0.00	0-08	0.08		New Rd.
-	Town Total	closs	46.240	46720	0.48		
	Interstate	I91	0.00	2.304	2.304		