CERTIFICATE OF HIGHWAY MILEAGE YEAR ENDING FEBRUARY 10, 2016

Fill out form, make and file copy with the Town Clerk, and mail ORIGINAL, before February 20, 2016 to: Vermont Agency of Transportation, Division of Policy, Planning and Intermodal Development, Mapping Section One National Life Drive, Montpelier, VT 05633.

We, the members of the legislative body of DANVILLE

in CALEDONIA

County

on an oath state that the mileage of highways, according to Vermont Statutes Annotated, Title 19, Section 305, added 1985, is as follows:

PART I - CHANGES	TOTALS -	Please	fill in and	calculate totals.
------------------	----------	--------	-------------	-------------------

	Town Highways	Previous Mileage	Added Mileage	Subtracted Mileage	Total	Scenic Highways
	Class 1	0.000		***************************************		0.000
	Class 2	14.810		-0.07	14,740	0.000
	Class 3	83.81		-0.03	83.78	0.000
	State Highway	12.812			12.812	0.000
	Total	111.432			111.332	0.000
×	Class 1 Lane	0.000				
*	Class 4	22.45			22.45	0.000
*	Legal Trail	0.00	+0.88		0.88	

^{*} Mileage for Class 1 Lane, Class 4, and Legal Trail classifications are NOT included in total.

PART II - INFORMATION AND DESCRIPTION OF CHANGES SHOWN ABOVE.

Totals by

- 1. NEW HIGHWAYS: Please attach Selectmen's "Certificate of Completion and Opening". K. Alley 2/29/2016
- 2. DISCONTINUED: Please attach SIGNED copy of proceedings (minutes of meeting).
- 3. RECLASSIFIED/REMEASURED: Please attach SIGNED copy of proceedings (minutes of meeting).
 Changes due to project FEGC 028-3(32) at the Danville Green:
 -0.07 mi CL2 TH-1 (Brainerd St, Park St)
 +0.02 mi CL3 TH-88 (Smith St)
 -0.05 mi CL3 TH-94 (Park St)

 + 0.88 legal trail 1 approved by Selectboard
- 4. SCENIC HIGHWAYS: Please attach a copy of order designating/discontinuing Scenic Highways.

MINISTRAL WINDS WITHOUT WITHOUT WAR	CHANGES IN MILEAGE SURES - PLEASE SIG	E: Check box and sign bel	ow. []	
		A A-		
Selectmen/ Alderme	en/ Trustees Signatures:	(Verhand & Walst	- Ayizi	le ofreque
	*	Guy RARA	- Link	to An On
T/C/V Clerk Signatur	e: Windy M.	Smel	Date Filed:	1-7-2014
Please sign ORIGINA	L and return it for Trans	portation signature.		
AGENCY OF TRAN	SPORTATION APPR	OVAL: Signed copy w	vill be returned to	T/C/V Clerk.
APPROVED:	4		DATE:	172/2016

Representative Agency of Transportation

Vermont Statutes Annotated

Received

JAN 14 2016

Policy, Planning & Intermodal Development Division

19 V.S.A. § 305. Measurement and inspection

§ 305. Measurement and inspection

- (a) After reasonable notice to the selectboard, a representative of the agency may measure and inspect the class 1, 2, and 3 town highways in each town to verify the accuracy of the records on file with the agency. Upon request, the selectboard or their designee shall be permitted to accompany the representative of the agency during the measurement and inspection. The agency shall notify the town when any highway, or portion of a highway, does not meet the standards for its assigned class. If the town fails, within one year, to restore the highway or portion of the highway to the accepted standard, or to reclassify, or to discontinue, or develop an acceptable schedule for restoring to the accepted standards, the agency for purposes of apportionment under section 306 of this title shall deduct the affected mileage from that assigned to the town for the particular class of the road in question.
- (b) Annually, on or before February 10, the selectboard shall file with the town clerk a sworn statement of the description and measurements of all class 1, 2, 3, and 4 town highways and trails then in existence, including any special designation such as a throughway or scenic highway. When class 1, 2, 3, or 4 town highways, trails, or unidentified corridors are accepted, discontinued, or reclassified, a copy of the proceedings shall be filed in the town clerk's office and a copy shall be forwarded to the agency.
- (c) All class 1, 2, 3, and 4 town highways and trails shall appear on the town highway maps by July 1, 2015.
- (d) At least 45 days prior to first including a town highway or trail that is not clearly observable by physical evidence of its use as a highway or trail and that is legally established prior to February 10, 2006 in the sworn statement required under subsection (b) of this section, the legislative body of the municipality shall provide written notice and an opportunity to be heard at a duly warned meeting of the legislative body to persons owning lands through which a highway or trail passes or abuts.
- (e) The agency shall not accept any change in mileage until the records required to be filed in the town clerk's office by this section are received by the agency. A request by a municipality to the agency for a change in mileage shall include a description of the affected highway or trail, a copy of any surveys of the affected highway or trail, minutes of meetings at which the legislative body took action with respect to the changes, and a current town highway map with the requested deletions and additions sketched on it. A survey shall not be required for class 4 town highways that are legally established prior to February 10, 2006. All records filed with the agency are subject to verification in accordance with subsection (a) of this section.
- (f) The selectboard of any town who are aggrieved by a finding of the agency concerning the measurement, description, or classification of a town highway may appeal to the transportation board by filing a notice of appeal with the executive secretary of the transportation board.
- (g) The agency shall provide each town with a map of all of the highways in that town together with the mileage of each class 1, 2, 3, and 4 highway, as well as each trail, and such other information as the agency deems appropriate

Excerpt of 19 V.S.A. § 305 - Measurement and inspection from Vermont Statutes Online located at – http://legislature.vermont.gov/statutes/section/19/003/00305

December 2015

Alley, Kerry

From:

Croft, Johnathan

Sent:

Tuesday, December 15, 2015 10:06 AM

To:

mwalsh@danvillevermont.org; mcurrier@danvillevermont.org;

highways@danvillevermont.org

Cc:

Alley, Kerry; Perron, Dale; Clifford, Shauna; Langham, Matthew;

wsomers@danvillevermont.org

Subject:

RE: Danville Town Highway Changes - Recommended Mileage Updates for 2016

Mileage Certificate

Attachments:

letter_20151118_Danville_TH_1_TH_88_TH_94_Changes.pdf

Good morning Selectboard Chair Walsh and Selectboard Assistant Currier,

Have you had a chance to review the proposed mileage changes for Danville, based on the letter sent on November 19th? There are adjustments related to the class 2 town highway, TH-1 that would be beneficial to make within the VTrans Mapping Section's geographic information system (GIS) prior to Mileage Certificates and before the end of this calendar year.

I seek your review and concurrence on these changes, so that the classification and mileage can be appropriately updated based on the new highway alignments that have already been made on the ground.

Thank you for your assistance with this request.

Johnathan Croft VTrans Mapping Section (802) 828-2600

johnathan.croft@vermont.gov - please note the updated email address

From: Croft, Johnathan

Sent: Thursday, November 19, 2015 11:53 AM

To: mwalsh@danvillevermont.org

Cc: Alley, Kerry < Kerry. Alley@vermont.gov>; mcurrier@danvillevermont.org; Perron, Dale < Dale.Perron@vermont.gov>; Clifford, Shauna < Shauna. Clifford@vermont.gov>; Langham, Matthew < Matthew. Langham@vermont.gov>

Subject: Danville Town Highway Changes - Recommended Mileage Updates for 2016 Mileage Certificate

November 19, 2015

Michael Walsh, Selectboard Chair Town of Danville PO Box 183 Danville, VT 05828

Dear Mr. Walsh,

The VTrans Mapping Section has identified the need for updates to the mileage and highway classification for town highways altered during the construction of the project – FEGC 028-3(32) at the Danville Green. These include class 2 TH-1 (Brainerd Street), TH-88 (Smith Street), and TH-94 (Park Street).

Based on the changes that have occurred, I recommend the following changes be reflected on the 2016 Certificate of Highway Mileage for Town of Danville:

TH-1 (Brainerd Street)	-0.08 miles of class 2 due to section dropped at green
TH-1 (Brainerd Street)	-0.04 miles due to realignment and remeasurement
TH-1 (Park Street)	+0.05 miles of class 2 due to reassignment of TH-94
TH-94 (Park Street)	-0.05 miles of class 3 due to renumber as TH-1
TH-88 (Smith Street)	+ 0.02 miles of class 3 to a total of 0.07 miles

The changes to the class 2 town highway section of TH-1 would have the continuity of the class 2 to the intersection of the existing class 2 TH-3 (Peacham Road). TH-3 (Brainerd Street) is also functionally classified as a minor collector (0736) and having the reassignment of TH-94 to class 2 and minor collector would retain continuity of the functional class network.

Please see the attached map and project plan sheet that provide details to the recommended changes.

The recommended mileage totals for the town highways affected by the project are as follows:

TH-1 (Brainerd Street & Park Street)	4.52 miles, class 2 town highway
TH-88 (Smith Street)	0.07 miles, class 3 town highway
TH-94 (Park Street)	0.10 miles, class 3 town highway

With the 0.08 mile section of TH-1 that has been taken out of service as a highway on the Danville Green, this mileage will need to be dropped from the class 2 town highway mileage. Has this section of TH-1 (Brainerd Street) been formally discontinued as a highway and is there any documentation of this process?

Thank you in advance for any information you can provide regarding the possible discontinued section of TH-1 on the Danville Green.

The Mapping Section will pre-load the 2016 Certificate of Highway Mileage for Danville with the mileage and highway classification adjustments noted above and we will take into consideration any other modifications to these highways

Please feel free to contact me with any questions or comments regarding the recommended mileage and classification changes noted above, or mapping in general.

Sincerely,

Johnathan Croft AOT GIS Database Administrator VTrans Mapping Section (802) 828-2600 JFC/jfc

Enclosures

cc: Mary Currier - Assistant to the Danville Selectboard
Dale Perron – VTrans District Transportation Administrator
Shauna Clifford – VTrans District 7 Project Manager
Matthew Langham – VTrans Planning Coordinator

Alley, Kerry

From:

Croft, Johnathan

Sent:

Wednesday, April 08, 2015 3:41 PM

To:

'mcurrier@danvillevermont.org'

Cultina

Michael Walsh; Craig Vance; Alley, Kerry; Moulton, Sara

Subject:

RE: Legal Trails - Danville

Follow Up Flag: Flag Status:

Follow up Completed

Good afternoon Mary,

We will retain LT-1 and leave this on the Town Highway Map this year. Regarding any additional "ancient roads" to be submitted as legal trails, if these have not been submitted to us before, we will need to process these on the next Mileage Certificate that will be submitted to the Town in early January 2016. We are closing the Mileage Certificate process for 2015 and don't have a formal mechanism to process an additional Certificate this year.

Please feel free to contact me with any questions or comments regarding the Certificates, town highways, or mapping in general.

Johnathan Croft VTrans Mapping Section (802) 828-2600 Confirmed LT-1 Status w/ M. Cuvines 1/12/2016, and Danville will add it to the Certificate.

From: mcurrier@danvillevermont.org [mailto:mcurrier@danvillevermont.org]

Sent: Wednesday, April 08, 2015 3:03 PM

To: Croft, Johnathan

Cc: Michael Walsh; Craig Vance Subject: Legal Trails - Danville

Hello Johnathan,

I'm getting in touch with you on behalf of the Town of Danville Selectboard.

I shared your letter with the board at last Thursday's meeting regarding mileage for Legal Trails not being included in the total trail mileage for the Mileage Certificate.

First, the board asked me to contact you to inform you they **do want** the DANVILLE LT-1 (.88 miles) **included** on the Town Highway Map. <u>Please do not remove it.</u>

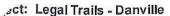
Second, I am working with the town attorney to obtain a complete list of ancient roads that the town would like maintained as Legal Trails. That may take a bit of time, but we will have that list. And, that probably means that we need another Mileage Certificate to which I would add those trails.

Do I get that additional copy from you? If so, you could email it to me when you are able. Thank-you!

I hope this information is helpful to you in getting this account of mileage finalized and recorded properly.

Sincerely, Mary L. Currier Assistant to the Selectboard Town of Danville 802.684.3426

Jse Window



From: mcurrier@danvillevermont.org

Date: Wed, Apr 08, 2015 3:02 pm

To: johnathan.croft@state.vt.us

Cc: "Michael Walsh" <mwalsh@danvillevermont.org>, "Craig Vance" <cvance@danvillevermont.org>

Hello Johnathan,

I'm getting in touch with you on behalf of the Town of Danville Selectboard.

I shared your letter with the board at last Thursday's meeting regarding mileage for Legal Trails not being included in the total trail mileage for the Mileage Certificate.

First, the board asked me to contact you to inform you they **do want** the DANVILLE LT-1 (.88 miles) **included** on the Town Highway Map. <u>Please do not remove it.</u>

Second, I am working with the town attorney to obtain a complete list of ancient roads that the town would like maintained as Legal Trails. That may take a bit of time, but we will have that list. And, that probably means that we need another Mileage Certificate to which I would add those trails.

Do I get that additional copy from you? If so, you could email it to me when you are able. Thank-you!

I hope this information is helpful to you in getting this account of mileage finalized and recorded properly.

Sincerely, Mary L. Currier Assistant to the Selectboard Town of Danville 802.684.3426

Copyright © 2003-2015. All rights reserved.





State of Vermont Policy, Planning & Intermodal Development Division

Telephone: 802-828-2600

One National Life Drive Montpelier, VT 05633-5001

Mapping Section

Fax: 802-828-2334

http://vtrans.vermont.gov

Email: johnathan.croft@vermont.gov

November 19, 2015

Agency of Transportation

Michael Walsh, Selectboard Chair Town of Danville PO Box 183 Danville, VT 05828

Dear Mr. Walsh,

The VTrans Mapping Section has identified the need for updates to the mileage and highway classification for town highways altered during the construction of the project – FEGC 028-3(32) at the Danville Green. These include class 2 TH-1 (Brainerd Street), TH-88 (Smith Street), and TH-94 (Park Street).

Based on the changes that have occurred, I recommend the following changes be reflected on the 2016 Certificate of Highway Mileage for Town of Danville:

TH-1 (Brainerd Street)	-0.08 miles of class 2 due to section dropped at green
TH-1 (Brainerd Street)	-0.04 miles due to realignment and remeasurement
TH-1 (Park Street)	+0.05 miles of class 2 due to reassignment of TH-94
TH-94 (Park Street)	-0.05 miles of class 3 due to renumber as TH-1
TH-88 (Smith Street)	+ 0.02 miles of class 3 to a total of 0.07 miles

The changes to the class 2 town highway section of TH-1 would have the continuity of the class 2 to the intersection of the existing class 2 TH-3 (Peacham Road). TH-3 (Brainerd Street) is also functionally classified as a minor collector (0736) and having the reassignment of TH-94 to class 2 and minor collector would retain continuity of the functional class network.

Please see the attached map and project plan sheet that provide details to the recommended changes.

The recommended mileage totals for the town highways affected by the project are as follows:

TH-1 (Brainerd Street & Park Street)

TH-88 (Smith Street) TH-94 (Park Street) 4.52 miles, class 2 town highway 0.07 miles, class 3 town highway

0.10 miles, class 3 town highway

With the 0.08 mile section of TH-1 that has been taken out of service as a highway on the Danville Green, this mileage will need to be dropped from the class 2 town highway mileage. Has this section of TH-1 (Brainerd Street) been formally discontinued as a highway and is there any documentation of this process?

Thank you in advance for any information you can provide regarding the possible discontinued section of TH-1 on the Danville Green.

The Mapping Section will pre-load the 2016 Certificate of Highway Mileage for Danville with the mileage and highway classification adjustments noted above and we will take into consideration any other modifications to these highways

Please feel free to contact me with any questions or comments regarding the recommended mileage and classification changes noted above, or mapping in general.

Sincerely,

Johnathan Croft

AOT GIS Database Administrator

VTrans Mapping Section

JFC/jfc

Enclosures

cc: Mary Currier - Assistant to the Danville Selectboard
Dale Perron – VTrans District Transportation Administrator
Shauna Clifford – VTrans District 7 Project Manager
Matthew Langham – VTrans Planning Coordinator



M-1 - Chrs T Ranville 1.59 Miles 2.08 Section on Green 0.05 Park St. CL3 Reclass 0.04 Realismont + Remason 52 Miles Total -0.07 Miles

11-1- Chss T Panville

4.59 Miles

-0.08 Sect un on Green

-0.08 Park St. CL3 Reclas

+0.05 Park St. CL3 Reclas

Remain

+0.05
Realisnmont + Remain
-0.09 Realisnmont + Remain
U.52 Miles Total

1 -0.07 Miles

Potential Mileage Updates for 2016 Mileage Certificates

CERTCODE: 0303-0

Town: **DANVILLE** County: **CALEDONIA**

Town Highway Number: TH-9 Road Name: Park St

Notes: <u>Potential reassignment to Class 2 due to TH-1 alterations, plans need to be</u> reviewed - 86B010 FEGC 028-3(32)

Potential Mileage Delta: -0.05 miles Milye needs to be calculated

Additional Notes:

See TH-1 Notus

Potential Mileage Updates for 2016 Mileage Certificates

CERTCODE: 0303-0

Town: **DANVILLE** County: **CALEDONIA**

Road Name: Brainerd Rd Town Highway Number: TH-1

Notes: Class 2 section needs update due to US-2 project and removal of section at Danville Green

Potential Mileage Delta:

miles Mage Needs to be calculated 0.08 of Brained - TH-1 CLZ Nolonger

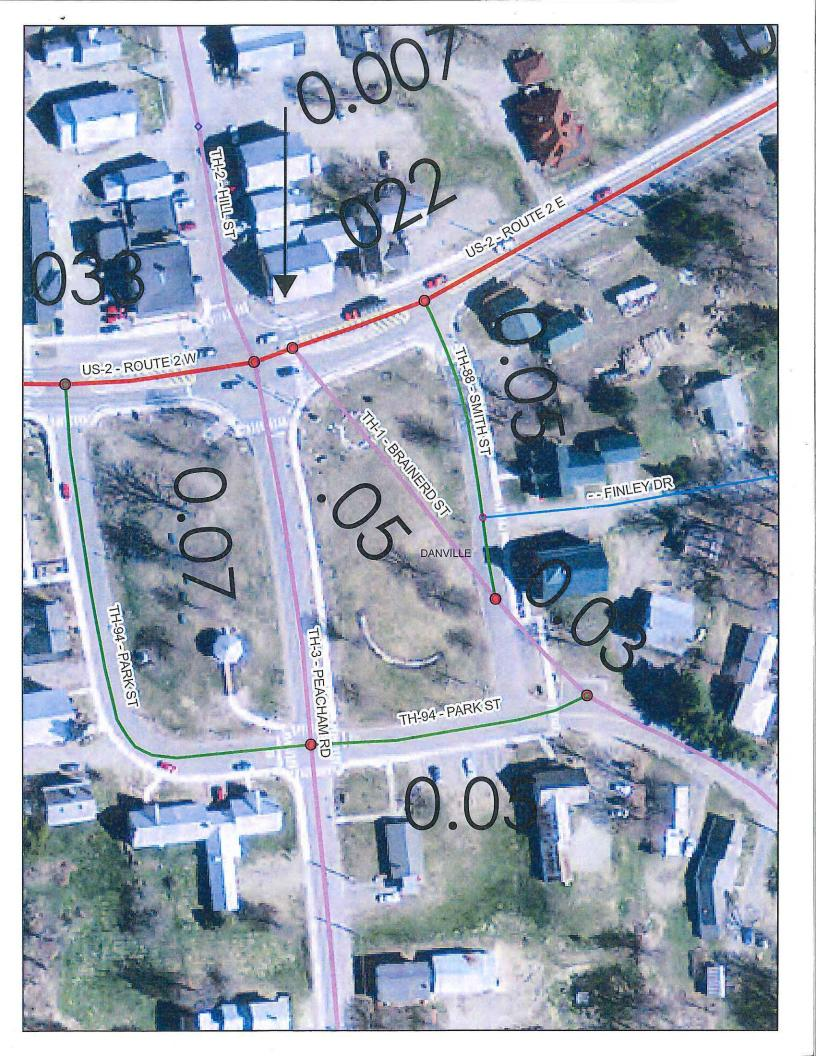
Additional Notes:


Needs Consultation with Town on Class Z and sign off by Vrans. Question on whether Former sedra across green has been Romally Discontinued or project was Alteration.

Affects LRS

Proposed Algument and Classification of New Aligh monts

TH-1 CLZ





SECTION "I SECTION "2

TRAFFIC SECTION "LUS 2 FROM BEGIN PROJECT TO THE INTERSECTION OF US2/TH2/TH3

TRAFFIC SECTION "2: US 2 FROM THE INTERSECTION OF US2/TH2/TH3 TO END OF PROJECT

BITUMINOUS CONCRETE PAVEMENT MIXTURE DESIGN CRITERIA	SUPERPAVE	
DESIGN LANE/DESIGN LIFE ESALS		2,408,000
DESIGN NUMBER OF GYRATIONS		65

STATE OF VERMONT AGENCY OF TRANSPORTATION



PROPOSED IMPROVEMENT TOWN OF DANVILLE COUNTY OF CALEDONIA U.S. ROUTE 2 PRINCIPAL ARTERIAL

BEGINNING AT A POINT, ON U.S. ROUTE 2, IN THE TOWN OF DANVILLE, APPROXIMATELY 6.518 KILOMETERS EAST OF THE CABOT-DANVILLE TOWN LINE AND EXTENDING EASTERLY APPROXIMATELY 1,155 KILOMETERS.

FINCTH OF BOADWAY

1154.778m #54.778m

LENGTH OF PROJECT

WORK TO BE PERFORMED UNDER THIS PROJECT INCLUDES GRADING, DRAINAGE, SUBBASE, PAVEMENT, TRAFFIC SIGNAL, STREET LIGHTING, LANDSCAPING, WATERLINE CONSTRUCTION, UTILITY RELOCATION AND OTHER ENHANCEMENTS FOR A STATE HIGHWAY GENERALLY ALONG EXISTING ALIGNMENT.

SCALE IN KILOMETERS RECORD PLANS PIKE INDUSTRIES, INC. - BERLIN, VT I HEREBY CERTIFY THAT ALL THE CONSTRUCTION REQUIRED BY THIS SET OF DRAWINGS HAS BEEN ACCOMPLISHED AS INDICATED HEREIN. DATE 6.17.15 NOTE: Any further information concerning final quantities, amounts or other details relative to this project may be found by contacting Vtrans Records Mana

US RTE 2 STA. 19+910.00

END APPROACH CONSTRUCTION

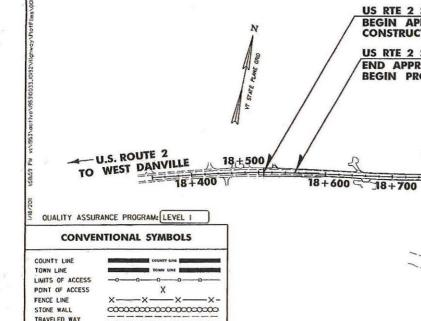
END BOX CUT AND WIDENING

EGC 028-3(32

State of NEW YORK

MASSACHUSETTS

State of NEW HAMPSHIRE



SURVEYED BY : VTrans

HOR (ZONTAL NAD83(92)

NAVD88

SURVEYED DATE : 1999

VERTICAL

DATUM

GUARD RAIL

SURVEY LINE

POWER POLE

TELEPHONE POLE

PROPERTY LINE

SLOPE RIGHTS

TOE OF SLOPE

R.O.W. TAKING LINE

CONTROL OF ACCESS

CULVERT

TREES

Tel. 802,864,0223 Fax. 802,864,0865

18 4 800 -- 18 1900

US RTE 2 STA. 18+507.730

US RTE 2 STA. 18+553.730 END APPROACH CONSTRUCTION

BEGIN PROJECT F EGC 028-3(32)

BEGIN APPROACH CONSTRUCTION

> THESE PLANS ARE SUBJECT TO SUCH ENGINEERING CHANGES AS MAY BE REQUIRED BY THE FEDERAL HIGHWAY ADMINISTRATION OR THE DIRECTOR OF PROGRAM DEVELOPMENT. CONSTRUCTION IS TO BE CARRIED ON IN ACCORDANCE

US RTE 2 STA. 19+708.508 END PROJECT F EGC 028-3(32) BEGIN APPROACH CONSTRUCTION

BEGIN BOX CUT AND WIDENING

WITH THESE PLANS AND THE STANDARD SPECIFICATIONS FOR CONSTRUCTION DATED 2006, AS APPROVED BY THE FEDERAL HIGHWAY ADMINISTRATION ON JUNE 15, 2006 FOR USE ON THIS PROJECT, INCLUDING ALL SUBSEQUENT REVISIONS AND SUCH REVISED SPECIFICATIONS AND SPECIAL PROVISIONS AS ARE INCORPORATED IN THESE

STATIONS ARE IN KILOMETERS ELEVATIONS ARE IN METERS DIMENSIONS ARE IN MILLIMETERS

DIRECTOR OF PROGRAM DEVELOPMENT APPROVED Richard Theault PROJECT MANAGER : KENNETH ROBIE, P.E.

PROJECT NAME : DANVILLE PROJECT NUMBER : F EGC 028-3(32)

SHEET I OF 306 SHEETS

