District 4

CERTIFICATE OF HIGHWAY MILEAGE YEAR ENDING FEBRUARY 10, 2012

Fill out form, make and file copy with the Town Clerk, and mail ORIGINAL, before February 20, 2012 to: Vermont Agency of Transportation, Division of Policy, Planning and Intermodal Development, One National Life Drive, Montpelier, VT 05633.

We, the members of the legislative body of GRANVILLE in ADDISON County on an oath state that the mileage of highways, according to Vermont Statutes Annotated, Title 19, Section 305, added 1985, is as follows:

Town Highways	Previous Mileage	Added Mileage	Subtracted Mileage	Total	Scenic Highways
Class 1	0.000		1	1	0.000
Class 2	2.980		1	2.980	0.000
Class 3	14.74		1	14.740	0.000
State Highway	11.374			11.374	0.000
Total	29.094			29.094	0.000
' Class 1 Lane	0.000				0.000
Class 4	12.65			12.650	
' Legal Trail	4.74	 	0.15	4.590	(iii) Weld With the case of the second seco second second sec
* Unidentified Corridor	0.00				

* Mileage for Class 1 Lane, Class 4, Legal Trail, and Unidentified Corridor classifications are NOT included in total.

PART II - INFORMATION AND DESCRIPTION OF CHANGES SHOWN ABOVE.

1. NEW HIGHWAYS: Please attach Selectmen's "Certificate of Completion and Opening".

2. DISCONTINUED: Please attach SIGNED copy of proceedings (minutes of meeting).

3. RECLASSIFIED/REMEASURED: Please attach SIGNED copy of proceedings (minutes of meeting). RELOCATED AND REMEASURED LÉGAL TRAIL #6. SEE RÉVISED LOCATION IN RED ON ENCLOSED TOWN HIGHWAY MAP. ALSO SEE RELOCATED TRAIL ROUTE AS MAPPED ON DELORME TO PO QUAD (ENCLOSED),

4. SCENIC HIGHWAYS: Please attach a copy of order designating/discontinuing Scenic Highways.

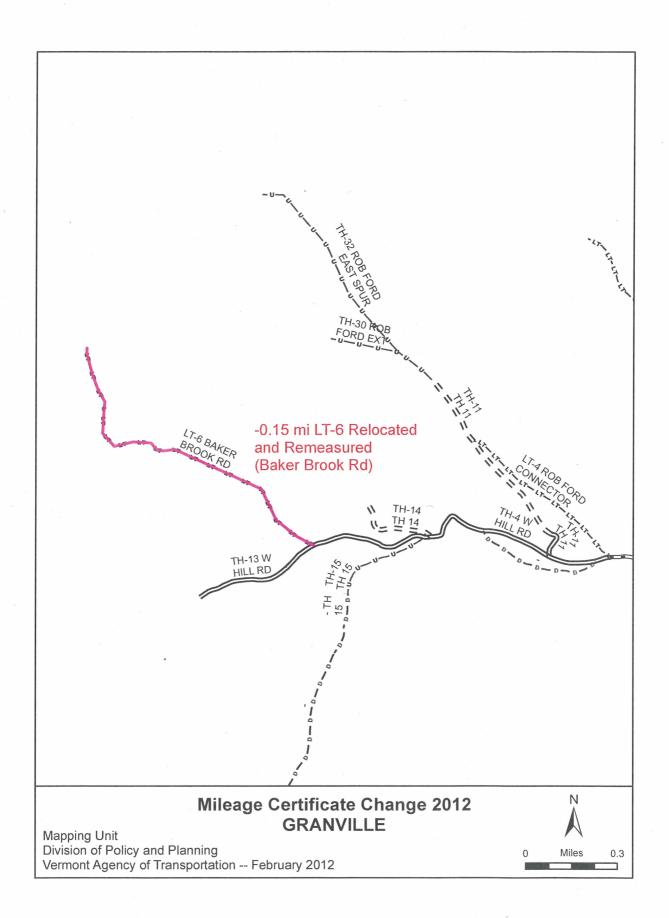
IF THERE ARE NO CHANGES IN MILEAGE: Check box an	nd sign below. []
PART III - SIGNATURES - PLEASE SIGN. Selectmen/ Aldermen/ Trustees Signatures:	OF. Sarapant
Uly I	on arsencult
T/C/V Clerk Signature: Holthy Werner	Date Filed: Feb. 6, 2012
Please sign ORIGINAL and return it for Transportation signat	ure.
AGENCY OF TRANSPORTATION APPROVAL: Sig	ned copy will be returned to T/C/V Clerk.
	DATE. 6/25/20/2

Johnathan Croft

Received

FEB 1 6 2012

Policy, Pianning & Intermodal Development Division



TOWN OF GRANVILLE Selectmen's Meeting February 6, 2012 In Attendance: Select board: Cheryl Sargeant, Vivian Branschofsky, and Norm Arseneault Lister: Vivian Valtri Burgess Auditors: Diane Eramo, Jim Dague Road Commissioner: Kevin Bagley Two Rivers-Ottauquechee Regional Commissions: Reta Seto Green Mountain Business Community: Larry Pleasant & Valerie Levatin Call to Order: 6:00 p.m.

UNAPPROVED

rdsmall 2/22/2012 Paper 2/22/2012 THOATA 2/22/2012 Sum map 2/22/2012

Hear Any Public Comments and Communication

Reta Seto gave a presentation on the Route 100 Scenic Byway proposal for the Town of Granville. Projects along a designated byway would become eligible for federal grants and no monetary obligation would be required from the town if the designation were made. This proposal is to fill the byway gap between the southern Granville Gulf Reservation border and the town of Pittsfield. Larry Pleasant from Rochester spoke in favor of the designation on behalf of the Green Mountain Business Community as a way to bring tourism to the White River Valley. Norm Arseneault moved to draft a letter to express their support and participation in the Route 100 Byway. Motion was seconded by Vivian Branschofsky. All in favor none opposed.

Old Business

FEMA Liaison Norm Arseneault presented a draft FEMA Project Status Sheet. It was previously understood the Buffalo Farm Road project for engineer studies was approved by FEMA for \$49,334 but now they will only agree to \$8,420. No notice was given to the town for the change of mind with the share amount from FEMA. Norm will be meeting with FEMA representatives on Feb. 7, 2010 to discuss the matter. The State share will not be released until the town receives all the FEMA payments.

Town Highway Certification: Norm Arseneault proposed to revise the mileage on legal trail #6 on the certificate of mileage. Legal trail #6 was relocated and is measured at 0.15 miles less than the old location. The Select board approved the revision to the Certificate of Highway Mileage.

<u>Financial Management</u>

Vivian Branschofsky moved to accept the January financial reports, Selectmen & Highway orders and all January minutes. Motion was seconded by Norm Arseneault. All in favor none opposed. The auditors submitted recommendations to the treasurer and the select board. Jim Dague advised that the auditors will not review their recommendations with the select board until after Town Meeting.

New Business

There was a discussed over an application to rent the town hall. Alcohol is not permitted unless the constable is hired by the lessor and is present throughout the event. Proof of hiring the constable must be provided to the clerk if alcohol is to be used at the event.

SELECTBOARD MEETING February 6, 2012 CONTINUED:

The Official Annual Meeting Warning was amended to included two warning articles omitted on the first draft dated January 26, 2012. Cheryl Sargeant moved to accept the amended Annual Town Warning which was seconded by Vivian Branschofsky. All in favor none opposed. Missing chloride from the town garage was reported. No charges were filed. Town Meeting dinner will be sponsored by the Moss Glen Grange this year.

A request from the Fire Department to take a used school computer for the F.D. use was granted.

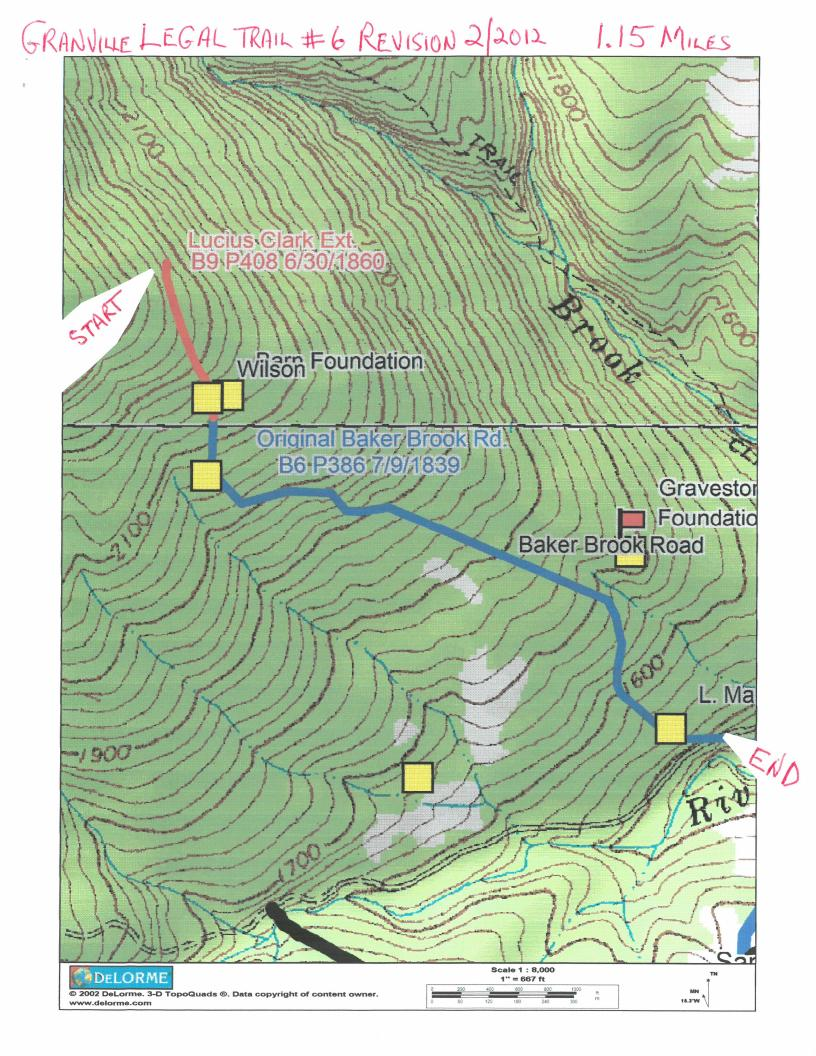
A request from the Road Commissioner to purchase a GPS and digital camera was granted. The Town Clerk was asked to look into the feasibility of providing wireless internet to the public.

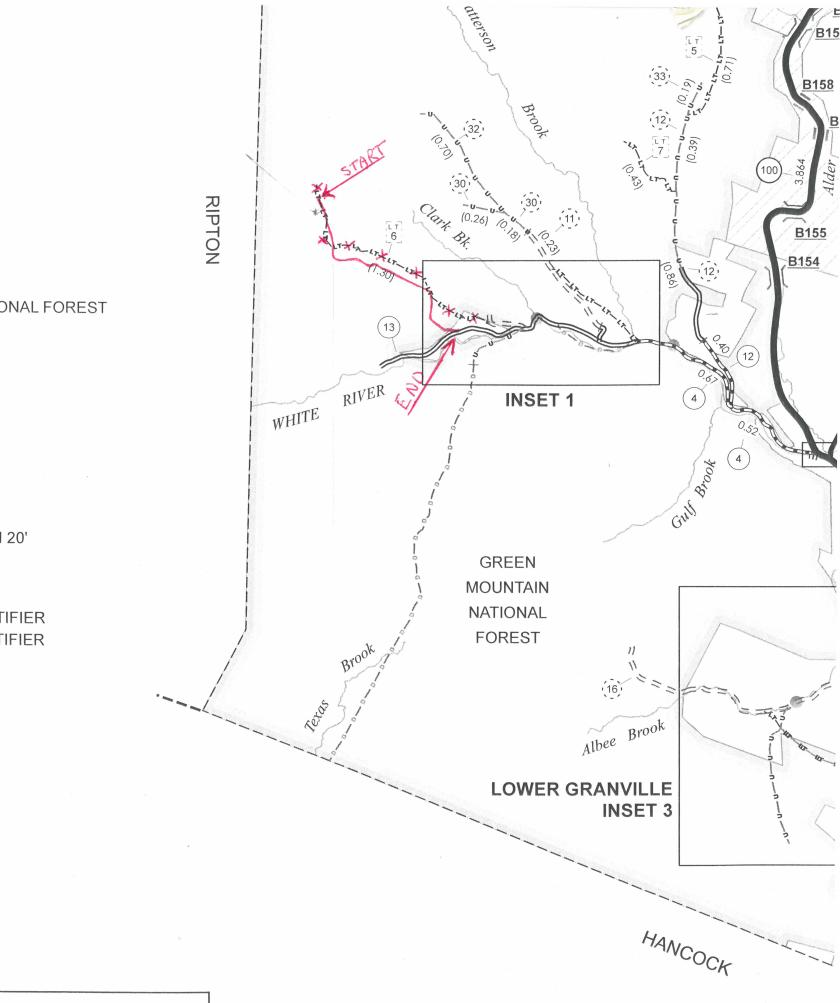
Adjourn Meeting was adjourned at 7:30 pm.

Respectfully Submitted By: Kathy Werner Town Clerk/Treasurer

•

attyllerned





HIGHWAYS

- U.S. ROUTE
- STATE ROUTE
- CLASS 1
- CLASS 2
- CLASS 3
- CLASS 4
- LEGAL TRAIL
- INTERSTATE OR DIVIDED HIGHWAY
- STATE HARD SURFACE OR PAVED
- TOWN HARD SURFACE OR PAVED
- GRAVEL
- = SOIL OR GRADED AND DRAINED EARTH
- = = UNIMPROVED OR PRIMITIVE
- --- IMPASSABLE OR UNTRAVELED
- -17- LEGAL TRAIL
- »- DISCONTINUED
- HIGHWAY CLASS CHANGE
- ---- RAILROAD
- -+-+ INACTIVE RAILROAD

- PUBLIC LAND STATE/MUNICIPAL
- PUBLIC LAND GREEN MOUNTAI NATIONAL FOREST
- POLITICAL SUBDIVISIONS
- ---- STATE BOUNDARY
- ---- COUNTY BOUNDARY
- -- TOWN BOUNDARY
- -- VILLAGE BOUNDARY
- --- URBAN COMPACT BOUNDARY
- S WATER BODY
- STREAM OR BROOK

BRIDGE OR CULVERT

- 6 BRIDGE OR CULVERT GREATER THAN 20
- I BRIDGE OR CULVERT 6' 20'
- TOWN SHORT STRUCTURE

B34 / C34 STATE BRIDGE OR CULVERT IDENTIFIER B34 / C34 TOWN BRIDGE OR CULVERT IDENTIFIER

FEDERAL CLASSIFICATION IDENTIFIER

FAUURBAN ARTERIAL OR COLLECTORMAMINOR ARTERIALMJCMAJOR COLLECTORMNCMINOR COLLECTOR

PA PRINCIPAL ARTERIAL

STRUCTURES - SURFACE WATER NOTE:

STRUCTURES:

Town short structures (bridges or culverts from 6-feet to less than 20-feet) are drawn from the Vermont Online Bridge & Culvert Inventory Tool (VOBCIT) database

DISCLAIMER:

The untravelled highways (laid-out town highways), discontinued