APPROVED:

### CERTIFICATE OF HIGHWAY MILEAGE YEAR ENDING FEBRUARY 10, 2016

Fill out form, make and file copy with the Town Clerk, and mail ORIGINAL, before February 20, 2016 to: Vermont Agency of Transportation, Division of Policy, Planning and Intermodal Development, Mapping Section One National Life Drive, Montpelier, VT 05633.

We, the members of the legislative body of BRISTOL

in ADDISON

County

on an oath state that the mileage of highways, according to Vermont Statutes Annotated, Title 19, Section 305, added 1985, is as follows:

PART I - CHANGES	TOTALS - Please	e fill in and calculate totals.

	Town Highways	Previous Mileage	Added Mileage	Subtracted Mileage	Total	Scenic Highways
	Class 1	1.225			1.225	0.000
	Class 2	11.090			11.090	0.000
	Class 3	24.13		-0.06	24.07	0.000
	State Highway	13.353		-0.017	13.336	0.000
	Total	49.798			49.721	0.000
ķ	Class 1 Lane	0.000		,		
*	Class 4	5.60	+ 0.06		5.66 5.54	0.000
*	Legal Trail	0.00			-	

<sup>\*</sup> Mileage for Class 1 Lane, Class 4, and Legal Trail classifications are NOT included in total.

### PART II - INFORMATION AND DESCRIPTION OF CHANGES SHOWN ABOVE. Adjust ments

- 1. NEW HIGHWAYS: Please attach Selectmen's "Certificate of Completion and Opening".
- 2. DISCONTINUED: Please attach SIGNED copy of proceedings (minutes of meeting).
- 3. RECLASSIFIED/REMEASURED: Please attach SIGNED copy of proceedings (minutes of meeting). -0.06 mi CL3 TH-312 Reclassified to CL4 (Not Up To Standard - NUTS) -0.017 mi VT-116 due to realignment - Project STP F 021-1(15) - PIN 78F187
- 4. SCENIC HIGHWAYS: Please attach a copy of order designating/discontinuing Scenic Highways.

IF THERE ARE NO CHANGES IN MILEAGE: Check box and sign below. [ ]
PART III - SIGNATURES - PLEASE SIGN. Selectmen/ Aldermen/ Trustees Signatures:
T/C/V Clerk Signature: Mally W Mylly Date Filed: 1 12 16
Please sign ORIGINAL and return it for Transportation signature.
AGENCY OF TRANSPORTATION APPROVAL: Signed copy will be returned to T/C/V Clerk.
APPROVED: DATE: 5/12/20/6

Representative, Agency of Transportation

### **Vermont Statutes Annotated**

## Received

JAN 14 2016

Policy, Planning & Intermodal Development Division

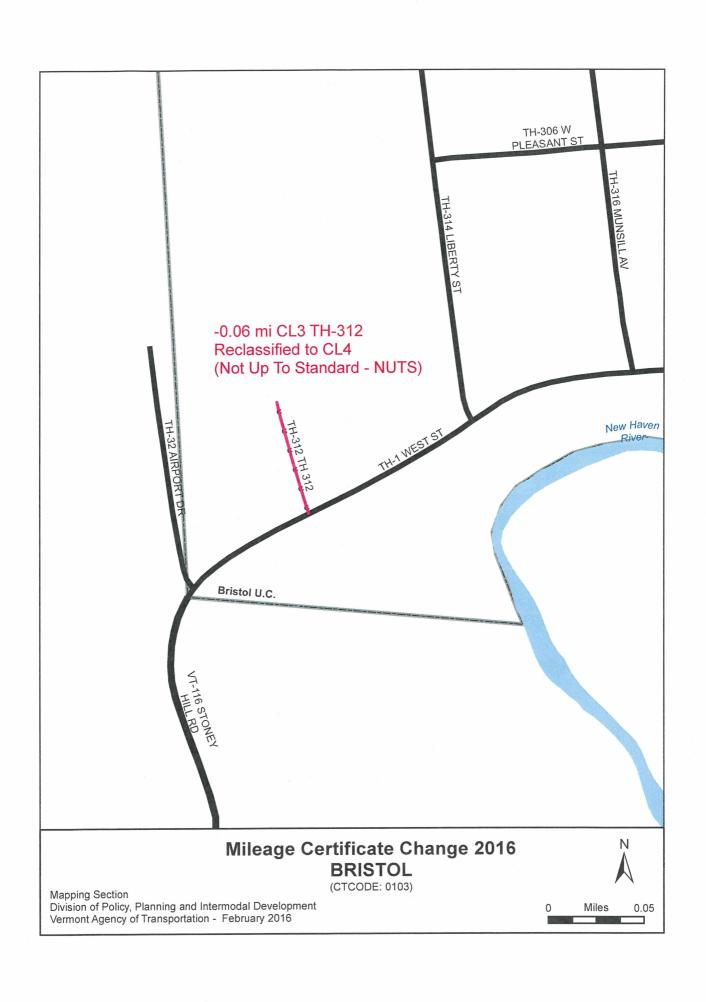
### 19 V.S.A. § 305. Measurement and inspection

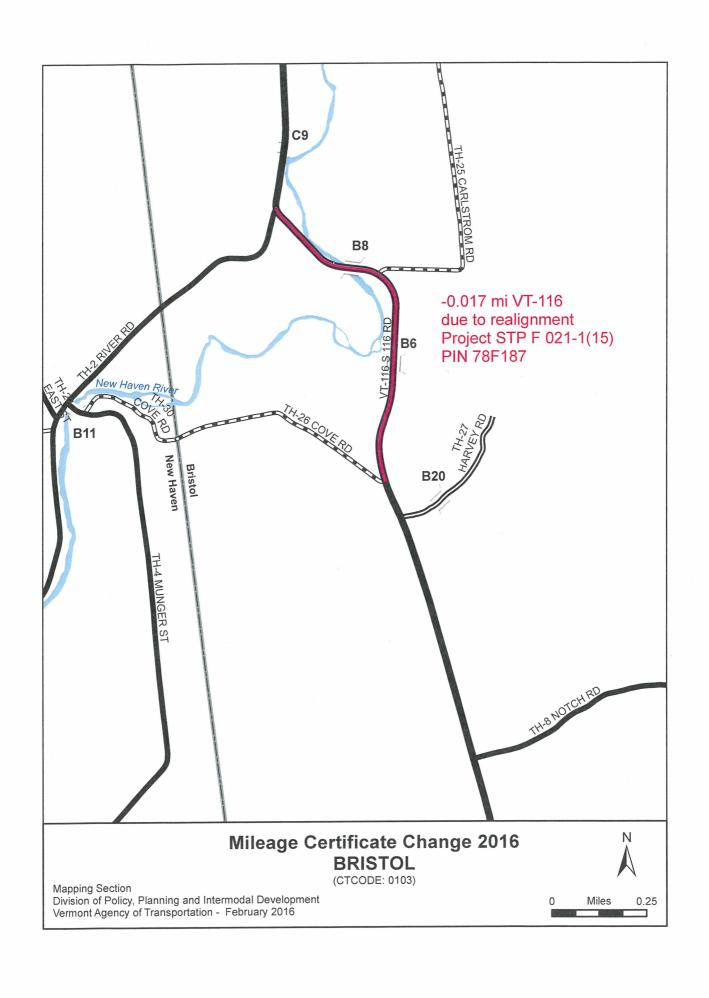
### § 305. Measurement and inspection

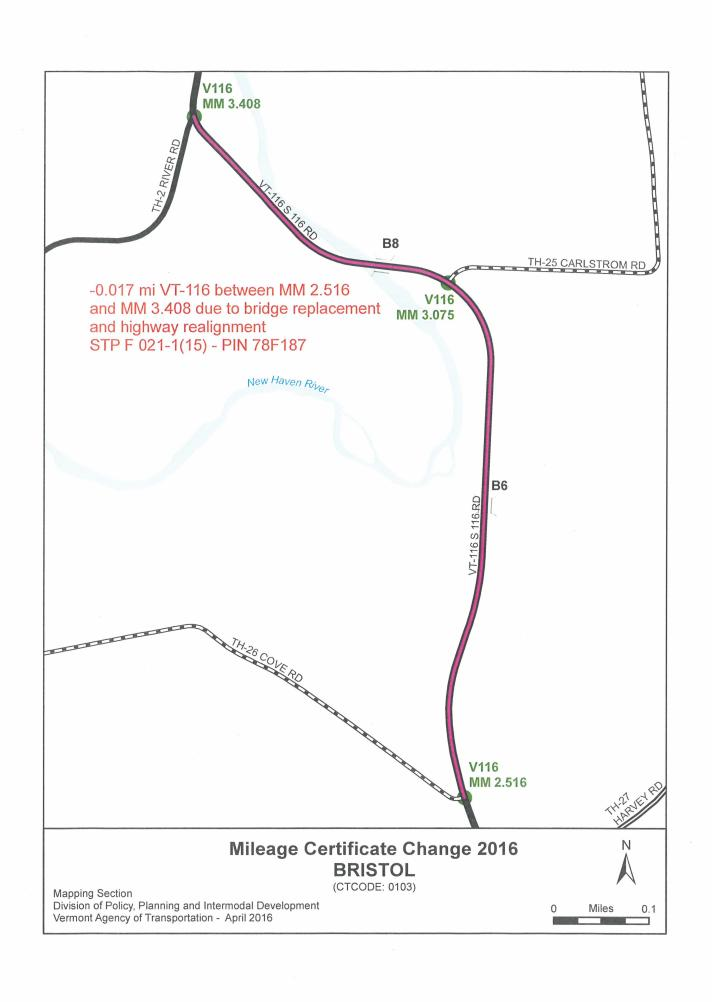
- (a) After reasonable notice to the selectboard, a representative of the agency may measure and inspect the class 1, 2, and 3 town highways in each town to verify the accuracy of the records on file with the agency. Upon request, the selectboard or their designee shall be permitted to accompany the representative of the agency during the measurement and inspection. The agency shall notify the town when any highway, or portion of a highway, does not meet the standards for its assigned class. If the town fails, within one year, to restore the highway or portion of the highway to the accepted standard, or to reclassify, or to discontinue, or develop an acceptable schedule for restoring to the accepted standards, the agency for purposes of apportionment under section 306 of this title shall deduct the affected mileage from that assigned to the town for the particular class of the road in question.
- (b) Annually, on or before February 10, the selectboard shall file with the town clerk a sworn statement of the description and measurements of all class 1, 2, 3, and 4 town highways and trails then in existence, including any special designation such as a throughway or scenic highway. When class 1, 2, 3, or 4 town highways, trails, or unidentified corridors are accepted, discontinued, or reclassified, a copy of the proceedings shall be filed in the town clerk's office and a copy shall be forwarded to the agency.
- (c) All class 1, 2, 3, and 4 town highways and trails shall appear on the town highway maps by July 1, 2015.
- (d) At least 45 days prior to first including a town highway or trail that is not clearly observable by physical evidence of its use as a highway or trail and that is legally established prior to February 10, 2006 in the sworn statement required under subsection (b) of this section, the legislative body of the municipality shall provide written notice and an opportunity to be heard at a duly warned meeting of the legislative body to persons owning lands through which a highway or trail passes or abuts.
- (e) The agency shall not accept any change in mileage until the records required to be filed in the town clerk's office by this section are received by the agency. A request by a municipality to the agency for a change in mileage shall include a description of the affected highway or trail, a copy of any surveys of the affected highway or trail, minutes of meetings at which the legislative body took action with respect to the changes, and a current town highway map with the requested deletions and additions sketched on it. A survey shall not be required for class 4 town highways that are legally established prior to February 10, 2006. All records filed with the agency are subject to verification in accordance with subsection (a) of this section.
- (f) The selectboard of any town who are aggrieved by a finding of the agency concerning the measurement, description, or classification of a town highway may appeal to the transportation board by filing a notice of appeal with the executive secretary of the transportation board.
- (g) The agency shall provide each town with a map of all of the highways in that town together with the mileage of each class 1, 2, 3, and 4 highway, as well as each trail, and such other information as the agency deems appropriate

Excerpt of 19 V.S.A. § 305 - Measurement and inspection from Vermont Statutes Online located at – http://legislature.vermont.gov/statutes/section/19/003/00305

December 2015







### Moulton, Sara

From:

Croft, Johnathan

Sent:

Tuesday, December 22, 2015 5:23 PM

To:

Moulton, Sara

Subject:

Bristol - V116

0.017

Bristol Flats - New Haven River Bridge Replacement - delta -89 feet or -0.17 miles - ending total 12.248 miles

This includes both State and Class 1 mileage

Johnathan Croft VTrans Mapping Section (802) 828-2600

johnathan.croft@vermont.gov - please note the updated email address

### Moulton, Sara

From:

Croft, Johnathan

Sent:

Friday, December 18, 2015 3:27 PM

To:

Moulton, Sara

Subject:

Bristol - VT-116 - Class 1 Break

### Good morning Sara,

We need to make another change in Bristol, as my prorating of mileage on VT-116 has improved the AOTMILES to ARCMILES correlation, but it has added 0.006 miles to the class 1 mileage. Looking at the data, I believe this issue can be solved by moving the class 1 – state highway break on the east side of Bristol UC to the west by 0.006 miles and have it better located to the signs in the field. This would then require and adjustment in the UC boundary to have it match the class 1 break.

We should chat about this change and potential ramifications.

Johnathan Croft VTrans Mapping Section (802) 828-2600

johnathan.croft@vermont.gov - please note the updated email address

# Entered on certificate 12/14/2015 S. Moniton

### Moulton, Sara

From:

Croft, Johnathan

Sent:

Friday, December 11, 2015 1:04 PM

To: Cc: Moulton, Sara Alley, Kerry

Subject:

Bristol - VT-116 updates and bridge location changes

### Good afternoon Sara,

VT-116 in Bristol has been updated in the RDS geometry and had the AOTMILES updated. This is due to the update from the Bristol Flats project, STP F 021-1(15) 78F187. The route was reduced by 60 feet or -0.011 miles.

This project also affected the locations of B7 and B8 on VT-116, and I think that B7 has been effectively eliminated through the extension of B8. You can access the CADD plan sheets in the following directory, or add the following DGN to your file to see the bridge abutments and mainline:

M:\Projects\78f187\Structures

M:\Projects\78f187\Structures\s78f187nu1.dgn

Please let me know if you have any questions regarding VT-116 in Bristol or the changes to B7 and B8.

Johnathan Croft
VTrans Mapping Section
(802) 828-2600
johnathan.croft@vermont.gov – please note the updated email address

### Alley, Kerry

From:

Croft, Johnathan

Sent:

Friday, September 04, 2015 9:09 AM

To: Cc: Alley, Kerry Kelly, Joe

Subject:

Bristol - Bridge 8 replacement

### Good morning Kerry,

Please find the plans related to the VT-116 realignment in Bristol at the following location:

M:\Projects\78f187\Structures\s78f187nu1.dgn

Based on review of the plan on the RDS, there has been a change in mileage for VT-116 and also TH-25 (Carlstrom Road). I will be glad to take care of LRS component of this update process, as this will affect the MRD and the RTLOGPTS in both the TWN and ETE LRM's.

It is interesting when I look at PPMS, the project start date and contract dates are empty, so in QueryDB, this project doesn't look like it has started yet.

Johnathan Croft
VTrans Mapping Section
(802) 828-2600
johnathan.croft@vermont.gov – please note the updated email address

Bristol

M-116

alignment



State of Vermont

Agency of Transportation

Division of Policy, Planning and Intermodal Development - Mapping Section

1 National Life Drive

Montpelier, VT 05633-5001

http://vtrans.vermont.gov/

Telephone: 802-828-2600 Fax: 802-828-2334

Email: johnathan.croft@vermont.gov

October 16, 2015

Sharon Compagna
Town of Bristol Select
PO Box 249
Bristol, VT 05443

Dear Ms. Compagna, Sout to Town 10/16/15

It has been bro (0.06 miles) in the Tov standards and I seek classification. TH-312 shown on the 2015 Br can be seen on the att cleared w/ town

ing Section that TH-312 ass 3 town highway ng this highway's highway mileage and he Mapping Section, as

On October 15, 2010, whenaer rrunzo of Mapping performed a review of this highway and found that it is not being maintained to the class 3 standard defined in 19 V.S.A. § 302.

### 19 V.S.A. § 302. Classification of town highways

(3) Class 3 town highways:

2 high determ Entered on Cert 11/17/2015

are all traveled town highways other than class 1 or ference with a representative of the Agency shall 3 town highways.

under 1 This w

for class 3 highways are a highway negotiable of the year by a standard manufactured pleasure car. I to sufficient surface and base, adequate drainage,

and sufficient width capable to provide winter maintenance, except that based on safety considerations for the traveling public and municipal employees, the selectboard shall, by rule adopted under 24 V.S.A. chapter 59, and after following the process for providing notice and hearing in section 709 of this title, have authority to determine whether a class 3 highway, or section of highway, should be plowed and made negotiable during the winter. However, a property owner aggrieved by a decision of the selectboard may appeal to the transportation board pursuant to subdivision 5(d)(9) of this title.

(C) A highway not meeting these standards may be reclassified as a provisional class 3 highway if within five years of the determination, it will meet all class 3 highway standards.

http://legislature.vermont.gov/statutes/section/19/003/00302

I seek clarification from the Bristol Selectboard regarding the classification of TH-312 and whether it has been reclassified to trail or class 4, or if it has been discontinued. If neither has occurred and the Town does not plan to bring this highway back to class 3 town highway standards, I recommend that we deem this highway as "Not Up To Standard" and remove the stated aid funding in the upcoming 2016 Mileage Certificate.

Thank you in advance for any information regarding the status and classification of TH-312. Please feel free to contact me with any questions or comments regarding this request, or mapping in general.

Sincerely,

Johnathan Croft

**AOT GIS Database Administrator** 

VTrans Mapping Section

JFC/jfc

Enclosures

cc: Therese Kirby – Bristol Town Administrator

David Blackmore – District Transportation Administrator – District 5

Dick Hosking - District Project Manager - District 5

### Potential Mileage Updates for 2016 Mileage Certificates

CERTCODE: <u>0103-0</u>

Town: **BRISTOL** County: **ADDISON** 

Town Highway Number: TH-3/2 Road Name:

Notes: TH-312 NUTS - 0.06 miles not being maintained, green light from town to make NUTS

Additional Notes:

NUTS - Class3 to 4 NUTS

B341C34 TOWN BRIDGE OR CULVERT IDENTIFIER DISCLAIMER:
The untravelled highways (laid-out town highways), discontinuling highways and legal trails hereon are those of which the Agen of Transportation has record; others may exist.


Highway and bridge data by the Agency of Transportation. Tow short structures are drawn from the Vermont Online Bridge & Culvert Inventory Tool (VOBCIT) database. All other data from the Vermont Center for Geographic Information. Only named streams are shown.

Vermont State Plane Coordinate Systen North American Datum of 1983 SPCS\_Zone\_identifier: 4400 Geodetic Reference System 80 2,000-meter grid, Easting - Northing

B34 / C34 STATE BRIDGE OR CULVERT IDENTIFIER

For more information contact: Vermont Agency of Transportation, Division of Policy, Planning & Intermodal Development - Mapping Section, 1 National Life Drive, Montpelier, VT 05633-5001 Telephone: 802-828-2500.

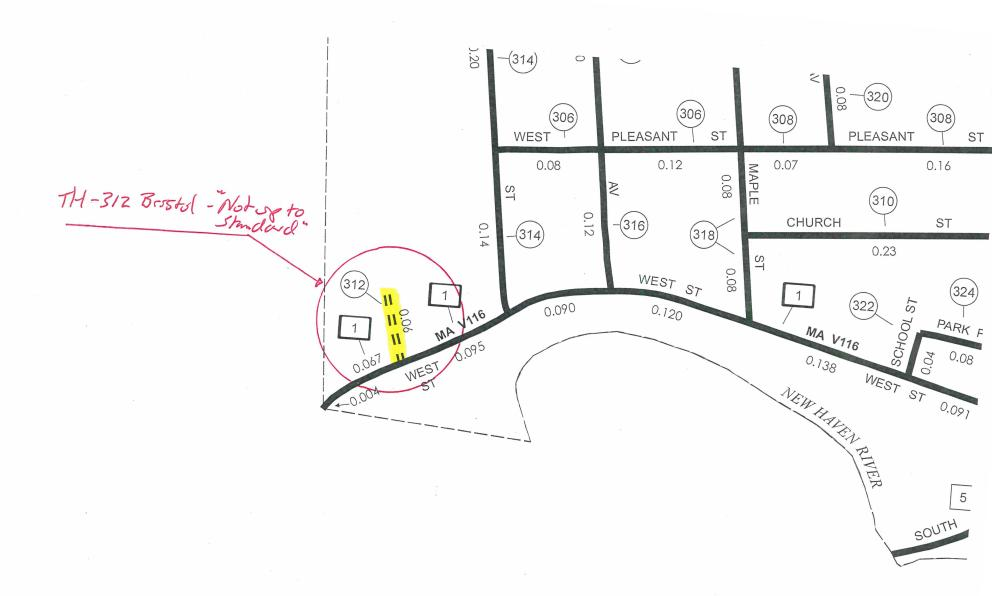
SCALE 1:6,336



Federal Highway Administration

Mileage as of February 10, 2015 Map prepared June 17, 2015

This map was funded in part through grants from the Federal Highway Administration, U.S. Department of Transportation. The representation of the authors expressed herein do not necessarily state or reflect those of the U.S. Department of Transportation.





From TH-1 Cookey North TH-312 Bishol

### **ROAD INVENTORY FORM**

VERMONT AGENCY OF TRANSPORTATION
PLANNING DIVISION
MAPPING AND ROAD INVENTORY SECTION

PARTY CHIEF	MICHAL	EL -	RUNT	20	т	OWNBI	RISTOL	
RECORDER					COUNTY HWY. DIST. NO			
, TOWN OFFICIAL					P	OAD SYSTEM &	NO	29 25
TITLE						ET NO	of <u>1</u>	DATE 12/22/15
SURFACE TYPE & WIDTH	Bri	stol 4-2	5	103	<u>م</u> و و	CARLSTRO		
	_ M	app emo	ing ve "	app'	nge oach			
							;	2,026
					/PVT.)			90°
						VANT DR		,808
					(PVT.) Mountal	Wsipf WW	1.5	5 ( (
				+				
				+				
				+				
					.019 00	ivement ends		APPROACH
					Approach.	no lengel for		LOWER NOTCH NO